NOTICE!!

These documents have been scanned!

Do not place un-scanned documents beneath this notice!

Do not remove this notice from this file!

GPO Jacket No. 560-102 Print Order 61540 Rise Business Services, LLC Job=AZ15 6/6/2019

Box Number= AZ15124

Claim Begin-End: AMC356822-AMC356827

1 Initial Receipt



AZ15124-2 AMC356821-AMC357097

United States Department of the Interior Bureau of Land Management LANDS/RECREATION & PLANNING ONE N CENTRAL AVE PHOENIX, AZ 85004 -2203 Phone: 602-417-9200

Receipt

No:

3141115

356822

Transaction #: 3233249 Date of Transaction: 10/02/2014

CUSTOMER:

BRYAN T TIMM PO BOX 11468 PRESCOTT,AZ 86304-1468 US

LINE #	QTY	DESCRIPTION	REMARKS	UNIT PRICE	TOTAL		
1	1.00	LOCATABLE MINERALS / MINING CLAIMS- NOT NEW-UNADJUD,ONE AUTH NO. ONLY / MINING CLAIM MONEY RECEIVED CASES: AMC356822/\$155.00	MAINT FEE PYMNT (1) 2015	- n/a -	155.00		
	TOTAL: \$155.00						

		PAYMENT INFORMATION		
1	AMOUNT:	155.00	POSTMARKED:	09/30/2014
	TYPE:	CHECK	RECEIVED:	10/01/2014
	CHECK NO:	1542		
	NAME:	TIMM, BRYAN 711 DELANO AVE		
		PRESCOTT AZ 86301 US		


REMARKS

This receipt was generated by the automated BLM Collections and Billing System and is a paper representation of a portion of the official electronic record contained therein.




RS 10-614 Pail 2015 maintenances See for Amc 356822. Are waver was filed timely for the claim. However, t here was a curable deficiency or the waver but Mr. hmn Not think they would to pay 2015 mg cure 2 becided

9-30-2014



Please refer this 2015 maintenance fee payment for Stons Hidde Hole Ame 356822 to Rod Ebert at BLM Arizona State office. Check # 1542 for \$\$ 155.00 Also note the address changes for Ame \$\$'356823, 356824 356825 and 335414for Rod Ebert. Thank You! Byp 1.1.

RECEIPT # 3/4/1/5



United States Department of the Interior Bureau of Land Management

BUSINESS & SUPPORT SVCS DIV 222 N CENTRAL AVE PHOENIX, AZ 85004 -2203 Phone: (602) 417-9200

14	Receipt	
No:	594012	

Transaction #: 619830 Date of Transaction: 11/19/2002

> CUSTOMER: JAMES F BURKE BOX 97 CHINO VALLEY,AZ 86323

ENTERED IN COMPUTER

	· · · · · · · · · · · · · · · · · · ·	28	11/29	12002	
LINE #	QTY	DESCRIPTION	REMARKS	UNIT PRICE	TOTAL
1	6.00	LOCATABLE MINERALS / MINING CLAIMS-NEW, UNADJUDI, ONE OR MORE AUTH NO'S / NEW MINING CLAIM LOCATION FEE \$25(1993) CASES: AMC356822/\$25.00, AMC356823/\$25.00, AMC356824/\$25.00, AMC356825/\$25.00, AMC356826/\$25.00, AMC356827/\$25.00		- n/a -	150.00
2	6.00	LOCATABLE MINERALS / MINING CLAIMS-NEW, UNADJUDI, ONE OR MORE AUTH NO'S / NEW MINING CLAIM SVC CHG \$10 (1930) CASES: AMC356822/\$10.00, AMC356823/\$10.00, AMC356824/\$10.00, AMC356825/\$10.00, AMC356826/\$10.00, AMC356827/\$10.00		- n/a -	60.00
3	6.00	LOCATABLE MINERALS / MINING CLAIMS-NEW, UNADJUDI, ONE OR MORE AUTH NO'S / NEW MINING CLM MAINT FEE \$100(1993) CASES: AMC356822/\$100.00, AMC356823/\$100.00, AMC356824/\$100.00, AMC356825/\$100.00, AMC356826/\$100.00, AMC356827/\$100.00		- n/a -	600.00
			ΤΟΤΑ	L: \$8	310.00

		PAYMENT INFORMATION	
1	AMOUNT:	\$810.00	POSTMARKED: 11/14/2002
	TYPE:	СНЕСК	RECEIVED: 11/18/2002
	CHECK NO:	8264	
		A&B ENGINEERING BOX 97 CHINO VALLEY AZ 86323	

REMARKS

This receipt was generated by the automated BLM Collections and Billing System and is a paper representation of a portion of the official electronic record contained therein.

NOTICE!!

These documents have been scanned!

Do not place un-scanned documents beneath this notice!

Do not remove this notice from this file!

GPO Jacket No. 560-102 Print Order 61540 Rise Business Services, LLC Job=AZ15 6/6/2019

Box Number= AZ15124

Claim Begin-End: AMC356822-AMC356827

2 Correspondence



AZ15124-2 AMC356821-AMC357097



United States Department of the Interior

BUREAU OF LAND MANAGEMENT Arizona State Office One North Central Avenue, Suite 800 Phoenix, Arizona 85004-4427 www.blm.gov/az/

In Reply Refer To: 3800 (9200) PB AMC335414, AMC356822

CERTIFIED MAIL - RETURN RECEIPT REQUESTED No. 9214 8901 9403 8373 5629 92

NOTICE

BRYAN T AND JACKIE L. TIMM PO BOX 11468 PRESCOTT, AZ 86304-1468 This Notice Affects Those Claims Shown in the Block Below.

AMC335414, AMC356822, AMC356823, AMC356824, AMC356825, AMC356826, AMC356827, J&B MINING CLAIM; STONS HIDDE HOLE; STON'S ROOST #1 & #2; GOLDEN VENTURE #1; CRAZY 8-1-2-3-4; THE TWINS; LUCKY KATHY;

Maintenance Fee Waiver Held for Rejection

This office received the Maintenance Fee Waiver Certification (waiver) for the above listed mining claim(s). The waiver is not properly completed and does not meet the annual filing requirements.

In accordance with 43 Code of Federal Regulations (CFR) 3835.10, the name, address, and original signatures of all owners of the mining claim must be included on the waiver form. Please correct the discrepancy as noted below:

The waiver was filed on a form that has expired. You must provide the waiver information on the enclosed current form.

In order to correct the defect in the waiver, per 43 CFR 3835.93, you must provide this office with the requested information within 60 days of your receipt of this notice. If you are unable to provide this information, you have the option of paying the annual maintenance fee of \$155 per claim (\$155 per 20 acres for placer claims larger than 20 acres). If we do not receive the requested corrections or the maintenance fees within the 60 day time frame, the claim(s) will be declared forfeited and closed.

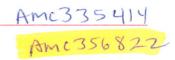
If additional information is required, please contact Pauline Brown at 602-417-9360. Please include your AMC serial number(s) on all correspondence.

Sincerely,

In 'n

Lucas Lucero Deputy State Director Lands, Minerals and Energy Division





Date Produced: 10/15/2018

ConnectSuite Inc.:

The following is the delivery information for Certified Mail[™]/RRE item number 9214 8901 9403 8373 5629 92. Our records indicate that this item was delivered on 10/12/2018 at 11:37 a.m. in PRESCOTT, AZ 86301. The scanned image of the recipient information is provided below.

Signature of Recipient :

~ 1.1-Brian T. TIMM

Address of Recipient :

1146 6

Thank you for selecting the Postal Service for your mailing needs. If you require additional assistance, please contact your local post office or Postal Service representative.

Sincerely, United States Postal Service

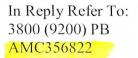
The customer reference number shown below is not validated or endorsed by the United States Postal Service. It is solely for customer use.

C1020248.5902826



United States Department of the Interior

BUREAU OF LAND MANAGEMENT Arizona State Office One North Central Avenue, Suite 800 Phoenix, Arizona 85004-4427 www.blm.gov/az/ OCT 0 3 2018



CERTIFIED MAIL - RETURN RECEIPT REQUESTED No. 9214 8901 9403 8373 5629 23

NOTICE

SHARON MUELLER PO BOX 2041 CHINO VALLEY, AZ 86323-2041 This Notice Affects Those Claims Shown in the Block Below.

AMC356823, AMC356824, AMC356825 STON'S ROOST #1 & #2; GOLDEN VENTURE #1; CRAZY 8-1-2-3-4

Maintenance Fee Waiver Held for Rejection

This office received the Maintenance Fee Waiver Certification (waiver) for the above listed mining claim(s). The waiver is not properly completed and does not meet the annual filing requirements.

In accordance with 43 Code of Federal Regulations (CFR) 3835.10, the name, address, and original signatures of all owners of the mining claim must be included on the waiver form. Please correct the discrepancy as noted below:

The waiver was filed on a form that has expired. You must provide the waiver information on the enclosed current form.

In order to correct the defect in the waiver, per 43 CFR 3835.93, you must provide this office with the requested information within 60 days of your receipt of this notice. If you are unable to provide this information, you have the option of paying the annual maintenance fee of \$155 per claim (\$155 per 20 acres for placer claims larger than 20 acres). If we do not receive the requested corrections or the maintenance fees within the 60 day time frame, the claim(s) will be declared forfeited and closed.

If additional information is required, please contact Pauline Brown at 602-417-9360. Please include your AMC serial number(s) on all correspondence.

Sincerely,

Jun for

Lucas Lucero Deputy State Director Lands, Minerals and Energy Division

DEPARTMENT OF THE INTERIOR BUREAU OF LAND MANAGEMENT MINING CLAIMS (LIVE) Serial Register Page

۲

a ,

Run Date/Ti	i me : 10/1/201		IINING CLAIMS Serial Register Page	Page 1 Of
01 10-21- Case Type	1976;090S7 384201: PL ne:STON'S F	ΓΑΤ0090;43USC1744 ACER CLAIM ROOST #1 & #2	Total Acres 30.000	Serial Number AMC356823
Case Disp	Case Disposition: ACTIVE Required Maintenance Fee: 310.00			Lead File Number AMC356822
Name & Ad	dress		<u></u>	Interest Relationship
MUELLER S TIMM BRYA		PO BOX 2041 PO BOX 11468	CHINO VALLEY AZ 8632 PRESCOTT AZ 86304-14	
Mer Twp	Rng Sec	Quadrant	District	County / State
14 0130N (14 0130N (SE	HASSAYAMPA FIELD OFFICE HASSAYAMPA FIELD OFFICE	YAVAPAI AZ YAVAPAI AZ
Act Date	Code	Action Text	Action Remarks	Receipt Number
09/02/2002 11/18/2002	403 395	LOCATION DATE RECORDATION NOTICE RECD	\$25.00;1	594012
08/13/2018 08/13/2018	483 480	SMALL MINER CERT FILED EVID OF ASSMT FILED	2019 2018	4235158
08/22/2017 08/22/2017 08/15/2016	483 480 483	SMALL MINER CERT FILED EVID OF ASSMT FILED SMALL MINER CERT FILED	2018 2017 2017	3949790
08/15/2016 08/20/2015 08/20/2015	480 483 480	EVID OF ASSMT FILED SMALL MINER CERT FILED EVID OF ASSMT FILED	2016 2016 2015	3631968 3373105
08/25/2014 08/11/2014	483 480 483	SMALL MINER CERT FILED EVID OF ASSMT FILED	2015 2014	3099065
08/12/2013 08/12/2013 08/14/2012	483 480 483	SMALL MINER CERT FILED EVID OF ASSMT FILED SMALL MINER CERT FILED	2014 2013 2013	2853750
08/14/2012 08/16/2011 08/16/2011	480 483 480	EVID OF ASSMT FILED SMALL MINER CERT FILED EVID OF ASSMT FILED	2012 2012 2011	2630971 2406206
08/25/2010 08/25/2010	483 480	SMALL MINER CERT FILED EVID OF ASSMT FILED	2011 2010	2204250
08/27/2009 08/27/2009 08/27/2008	483 480 483	SMALL MINER CERT FILED EVID OF ASSMT FILED SMALL MINER CERT FILED	2010 2009 2009	1989932
08/27/2008 08/27/2007	480 483	EVID OF ASSMT FILED SMALL MINER CERT FILED	2008 2008	1774834
08/27/2007 08/28/2006 08/28/2006	480 483 480	EVID OF ASSMT FILED SMALL MINER CERT FILED EVID OF ASSMT FILED	2007 2007 2006	1555084 1345466
08/29/2005 08/29/2005 08/24/2004	483 480 483	SMALL MINER CERT FILED EVID OF ASSMT FILED SMALL MINER CERT FILED	2006 2005 2005	. 1140786

f 2

DEPARTMENT OF THE INTERIOR BUREAU OF LAND MANAGEMENT MINING CLAIMS (LIVE) Serial Register Page

Run Date/Tin	10/1/2	2018 10:54 AM (LIVE) Serial R	legister Page		Page 2 Of 2
08/24/2004	480	EVID OF ASSMT FILED	2004	936157	
08/04/2003	483	SMALL MINER CERT FILED	2004		
08/04/2003	480	EVID OF ASSMT FILED	2003	723015	
11/18/2002	484	LOCATION YEAR / MAINTENANCE FEE	2003	594012	•
08/13/2018	247	FUTURE ACTION SUSPENSE	2019 WVR CORRECTION		
02/23/2011	313	INDIV CLAIMANT RELQ	BURKE JAMES F		
02/23/2011	396	TRF OF INTEREST FILED	BURKE JAMES %	2297852	
04/17/2003	669	LAND STATUS CHECKED			
11/18/2002	501	ACCT ADV IN LEAD FILE	AMC356822;		
Line Nr		Remarks			

DEPARTMENT OF THE INTERIOR BUREAU OF LAND MANAGEMENT MINING CLAIMS

Run Date/T	ime: 10/1/201		Serial Register Page	Page 1 C
Case Type Claim Nan	384201: PL/ ne:GOLDEN	TAT0090;43USC1744 ACER CLAIM VENTURE #1	Total Acres 60.000	<u>Serial Number</u> AMC356824
	ty: osition: AC Maintenance			Lead File Number AMC356822
Name & Ad	dress	· ·		Interest Relationship
	AN T	PO BOX 11468	PRESCOTT AZ 86304-14	68 CLAIMANT
MUELLER	SHARON	PO BOX 2041	CHINO VALLEY AZ 8632	3-2041 CLAIMANT
TIMM JACK	(IE L	PO BOX 11468	PRESCOTT AZ 86304-14	68 CLAIMANT
Mer Twp	Rng Sec	Quadrant	District	County / State
14 0122N	0020W 026	SW	HASSAYAMPA FIELD OFFICE	YAVAPAI AZ
Act Date	Code	Action Text	Action Remarks	Receipt Number
09/02/2002	403	LOCATION DATE		
11/18/2002	395	RECORDATION NOTICE RECD	\$25.00;1	594012
08/13/2018	483	SMALL MINER CERT FILED	2019	
08/13/2018	480	EVID OF ASSMT FILED	2018	4235158
08/22/2017	483	SMALL MINER CERT FILED	2018	
08/22/2017	480	EVID OF ASSMT FILED	2017	3949790
08/15/2016	483	SMALL MINER CERT FILED	2017	
08/15/2016	480	EVID OF ASSMT FILED	2016	3631968
08/20/2015	483	SMALL MINER CERT FILED	2016	
08/20/2015	480	EVID OF ASSMT FILED	2015	3373105
08/25/2014	483	SMALL MINER CERT FILED	2015	
08/11/2014	480	EVID OF ASSMT FILED	2014	3099065
08/12/2013	483	SMALL MINER CERT FILED	2014	
08/12/2013	480	EVID OF ASSMT FILED	2013	2853750
08/14/2012	483	SMALL MINER CERT FILED	2013	
08/14/2012	480	EVID OF ASSMT FILED	2012	2630971
08/16/2011	483	SMALL MINER CERT FILED	2012	
08/16/2011	480	EVID OF ASSMT FILED	2011	2406206
08/25/2010	483	SMALL MINER CERT FILED	2011	
08/25/2010	480	EVID OF ASSMT FILED	2010	2204250
08/27/2009	483	SMALL MINER CERT FILED	2010	
08/27/2009	480	EVID OF ASSMT FILED	2009	1989932
08/27/2008	483	SMALL MINER CERT FILED	2009	
08/27/2008	480	EVID OF ASSMT FILED	2008	1774834
08/27/2007	483	SMALL MINER CERT FILED	2008	•
08/27/2007	480	EVID OF ASSMT FILED	2007	1555084
08/28/2006	483	SMALL MINER CERT FILED	2007	
08/28/2006	480	EVID OF ASSMT FILED	2006	1345466
08/29/2005	483	SMALL MINER CERT FILED	2006	
08/29/2005		EVID OF ASSMT FILED	2005	1140786
08/24/2004	483	SMALL MINER CERT FILED	2005	

f 2

DEPARTMENT OF THE INTERIOR BUREAU OF LAND MANAGEMENT MINING CLAIMS Run Date/Time: 10/1/2018 10:58 AM (LIVE) Serial Register Page Page 2 Of 2						
08/04/2003	483	SMALL MINER CERT FILED	2004			
08/04/2003	480	EVID OF ASSMT FILED	2003	723015		
11/18/2002	484	LOCATION YEAR / MAINTENANCE FEE	2003	594012		
08/13/2018	247	FUTURE ACTION SUSPENSE	2019 WVR CORRECTION		`	
02/23/2011	313	INDIV CLAIMANT RELQ	BURKE JAMES F			
02/23/2011	396	TRF OF INTEREST FILED	BURKE JAMES %	2297852		
04/17/2003	669	LAND STATUS CHECKED				
11/18/2002	501	ACCT ADV IN LEAD FILE	AMC356822;			
Line Nr		Remarks				

DEPARTMENT OF THE INTERIOR BUREAU OF LAND MANAGEMENT MINING CLAIMS

ж.

•

01 10 21	ime: 10/1/201	10 10.00 AW	Serial Register Page Total Acres	O antal M	Page 1
		TAT0090;43USC1744 ACER CLAIM	80.000	<u>Serial N</u> AMC3568	
	ne:CRAZY 8			AWC3300	25
Commodi					
	osition: AC			Lead File	
Requirea	Maintenance	e Fee: 620.00	•	AMC3568	22
Name & Ad	Idress			Interes	st Relationshi
	AN T	PO BOX 11468	PRESCOTT AZ 86304-14	68 C	LAIMANT
MUELLER	SHARON	PO BOX 2041	CHINO VALLEY AZ 86323		LAIMANT
HECK PATI	RICIA LYN	3501 N LYNN DR	PRESCOTT VALLEY AZ		LAIMANT
			8540		
TIMM JACK	KIE L	PO BOX 11468	PRESCOTT AZ 86304-14	68 C	LAIMANT
Mer Twp	Rng Sec	Quadrant	District	County / State	
14 0130N	0020W 032	SE	HASSAYAMPA FIELD OFFICE	ΥΑναραι	AZ
	0020W 033	SW	HASSAYAMPA FIELD OFFICE	YAVAPAI	AZ.
Act Date	Code	Action Text	Action Remarks	Receipt Numbe	
09/02/2002	403	LOCATION DATE			
11/18/2002	395	RECORDATION NOTICE RECD	\$25.00;1	594012	
08/13/2018	483	SMALL MINER CERT FILED	2019		
08/13/2018		EVID OF ASSMT FILED	2018	423515	8
08/22/2017		SMALL MINER CERT FILED	2018	420010	0
08/22/2017	480	EVID OF ASSMT FILED	2017	394979	n
08/15/2016	483	SMALL MINER CERT FILED	2017	001070	
08/15/2016		EVID OF ASSMT FILED	2016	363196	8
08/20/2015		SMALL MINER CERT FILED	2016	000100	
08/20/2015		EVID OF ASSMT FILED	2015	337310	5
08/25/2014		SMALL MINER CERT FILED	2015 *	.007010	~
08/11/2014	480	EVID OF ASSMT FILED	2014	309906	5
08/12/2013	483	SMALL MINER CERT FILED	2014		~
08/12/2013	480	EVID OF ASSMT FILED	2013	28537.5	n
08/14/2012		SMALL MINER CERT FILED	2013	20001.0	~
08/14/2012		EVID OF ASSMT FILED	2012	263097	1
08/16/2011	483	SMALL MINER CERT FILED	2012	200007	
08/16/2011	480	EVID OF ASSMT FILED	2011	240620	6
08/25/2010		SMALL MINER CERT FILED	2011	2.0020	
08/25/2010		EVID OF ASSMT FILED	2010	220425	0
08/27/2009		SMALL MINER CERT FILED	2010		-
08/27/2009		EVID OF ASSMT FILED	2009	198993	2
08/27/2008		SMALL MINER CERT FILED	2009		_
		EVID OF ASSMT FILED	2008	177483	4
08/27/2008		SMALL MINER CERT FILED	2008	177-100	
08/27/2008 08/27/2007	100				
08/27/2007			2007	155508	4
	480	EVID OF ASSMT FILED SMALL MINER CERT FILED	2007 2007	155508	4

f 2

DEPARTMENT OF THE INTERIOR BUREAU OF LAND MANAGEMENT MINING CLAIMS

Run Date/Tir	ne: 10/1/2	2018 10:59 AM (LIVE) Serial R	egister Page	Page 2 Of 2
08/29/2005	483	SMALL MINER CERT FILED	2006	
08/29/2005	480	EVID OF ASSMT FILED	2005	1140786
08/24/2004	483	SMALL MINER CERT FILED	2005	
08/24/2004	480	EVID OF ASSMT FILED	2004	936157
08/04/2003	483	SMALL MINER CERT FILED	2004	
08/04/2003	. 480	EVID OF ASSMT FILED	2003	723015
11/18/2002	484	LOCATION YEAR / MAINTENANCE FEE	2003	594012
08/13/2018	247	FUTURE ACTION SUSPENSE	2019 WVR CORRECTION	
02/23/2011	313	INDIV CLAIMANT RELQ	BURKE JAMES F	
02/23/2011	396	TRF OF INTEREST FILED	HECK B	2297852
02/23/2011	396	TRF OF INTEREST FILED	BURKE JAMES %	2297852
04/17/2003	669	LAND STATUS CHECKED		
11/18/2002	501	ACCT ADV IN LEAD FILE	AMC356822;	
Line Nr		Remarks		

0001 0002 • UNACCEPTABLE WAIVER REC'D 8/27/08 - LACKED SIGNATURE OF SHARON MUELLER; CURED PROIR TO DEC. LTR - 11/21/08




Date Produced: 10/08/2018

ConnectSuite Inc.:

The following is the delivery information for Certified Mail™/RRE item number 9214 8901 9403 8373 5629 23. Our records indicate that this item was delivered on 10/06/2018 at 11:39 a.m. in CHINO VALLEY, AZ 86323. The scanned image of the recipient information is provided below.

Signature of Recipient :



Address of Recipient :

Thank you for selecting the Postal Service for your mailing needs. If you require additional assistance, please contact your local post office or Postal Service representative.

1 ノ.

Sincerely,

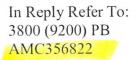
United States Postal Service

The customer reference number shown below is not validated or endorsed by the United States Postal Service. It is solely for customer use.



United States Department of the Interior

BUREAU OF LAND MANAGEMENT Arizona State Office One North Central Avenue, Suite 800 Phoenix, Arizona 85004-4427 www.blm.gov/az/ UCI 0 3 2018



CERTIFIED MAIL - RETURN RECEIPT REQUESTED No. 9214 8901 9403 8373 5630 12

NOTICE

PATRICIA LYN HECK 3501 N LYNN DR PRESCOTT VALLEY, AZ 86314-8540 This Notice Affects Those Claims Shown in the Block Below.

AMC356825 CRAZY 8-1-2-3-4

Maintenance Fee Waiver Held for Rejection

This office received the Maintenance Fee Waiver Certification (waiver) for the above listed mining claim(s). The waiver is not properly completed and does not meet the annual filing requirements.

In accordance with 43 Code of Federal Regulations (CFR) 3835.10, the name, address, and original signatures of all owners of the mining claim must be included on the waiver form. Please correct the discrepancy as noted below:

The waiver was filed on a form that has expired. You must provide the waiver information on the enclosed current form.

In order to correct the defect in the waiver, per 43 CFR 3835.93, you must provide this office with the requested information within 60 days of your receipt of this notice. If you are unable to provide this information, you have the option of paying the annual maintenance fee of \$155 per claim (\$155 per 20 acres for placer claims larger than 20 acres). If we do not receive the requested corrections or the maintenance fees within the 60 day time frame, the claim(s) will be declared forfeited and closed.

If additional information is required, please contact Pauline Brown at 602-417-9360. Please include your AMC serial number(s) on all correspondence.

Sincerely,

Jura for

Lucas Lucero Deputy State Director Lands, Minerals and Energy Division



Date Produced: 10/08/2018

ConnectSuite Inc.:

The following is the delivery information for Certified Mail[™]/RRE item number 9214 8901 9403 8373 5630 12. Our records indicate that this item was delivered on 10/06/2018 at 04:15 p.m. in PRESCOTT VALLEY, AZ 86314. The scanned image of the recipient information is provided below.

Signature of Recipient :

Address of Recipient :

Thank you for selecting the Postal Service for your mailing needs. If you require additional assistance, please contact your local post office or Postal Service representative.

Sincerely, United States Postal Service

The customer reference number shown below is not validated or endorsed by the United States Postal Service. It is solely for customer use.



United States Department of the Interior

BUREAU OF LAND MANAGEMENT Arizona State Office One North Central Avenue, Suite 800 Phoenix, Arizona 85004-4427 www.blm.gov/az/



In Reply Refer To: 3800 (AZ-933) RE AMC356822

December 15, 2006

CERTIFIED MAIL – RETURN RECEIPT REQUESTED

NOTICE

Bob Heck P.O. Box 97 Chino Valley, Arizona 86323 CMRRR No. 7005 3110 0000 2181 0368	Cra	AC3568 azy 8-1 acer Cla	-2-3-4
Bryan Timm P.O. Box 97 Chino Valley, Arizona 86323 CMRRR No. 7005 3110 0000 2181 0375			
James F. Burke P.O. Box 97 Chino Valley, Arizona 86323 CMRRR No. 7005 3110 0000 2181 0382	S INTE OF F	2006 DEC 27 F	AND HANAG
Sharon Mueller P.O. Box 97 Chino Valley, Arizona 86323 CMRRR No. 7005 3110 0000 2181 0399	100 26	0 1: 34	

Maintenance Fee Waiver Held for Rejection

On August 28, 2006, this office received the Maintenance Fee Waiver Certification (waiver) for the above listed mining claims. The waiver is not properly completed and does not meet the annual filing requirements.

In accordance with 43 CFR 3835.10, the name, address, and original signature of each owner of the mining claim must be included on the waiver form. Records for the Bureau of Land Management list Sharon Mueller as an owner. In order to correct the defect in your waiver, you must provide this

office with the name, address, and original signature of Sharon Mueller. If you are unable to provide this information, you have the option of paying the annual maintenance fee of \$125.00 per claim. For your convenience, we have enclosed a copy of the waiver.

Per 43 CFR 3835.93, the corrected waiver or the maintenance fee payment must be submitted within 60 days of your receipt of this notice. If neither is received within the 60 day time frame, the claims will be declared forfeited and closed.

Please include your AMC serial number on all correspondence. If additional information is required, please call Rod Ebert at 602-417-9397.

aling B.

Alvin L. Burch Group Administrator Renewable and Mineral Resources Group

Enclosures

U

w

Form 3830-2 (Fobruary 2003)

A PRIMA DIANA

UNITED STATES DEPARTMENT OF THE INTERIOR BUREAU OF LAND MANAGEMENT

MAINTENANCE FEE WAIVER CERTIFICATION

SEE INSTRUCTIONS ON REVERSE.

1. This small miner waiver is filed for the assessment year beginning at noon on September 1, 2006 and ending at noon on September 1, 2007.

2. The undersigned and all related parties owned ten or fewer mining claims, mill, or tunnel sites located and maintained on Federal lands in the United States of America on September 1, 2006

3. The undersigned have performed the assessment work required by law for each missing claim listed prior to filling this walver and understand that by filing this form; an affidavit of assessment work must be recorded by the December 30th following the filing of this waiver.

4. The undersigned understand that if the assessment work obligation has not yet come due under 30 U.S.C. 28 (for those claims in their first assessment year only); a notice of intent to hold reciting this condition must be recorded by the December 30th following the filing of this waiver.

5. The undersigned understand that mill and tunnel sites may also be listed upon this waiver and be waived from payment of the maintenance fee; and that a notice of intent to hold for these sites is required to be recorded by the December 30th immediately following the filing of this waiver.

6. The undersigned understand and acknowledge that pursuant to 43 U.S.C. 1212 and 18 U.S.C. 1001; the filing or recording of a false, fictitious, or fraudulent document with the Bureau of Land Management may result in a fine of up to \$250,000, a prison term not to exceed five years, or both. 7. The mining claims, mill or tunnel sites for which this waiver from payment of the maintenance fees is requested are:

- in the second s	CLAIM OR \$	ITE NAME	BLM RECORDATION SERIAL	NUMBER
1. Crazy 8# 1-2-3-4-	-		AMG# 356	1
2.				≥ _R
3.	*****	********		S HOLES
4.				
S			ARIZON,	
6.		9999-1989-1997-1997-1997-1997-1998-1998-		9 T
7.		₩₽₩₽₩₽₽₩₩₩₩₩₩₩₩₩₩₩₩₩₩₩₩₩₩₩₩₩₩₩₩₩₩₩₩₩₩		
8.				
9.				
10.				
The owner(s) (claimants) of	the above mining claim	s and sites are:		
Bob Heck			B. Heck	
	a's Name - Please Print)		(Owner's Signature)	
P.O. 97				
	Street or P.O. Box)			
Chino Valley	Az.	86323		
(City)	(State)	(Zip Code)		
B. Albright			BAUlrult	
	r's Name - Please Print)		(Owner's Signature)	
P.O. 97			(The second sec	
(8	treet or P.O. Box)			
Chino Valley	Az.	86323		
(City)	(State)	(Zip Code)	Λ	
B, Timm			Brun i 1	2
	's Name - Please Print)	**************************************	(Owner's Signature)	
P.O. 97		a fa a gan ta faith da faith a faith an ann an		x Sin
Chino Valley	treet or P.O. Box)		元	2 Pm
(City)	Az.	86323		PCK
(Continued on reverse)	(State)	(Zip Code)	Ti	HOE
(STATIANT OF TOVETSC)			Rot.	
			RE 16 06	ENT

FORM APPROVED OMB NO. 1004-0114

abor 30, 2003

0

Expires: Nove

AMC

J.F. Burke			
(Owner's Name - Please Print)		Ownor's Signature)	
P.O. 97	Chine Valley	Az.	8632
(Street or P.O. Box)	(City)	(State)	(Zip
CA Manallan	<u> </u>		
(Owner's Name - Please Print)	<u>S.H</u>	muell	w.
PO Qui POM		Owner's Signature)	
(Street or P.O. Box)	Chivo Dai	let AZ	86
	((()))	(State)	(Zip
		-D	Ze :
(Owner's Name - Please Print)	(0	Owner's Signature	2
		E N	AUG
(Street or P.O. Box)	(City)	(State)	N (Z)
		AR	
(Owner's Name - Please Print)	(0	Dwner's Signature)	
		- O	ö
(Street or P.O. Box)	(City)	(etable)	- (28
 This certification is made under the provisions of § 1744 of Title 43 and § 28-28k of Title 30 of the United States Code; and the regulations thereunder (43 CFR Part 330). The claiment(a) sense fill in the dates in paragraph 1 for the beginning and ending of the assessment year for which this wriver is sought. The claiment(a) must fill in the date in paragraph 2 for the beginning of the assessment year for which this wriver is sought. 	UCTIONS 7. This form must be filed assessment year in the BLb recorded, or the weiver cam weiver for the assessment 1999, you must qualify the 1999 in the proper BLAG Sta 8. For all mining claims which	act be granted by the BLM year 2000, which begins at r and file for a walver no to Office).	i. (Ritemple: t noen an Sa Inter than Sa
 This certification is made under the provisions of § 1744 of Title 43 and § 28-28k of Title 30 of the United States Code; and the regulations thereunder (43 CFR Part 3830). The claiment(a) must fill in the dates in paragraph 1 for the beginning and ending of the assessment year for which this wriver is sought. The claiment(a) must fill in the date in paragraph 2 for the beginning of the assessment year for which this wriver is sought. All claim and site means and Europe of Lond Management (BLM) social numbers must be fitted for the raining claims, mill sites, and tunned sites for which the wriver is cought. All claim and site means and Europe of Lond Management (BLM) social numbers must be fitted for the raining claims, mill sites, and tunned sites for which the wriver is cought. All evenes of the mining claims, mill sites, and tunnel sites and their activation must be given. This veriver form sound to right by all of the claimants with croase date a concreased date for agent, is original form. If as agent is designated, a sociario days may are the sites with croase address median of agent, is an agent is designated an other more median form. 	7. This form must be filed	and he granted by the BLM year 2000, which begins at and file for a waiver no to Office). Ch require assessments wor you the December 30th im all other mining claims or hold on or before the Dece raiver.	i. (Example: t nonn on Se Inter then Se indicately fol alten walved, ander 30th in wer and be were bald for set.
 This certification is made under the provisions of § 1744 of Title 43 and § 28-28k of Title 30 of the United States Code; and the regulations thereunder (43 CFR Part 3330). The claiment(a) must fill in the dates in paragraph 1 for the beginning and anding of the association year for which this wriver is sought. The claiment(a) must fill in the date in paragraph 2 for the beginning of the association the value of the association of the social states of the social states	 This form must be filed assesses year in the BLM recoorded, or the waiver cam waiver for the assessment 1999, you must qualify the 1999 in the proper BLM Str. For all mining claims whi affidavit of labor on er boli filing of this waiver. For a record a motion of intent to following the filing of this w Mill and tungol alter may a payment of the maintenance. 	and he granted by the BLM year 2000, which begins at and file for a waiver no to Office). Ch require assessments wor you the December 30th im all other mining claims or hold on or before the Dece raiver.	i. (Example: t nonn on Se Inter then Se indicately fol alten walved, ander 30th in wer and be were bald for set.
 This certification is made under the provisions of § 1744 of Title 43 and § 28-28, of Title 30 of the United States Code; and the regulations thereunder (43 CFR Part 3830). The claiment(a) must fill in the date in paragraph 1 for the beginning and ending of the association year for which this wriver is sought. The claiment(a) must fill in the date in paragraph 2 for the beginning of the associations and Burder is sought. All claim and site means and Burder of Lond Management (BLM) social numbers must be listed for the raining claims, mill sites, and tunnel sites for which the wriver is complit. All order of the mining claims, mill sites, and tunnel sites and their additions must be given. This wriver form anust be rigned by all the claimants or their designated agent, signed by all of the claimants with proper address given, must be submitted with this wriver. 	 This form must be filed assesses year in the BLM recoorded, or the waiver cam waiver for the assessment 1999, you must qualify the 1999 in the proper BLM Str. For all mining claims whi affidavit of labor on er boli filing of this waiver. For a record a motion of intent to following the filing of this w Mill and tungol alter may a payment of the maintenance. 	and he granted by the BLM year 2000, which begins at and file for a waiver no to Office). Ch require assessments wor you the December 30th im all other mining claims or hold on or before the Dece raiver.	 (Rzamph: : t noan on Sq Inter than Sq ink, you mout andiately fol altan walved, amber 30th in we and be we
 This certification is made under the provisions of § 1744 of Title 43 and § 28-285, of Title 30 of the United States Code; and the regulations thereasder (43 CTR Part 3330). The claiment(a) must fill in the datas in paragraph 1 for the beginning and anding of the assessment year for which this wriver is sought. The claiment(a) must fill in the datas in paragraph 1 for the beginning of the assessment year for which this wriver is sought. All claim and sits names and Bureau of Land Managemenas (BLM) social numbers must be field for the raining claims, mill sites, and tunnel sites for which the wriver is sought. All oreares of the mining claims, mill sites, and tunnel sites and their addition on write the mining claims, mill sites, and tunnel sites and their addition of agent, in original form. If an agent is designated, a notarized designated agent, signed by all of the claimants diver, must be submitted with this wriver. 	 This form must be filed ascesses typer in the BLM recorded, or the waiver case weiver for the assessment y 1999, you must qualify the 1999 in the proper BLM Str 1999 in the proper BLM Str 1999 in the proper BLM Str affidavit of labor on or bell filing of this waiver. For a record a motion of intent to following the filing of this w 9. Mill and tuncel alone may al payment of the maintenance required to be filed by the DA OURS STATEMENT The Paperwork Roduction Act of This information is being collect 	and he granted by the BLM your 2000, which begins at and the for a waiver no to Office). Sh require assessment wor one the December 30th ian all other mining claims or hold on or before the Dece alver. Including the set of intent to recember 30th following the 1995 requires up to inform the to allow the RI M to A	((Rizample: : t noan on Sep Inter then Sep inter then Sep int, you usuat anoistely ful alan waived, amber 30th in wer and he waived, a hold far the bling of the stilling of the you that: interview if an
 This certification is made under the provisions of § 1744 of Title 43 and § 28-28, of Title 30 of the United States Code; and the regulations thereasder (43 CFR Part 3330). The claiment(a) must fill in the dates in paragraph 1 for the beginning and making of the assessment year for which this waiver is sought. The claiment(a) must fill in the dates in paragraph 2 for the beginning of the assessment year for which this waiver is sought. All claim and site names and Bureau of Land Managements (BLM) social numbers must be fisted for the raining claims, mill sites, and tunnel sites for which the waiver is sought. All ordered for the mining claims, mill sites, and tunnel sites for which the valuer is sought. All ordered of the mining claims, mill sites, and tunnel sites and their additions must be fisted for the regulation of a source of date in designated agent, in original form. If an agent is designated, a notarized designated agent, signed by all of the claimants with proper address given, must be released by all of the claimants with proper address given, must be released by all of the claimants with proper address given, must be released by all of provide that you be fitned with this waiver. 	 This form must be filed ascensesent year in the BLM recorded, or the weiver cam weiver for the assessment y 1999, you must qualify the 1999 in the proper BLM Sta 8. For all mining cloims whi affidavit of labor on ar bed filing of this weiver. For a record a motion of instant a routed a motion of instant a following the filing of this w 9. Mill and tunnel alter maintenance required to be filed by the D OURS STATEMENT The Paperwork Reduction Act of 	And he granted by the BLM your 2000, which begins at and the for a waiver ne to Office). The December 30th int at office and the December 30th int at other using claims or hold on or before the Dece whiter. Inc he listed upon this wait a fee. A notice of intent to accember 30th following the '1995 requires us to inform ted to allow the BLM to d of \$100 per string claims.	I. (Reample: : t noon on Sep inter then Sep inter then Sep it, you must modulately foll allow walved, maker 30th in wer and be we a hold for the Sitting of the Sitting of the states mentals. (See its mentals.)
 This certification is made under the provisions of § 1744 of Title 43 and § 28-28 of Title 30 of the United States Code; and the regulations thereunder (43 CFR Part 3339). The claiment(a) must fill in the datas in paragraph 1 for the beginning and anding of the assessment year for which this waiver is sought. The claiment(a) must fill in the datas in paragraph 1 for the beginning of the assessment year for which this waiver is sought. The claiment(a) must fill in the data in paragraph 2 for the beginning of the assessment year for which this waiver is sought. All claim and site names and Bureau of Land Management (BLM) social numbers must be listed for the raining claims, mill sites, and numet sites for which the waiver is sought. All owners of the mining claims, mill sites, and numet sites for which the waiver is sought. This waiver form number be rigned by all the claiments or their designated agent, is original form. If as agent is designated, a notarized designation of agent, signal by all of the claiments with proper address given, must be rebuilted with this waiver. 	 This form must be filed ascessenet year in the BLM recoorded, or the waiver cass weiver for the assessment y 1999, you must qualify the 1999 in the proper BLM Sta 1999 in the proper BLM Sta affidavit of Jabar on or bell filing of this waiver. For a recoord a motice of intent to following the filing of this w Mill and tunnel alter may al psymbul of the maintenance required to be filed by the De HOURS STATEMENT The Paperwork Reduction Act of This information is being collect for a waiver from the psymmet o established in 30 U.S.C. 227 and response to this require is required. 	and he granted by the BLM year 2000, which begins at and file for a walver in to Office). In require assessment wor one the December 30th insu- to Office). In the second second second all other using claims or hold on or before the Dece Alver. In the listed upon this wal- t for. A notice of instat to nonsher 30th following the second to allow the BLM to do for implementing requisities and in neuerdance with the second second have to respon- ation collection unlass it di	I. (Recomple: : t noom on Sep inter then Sep inter then Sep inter then Sep inter the Sep inter source sep inter source sep internation of the second seco

1

1006

DEC

27

T

STATE /

AND

3700 GOT

EXPECT OF. NOT PROVIDING INFORMATION: Disclosure of this information is required by 30 U.S.C. 28f and 43 CFR Part 3830 for those qualified claimants wishing to take the small miner waiver allowed. Failure to supply the information required in this form to support the claimants cartification of waiver from payment of the otherwise sequired maintenance fees will result in the waiver being disallowed and the mining claims subject to forfeiture by BLM under 30 U.S.C. 28L

.



James Burke PO Box 97 Chino Valley, AZ 86323-0097



esco4+4414 co41 Indukhlandunkhahlahallahlahlahlahl OFFICIAL COPIES /CF/ SD READ/ /GROUP/ /SECTION /AUTHOR

R2 12/14/06

In Reply Refer To: 3800 (AZ-933) RE AMC356822

*

4

December 15, 2006

CERTIFIED MAIL - RETURN RECEIPT REQUESTED

NOTICE

:

:

: : : : : : : : : : : : : : : : :

Bob Heck
P.O. Box 97
Chino Valley, Arizona 86323
CMRRR No. 7005 3110 0000 2181 0368
Denote The second
Bryan Timm
P.O. Box 97
Chino Valley, Arizona 86323
CMRRR No. 7005 3110 0000 2181 0375
James F. Burke
P.O. Box 97
Chino Valley, Arizona 86323
CMRRR No. 7005 3110 0000 2181 0382
Sharon Mueller
Sharon Mueller P.O. Box 97

.

•

A '

AMC356825 Crazy 8-1-2-3-4 Placer Claim

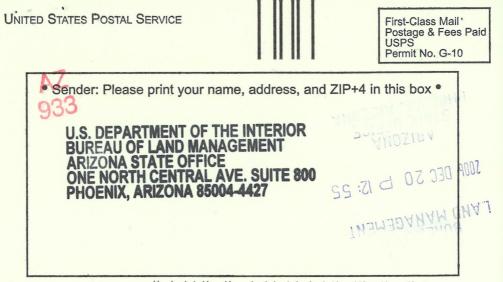
2.5


Maintenance Fee Waiver Held for Rejection

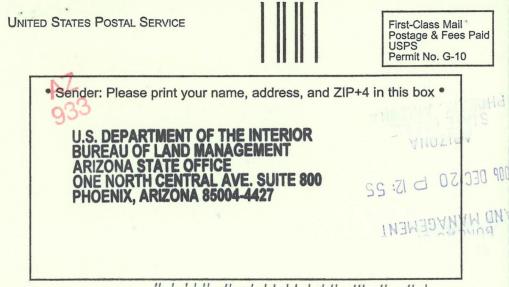
On August 28, 2006, this office received the Maintenance Fee Waiver Certification (waiver) for the above listed mining claims. The waiver is not properly completed and does not meet the annual filing requirements.

In accordance with 43 CFR 3835.10, the name, address, and original signature of each owner of the mining claim must be included on the waiver form. Records for the Bureau of Land Management list Sharon Mueller as an owner. In order to correct the defect in your waiver, you must provide this


SENDER: COMPLETE THIS SECTION	COMPLETE THIS SECTION ON DELIVERY
 Complete items 1, 2, and 3. Also complete item 4 if Restricted Delivery is desired. Print your name and address on the reverse so that we can return the card to you. Attach this card to the back of the mailpiece, or on the front if space permits. 1. Article Addressed to: DEC 1 5 2006 	A. Signature
James F. Burke P.O. Box 97 Chino Valley, Arizona 86323	
933(RE) AMC356822	 3. Service Type Certified Mail Registered Insured Mail C.O.D.
	4. Restricted Delivery? (Extra Fee) Yes
2. Article Number 7005 313 (Transfer from service label)	70 0000 5797 0395
PS Form 3811, February 2004 Domestic Retu	urn Receipt 102595-02-M-1540

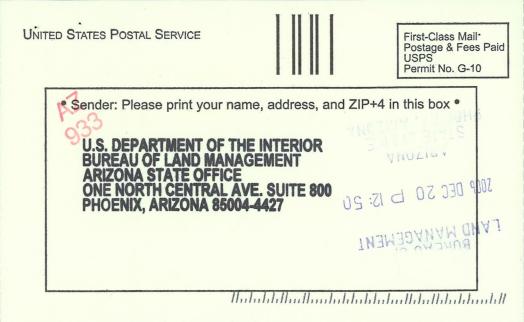








Indubilitation in the historical front the floor of the









C041

office with the name, address, and original signature of Sharon Mueller. If you are unable to provide this information, you have the option of paying the annual maintenance fee of \$125.00 per claim. For your convenience, we have enclosed a copy of the waiver.

Per 43 CFR 3835.93, the corrected waiver or the maintenance fee payment must be submitted within 60 days of your receipt of this notice. If neither is received within the 60 day time frame, the claims will be declared forfeited and closed.

Please include your AMC serial number on all correspondence. If additional information is required, please call Rod Ebert at 602-417-9397.

/s/ Alvin L. Burch

Alvin L. Burch Group Administrator Renewable and Mineral Resources Group

Enclosures

. . .

REbert:pb:12/13/06

ROUTING AND TRANSMITTAL SLIP				
TO: (Name, office symbol, room number, building, Agency/Post)			Initials	Date
1. Rod Ebert (AZ 933)			RW7.	12/14/06-
2. Alvin Burch (AZ 933)			A.Bul	12/15/06
3. Pauline Brown (AZ 933)			ß	DEC 1 5 2006
4				-
5.				
6.				
7.				
8.		•		
9.				
Action	File		Note and Return	
Approval	For Clearance		Per Conversation	
As Requested	For Correction		Prepare Reply	
Circulate	For Your Information	-	See Me	
Comment	Investigate	x	Signature	
Coordination Justify				

Date: December 14, 2006

REMARKS:

DO NOT use this form as a RECORD of approvals, concurrences, disposal, clearances, and similar actions

From: (Name, org. symbol, Agency/Post)	Room No.
Rod Ebert	Phone No.
Legal Instrument Examiner, AZ933	FTS x 397

OPTIONAL FORM 41 (Rev. 7/76) Prescribed by GSA FPMR (41 CFR) 101-11.206

NOTICE!!

These documents have been scanned!

Do not place un-scanned documents beneath this notice!

Do not remove this notice from this file!

GPO Jacket No. 560-102 Print Order 61540 Rise Business Services, LLC Job=AZ15 6/6/2019

Box Number= AZ15124

Claim Begin-End: AMC356822-AMC356827

3 Transfers



AZ15124-2 AMC356821-AMC357097

B. Timm

4

P.O. Box 11468

Prescott, Arizona 86304-1468

Space above for Recorder's use only


2014-0044994 QCD 10/01/2014 04:4... PM Page: 1 of 1 Leslie M. Hoffman OFFICIAL RECORDS OF YAVAPAI COUNTY \$10.00 BRYAN TIMM

調問 방가고 있어도 난동안 지금 것이 많아서, 언거에 있다는 일이 가지 않는 것 않는 말을 했다. 潮리 티티

MO TRANSFER FEE MECESSAR EXEMPT UNDER ARS 11-1134

CM

A6



QUITCLAIM DEED

For the consideration of ten dollars (\$10.00), and other valuable consideration, the receipt and sufficiency of which is hereby acknowledged, <u>Brian Albright</u>, (hereinafter, "Grantor"), hereby quit claim to <u>Bryan T. Timm</u>, (hereinafter, "Grantee"), whom resides at 711 W Delano Ave Prescott Arizona 86301 my percentage of the right, title, and interest in and to the mining claim situated in Yavapai County, Arizona described hereto, which is hereby incorporated by reference herein and described as follows:

Stons Hidde Hole

AMC 356822

Township 13N Range 2W Sections 20, 21, 28, 29

County Recorder Data: 3615608 Book 4061 - Page 18

Dated this I Day of DETOBER 20 14 GRANTOR: (Signature)

ACKNOWLEDGEMENT

STATE OF ARIZONA)

County of Yavapai)

This instrument was subscribed, sworn to, and acknowledged before me this ____ day of

My Commission Expires: 05/06/2018 (Notary Public	Ryan Wood Notary Public Yavapai County, Arizona My Comm. Expires 05-06-18
DED S 1 100) BY: RE	

United States Department of the Interior Bureau of Land Management LANDS/RECREATION & PLANNING ONE N CENTRAL AVE PHOENIX, AZ 85004 -2203 Phone: 602-417-9200

Receipt

No:

3195829

Transaction #: 3289274 Date of Transaction: 12/23/2014

CUSTOMER:

BRYAN TIMM 711 W DELANO AVE PRESCOTT,AZ 86301-1103 US

LINE #	QTY	DESCRIPTION	REMARKS	UNIT PRICE	TOTAL
1	1.00	LOCATABLE MINERALS / MINING CLAIMS- NOT NEW-UNADJUD,ONE AUTH NO. ONLY / MINING CLAIM MONEY RECEIVED CASES: AMC356822/\$10.00	QCD - 1	- n/a -	10.00
TOTAL: \$10					

	PAYMENT INFORMATION							
1	AMOUNT:	10.00	POSTMARKED:	N/A				
	TYPE:	CHECK	RECEIVED:	12/22/2014				
	CHECK NO:	1544	<u>*'r a setronaour 'r c s'r san annonau ranna a</u>					
		TIMM, BRYAN 711 W DELANO AVE PRESCOTT AZ 86301-1103 US						

REMARKS

This receipt was generated by the automated BLM Collections and Billing System and is a paper representation of a portion of the official electronic record contained therein.

t,

Dear Mr. Ebert,

Please review this quit claim deed granting ownership rights from Brian Albright to me, Bryan T. Timm dated 10/1/2014. This document concerns a 20 acre mining claim residing in the Prescott National Forest called Stons Hidde Hole AMC # 356822. I am sending an original signed and notarized quitclaim deed and a check to the BLM for a total of \$10.00 for the quitclaim recording fee. Please contact me if you have any questions or concerns with recording of this quit claim deed. Thank you for helping us earlier this year with our assessment papers and for all your help now with the processing of this ownership document with the BLM.

Sincerely, Bryan Timm 711 W. Delano Ave. Prescott, AZ. 86301 Bryan@TimmcoSystems.com Mobile (928) 899-6577 (Best number to reach me) Home (928) 445-1917

RECEIPT #3195829

ः २०२



February 18, 2011

2

w

D

-----СП

Dear Mr. Rod Ebert,

Thank you for all your help in making sure that our ownership transfers are accurate and filed correctly. I have enclosed in this envelope a copy of James F. Burke's death certificate, a copy of Mr. Burke's last will and testament, four original signed and notarized quitclaim deeds, an original signed and notarized letter of relinquishment from Mr. Burkes estate dated after the quitclaim deeds and a check to the BLM for a total of \$70.00 for the quitclaim recording fees. Also, I have listed below the claim names and AMC numbers along with the desired ownership outcome of these documents that I am now submitting. Please contact me if there are any questions or concerns with our requests and or submitted documents. Again, we want to thank you for helping us and spending your valuable time on the processing of our ownership documents with the BLM.

Thank you! Bryan Timm 711 W. Delano Ave. Prescott, AZ. 86301 <u>Bryan@TimmcoSystems.com</u> C (928) 899-6577 (Best number to reach me) H (928) 445-1917

AMC 356822 Stons Hidde HoleBryan Timm, Brian AlbrightAMC 356823 Stons Roost # 1 & 2Bryan Timm, Sharon A. MuellerAMC 356824 Golden Venture # 1Bryan Timm, Jackie L. Timm, Sharon A. MuellerAMC 356825 Crazy 8 # 1-2-3-4Bryan Timm, Jackie L. Timm, Sharon A. Mueller, Patricia L. HeckAMC 356826 The TwinsBryan Timm, Jackie L. TimmAMC 356827 Lucky KathyBryan Timm, Jackie L. Timm

NO. OF CLAIMS AMOUNT RECEIPT NO. .INIT.



CERTIFICAT	ON OF	VITAL	RECORD
------------	--------------	-------	--------

D BETWEEN THUMB AND FOREFINGER, OR BREATHE ON IT. COLOR WILL CHANGE TO BLUE AND THEN RETURN VERIFICATION BOX

	DEPARTMENT	• · · ·	TE OF A		OF VITAL R	ECORDS		
				OF DEATH		State File No.	102 2010 0204	50
DECEDENT'S LEGAL	NAME (FIRST, MIDDLE, LAST)		2. AKA'S (IF ANY	2	Channel and an and a second state	3. DATE OF DEATH	102-2010-0304	55
	NAME (FIRST, MIDDLE, LAST)		2. 10.0 (1 111	,		AUGUST 22, 201	0	
MES F BURKE	5. SOCIAL SECURITY NUMBER	6. DATE OF BIRTH	7, AGE	UND	ER 1 YEAR	AUG031 22, 201	UNDER 1 DAY	
367	S. SOCIAL SECONT I HOMBER		1. HOL	8. MONTHS	9. DAYS	10. HOURS	11. MINUTE	S
ALE	480-34-8481	02-29-1936	74	HOSPITAL		1		
PLACE OF DEATH	OUTPATIENT DEAD ON ARRIVAL		E OR LONG TERM	CARE FACILITY	RESIDENCE			
FACILITY NAME (O	R STREET ADDRESS IF NOT A FACILITY)	LO HOSTIDE TRO		ZIP CODE OR LOCATI	ON OF DEATH	16. COUNTY OF DEA	тн	
A HOSPITAL NOR	THERN ARIZONA HEALTHCARE SYS	TEM	PRESCOTT 8	5313		YAVAPAI		
	AND STATE OR FOREIGN COUNTRY)			TUS AT TIME OF DEAT	H 19. NAME OF SURV	IVING SPOUSE (MAID	EN NAME IF WIFE)	*****
UBUQUE, IOWA			DIVORCED					
DECEDENTS USU	AL RESIDENCE STREET ADDRESS	21. CITY AND COU	INTY	And a second second second second	22. STATE	23. ZIP CODE	24. EVER IN THE U FORCES?	J.S. ARMED
55 PORCUPINE P		CHINO VALLEY			ARIZONA	86323	YES	
WAS DECEDENT C	OF HISPANIC ORIGIN?	26. DECEDENT'S F	RACE(S)	U VIETNAMESE		27. IF AMERICA SPECIFY U	N INDIAN, OR ALAS P TO 4 TRIBES.	KA NATIVE
YES, MEXICAN, ME	HISPANIC OR LATINO KICAN AMERICAN, CHICANO	必 WHITE □ BLACK, AFRICA		SAMOAN OTHER ASIAN (SPI	ECIFY)		NROLLED TRIBE:	CD
YES, PUERTO RICA	N	ASIAN INDIAN	AN			ADDITIONAL T	RIBE:	All states and states
YES, CUBAN YES, OTHER (SPEC		CHINESE		C OTHER PACIFIC IS	LANDER (SPECIFY)	2	ining Berlinsteine Berlinsteine	ALCONTES.
	,	C FILIPINO		and the second second		ADDITIONAL T		1000
UNKNOWN		D JAPANESE		OTHER (SPECIFY)		100 E	8	200
		and the state		ADDITIONAL T		the state		
OCCUPATION CREAN UNKNOWN		0	w	125				
IILITARY			In MOTUFING	AMERICAN INDIAN	OR ALASKA NATIVE			
	FIRST, MIDDLE, LAST)		Carlo Car	ana	& LAST NAME PRIOR	TO FIRST MARRAGE	\leq \geq	- 1 + 1 [.
INKNOWN BURKE			JUANITA BR	OWN	S MAILING ADDRESS			<u> </u>
			POWER OF	Sur States				1
HARON MUELLE	R ESS OF FUNERAL FACILITY		ATTORNEY	35. FUNERAL DIF	, CHINO VALLEY, A	RIZUNA 00323	36 LICENSE NUM	BER
		ADDITION DECOOT	7				F0939	m
RIZONA RUFFNE	R WAKELIN FUNERAL HOME 303 S C	ATION OF 1st DISPOSITION F.			VELINE SR., FUNER			
REMATION		MATORY LLC, PRESCO		NC	ONE			
REMATION	BRADSHAWCKE		DICAL CERTIFICAT	ION SECTION				al a service a
MMEDIATE CAUSE	40. 4		CAUSE OF DEAT	HPARTI			41. APPROXI	
F DEATH							UNKNOW	
UE TO OR AS A	RECTAL CANCER 42, B.		and the second	an ang orangen of a god with a single of the single of	ernengant gebeen over erne standet in Solandary 10% me		43. APPROXI	
ONSEQUENCE OF:	42. B.							
UE TO OR AS A	44. C.				199 aven and community of the second se	80. MANYA BINANA BINANG YAMI AWAMANA BIRAN	45 APPROXI	MATE INTE
DUE TO OR AS A	46. D.	NELLEY ZA PARAMANA MANANA NA MANANA INA AMIN'NA MANANA MANANA		a della para di mana di ta di mandri e meta data.	.		47. APPROXI	MATE INTE
	L		CAUSE OF DEAT	H PART II		The Party of the Second	Autoria (Staria Staria	en al consta
	ANT CONDITIONS CONTRIBUTING TO DEAT	H BUT NOT RESULTING IN T		49. INJURY?		ORK? 51. MANNER OF		E OF DEAT
JNDERLYING CAUSE	S GIVEN ABOVE			NO	NO	NATURAL DE	and the second se	IL ADI E TO
				53. WAS AN AUT	FOPSY PERFORMED?	COMPLETE	PSY FINDINGS AVA THE CAUSE OF DEA	TH?
				NO				
1 (08 1 1 Phile 199				EATH CERTIFICATION PERSON COMPLETING	CAUSE OF DEATH	520 - 380 P.L.	56 DATE CERTIF	IED
ue to the cause(s) an	/Nurse Practitioner - To the best of my knowled d manner stated.		55. NAME OF	Chook COMPLETING	CAUSE OF DEATH		SO. DATE CERTIF	
□ Medical Examiner/T	ribal Law Enforcement Authority - On the basis	of examination,						
and/or investigation, in the cause(s) and mani	my opinion, death occurred at the time, date, a ner stated.	and place, and due to	R. J. JELINI	EK MD			08-24-2010	
			58. NAME OF			nandra da ya mada da casha a casha an	59. DATE REGIST	ERED
57. CERTIFIER'S ADD								

G5886704

This is a true certification of the facts on file with the OFFICE OF VITAL RECORDS, ARIZONA DEPARTMENT OF HEALTH SERVICES, PHOENIX, ARIZONA issued under the authority of A.R.S. 36-341, and by direction of:

Tatricia adams

PATRICIA ADAMS ASSISTANT STATE REGISTRAR

This copy not valid unless prepared on a form displaying the State Seal and impressed with the raised seal of the issuing agency.

ANY ALTERATION OR ERASURE VOIDS THIS DOCUMENT



Codicil to James F. Burke will & Testament November 26, 2008

I James F. Burke Submit this codicil to my will on this date it pertains to the mining claim's only I appoint Sharon Ann Mueller and Bryan Timm as executors of my joint tenancy-mining claims.

- 1. Crazy 8
- Crazy 8 new 2.
- 3. Golden venture #1
- 4. New England Gulch note has been sold
- 5. Ston's roost 1&2
- 6. Ston's Hidde Hole
- 7. Sharon's association note has been sold
- 8. Lucky Kathy
- 9. The Twin's

Upon my death executorship will revert to the above named person's

Further it is agreed upon that if any of the above locators wish to relinquish their rights it can be done for an

Agreeable price, it can be done by signature by mutual agreement of both parties.

James F. Burke aka Stonyjim Burke

Thank SJBruk.

RECORDERS MEMO: LEGIBILITY QUESTIONABLE FOR GOOD REPRODUCTION

201

FB

23

----! U7

ENIX, ARIZONA

State of o: Devember SmonMueller :03% LIM2: Notary Fublic . alt OFFICIAL SEAL KRISTIN R. VICENTE NOTARY PUBLIC - State of Arizona YAVAPAI COUNTY My Comm. Expires July 24, 2009

STATE OF } ss. County OF } Witness mu hand and official Seal. Indexed Deged Blotted	I hereby certify that filed for record in State of County Recorder By Depu	Count	Fre	No, Book Page Date: Request of;
When Recorded, mail to: B. Ti	MM, P.O. BOX 11468	, PRESCOTT AZ 81	0314	
	QUITCLAI	M DEED		
Ten Dollars, and other vi guitclaim unto <u>Patre</u> 86314 all right, title and inke	iECK aluable consideration icia Lixin Heck, 35 rest in that certain p	the undersigned, s, do hereby rel ior N LYNN DR, roperty situated in	ease, ren Prescott	VALLEY AZ
State of Anzona	_ and described as	follows:		
AMC # 356 825	nge 2W Section 32/ A der Dala: Book 330	4 - Page 9210	PHOEN	BLM AZ S 2011 FEB
Darea.	Ŕ	ELEASOR /- "	ART	23 A
STATE OF AVIZONO LOUNTY OF YANapa		BEMENT	ZONA	₽ 56
	appeared <u>Rober</u> appeared <u>Robe</u> red in and who execut	rt L Heureading	instrum	the undersigned me known to be ent. and acknowledged
M& commission expres:	NOV 11, 2013	(Notary Rublic	impe	SM
TARA SI Notary Publi Yavapai My Commiss NOVEMBE	c - Arizona County sion Expires	0		
	and the second	3/2/11 AT		

.

,

B. Timm

P.O. Box 11468

Prescott, Arizona 86304-1468

Space above for Recorder's use only

QUITCLAIM DEED

For the consideration of ten dollars (\$10.00), and other valuable consideration, the receipt and sufficiency of which is hereby acknowledged, <u>Bryan Timm on the behalf of James F.</u> <u>Burke</u>, (hereinafter, "Grantor"), hereby quit claim to <u>Bryan Timm</u>, fifty percent of the right, title, and interest in and to each of the following mining claims situated in Yavapai County, Arizona described in Exhibit "A," hereto, which is hereby incorporated by reference herein and described as follows:

Stons Hidde Hole AMC 356822

Stons Roost # 1 & 2 AMC 356823

Dated this // Day of February, 20 11.

GRANTOR:

(Signature)

ACKNOWLEDGEMENT

STATE OF ARIZONA)

County of Yavapai)

This instrument was subscribed, sworn to, and acknowledged before me this $\frac{11^{44}}{100}$ day of $\frac{10^{44}}{100}$ day $\frac{10^{44}$

NINIA

My Commission Expires:

Notary Public



23

A 1:5

3/2/11 AT

B. Timm

P.O. Box 11468

Prescott, Arizona 86304-1468

Space above for Recorder's use only

QUITCLAIM DEED

For the consideration of ten dollars (\$10.00), and other valuable consideration, the receipt and sufficiency of which is hereby acknowledged, Bryan Timm on the behalf of James F. Burke ____, (hereinafter, "Grantor"), hereby quit claim to ___Jackie L. Timm ____, thirty three point three percent of the right, title, and interest in and to the mining claim situated in Yavapai County, Arizona described in Exhibit "A," hereto, which is hereby incorporated by reference herein and described as follows:

Golden Venture #1 AMC: 356824

For the consideration of ten dollars (\$10.00), and other valuable consideration, the receipt and sufficiency of which is hereby acknowledged, _____ Bryan Timm on the behalf of James F. Burke , (hereinafter, "Grantor"), hereby quit claim to ______ Jackie L. Timm , twenty five percent of the right, title, and interest in and to the mining claim situated in Yavapai County, Arizona described in Exhibit "A," hereto, which is hereby incorporated by reference herein and described as follows:

Crazy 8 # 1-2-3-4 AMC 356825

Dated this 11 Day of February 2011.

GRANTOR:

(Signature)

ACKNOWLEDGEMENT

D

S

STATE OF ARIZONA)

County of Yavapai)

This instrument was subscribed, sworn to, and ack	nowledged before me this <u>IIH</u> day of
<u>FLDNUARY</u> 20/L, by <u>Bryan Tmm</u> .	<u>Altonia Hari</u>
My Commission Expires. <u>MINE 35</u> 20/4	Notary Public
3/2/11 AT	OFFICIAL SEAL GLORIA H. RUIZ NOTARY PUBLIC - State of Arizona YAVAPAI COUNTY My Comm. Expires June 25, 2014

B. Timm

P.O. Box 11468

Prescott, Arizona 86304-1468

Space above for Recorder's use only

QUITCLAIM DEED

For the consideration of ten dollars (\$10.00), and other valuable consideration, the receipt and sufficiency of which is hereby acknowledged, <u>**Bryan Timm on the behalf of James F.</u> Burke**, (hereinafter, "Grantor"), hereby quit claim to <u>**Jackie L. Timm**</u>, fifty percent of the right, title, and interest in and to each of the following mining claims situated in Yavapai County, Arizona described in Exhibit "A," hereto, which is hereby incorporated by reference herein and described as follows:</u>

The Twins AMC 356826

Lucky Kathy AMC 356827

Dated this 11 Day of February, 20 11.

GRANTOR:


(Signature)

ACKNOWLEDGEMENT

	S	T	A'	ΤE	OF	AR	IZO	NA)
--	---	---	----	----	----	----	-----	----	---

County of Yavapai)

Notary Public My Commission Expires: (



....

3/2/11 AT

B. Timm

P.O. Box 11468

Prescott, Arizona 86304-1468

Space above for Recorder's use only

LETTER OF RELINQUISHMENT

We, Sharon A. Mueller and Bryan Timm as legal executors of James F. Burke joint tenancy-mining claims herby relinquish **James F. Burke** from all right, title, and interest in and to the mining claims situated in Yavapai County, Arizona described in this letter of relinquishment hereto, which is hereby incorporated by reference herein and described as follows:

CLAIM NAME	AMC	RECORDER DATA	TWP	RN	IG SEC	
<u>Stons Hidde Hole</u>	356822	Book 3550 – Pg 479	13N	2W	20/21 28/29	9
Stons Roost # 1&2	356823	Book 3429 – Pg 362	13N	2W	20/29	
<u>Golden Venture # 1</u>	356824	Book 3096 – Pg 774	12.5N	2W	26	201
<u>Crazy 8 # 1-2-3-4</u>	356825	Book 3304 - Pgs 9/10	13N	2W	32/33	RECEI Z STA
The Twins	356826	Book 2890 – Pg 51	12.5N	2W	25/26	> CE
Lucky Kathy	356827	Book 2890 – Pg 53	13N	2W	32	7 FICE

Executors:

Muelle Date: 2-18-2011 Sharon A. Mueller

1 Cim Date: 2/18/2011 Brvan Timm

OUNT

My Comm. Explicit Feb. 14, 2014

ACKNOWLEDGEMENT

STATE OF ARIZONA)

County of Yavapai)

This instrument was subscribed, sworn to, and acknown 2011, by Sharon & Mullar & Bryan Tim	wledged before me this <u>18</u> day of <u>Feb</u>
- My Commission Expires: <u>アチカ 1 4 20 14</u>	Notary Public OFFICIAL SEAL KATRINA HIXON

3/2/11 AT

United States Department of the Interior Bureau of Land Management LANDS/RECREATION & PLANNING ONE N CENTRAL AVE PHOENIX, AZ 85004 -2203

Phone:

No:

2297852

Receipt

Transaction #: 2370301 Date of Transaction: 02/23/2011

CUSTOMER:

BRYAN T TIMM PO BOX 11468 PRESCOTT,AZ 86304-1468 US

LINE #	QTY	DESCRIPTION	REMARKS	UNIT PRICE	TOTAL
1	1.00	LOCATABLE MINERALS / MINING CLAIMS-NOT NEW-UNADJUD,ONE AUTH NO. ONLY / MINING CLAIM MONEY RECEIVED CASES: AMC356822/\$70.00	TRF-7	- n/a -	70.00
	· · · · · · · · · · · · · · · · · · ·		ТОТА	L:	\$70.00

	PAYMENT INFORMATION								
1	AMOUNT:	70.00	POSTMARKED:	N/A					
	TYPE:	CHECK	RECEIVED:	02/23/2011					
	CHECK NO:	1505							
		TIMM, BRYAN T PO BOX 11468 PRESCOTT AZ 86304-1468 US							

REMARKS

This receipt was generated by the automated BLM Collections and Billing System and is a paper representation of a portion of the official electronic record contained therein.

NOTICE!!

These documents have been scanned!

Do not place un-scanned documents beneath this notice!

Do not remove this notice from this file!

GPO Jacket No. 560-102 Print Order 61540 Rise Business Services, LLC Job=AZ15 6/6/2019

Box Number= AZ15124

Claim Begin-End: AMC356822-AMC356827

4 Annual Filings



AZ15124-2 AMC356821-AMC357097

Form 3830-2 (January 2017)		UNITED STATES DEPARTMENT OF THE INTERIOR BUREAU OF LAND MANAGEMENT MAINTENANCE FEE WAIVER CERTIFICATION SEE INSTRUCTIONS ON PAGE 2	356822 335 414 FORM APPROVED OMB NO. 1004-0114 Expires: January 31, 2020
1. This small mi	ner waiv	er is filed for the assessment year beginning on September 1, 2019 and ending on September	1, 2020 .
2. The undersign	ned and a	all related parties owned ten or fewer mining claims, mill, or tunnel sites located and maintained of	on Federal lands in the United States
of America or	Septem	ber 1, 2019	
3. The undersig	ned have	performed the assessment work required by law for each mining claim listed prior to filing this w	aiver and understand that by filing this form,
the undersign	ed must f	file an affidavit of assessment work with the Bureau of Land Management (BLM) by the December	er 30th following the filing of this waiver.
-		rstand that if the assessment work obligation has not yet come due under 30 U.S.C. 28 (for those of	

a notice of intent to hold reciting this condition must be recorded by the December 30th following the filing of this waiver.

5. The undersigned understand that mill and tunnel sites may also be listed on this waiver and be waived from payment of the maintenance fee, and that a notice of intent to hold for these sites is required to be filed with the BLM by the December 30th following the filing of this waiver.

6. The undersigned understand and acknowledge that pursuant to 43 U.S.C. 1212 and 18 U.S.C. 1001, the filing or recording of a false, fictitious, or fraudulent document with the BLM may result in a fine of up to \$250,000, a prison term not to exceed five years, or both.

7. The mining claims, mill or tunnel sites for which this waiver from payment of the maintenance fees is requested are:

+ of Owners + per claim	CLAIM OR SITE NAME	BLM RECORDATION SERIAL NUMBER
1.DStTONS HIDDE	HOLE	✓ AMC 356822
2.º STONS ROOST	#1&2	AMC 356823
3.3 GOLDEN VENT	URE # 1	AMC 3568240 🗃
4.4 CRAZY 8 # 1 - 2	2 - 3 - 4	AMC 356825
5. THE TWINS		AMC 356826
6. LUCKY KATHY	·	AMC 356827 5
7. ^v J&B MINING CI	LAIM	AMC 335414
8.		
9.	ENTERED SEP 1 7 2019	A OCE
10.	AC 483 BB	

The owner(s) (claimants) of the above mining claims and sites are:

(Owner's Name - Please Print)		(Own	ner's Signature)	
P. O. BOX 2041		CHINO VALLEY	AZ	86323
(Owner's Mailing Address)		(City)	(State)	(Zip Code)
BRYAN T. TIMM		Bryan T.T.	in	
(Owner's Name - Please Print)		(Own	ner's Signature)	
P. O. BOX 11468	V	PRESCOTT	AZ	86304
(Owner's Mailing Address)		(City)	(State)	(Zip Code)
JACKIE L. TIMM #3 - 7		Jachi L. Tin	m	
(Owner's Name - Please Print)		(Own	ner's Signature)	
P. O. BOX 11468	/	PRESCOTT	AZ	86304
(Oumon's Mailing Addusse)		(City)	(State)	(Zip Code)
(Owner's Mailing Address)				
		Ratiiran S. H	ente -	
		Patricen S. H	er's Signature)	
PATRICIA L. HECK 🖏		PRESCOTT VALLEY	her's Signature) AZ	86314

(Owner's Name - Please Print)	(Owr	ner's Signature)	
(Owner's Mailing Address)	(City)	(State)	(Zip Code)
(Owner's Name - Please Print)	(Owr	ner's Signature)	
(Owner's Mailing Address)	(City)	(State)	(Zip Code)
(Owner's Name - Please Print)	(Owr	ner's Signature)	
(Owner's Mailing Address)	(City)	(State)	(Zip Code)
(Owner's Name - Please Print)	(Own	ner's Signature)	
(Owner's Mailing Address)	(City)	(State)	(Zip Code)

18 U.S.C. 1001 and 43 U.S.C. 1212 make it a crime for any person knowingly and willfully to make to any department or agency of the United States any false, fictitious or fraudulent statements or representations as to any matter within its jurisdiction.

INSTRUCTIONS

- 1. This certification is made under the provisions of 43 U.S.C. § 1744 and 30 U.S.C. §28-28k and the regulations thereunder (43 CFR Part 3830).
- 2. The claimant(s) must fill in the dates in paragraph 1 for the beginning and ending of the assessment year for which this waiver is sought.
- 3. The claimant(s) must fill in the date in paragraph 2 for the beginning of the assessment year for which this waiver is sought.
- 4. All claim and site names and BLM serial numbers must be listed for the mining claims, mill sites, and tunnel sites for which the waiver is sought.
- 5. All owners of the mining claims, mill sites, and tunnel sites and their addresses must be given.
- 6. This waiver form must be signed by all the claimants or their designated agent, in original form. If an agent is designated, a notarized designation of agent, signed by all of the claimants with proper address given, must be submitted with this waiver.
- 7. This form must be filed no later than September 1st for the upcoming assessment year in the BLM State Office where the mining claims or sites are recorded, or the waiver cannot be granted by the BLM. (Example: To obtain a waiver for the assessment year 2012, which begins on September 1, 2011, you must qualify for and file for a waiver no later than September 1, 2011, in the proper BLM State Office.)
- 8. For all mining claims which require assessment work, you must record an affidavit of labor on or before the December 30th immediately following the filing of this waiver. For all other mining claims or sites waived, you must record a notice of intent to hold on or before the December 30th immediately following the filing of this waiver.
- 9. Mill and tunnel sites may also be listed on this waiver and be waived from payment of the maintenance fee. A notice of intent to hold for these sites is required to be filed by the December 30th following the filing of this waiver.

orm 3830-2	
(January 2017)	

DEPARTMENT OF THE INTERIOR BUREAU OF LAND MANAGEMENT

UNITED STATES

MAINTENANCE FEE WAIVER CERTIFICATION



SEE INSTRUCTIONS ON PAGE 2

1. This small miner waiver is filed for the assessment year beginning on September 1, 2018 and ending on September 1, 2019

2. The undersigned and all related parties owned ten or fewer mining claims, mill, or tunnel sites located and maintained on Federal lands in the United States of America on September 1, 2018

3. The undersigned have performed the assessment work required by law for each mining claim listed prior to filing this waiver and understand that by filing this form, the undersigned must file an affidavit of assessment work with the Bureau of Land Management (BLM) by the December 30th following the filing of this waiver.

4. The undersigned understand that if the assessment work obligation has not yet come due under 30 U.S.C. 28 (for those claims in their first assessment year only), a notice of intent to hold reciting this condition must be recorded by the December 30th following the filing of this waiver.

5. The undersigned understand that mill and tunnel sites may also be listed on this waiver and be waived from payment of the maintenance fee, and that a notice of intent to hold for these sites is required to be filed with the BLM by the December 30th following the filing of this waiver.

6. The undersigned understand and acknowledge that pursuant to 43 U.S.C. 1212 and 18 U.S.C. 1001, the filing or recording of a false, fictitious, or fraudulent document with the BLM may result in a fine of up to \$250,000, a prison term not to exceed five years, or both.

7. The mining claims, mill or tunnel sites for which this waiver from payment of the maintenance fees is requested are:

CLAIM OR SITE NAME		BLM RECORDATION SERIAL NUMBER		
1. LUCKY KATHY	AMC 356	827		
2.				
3.				
4.	е.			
5.		-7 -2 -	TU .	
6.			ζ	
7.		EN	470	
8.		× - 4	A CE	
9.		ARIZ P	1Z	
10.			20	
The owner(s) (claimants) of the above mining claims and sites are:			5	
	1	E 1	13	
BRYAN T. TIMM	Buya C.C.	~		
(Owner's Name - Please Print)		Owner's Signature)		
P. O. BOX 11468	PRESCOTT	AZ	86304	
(Owner's Mailing Address)	(City)	(State)	(Zip Code)	
JACKIE L. TIMM	Arel I To	-		
(Owner's Name - Please Print)	- Juchu P. IIV	Owner's Signature)		
P. O. BOX 11468	PRESCOTT	AZ	86304	
(Owner's Mailing Address)	(City)	(State)	(Zip Code)	
(Owner's Name - Please Print)	((Owner's Signature)		
(Owner's Mailing Address)	(City)	(State)	(Zip Code)	
(Owner's Name - Please Print)	((Owner's Signature) Act13 Correc	RE ted.	
(Owner's Mailing Address)	(City)	OCT 2	018 (Zip Code)	
(Continued on page 2)		BY: CB		

. .

	9.			
(Owner's Name - Please Print)	(Owner's Signature)			
(Owner's Mailing Address)	(City)	(State)	(Zip Code)	
(Owner's Name - Please Print)	(Оwп	ner's Signature)		
(Owner's Mailing Address)	(City)	(State)	(Zip Code)	
(Owner's Name - Please Print)	(Own	er's Signature)		
(Owner's Mailing Address)	(City)	(State)	(Zip Code)	
(Owner's Name - Please Print)	(Own	er's Signature)		
(Owner's Mailing Address)	(City)	(State)	(Zip Code)	

18 U.S.C. 1001 and 43 U.S.C. 1212 make it a crime for any person knowingly and willfully to make to any department or agency of the United States any false, fictitious or fraudulent statements or representations as to any matter within its jurisdiction.

INSTRUCTIONS

- 1. This certification is made under the provisions of 43 U.S.C. § 1744 and 30 U.S.C. §28-28k and the regulations thereunder (43 CFR Part 3830).
- 2. The claimant(s) must fill in the dates in paragraph 1 for the beginning and ending of the assessment year for which this waiver is sought.
- 3. The claimant(s) must fill in the date in paragraph 2 for the beginning of the assessment year for which this waiver is sought.
- 4. All claim and site names and BLM serial numbers must be listed for the mining claims, mill sites, and tunnel sites for which the waiver is sought.
- 5. All owners of the mining claims, mill sites, and tunnel sites and their addresses must be given.
- 6. This waiver form must be signed by all the claimants or their designated agent, in original form. If an agent is designated, a notarized designation of agent, signed by all of the claimants with proper address given, must be submitted with this waiver.
- 7. This form must be filed no later than September 1st for the upcoming assessment year in the BLM State Office where the mining claims or sites are recorded, or the waiver cannot be granted by the BLM. (Example: To obtain a waiver for the assessment year 2012, which begins on September 1, 2011, you must qualify for and file for a waiver no later than September 1, 2011, in the proper BLM State Office.)
- 8. For all mining claims which require assessment work, you must record an affidavit of labor on or before the December 30th immediately following the filing of this waiver. For all other mining claims or sites waived, you must record a notice of intent to hold on or before the December 30th immediately following the filing of this waiver.
- 9. Mill and tunnel sites may also be listed on this waiver and be waived from payment of the maintenance fee. A notice of intent to hold for these sites is required to be filed by the December 30th following the filing of this waiver.



United States Department of the Interior

BUREAU OF LAND MANAGEMENT Arizona State Office One North Central Avenue, Suite 800 Phoenix, Arizona 85004-4427 www.blm.gov/az/

In Reply Refer To: 3800 (9200) PB AMC335414, AMC356822



CERTIFIED MAIL - RETURN RECEIPT REQUESTED No. 9214 8901 9403 8373 5629 92

NOTICE

BRYAN T AND JACKIE L. TIMM PO BOX 11468 PRESCOTT, AZ 86304-1468 This Notice Affects Those Claims Shown in the Block Below.

AMC335414, AMC356822, AMC356823, AMC356824, AMC356825, AMC356826, AMC356827, J&B MINING CLAIM; STONS HIDDE HOLE; STON'S ROOST #1 & #2; GOLDEN VENTURE #1; CRAZY 8-1-2-3-4; THE TWINS; LUCKY KATHY;

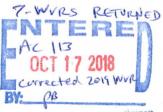
Maintenance Fee Waiver Held for Rejection


This office received the Maintenance Fee Waiver Certification (waiver) for the above listed mining claim(s). The waiver is not properly completed and does not meet the annual filing requirements.

In accordance with 43 Code of Federal Regulations (CFR) 3835.10, the name, address, and original signatures of all owners of the mining claim must be included on the waiver form. Please correct the discrepancy as noted below:

The waiver was filed on a form that has expired. You must provide the waiver information on the enclosed current form.

In order to correct the defect in the waiver, per 43 CFR 3835.93, you must provide this office with the requested information within 60 days of your receipt of this notice. If you are unable to provide this information, you have the option of paying the annual maintenance fee of \$155 per claim (\$155 per 20 acres for placer claims larger than 20 acres). If we do not receive the requested corrections or the maintenance fees within the 60 day time frame, the claim(s) will be declared forfeited and closed.





• - •	UTED STATES		IN A	Mc 35	56 B	27-
10111 5850-2	ENT OF THE INTERIOR F LAND MANAGEMENT					
	EE WAIVER CERTIFICATIO	N C	m	OMB]		OVED 04-0114 er 31, 2016
SEE INSTR	RUCTIONS ON PAGE 2	Ũ	CURE			ted 2019 WVR RECT
 This small miner waiver is filed for the assessment The undersigned and all related parties owned tere of America on September 1, 2018 The undersigned have performed the assessment the undersigned must file an affidavit of assessment a notice of intent to hold reciting this condition m The undersigned understand that mill and tunnel intent to hold for these sites is required to be filed The undersigned understand and acknowledge the document with the BLM may result in a fine of u The mining claims, mill or tunnel sites for which 	n or fewer mining claims, mill, or tur work required by law for each mining ent work with the Bureau of Land Ma at work obligation has not yet come d nust be recorded by the December 300 sites may also be listed on this waive l with the BLM by the December 300 at pursuant to 43 U.S.C. 1212 and 18 p to \$250,000, a prison term not to ex	nel sites located g claim listed pr nagement (BLM ue under 30 U.S th following the r and be waived h following the U.S.C. 1001, th aceed five years,	and maintained of ior to filing this wa by the December C. 28 (for those of filing of this waive from payment of t filing of this waiver e filing or recordin or both.	n Federal land iver and under 30th followi aims in their r. he maintenan	Is in the erstand the fing the fi first asso ce fee, a	United States nat by filing this form ling of this waiver. essment year only), nd that a notice of
CLAIM OR S	SITE NAME		BLM REC	ORDATION	SERI	AL NUMBER
LUCKY KATHY		-	AMC 356827	(9,	21	
2.						
3.						
4.						
5.				PHO		
6.				200	>	20
7.				NIX.	0	Ĩ.
8.				A u		N N
9.				ARIZ	1	6
10.	8			N N		
				D N		
The owner(s) (claimants) of the above mining claims	and sites are:	,				
BRYAN T. TIMM		Bunn	11mm			
(Owner's Name - Please P	rint)	1-1	(Owner	's Signature)		
P. O. BOX 11468	PR	ESCOTT			AZ	86304
(Owner's Mailing Addre	ss)	(C	ity)	(State)	(Zip Code)
JACKIE L. TIMM		Jack	- L. Ton	V		
(Owner's Name - Please P	,		(Owner	's Signature)		
P. O. BOX 11468		ESCOTT			AZ	86304
(Owner's Mailing Addre	ss)	(C	ity)	()	State)	(Zip Code)
(Owner's Name - Please P	rint)		(Owner	's Signature)		

(o wher o reade r reade r rain)	(omer objinduo)		
(Owner's Mailing Address)	AZ483 (City) 247 - Exp from (State) (Zip Code) ENTERED INTO COMPLITED		
(Owner's Name - Please Print)	(Owner's Signature)		
(Owner's Mailing Address)	(City) (State) (Zip Code)		

(Owner's Name - Please Print)	(Own	er's Signature)	
(Owner's Mailing Address)	(City)	(State)	(Zip Code)
(Owner's Name - Please Print)	(Own	er's Signature)	
(Owner's Mailing Address)	(City)	(State)	(Zip Code)
(Owner's Name - Please Print)	(Own	er's Signature)	
(Owner's Mailing Address)	(City)	(State)	(Zip Code)
(Owner's Name - Please Print)	. (Оwп	er's Signature)	
(Owner's Mailing Address)	(City)	(State)	(Zip Code)

18 U.S.C. 1001 and 43 U.S.C. 1212 make it a crime for any person knowingly and willfully to make to any department or agency of the United States any false, fictitious or fraudulent statements or representations as to any matter within its jurisdiction.

INSTRUCTIONS

- 1. This certification is made under the provisions of 43 U.S.C. § 1744 and 30 U.S.C. §28-28k and the regulations thereunder (43 CFR Part 3830).
- 2. The claimant(s) must fill in the dates in paragraph 1 for the beginning and ending of the assessment year for which this waiver is sought.
- 3. The claimant(s) must fill in the date in paragraph 2 for the beginning of the assessment year for which this waiver is sought.
- 4. All claim and site names and BLM serial numbers must be listed for the mining claims, mill sites, and tunnel sites for which the waiver is sought.
- 5. All owners of the mining claims, mill sites, and tunnel sites and their addresses must be given.
- 6. This waiver form must be signed by all the claimants or their designated agent, in original form. If an agent is designated, a notarized designation of agent, signed by all of the claimants with proper address given, must be submitted with this waiver.
- 7. This form must be filed no later than September 1st for the upcoming assessment year in the BLM State Office where the mining claims or sites are recorded, or the waiver cannot be granted by the BLM. (Example: To obtain a waiver for the assessment year 2012, which begins on September 1, 2011, you must qualify for and file for a waiver no later than September 1, 2011, in the proper BLM State Office.)
- 8. For all mining claims which require assessment work, you must record an affidavit of labor on or before the December 30th immediately following the filing of this waiver. For all other mining claims or sites waived, you must record a notice of intent to hold on or before the December 30th immediately following the filing of this waiver.
- 9. Mill and tunnel sites may also be listed on this waiver and be waived from payment of the maintenance fee. A notice of intent to hold for these sites is required to be filed by the December 30th following the filing of this waiver.

Form 3830-2	
(January 2017)	

UNITED STATES DEPARTMENT OF THE INTERIOR BUREAU OF LAND MANAGEMENT

MAINTENANCE FEE WAIVER CERTIFICATION



FORM APPROVED OMB NO. 1004-0114 Expires: January 31, 2020

303

SEE INSTRUCTIONS ON PAGE 2

1. This small miner waiver is filed for the assessment year beginning on September 1, 2018 and ending on September 1, 2019

2. The undersigned and all related parties owned ten or fewer mining claims, mill, or tunnel sites located and maintained on Federal lands in the United States of America on September 1, 2018

3. The undersigned have performed the assessment work required by law for each mining claim listed prior to filing this waiver and understand that by filing this form, the undersigned must file an affidavit of assessment work with the Bureau of Land Management (BLM) by the December 30th following the filing of this waiver.

4. The undersigned understand that if the assessment work obligation has not yet come due under 30 U.S.C. 28 (for those claims in their first assessment year only), a notice of intent to hold reciting this condition must be recorded by the December 30th following the filing of this waiver.

5. The undersigned understand that mill and tunnel sites may also be listed on this waiver and be waived from payment of the maintenance fee, and that a notice of intent to hold for these sites is required to be filed with the BLM by the December 30th following the filing of this waiver.

6. The undersigned understand and acknowledge that pursuant to 43 U.S.C. 1212 and 18 U.S.C. 1001, the filing or recording of a false, fictitious, or fraudulent document with the BLM may result in a fine of up to \$250,000, a prison term not to exceed five years, or both.

7. The mining claims, mill or tunnel sites for which this waiver from payment of the maintenance fees is requested are:

CLAIM OR SITE NAME	BLM	RECORDATION SERIA	AL NUMBER
1. THE TWINS	AMC 356	826	
2.			
3.			
4.			
5.			10
5.		HO	2
7.		N 8	N S S S
3.		× _ 0	2C
9.		20	iZ Si
10.			B
The owner(s) (claimants) of the above mining claims and sites are:			
The owner(s) (claimants) of the above mining claims and sites are.		A Su	
BRYAN T. TIMM	han TT	Cu	
(Owner's Name - Please Print)	program 1.	Owner's Signature)	
P. O. BOX 11468	PRESCOTT	AZ	86304
(Owner's Mailing Address)	(City)	(State)	(Zip Code)
JACKIE L. TIMM	Oachi I T	m	
(Owner's Name - Please Print)		Owner's Signature)	
P. O. BOX 11468	PRESCOTT	AZ	86304
(Owner's Mailing Address)	(City)	(State)	(Zip Code)
(Owner's Name - Please Print)	(Owner's Signature)	
(Owner's Mailing Address)	(City)	(State)	(Zip Code)
(Owner's Name - Please Print)		Owner's Signature)	
		NIERE	
(Owner's Mailing Address)	(City)	ACIUS (State)	(Zip Code)
(Continued on page 2)		Corrected 2014 WVR	

(Owner's Name - Please Print)	(Own	ner's Signature)	
(Owner's Mailing Address)	(City)	(State)	(Zip Code)
(Owner's Name - Please Print)	(Own	ner's Signature)	
(Owner's Mailing Address)	(City)	(State)	(Zip Code)
(Owner's Name - Please Print)	(Own	ner's Signature)	
(Owner's Mailing Address)	(City)	(State)	(Zip Code)
(Owner's Name - Please Print)	(Owr	ner's Signature)	
(Owner's Mailing Address)	(City)	(State)	(Zip Code)

18 U.S.C. 1001 and 43 U.S.C. 1212 make it a crime for any person knowingly and willfully to make to any department or agency of the United States any false, fictitious or fraudulent statements or representations as to any matter within its jurisdiction.

INSTRUCTIONS

- 1. This certification is made under the provisions of 43 U.S.C. § 1744 and 30 U.S.C. §28-28k and the regulations thereunder (43 CFR Part 3830).
- 2. The claimant(s) must fill in the dates in paragraph 1 for the beginning and ending of the assessment year for which this waiver is sought.
- 3. The claimant(s) must fill in the date in paragraph 2 for the beginning of the assessment year for which this waiver is sought.
- 4. All claim and site names and BLM serial numbers must be listed for the mining claims, mill sites, and tunnel sites for which the waiver is sought.
- 5. All owners of the mining claims, mill sites, and tunnel sites and their addresses must be given.
- 6. This waiver form must be signed by all the claimants or their designated agent, in original form. If an agent is designated, a notarized designation of agent, signed by all of the claimants with proper address given, must be submitted with this waiver.
- 7. This form must be filed no later than September 1st for the upcoming assessment year in the BLM State Office where the mining claims or sites are recorded, or the waiver cannot be granted by the BLM. (Example: To obtain a waiver for the assessment year 2012, which begins on September 1, 2011, you must qualify for and file for a waiver no later than September 1, 2011, in the proper BLM State Office.)
- 8. For all mining claims which require assessment work, you must record an affidavit of labor on or before the December 30th immediately following the filing of this waiver. For all other mining claims or sites waived, you must record a notice of intent to hold on or before the December 30th immediately following the filing of this waiver.
- 9. Mill and tunnel sites may also be listed on this waiver and be waived from payment of the maintenance fee. A notice of intent to hold for these sites is required to be filed by the December 30th following the filing of this waiver.



United States Department of the Interior

BUREAU OF LAND MANAGEMENT Arizona State Office One North Central Avenue, Suite 800 Phoenix, Arizona 85004-4427 www.blm.gov/az/

In Reply Refer To: 3800 (9200) PB AMC335414, AMC356822



CERTIFIED MAIL - RETURN RECEIPT REQUESTED No. 9214 8901 9403 8373 5629 92

NOTICE

BRYAN T AND JACKIE L. TIMM PO BOX 11468 PRESCOTT, AZ 86304-1468 This Notice Affects Those Claims Shown in the Block Below.

AMC335414, AMC356822, AMC356823, AMC356824, AMC356825, AMC356826, AMC356827, J&B MINING CLAIM; STONS HIDDE HOLE; STON'S ROOST #1 & #2; GOLDEN VENTURE #1; CRAZY 8-1-2-3-4; THE TWINS; LUCKY KATHY;

Maintenance Fee Waiver Held for Rejection


This office received the Maintenance Fee Waiver Certification (waiver) for the above listed mining claim(s). The waiver is not properly completed and does not meet the annual filing requirements.

In accordance with 43 Code of Federal Regulations (CFR) 3835.10, the name, address, and original signatures of all owners of the mining claim must be included on the waiver form. Please correct the discrepancy as noted below:

The waiver was filed on a form that has expired. You must provide the waiver information on the enclosed current form.

In order to correct the defect in the waiver, per 43 CFR 3835.93, you must provide this office with the requested information within 60 days of your receipt of this notice. If you are unable to provide this information, you have the option of paying the annual maintenance fee of \$155 per claim (\$155 per 20 acres for placer claims larger than 20 acres). If we do not receive the requested corrections or the maintenance fees within the 60 day time frame, the claim(s) will be declared forfeited and closed.





		200			
	ED STATES	Les (Son	An.	- 251	822
Form 5650-2	T OF THE INTERIOR	\bigcirc	pim		020
(October 2013) BUREAU OF I	LAND MANAGEMENT			FORM APPR	OVED
MAINTENANCE FE	WAIVER CERTIFICAT	ION		OMB NO. 10 pires: Octobe	
	CTIONS ON PAGE 2		Cured 10/15	18-Correcto	2019 WVR REC
 This small miner waiver is filed for the assessment The undersigned and all related parties owned ten of of America on September 1, 2018 	year beginning on September 1, r fewer mining claims , mill, or	2018 and en tunnel sites locate	ding on September 1, <u>20</u> d and maintained on Feder	19 Acres 19 ral lands in the	United States
The undersigned have performed the assessment we the undersigned must file an affidavit of assessment	work with the Bureau of Land	Management (BL)	M) by the December 30th	following the fi	ling of this waiver.
 The undersigned understand that if the assessment a notice of intent to hold reciting this condition must 				n their first asso	essment year only).
5. The undersigned understand that mill and tunnel sit				ntenance fee, a	nd that a notice of
intent to hold for these sites is required to be filed v				internarioe roe, a	na mar a notice of
6. The undersigned understand and acknowledge that	pursuant to 43 U.S.C. 1212 and	18 U.S.C. 1001, t	he filing or recording of a	false, fictitious,	or fraudulent
document with the BLM may result in a fine of up t					
7. The mining claims, mill or tunnel sites for which th	is waiver from payment of the r	maintenance fees is	s requested are:		
CLAIM OR SI	ΓΕ ΝΑΜΕ		BLM RECORDA	TION SERIA	AL NUMBER
1. THE TWINS		/	AMC 356826	913)	
2.			(
3.				_	
4.				00	
5.			Но	8 3	
5.			m	NG XZ	72
7.			NIX,	0	CE
8.			AR		
9.			ZC	· · · · · · · · · · · · · · · · · · ·	8
10.			ONA	N 0	
The owner(s) (claimants) of the above mining claims a	nd sites are:			N	
*		1	~ _		
BRYAN T. TIMM		Jam 1	1mm		
(Owner's Name - Please Prin	nt)	0	(Owner's Sign	nature)	
P. O. BOX 11468	1	PRESCOTT		AZ	86304
(Owner's Mailing Address)	(0	City)	(State)	(Zip Code)
T JACKIE L. TIMM		A 0'	1 7		
(Owner's Name - Please Prin		Jacke	(Owner's Sign	nature)	
P. O. BOX 11468		RESCOTT	(owner obig	AZ	86304
(Owner's Mailing Address		((City)	(State)	(Zip Code)
• • • • • • • • • • • • • • • • • • • •					
(Owner's Name - Please Prin	u)		(Owner's Sign	(ature)	

(Owner's Mailing Address)	ENTERED INTO COMPU	(State)	(Zip Code)
(Owner's Name - Please Print)	(Owner's Sign	ature)	
(Owner's Mailing Address)	(City)	(State)	(Zip Code)

(Continued on page 2)

(Owner's Name - Please Print)	(Owne	r's Signature)	
(Owner's Mailing Address)	(City)	(State)	(Zip Code)
(Owner's Name - Please Print)	(Owne	r's Signature)	
(Owner's Mailing Address)	(City)	(State)	(Zip Code)
(Owner's Name - Please Print)	(Owne	r's Signature)	
(Owner's Mailing Address)	(City)	(State)	(Zip Code)
(Owner's Name - Please Print)	(Owne	r's Signature)	
(Owner's Mailing Address)	(City)	(State)	(Zip Code)

18 U.S.C. 1001 and 43 U.S.C. 1212 make it a crime for any person knowingly and willfully to make to any department or agency of the United States any false, fictitious or fraudulent statements or representations as to any matter within its jurisdiction.

INSTRUCTIONS

- 1. This certification is made under the provisions of 43 U.S.C. § 1744 and 30 U.S.C. 28-28k and the regulations thereunder (43 CFR Part 3830).
- 2. The claimant(s) must fill in the dates in paragraph 1 for the beginning and ending of the assessment year for which this waiver is sought.
- 3. The claimant(s) must fill in the date in paragraph 2 for the beginning of the assessment year for which this waiver is sought.
- 4. All claim and site names and BLM serial numbers must be listed for the mining claims, mill sites, and tunnel sites for which the waiver is sought.
- 5. All owners of the mining claims, mill sites, and tunnel sites and their addresses must be given.
- 6. This waiver form must be signed by all the claimants or their designated agent, in original form. If an agent is designated, a notarized designation of agent, signed by all of the claimants with proper address given, must be submitted with this waiver.
- 7. This form must be filed no later than September 1st for the upcoming assessment year in the BLM State Office where the mining claims or sites are recorded, or the waiver cannot be granted by the BLM. (Example: To obtain a waiver for the assessment year 2012, which begins on September 1, 2011, you must qualify for and file for a waiver no later than September 1, 2011, in the proper BLM State Office.)
- 8. For all mining claims which require assessment work, you must record an affidavit of labor on or before the December 30th immediately following the filing of this waiver. For all other mining claims or sites waived, you must record a notice of intent to hold on or before the December 30th immediately following the filing of this waiver.
- 9. Mill and tunnel sites may also be listed on this waiver and be waived from payment of the maintenance fee. A notice of intent to hold for these sites is required to be filed by the December 30th following the filing of this waiver.

Form 3830-2	
January 2017)	

ł

UNITED STATES (), DEPARTMENT OF THE INTERIOR BUREAU OF LAND MANAGEMENT

MAINTENANCE FEE WAIVER CERTIFICATION



356872

FORM APPROVED OMB NO. 1004-0114 Expires: January 31, 2020

SEE INSTRUCTIONS ON PAGE 2

- 1. This small miner waiver is filed for the assessment year beginning on September 1, 2018 and ending on September 1, 2019
- 2. The undersigned and all related parties owned ten or fewer mining claims, mill, or tunnel sites located and maintained on Federal lands in the United States of America on September 1, 2018
- 3. The undersigned have performed the assessment work required by law for each mining claim listed prior to filing this waiver and understand that by filing this form, the undersigned must file an affidavit of assessment work with the Bureau of Land Management (BLM) by the December 30th following the filing of this waiver.
- 4. The undersigned understand that if the assessment work obligation has not yet come due under 30 U.S.C. 28 (for those claims in their first assessment year only), a notice of intent to hold reciting this condition must be recorded by the December 30th following the filing of this waiver.
- 5. The undersigned understand that mill and tunnel sites may also be listed on this waiver and be waived from payment of the maintenance fee, and that a notice of intent to hold for these sites is required to be filed with the BLM by the December 30th following the filing of this waiver.
- 6. The undersigned understand and acknowledge that pursuant to 43 U.S.C. 1212 and 18 U.S.C. 1001, the filing or recording of a false, fictitious, or fraudulent document with the BLM may result in a fine of up to \$250,000, a prison term not to exceed five years, or both.
- 7. The mining claims, mill or tunnel sites for which this waiver from payment of the maintenance fees is requested are:

AMC 356825
X. IS SCO
N OB
NA S 6
-

The owner(s) (claimants) of the above mining claims and sites are:

SHARON A. MUELLER	Sharow a	muller		
(Owner's Name - Please Print)	(Owner's Signature)			
P. O. BOX 2041	CHINO VALLEY	AZ 86323		
(Owner's Mailing Address)	(City)	(State) (Zip Code)		
BRYAN T. TIMM	Brue To Tim	,		
(Owner's Name - Please Print)	(Own	er's Signature)		
P. O. BOX 11468	PRESCOTT	AZ 86304		
(Owner's Mailing Address)	(City)	(State) (Zip Code)		
JACKIE L. TIMM	Jackin L. Timm			
(Owner's Name - Please Print)	(Own	er's Signature)		
P. O. BOX 11468	PRESCOTT	AZ 86304		
(Owner's Mailing Address)	(City)	(State) (Zip Code)		
PATRICIA L. HECK	Papiira S.N.	erk-		
(Owner's Name - Please Print)	(Own	er's Signature)		
3501 N. LYNN DRIVE	PRESCOTT VALLEY	AZ 86314		
(Owner's Mailing Address)	(City)	Ac 113 (State) (Zip Code)		
(Continued on page 2)		COT 17 2018 Corrected 2019 WVR		

(Owner's Name - Please Print)	(Owr	ner's Signature)	
(Owner's Mailing Address)	(City)	(State)	(Zip Code)
(Owner's Name - Please Print)	(Owr	ner's Signature)	
(Owner's Mailing Address)	(City)	(State)	(Zip Code)
(Owner's Name - Please Print)	(Own	ner's Signature)	
(Owner's Mailing Address)	(City)	(State)	(Zip Code)
(Owner's Name - Please Print)	(Own	eer's Signature)	
(Owner's Mailing Address)	(City)	(State)	(Zip Code)

18 U.S.C. 1001 and 43 U.S.C. 1212 make it a crime for any person knowingly and willfully to make to any department or agency of the United States an false, fictitious or fraudulent statements or representations as to any matter within its jurisdiction.

INSTRUCTIONS

- 1. This certification is made under the provisions of 43 U.S.C. § 1744 and 30 U.S.C. §28-28k and the regulations thereunder (43 CFR Part 3830).
- 2. The claimant(s) must fill in the dates in paragraph 1 for the beginning and ending of the assessment year for which this waiver is sought.
- 3. The claimant(s) must fill in the date in paragraph 2 for the beginning of the assessment year for which this waiver is sought.
- 4. All claim and site names and BLM serial numbers must be listed for the mining claims, mill sites, and tunnel sites for which the waiver is sought.
- 5. All owners of the mining claims, mill sites, and tunnel sites and their addresses must be given.
- 6. This waiver form must be signed by all the claimants or their designated agent, in original form. If an agent is designated, a notarized designation of agent, signed by all of the claimants with proper address given, must be submitted with this waiver.
- 7. This form must be filed no later than September 1st for the upcoming assessment year in the BLM State Office where the mining claims or sites are recorded, or the waiver cannot be granted by the BLM. (Example: To obtain a waiver for the assessment year 2012, which begins on September 1, 2011, you must qualify for and file for a waiver no later than September 1, 2011, in the proper BLM State Office.)
- 8. For all mining claims which require assessment work, you must record an affidavit of labor on or before the December 30th immediately following the filing of this waiver. For all other mining claims or sites waived, you must record a notice of intent to hold on or before the December 30th immediately following the filing of this waiver.
- 9. Mill and tunnel sites may also be listed on this waiver and be waived from payment of the maintenance fee. A notice of intent to hold for these sites is required to be filed by the December 30th following the filing of this waiver.



United States Department of the Interior

BUREAU OF LAND MANAGEMENT Arizona State Office One North Central Avenue, Suite 800 Phoenix, Arizona 85004-4427 www.blm.gov/az/

In Reply Refer To: 3800 (9200) PB AMC335414, AMC356822

T PHOENIX. ARIZONA

CERTIFIED MAIL - RETURN RECEIPT REQUESTED No. 9214 8901 9403 8373 5629 92

NOTICE

BRYAN T AND JACKIE L. TIMM PO BOX 11468 PRESCOTT, AZ 86304-1468 This Notice Affects Those Claims Shown in the Block Below.

AMC335414, AMC356822, AMC356823, AMC356824, AMC356825, AMC356826, AMC356827, J&B MINING CLAIM; STONS HIDDE HOLE; STON'S ROOST #1 & #2; GOLDEN VENTURE #1; CRAZY 8-1-2-3-4; THE TWINS; LUCKY KATHY;

Maintenance Fee Waiver Held for Rejection


This office received the Maintenance Fee Waiver Certification (waiver) for the above listed mining claim(s). The waiver is not properly completed and does not meet the annual filing requirements.

In accordance with 43 Code of Federal Regulations (CFR) 3835.10, the name, address, and original signatures of all owners of the mining claim must be included on the waiver form. Please correct the discrepancy as noted below:

The waiver was filed on a form that has expired. You must provide the waiver information on the enclosed current form.

In order to correct the defect in the waiver, per 43 CFR 3835.93, you must provide this office with the requested information within 60 days of your receipt of this notice. If you are unable to provide this information, you have the option of paying the annual maintenance fee of \$155 per claim (\$155 per 20 acres for placer claims larger than 20 acres). If we do not receive the requested corrections or the maintenance fees within the 60 day time frame, the claim(s) will be declared forfeited and closed.





	Form 3830-2 (October 2013)	ED STATES DEPARTMENT OF THE INTERIOR BUREAU OF LAND MANAGEMENT MAINTENANCE FEE WAIVER CERTIFICATION SEE INSTRUCTIONS ON PAGE 2	And	FORM APPROVED OMB NO. 1004-0114 Expires: October 31, 2016 A 10/15/18-Corrected 2019 WVR RECD
1.	This small miner w	aiver is filed for the assessment year beginning on September 1, 2018	and ending on September	1, 2019 ACTI Removed DB
		d all related parties owned ten or fewer mining claims , mill, or tunnel site		
	of America on Sept			
3.		we performed the assessment work required by law for each mining claim st file an affidavit of assessment work with the Bureau of Land Managem		
3.				

4. The undersigned understand that if the assessment work obligation has not yet come due under 30 U.S.C. 28 (for those claims in their first assessment year only), a notice of intent to hold reciting this condition must be recorded by the December 30th following the filing of this waiver.

5. The undersigned understand that mill and tunnel sites may also be listed on this waiver and be waived from payment of the maintenance fee, and that a notice of intent to hold for these sites is required to be filed with the BLM by the December 30th following the filing of this waiver.

6. The undersigned understand and acknowledge that pursuant to 43 U.S.C. 1212 and 18 U.S.C. 1001, the filing or recording of a false, fictitious, or fraudulent document with the BLM may result in a fine of up to \$250,000, a prison term not to exceed five years, or both.

7. The mining claims, mill or tunnel sites for which this waiver from payment of the maintenance fees is requested are:

CLAIM OR SITE NAME	BLM RECORDATION SERIAL NUMBER
1. CRAZY 8 # 1 - 2 - 3 - 4	AMC 356825 (913)
2.)
3.	
4.	
5.	
6.	NUG ZRE
7.	X. JU SICE
8.	
9.	
10.	A N G

The owner(s) (claimants) of the above mining claims and sites are:

3 SHARON A. MUELLER		Sharon a m	nelle)
(Owner's Name - Please Print)		(Owner's S	lignature)	
P. O. BOX 2041	1	CHINO VALLEY	AZ	86323
(Owner's Mailing Address)		(City)	(State)	(Zip Code)
PATRICIA L. HECK		Vaticia J. Hel	R	
(Owner's Name - Please Print)		(Owner's S	signature)	
3501 N. LYNN DRIVE	./	PRESCOTT VALLEY	AZ	86314
(Owner's Mailing Address)		(City)	(State)	(Zip Code)
BRYAN T. TIMM		Bum T.T.		
(Owner's Name - Please Print)		(Owner's S	Signature)	
P. O. BOX 11468	1	PRESCOTT	AZ	86304
(Owner's Mailing Address)	¥.	(City)	(State)	(Zip Code)
54 JACKIE L. TIMM		Jackie L. Tom		
(Owner's Name - Please Print)		(Owner's S	Signature)	
P. O. BOX 11468	AC 2483/	PRESCOTT 247 Exe Form	AZ	86304
(Owner's Mailing Address)	ENTERED	INTO COMPTED	(State)	(Zip Code)
(Continued on page 2)	8B			

(Owner's Name - Please Print)	(Own	ner's Signature)	
(Owner's Mailing Address)	(City)	(State)	(Zip Code)
(Owner's Name - Please Print)	(Own	ner's Signature)	
(Owner's Mailing Address)	(City)	(State)	(Zip Code
(Owner's Name - Please Print)	(Own	ner's Signature)	
(Owner's Mailing Address)	(City)	(State)	(Zip Code
(Owner's Name - Please Print)	(Owr	ner's Signature)	
(Owner's Mailing Address)	(City)	(State)	(Zip Code)

INSTRUCTIONS

- 1. This certification is made under the provisions of 43 U.S.C. § 1744 and 30 U.S.C. §28-28k and the regulations thereunder (43 CFR Part 3830).
- 2. The claimant(s) must fill in the dates in paragraph 1 for the beginning and ending of the assessment year for which this waiver is sought.
- 3. The claimant(s) must fill in the date in paragraph 2 for the beginning of the assessment year for which this waiver is sought.
- 4. All claim and site names and BLM serial numbers must be listed for the mining claims, mill sites, and tunnel sites for which the waiver is sought.
- 5. All owners of the mining claims, mill sites, and tunnel sites and their addresses must be given.
- 6. This waiver form must be signed by all the claimants or their designated agent, in original form. If an agent is designated, a notarized designation of agent, signed by all of the claimants with proper address given, must be submitted with this waiver.
- 7. This form must be filed no later than September 1st for the upcoming assessment year in the BLM State Office where the mining claims or sites are recorded, or the waiver cannot be granted by the BLM. (Example: To obtain a waiver for the assessment year 2012, which begins on September 1, 2011, you must qualify for and file for a waiver no later than September 1, 2011, in the proper BLM State Office.)
- 8. For all mining claims which require assessment work, you must record an affidavit of labor on or before the December 30th immediately following the filing of this waiver. For all other mining claims or sites waived, you must record a notice of intent to hold on or before the December 30th immediately following the filing of this waiver.
- 9. Mill and tunnel sites may also be listed on this waiver and be waived from payment of the maintenance fee. A notice of intent to hold for these sites is required to be filed by the December 30th following the filing of this waiver.

	aster	hel b Ton	
Form 3830-2	UNITED STATES DEPARTMENT OF THE INTERIOR	201) 11	336822
(January 2017)	BUREAU OF LAND MANAGEMENT		FORM APPROVED
	MAINTENANCE FEE WAIVER CERTIFICATI		OMB NO. 1004-0114

0

SEE INSTRUCTIONS ON PAGE 2

This small miner waiver is filed for the assessment year beginning on September 1, 2018 and ending on September 1, 2019 1.

The undersigned and all related parties owned ten or fewer mining claims, mill, or tunnel sites located and maintained on Federal lands in the United States 2 of America on September 1, 2018

The undersigned have performed the assessment work required by law for each mining claim listed prior to filing this waiver and understand that by filing this form, 3 the undersigned must file an affidavit of assessment work with the Bureau of Land Management (BLM) by the December 30th following the filing of this waiver.

Expires: January 31, 2020

The undersigned understand that if the assessment work obligation has not yet come due under 30 U.S.C. 28 (for those claims in their first assessment year only), 4 a notice of intent to hold reciting this condition must be recorded by the December 30th following the filing of this waiver.

5. The undersigned understand that mill and tunnel sites may also be listed on this waiver and be waived from payment of the maintenance fee, and that a notice of intent to hold for these sites is required to be filed with the BLM by the December 30th following the filing of this waiver.

The undersigned understand and acknowledge that pursuant to 43 U.S.C. 1212 and 18 U.S.C. 1001, the filing or recording of a false, fictitious, or fraudulent 6. document with the BLM may result in a fine of up to \$250,000, a prison term not to exceed five years, or both.

7. The mining claims, mill or tunnel sites for which this waiver from payment of the maintenance fees is requested are:

CLAIM OR SITE NAME	BLM RECORDATION SERIAL NUMBER
1. GOLDEN VENTURE # 1	AMC 356824
2.	
3.	
4.	
5.	
6.	
7.	
8.	
9.	0 N N N N N N N N N N N N N N N N N N N
10.	A Su

The owner(s) (claimants) of the above mining claims and sites are:

SHARON A. MUELLER	Sharon a	muelle		
(Owner's Name - Please Print)	(Owner's Signature)			
P. O. BOX 2041	CHINO VALLEY	AZ 86323		
(Owner's Mailing Address)	(City)	(State) (Zip Code)		
BRYAN T. TIMM	Buyon T.Tim	~		
(Owner's Name - Please Print)	(Owner's Signature)			
O. BOX 11468 (Owner's Mailing Address)	PRESCOTT	AZ 86304		
(Owner's Mailing Address)	(City)	(State) (Zip Code)		
JACKIE L. TIMM	Jacking L. Tim	1		
(Owner's Name - Please Print)	(Owner's Signature)			
(Owner's Name - Please Print) P. O. BOX 2041 (Owner's Mailing Address) BRYAN T. TIMM (Owner's Name - Please Print) P. O. BOX 11468 (Owner's Mailing Address) JACKIE L. TIMM (Owner's Name - Please Print) P. O. BOX 11468 (Owner's Mailing Address) (Owner's Mailing Address)	PRESCOTT	AZ 86304		
	(City)	(State) (Zip Code)		
(Owner's Name - Please Print)	(Owr	er's Signature)		
(Owner's Mailing Address)	(City)	Ac 113 (Zip Code)		
(Continued on page 2)	B	Corrected 2019 WVR		

(Owner's Name - Please Print)	(Owner's Signature)			
(Owner's Mailing Address)	(City)	(State)	(Zip Code	
(Owner's Name - Please Print)	(Owr	(Owner's Signature)		
(Owner's Mailing Address)	(City)	(State)	(Zip Code)	
(Owner's Name - Please Print)	(Own	(Owner's Signature)		
(Owner's Mailing Address)	(City)	(State)	(Zip Code)	
(Owner's Name - Please Print)	(Own	(Owner's Signature)		
(Owner's Mailing Address)	(City)	(State)	(Zip Code)	

INSTRUCTIONS

1. This certification is made under the provisions of 43 U.S.C. § 1744 and 30 U.S.C. §28-28k and the regulations thereunder (43 CFR Part 3830).

2. The claimant(s) must fill in the dates in paragraph 1 for the beginning and ending of the assessment year for which this waiver is sought.

3. The claimant(s) must fill in the date in paragraph 2 for the beginning of the assessment year for which this waiver is sought.

4. All claim and site names and BLM serial numbers must be listed for the mining claims, mill sites, and tunnel sites for which the waiver is sought.

5. All owners of the mining claims, mill sites, and tunnel sites and their addresses must be given.

- 6. This waiver form must be signed by all the claimants or their designated agent, in original form. If an agent is designated, a notarized designation of agent, signed by all of the claimants with proper address given, must be submitted with this waiver.
- 7. This form must be filed no later than September 1st for the upcoming assessment year in the BLM State Office where the mining claims or sites are recorded, or the waiver cannot be granted by the BLM. (Example: To obtain a waiver for the assessment year 2012, which begins on September 1, 2011, you must qualify for and file for a waiver no later than September 1, 2011, in the proper BLM State Office.)
- 8. For all mining claims which require assessment work, you must record an affidavit of labor on or before the December 30th immediately following the filing of this waiver. For all other mining claims or sites waived, you must record a notice of intent to hold on or before the December 30th immediately following the filing of this waiver.
- 9. Mill and tunnel sites may also be listed on this waiver and be waived from payment of the maintenance fee. A notice of intent to hold for these sites is required to be filed by the December 30th following the filing of this waiver.

FOR OFFICIAL USE ONLY

0102 71 131



United States Department of the Interior

BUREAU OF LAND MANAGEMENT Arizona State Office One North Central Avenue, Suite 800 Phoenix, Arizona 85004-4427 www.blm.gov/az/

In Reply Refer To: 3800 (9200) PB AMC335414, AMC356822



CERTIFIED MAIL - RETURN RECEIPT REQUESTED No. 9214 8901 9403 8373 5629 92

NOTICE

BRYAN T AND JACKIE L. TIMM PO BOX 11468 PRESCOTT, AZ 86304-1468 This Notice Affects Those Claims Shown in the Block Below.

AMC335414, AMC356822, AMC356823, AMC356824, AMC356825, AMC356826, AMC356827, J&B MINING CLAIM; STONS HIDDE HOLE; STON'S ROOST #1 & #2; GOLDEN VENTURE #1; CRAZY 8-1-2-3-4; THE TWINS; LUCKY KATHY;

Maintenance Fee Waiver Held for Rejection


This office received the Maintenance Fee Waiver Certification (waiver) for the above listed mining claim(s). The waiver is not properly completed and does not meet the annual filing requirements.

In accordance with 43 Code of Federal Regulations (CFR) 3835.10, the name, address, and original signatures of all owners of the mining claim must be included on the waiver form. Please correct the discrepancy as noted below:

The waiver was filed on a form that has expired. You must provide the waiver information on the enclosed current form.

In order to correct the defect in the waiver, per 43 CFR 3835.93, you must provide this office with the requested information within 60 days of your receipt of this notice. If you are unable to provide this information, you have the option of paying the annual maintenance fee of \$155 per claim (\$155 per 20 acres for placer claims larger than 20 acres). If we do not receive the requested corrections or the maintenance fees within the 60 day time frame, the claim(s) will be declared forfeited and closed.





		ash			
	ED STATES DEPARTMENT OF THE INTERIOR	\bigcirc	1	MC356	822
Form 3830-2 (October 2013)	BUREAU OF LAND MANAGEMENT			FORM APPRO	
	MAINTENANCE FEE WAIVER CERTIFIC		MC	OMB NO. 100 Expires: October	4-0114
	SEE INSTRUCTIONS ON PAGE 2	A	Cured	10/15/18, Correct	
 The undersigned and all to of America on September The undersigned have per the undersigned must file The undersigned understa a notice of intent to hold The undersigned understa intent to hold for these si The undersigned understa document with the BLM 	is filed for the assessment year beginning on September related parties owned ten or fewer mining claims, mile r 1, 2018 rformed the assessment work required by law for each an affidavit of assessment work with the Bureau of Li and that if the assessment work obligation has not yet reciting this condition must be recorded by the Decem- and that mill and tunnel sites may also be listed on this tes is required to be filed with the BLM by the Decem- and acknowledge that pursuant to 43 U.S.C. 1212 may result in a fine of up to \$250,000, a prison term n or tunnel sites for which this waiver from payment of the	l, or tunnel sites loca mining claim listed and Management (Bl come due under 30 U ber 30th following t waiver and be waiv ber 30th following th and 18 U.S.C. 1001, ot to exceed five yea	ted and maintained or prior to filing this wai LM) by the December U.S.C. 28 (for those cl he filing of this waive ed from payment of the filing of this waiver the filing or recording rs, or both.	Federal lands in the U ver and understand the 30th following the fil- aims in their first asses t. he maintenance fee, an	Jnited States at by filing this form, ing of this waiver. ssment year only), d that a notice of
	CLAIM OR SITE NAME		BLM RECO	ORDATION SERIA	L NUMBER
1. GOLDEN VENTUR	RE # 1		AMC 356824	(913)	
2.				/	
3.					
4.				CD	
5.				PRE	×.
6.					
7.					
8.					1
9.				RIZ U	1
10.				NON NO T	<u>.</u>
The owner(s) (claimants) of	the above mining claims and sites are:				
SHARON A. MUELLE	ER	Shar	p c m		
(0	Owner's Name - Please Print)		(Owner	's Signature)	
P. O. BOX 2041		CHINO VALL	.EY	AZ	86323
	(Owner's Mailing Address)		(City)	(State)	(Zip Code)
X DDVANLT TIMA			//.		
BRYAN T. TIMM		Brym	1.1-		
P. O. BOX 11468	Owner's Name - Please Print)	PRESCOTT	(Owner	's Signature) AZ	86304
	(Owner's Mailing Address)		(City)	(State)	(Zip Code)
JACKIE L. TIMM		Quak.	L. T.m	~	
(0	Owner's Name - Please Print)	1	(Owner	's Signature)	
P. O. BOX 11468		PRESCOTT		AZ	86304
	(Owner's Mailing Address)	183 pB	(City)	(State)	(Zip Code)
		EREDINT) COMPUTE		
((Dwner's Name - Please Print)	47-Exp Form	(0)	's Signature)	

(Owner's Mailing Address)

(City)

(Continued on page 2)

Ŵ

1

			τ. ε
(Owner's Name - Please Print)	(Own	er's Signature)	
(Owner's Mailing Address)	(City)	(State)	(Zip Code)
(Owner's Name - Please Print)	(Own	er's Signature)	
(Owner's Mailing Address)	(City)	(State)	(Zip Code)
(Owner's Name - Please Print)	(Own	er's Signature)	
(Owner's Name - Please Print) (Owner's Mailing Address)	(Own (City)	er's Signature)(State)	(Zip Code)
	(City)		(Zip Code)

INSTRUCTIONS

- 1. This certification is made under the provisions of 43 U.S.C. § 1744 and 30 U.S.C. §28-28k and the regulations thereunder (43 CFR Part 3830).
- 2. The claimant(s) must fill in the dates in paragraph 1 for the beginning and ending of the assessment year for which this waiver is sought.
- 3. The claimant(s) must fill in the date in paragraph 2 for the beginning of the assessment year for which this waiver is sought.
- 4. All claim and site names and BLM serial numbers must be listed for the mining claims, mill sites, and tunnel sites for which the waiver is sought.
- 5. All owners of the mining claims, mill sites, and tunnel sites and their addresses must be given.
- 6. This waiver form must be signed by all the claimants or their designated agent, in original form. If an agent is designated, a notarized designation of agent, signed by all of the claimants with proper address given, must be submitted with this waiver.
- 7. This form must be filed no later than September 1st for the upcoming assessment year in the BLM State Office where the mining claims or sites are recorded, or the waiver cannot be granted by the BLM. (Example: To obtain a waiver for the assessment year 2012, which begins on September 1, 2011, you must qualify for and file for a waiver no later than September 1, 2011, in the proper BLM State Office.)
- 8. For all mining claims which require assessment work, you must record an affidavit of labor on or before the December 30th immediately following the filing of this waiver. For all other mining claims or sites waived, you must record a notice of intent to hold on or before the December 30th immediately following the filing of this waiver.
- 9. Mill and tunnel sites may also be listed on this waiver and be waived from payment of the maintenance fee. A notice of intent to hold for these sites is required to be filed by the December 30th following the filing of this waiver.

FOR OFFICIAL USE ONLY

Form 3830-2 (January 2017)

DEPARTMENT OF THE INTERIOR BUREAU OF LAND MANAGEMENT

TTED STATES

MAINTENANCE FEE WAIVER CERTIFICATION

FORM APPROVED OMB NO. 1004-0114 Expires: January 31, 2020

SEE INSTRUCTIONS ON PAGE 2

- 1. This small miner waiver is filed for the assessment year beginning on September 1, 2018 and ending on September 1, 2019
- 2. The undersigned and all related parties owned ten or fewer mining claims, mill, or tunnel sites located and maintained on Federal lands in the United States of America on September 1, 2018
- 3. The undersigned have performed the assessment work required by law for each mining claim listed prior to filing this waiver and understand that by filing this form, the undersigned must file an affidavit of assessment work with the Bureau of Land Management (BLM) by the December 30th following the filing of this waiver.
- 4. The undersigned understand that if the assessment work obligation has not yet come due under 30 U.S.C. 28 (for those claims in their first assessment year only), a notice of intent to hold reciting this condition must be recorded by the December 30th following the filing of this waiver.
- 5. The undersigned understand that mill and tunnel sites may also be listed on this waiver and be waived from payment of the maintenance fee, and that a notice of intent to hold for these sites is required to be filed with the BLM by the December 30th following the filing of this waiver.
- 6. The undersigned understand and acknowledge that pursuant to 43 U.S.C. 1212 and 18 U.S.C. 1001, the filing or recording of a false, fictitious, or fraudulent document with the BLM may result in a fine of up to \$250,000, a prison term not to exceed five years, or both.
- 7. The mining claims, mill or tunnel sites for which this waiver from payment of the maintenance fees is requested are:

CLAIM OR SITE NAME	BLM RECORDATION SERIAL NUMBER
1. STONS ROOST # 1 & 2	AMC 356823
2.	
3.	
4.	
5.	
6.	
7.	A A
8.	
9.	
10.	A S IC

The owner(s) (claimants) of the above mining claims and sites are:

SHARON A. MUELLER	Sharon a	muellu)
(Owner's Name - Please Print)	((Owner's Signature)	
P. O. BOX 2041	CHINO VALLEY	AZ	86323
(Owner's Mailing Address)	(City)	(State)	(Zip Code)
BRYAN T. TIMM	Barto T.T.		
(Owner's Name - Please Print)	1290 (0	Owner's Signature)	
P. O. BOX 11468	PRESCOTT	AZ	86304
(Owner's Mailing Address)	(City)	(State)	(Zip Code)
(Owner's Name - Please Print)	(0	Owner's Signature)	
(Owner's Mailing Address)	(City)	(State)	(Zip Code)
		PNTE	REN
(Owner's Name - Please Print)	((Owner's Signature) AC 11 OCT 172	U18 🛛 🖉
(Owner's Mailing Address)	(City)	On (State)	(Zip Code)

(Continued on page 2)

(Owner's Name - Please Print)	(Owr	ner's Signature)	
(Owner's Mailing Address)	(City)	(State)	(Zip Code
(Owner's Name - Please Print)	(Owr	er's Signature)	
(Owner's Mailing Address)	(City)	(State)	(Zip Code
(Owner's Name - Please Print)	(Owr	er's Signature)	
(Owner's Mailing Address)	(City)	(State)	(Zip Code
(Owner's Name - Please Print)	(Owr	er's Signature)	
(Owner's Mailing Address)	(City)	(State)	(Zip Code)

INSTRUCTIONS

- 1. This certification is made under the provisions of 43 U.S.C. § 1744 and 30 U.S.C. §28-28k and the regulations thereunder (43 CFR Part 3830).
- 2. The claimant(s) must fill in the dates in paragraph 1 for the beginning and ending of the assessment year for which this waiver is sought.
- 3. The claimant(s) must fill in the date in paragraph 2 for the beginning of the assessment year for which this waiver is sought.
- 4. All claim and site names and BLM serial numbers must be listed for the mining claims, mill sites, and tunnel sites for which the waiver is sought.
- 5. All owners of the mining claims, mill sites, and tunnel sites and their addresses must be given.
- 6. This waiver form must be signed by all the claimants or their designated agent, in original form. If an agent is designated, a notarized designation of agent, signed by all of the claimants with proper address given, must be submitted with this waiver.
- 7. This form must be filed no later than September 1st for the upcoming assessment year in the BLM State Office where the mining claims or sites are recorded, or the waiver cannot be granted by the BLM. (Example: To obtain a waiver for the assessment year 2012, which begins on September 1, 2011, you must qualify for and file for a waiver no later than September 1, 2011, in the proper BLM State Office.)
- 8. For all mining claims which require assessment work, you must record an affidavit of labor on or before the December 30th immediately following the filing of this waiver. For all other mining claims or sites waived, you must record a notice of intent to hold on or before the December 30th immediately following the filing of this waiver.
- 9. Mill and tunnel sites may also be listed on this waiver and be waived from payment of the maintenance fee. A notice of intent to hold for these sites is required to be filed by the December 30th following the filing of this waiver.

FOR OFFICIAL USE ONLY

(Continued on page 3)



United States Department of the Interior

BUREAU OF LAND MANAGEMENT Arizona State Office One North Central Avenue, Suite 800 Phoenix, Arizona 85004-4427 www.blm.gov/az/

In Reply Refer To: 3800 (9200) PB AMC335414, AMC356822

PHOENIX, ARIZONA

CERTIFIED MAIL - RETURN RECEIPT REQUESTED No. 9214 8901 9403 8373 5629 92

NOTICE

BRYAN T AND JACKIE L. TIMM PO BOX 11468 PRESCOTT, AZ 86304-1468 This Notice Affects Those Claims Shown in the Block Below.

AMC335414, AMC356822, AMC356823, AMC356824, AMC356825, AMC356826, AMC356827, J&B MINING CLAIM; STONS HIDDE HOLE; STON'S ROOST #1 & #2; GOLDEN VENTURE #1; CRAZY 8-1-2-3-4; THE TWINS; LUCKY KATHY;

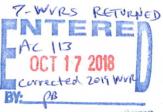
Maintenance Fee Waiver Held for Rejection


This office received the Maintenance Fee Waiver Certification (waiver) for the above listed mining claim(s). The waiver is not properly completed and does not meet the annual filing requirements.

In accordance with 43 Code of Federal Regulations (CFR) 3835.10, the name, address, and original signatures of all owners of the mining claim must be included on the waiver form. Please correct the discrepancy as noted below:

The waiver was filed on a form that has expired. You must provide the waiver information on the enclosed current form.

In order to correct the defect in the waiver, per 43 CFR 3835.93, you must provide this office with the requested information within 60 days of your receipt of this notice. If you are unable to provide this information, you have the option of paying the annual maintenance fee of \$155 per claim (\$155 per 20 acres for placer claims larger than 20 acres). If we do not receive the requested corrections or the maintenance fees within the 60 day time frame, the claim(s) will be declared forfeited and closed.





	3	AG	
Form 3830-2 (October 2013)	ED STATES DEPARTMENT OF THE INTERIOR BUREAU OF LAND MANAGEMENT	SS 6822 FORM APPROVED	
· · · ·	MAINTENANCE FEE WAIVER CERTIFICATION	OMB NO. 1004-0114 Expires: October 31, 201	16
	SEE INSTRUCTIONS ON PAGE 2	Cured 10/15/18. Corrected WVR R	REL'D
 The undersigned and all of America on September The undersigned have per the undersigned must file The undersigned undersig	related parties owned ten or fewer mining claims, mill, or tunn ir 1, 2018 . erformed the assessment work required by law for each mining of e an affidavit of assessment work with the Bureau of Land Mana and that if the assessment work obligation has not yet come due reciting this condition must be recorded by the December 30th and that mill and tunnel sites may also be listed on this waiver a ites is required to be filed with the BLM by the December 30th	and be waived from payment of the maintenance fee, and that a n following the filing of this waiver. I.S.C. 1001, the filing or recording of a false, fictitious, or fraudul eed five years, or both.	ates ^{**} ng this fo is waiver ear only) notice of
	CLAIM OR SITE NAME	BLM RECORDATION SERIAL NUM	BER
1. STONS ROOST #	1 & 2	AMC 356823	
2.			
3.			
1.			
5.		н п	
5.			
7.		X. II STE	
3.		D W HZ	
9.			
10.		ONA 2	
The owner(s) (claimants) of	the above mining claims and sites are:		
SHARON A. MUELL	ER	Sharon a muelou	
()	Owner's Name - Please Print)	(Owner's Signature)	

P. O. BOX 2041

(Owner's Mailing Address)

1 BRYAN T. TIMM

(Owner's Name - Please Print)

P. O. BOX 11468

- -

(Owner's Mailing Address)

(Owner'	s Signature)	
CHINO VALLEY	AZ	86323
(City)	(State)	(Zip Code)
By T. Tim (Owner)	s Signature)	
PRESCOTT	AZ	86304
(City)	(State)	(Zip Code)

(Owner's Name - Please Print)	(Owner's Signature)
(Owner's Mailing Address)	(City)
	AC 483 (B BY: PB
(Owner's Name - Please Print)	TEPED INTO COMPLEXIBILITY
(Owner's Mailing Address)	(City) (State) (Zip Code

(Continued on page 2)

			*- c
(Owner's Name - Please Print)	(Own	ner's Signature)	
A			
(Owner's Mailing Address)	(City)	(State)	(Zip Code
(Owner's Name - Please Print)	(Own	ner's Signature)	
(Owner's Mailing Address)	(City)	(State)	(Zip Code
(Owner's Name - Please Print)	(Owr	ner's Signature)	
(Owner's Name - Please Print) (Owner's Mailing Address)	(Owr (City)	ner's Signature)	(Zip Code)
	(City)		(Zip Code

INSTRUCTIONS

- 1. This certification is made under the provisions of 43 U.S.C. § 1744 and 30 U.S.C. §28-28k and the regulations thereunder (43 CFR Part 3830).
- 2. The claimant(s) must fill in the dates in paragraph 1 for the beginning and ending of the assessment year for which this waiver is sought.
- 3. The claimant(s) must fill in the date in paragraph 2 for the beginning of the assessment year for which this waiver is sought.
- 4. All claim and site names and BLM serial numbers must be listed for the mining claims, mill sites, and tunnel sites for which the waiver is sought.
- 5. All owners of the mining claims, mill sites, and tunnel sites and their addresses must be given.

SUMMON UT

- 6. This waiver form must be signed by all the claimants or their designated agent, in original form. If an agent is designated, a notarized designation of agent, signed by all of the claimants with proper address given, must be submitted with this waiver.
- 7. This form must be filed no later than September 1st for the upcoming assessment year in the BLM State Office where the mining claims or sites are recorded, or the waiver cannot be granted by the BLM. (Example: To obtain a waiver for the assessment year 2012, which begins on September 1, 2011, you must qualify for and file for a waiver no later than September 1, 2011, in the proper BLM State Office.)
- 8. For all mining claims which require assessment work, you must record an affidavit of labor on or before the December 30th immediately following the filing of this waiver. For all other mining claims or sites waived, you must record a notice of intent to hold on or before the December 30th immediately following the filing of this waiver.
- 9. Mill and tunnel sites may also be listed on this waiver and be waived from payment of the maintenance fee. A notice of intent to hold for these sites is required to be filed by the December 30th following the filing of this waiver.

FOR OFFICIAL USE ONLY

Form 3830-2 (October 2013) ED STATES DEPARTMENT OF THE INTERIOR BUREAU OF LAND MANAGEMENT MAINTENANCE FEE WAIVER CERTIFICATION	FORM APPROVED OMB NO. 1004-0114 Expirés: October 31, 2016
SEE INSTRUCTIONS ON PAGE 2	Cured 10/15/18 - Corrected WVR REC
. This small miner waiver is filed for the assessment year beginning on September 1, <u>20</u> . The undersigned and all related parties owned ten or fewer mining claims, mill, or tun of America on September 1, <u>2018</u> .	

3.	The undersigned have performed the assessment work required by law for each mining claim listed prior to filing this waiver and understand that by filing this form,
	the undersigned must file an affidavit of assessment work with the Bureau of Land Management (BLM) by the December 30th following the filing of this waiver.
1	The undersigned understand that if the assessment work obligation has not yet some due under 20 U.S.C. 29 (for those claims in their first assessment year only)

4. The undersigned understand that if the assessment work obligation has not yet come due under 30 U.S.C. 28 (for those claims in their first assessment year only), a notice of intent to hold reciting this condition must be recorded by the December 30th following the filing of this waiver.

5. The undersigned understand that mill and tunnel sites may also be listed on this waiver and be waived from payment of the maintenance fee, and that a notice of intent to hold for these sites is required to be filed with the BLM by the December 30th following the filing of this waiver.

6. The understand and acknowledge that pursuant to 43 U.S.C. 1212 and 18 U.S.C. 1001, the filing or recording of a false, fictitious, or fraudulent document with the BLM may result in a fine of up to \$250,000, a prison term not to exceed five years, or both.

7. The mining claims, mill or tunnel sites for which this waiver from payment of the maintenance fees is requested are:

CLAIM OR SITE NAME	BLM RECORDATION SERIAL NUMBER
1. STONS HIDDE HOLE	AMC 356822
2.	
3.	
4.	
5.	X %6
6.	AR I
7.	20 02
8.	
9.	
10.	

The owner(s) (claimants) of the above mining claims and sites are:

N~/03

(Owner's Name - Please Print)	(Ow	mer's Signature)
P. O. BOX 11468	V PRESCOTT	AZ 86304
(Owner's Mailing Address)	(City)	(State) (Zip Code)
(Owner's Name - Please Print)	(Ow	ner's Signature)
(Owner's Mailing Address)	(City)	(State) (Zip Code)
(Owner's Name - Please Print)	(Ow	ner's Signature)
(Owner's Mailing Address)	(City)	(State) (Zip Code)
ENT	ERED INTO ACCUS EAF	
(Owner's Name - Please Print)	Ac 483	ner's Signature)
(Owner's Mailing Address)	(City)	(State) (Zip Code)

			8-
(Owner's Name - Please Print)	(Own	er's Signature)	
(Owner's Mailing Address)	(City)	(State)	(Zip Code)
(Owner's Name - Please Print)	(Own	er's Signature)	
(Owner's Mailing Address)	(City)	(State)	(Zip Code
(Owner's Name - Please Print)	(Own	er's Signature)	s
(Owner's Mailing Address)	(City)	(State)	(Zip Code)
2			
(Owner's Name - Please Print)	(Own	er's Signature)	
(Owner's Mailing Address)	(City)	(State)	(Zip Code)

false, fictitious or fraudulent statements or representations as to any matter within its jurisdiction.

INSTRUCTIONS

- 1. This certification is made under the provisions of 43 U.S.C. § 1744 and 30 U.S.C. §28-28k and the regulations thereunder (43 CFR Part 3830).
- 2. The claimant(s) must fill in the dates in paragraph 1 for the beginning and ending of the assessment year for which this waiver is sought.
- 3. The claimant(s) must fill in the date in paragraph 2 for the beginning of the assessment year for which this waiver is sought.

AREAD SOM DE

- 4. All claim and site names and BLM serial numbers must be listed for the mining claims, mill sites, and tunnel sites for which the waiver is sought.
- 5. All owners of the mining claims, mill sites, and tunnel sites and their addresses must be given.
- 6. This waiver form must be signed by all the claimants or their designated agent, in original form. If an agent is designated, a notarized designation of agent, signed by all of the claimants with proper address given, must be submitted with this waiver.
- 7. This form must be filed no later than September 1st for the upcoming assessment year in the BLM State Office where the mining claims or sites are recorded, or the waiver cannot be granted by the BLM. (Example: To obtain a waiver for the assessment year 2012, which begins on September 1, 2011, you must qualify for and file for a waiver no later than September 1, 2011, in the proper BLM State Office.)
- 8. For all mining claims which require assessment work, you must record an affidavit of labor on or before the December 30th immediately following the filing of this waiver. For all other mining claims or sites waived, you must record a notice of intent to hold on or before the December 30th immediately following the filing of this waiver.
- 9. Mill and tunnel sites may also be listed on this waiver and be waived from payment of the maintenance fee. A notice of intent to hold for these sites is required to be filed by the December 30th following the filing of this waiver.

FOR OFFICIAL USE ONLY

	Form 3830-2 January 2017) DEPARTMENT OF THE INTERIOR BUREAU OF LAND MANAGEMENT MAINTENANCE FEE WAIVER CERTIFICATION SEE INSTRUCTIONS ON PAGE 2	FORM APPROVED OMB NO. 1004-0114 Expires: January 31, 2020
1.	This small miner waiver is filed for the assessment year beginning on September 1, 2018 and ending on Septemb	per 1, 2019 .
	The undersigned and all related parties owned ten or fewer mining claims , mill, or tunnel sites located and maintaine	
	of America on September 1, 2018.	
3.	The undersigned have performed the assessment work required by law for each mining claim listed prior to filing this	waiver and understand that by filing this form,
	the undersigned must file an affidavit of assessment work with the Bureau of Land Management (BLM) by the Decen	nber 30th following the filing of this waiver.
4.	The undersigned understand that if the assessment work obligation has not yet come due under 30 U.S.C. 28 (for those	se claims in their first assessment year only),

a notice of intent to hold reciting this condition must be recorded by the December 30th following the filing of this waiver.

5. The undersigned understand that mill and tunnel sites may also be listed on this waiver and be waived from payment of the maintenance fee, and that a notice of intent to hold for these sites is required to be filed with the BLM by the December 30th following the filing of this waiver.

6. The undersigned understand and acknowledge that pursuant to 43 U.S.C. 1212 and 18 U.S.C. 1001, the filing or recording of a false, fictitious, or fraudulent document with the BLM may result in a fine of up to \$250,000, a prison term not to exceed five years, or both.

7. The mining claims, mill or tunnel sites for which this waiver from payment of the maintenance fees is requested are:

CLAIM OR SITE NAME	BLM RECORDATION SERIAL NUME		
STONS HIDDE HOLE	AMC 356822		
2.			
k.			
•			
•	A 5 5		
•			
0.	6 rv K		

The owner(s) (claimants) of the above mining claims and sites are:

BRYAN T. TIMM	Brum I.C.	~~~
(Owner's Name - Please Print)	(Own	ner's Signature)
P. O. BOX 11468	PRESCOTT	AZ 86304
(Owner's Mailing Address)	(City)	(State) (Zip Code)
(Owner's Name - Please Print)	(Own	ner's Signature)
(Owner's Mailing Address)	(City)	(State) (Zip Code)
(Owner's Name - Please Print)	(Own	ner's Signature)
(Owner's Mailing Address)	(City)	(State) (Zip Code)
(Owner's Name - Please Print)	(Own	ner's Signature)
(Owner's Mailing Address)	(City)	(State) (Zip Code)
Continued on page 2)		Cervected 2019 WVR

(Owner's Name - Please Print)	(Owner's Signature)				
(Owner's Mailing Address)	(City)	(State)	(Zip Code)		
(Owner's Name - Please Print)	(Own	er's Signature)			
(Owner's Mailing Address)	(City)	(State)	(Zip Code)		
(Owner's Name - Please Print)	(Own	er's Signature)			
(Owner's Mailing Address)	(City)	(State)	(Zip Code)		
(Owner's Name - Please Print)	. (Own	er's Signature)			
(Owner's Mailing Address)	(City)	(State)	(Zip Code)		

INSTRUCTIONS

- 1. This certification is made under the provisions of 43 U.S.C. § 1744 and 30 U.S.C. §28-28k and the regulations thereunder (43 CFR Part 3830).
- 2. The claimant(s) must fill in the dates in paragraph 1 for the beginning and ending of the assessment year for which this waiver is sought.
- 3. The claimant(s) must fill in the date in paragraph 2 for the beginning of the assessment year for which this waiver is sought.
- 4. All claim and site names and BLM serial numbers must be listed for the mining claims, mill sites, and tunnel sites for which the waiver is sought.
- 5. All owners of the mining claims, mill sites, and tunnel sites and their addresses must be given.
- 6. This waiver form must be signed by all the claimants or their designated agent, in original form. If an agent is designated, a notarized designation of agent, signed by all of the claimants with proper address given, must be submitted with this waiver.
- 7. This form must be filed no later than September 1st for the upcoming assessment year in the BLM State Office where the mining claims or sites are recorded, or the waiver cannot be granted by the BLM. (Example: To obtain a waiver for the assessment year 2012, which begins on September 1, 2011, you must qualify for and file for a waiver no later than September 1, 2011, in the proper BLM State Office.)
- 8. For all mining claims which require assessment work, you must record an affidavit of labor on or before the December 30th immediately following the filing of this waiver. For all other mining claims or sites waived, you must record a notice of intent to hold on or before the December 30th immediately following the filing of this waiver.
- 9. Mill and tunnel sites may also be listed on this waiver and be waived from payment of the maintenance fee. A notice of intent to hold for these sites is required to be filed by the December 30th following the filing of this waiver.

FOR OFFICIAL USE ONLY



United States Department of the Interior

BUREAU OF LAND MANAGEMENT Arizona State Office One North Central Avenue, Suite 800 Phoenix, Arizona 85004-4427 www.blm.gov/az/

In Reply Refer To: 3800 (9200) PB AMC335414, AMC356822



CERTIFIED MAIL - RETURN RECEIPT REQUESTED No. 9214 8901 9403 8373 5629 92

NOTICE

BRYAN T AND JACKIE L. TIMM PO BOX 11468 PRESCOTT, AZ 86304-1468 This Notice Affects Those Claims Shown in the Block Below.

AMC335414, AMC356822, AMC356823, AMC356824, AMC356825, AMC356826, AMC356827, J&B MINING CLAIM; STONS HIDDE HOLE; STON'S ROOST #1 & #2; GOLDEN VENTURE #1; CRAZY 8-1-2-3-4; THE TWINS; LUCKY KATHY;

Maintenance Fee Waiver Held for Rejection


This office received the Maintenance Fee Waiver Certification (waiver) for the above listed mining claim(s). The waiver is not properly completed and does not meet the annual filing requirements.

In accordance with 43 Code of Federal Regulations (CFR) 3835.10, the name, address, and original signatures of all owners of the mining claim must be included on the waiver form. Please correct the discrepancy as noted below:

The waiver was filed on a form that has expired. You must provide the waiver information on the enclosed current form.

In order to correct the defect in the waiver, per 43 CFR 3835.93, you must provide this office with the requested information within 60 days of your receipt of this notice. If you are unable to provide this information, you have the option of paying the annual maintenance fee of \$155 per claim (\$155 per 20 acres for placer claims larger than 20 acres). If we do not receive the requested corrections or the maintenance fees within the 60 day time frame, the claim(s) will be declared forfeited and closed.





When Recorded Return Documer

B. Timm

4	P.O. Box	1146	8	
_	Prescott,	AZ.	86304	

AMC 335414 356822

	Check	here	is ti	his is	а	change	of add	ress.
Tele	ephone:	928	445	-1917	,			
-							and the second	

E-mail address:

AFFIDAVIT OF PERFORMANCE OF ANNUAL WORK

 State of Arizona, County of <u>Yavapai</u>ss: I (Name) <u>Bryan Timm</u> 	BLM Date	HOENIX,	IN AUG 13	M AZ STA
3. Reside at (Address)P.O. Box 11468	Stamp	ARIZON	D 2:	IVED OFF
City <u>Prescott</u> County Yavapai		N	21	<u>G</u>

State <u>AZ_Zip_86304</u> being duly sworn, depose and say that I am a citizen of the United States, more than eighteen years of age, and that all of the facts set forth in this affidavit, subject to the provisions and penalties of 18 U.S.C. 1001 pertaining to the filing of false, fictitious, or fraudulent statements with the United States, are true and correct according to the best of my knowledge, information and belief. 4. Owner's name and address (If not shown in Items 1-3 above).

5. That I am personally acquainted with the mining claim(s). The work and improvements were made by and at the expense of the owner(s) of said claim(s). Said contiguous group of claims, listed on this document, are situated in the

Hassa	yampa	_ (optional) Mining District;	Yavapai / Walker	County,	Arizona.	' #
Line No.	AMC NUMBER	CLAIM/SITE NAME	COUNTY RECORDER DATA (lf available)	TWP	RNG	SEC
1	356822	in the second seco	Book 3550 - Page 479	13 N	2W	20/21 29/28
2	016194 (1980) 199356823:00 1995-81-68 Milipad	Stons Roost # 1 & 2	Book 3429 - Page 362	13 N	2W	20/29
3	356824	Golden Venture # 1	Book 3096 - Page 774	12.5 N	2W	26
4	356825	Crazy 8 # 1 - 2 - 3 - 4	Book 3304 - Page 9 & 10	13 N	2W	32/33
5	356826	The Twins	Book 2890 - Page 051	12.5 N	2W	25/26
6	356827	Lucky Kathy	Book 2890 - Page 053	13 N	2W	32

Form: MCF108 Revised July 2014 Page 1 of 2



AFFIDAVIT OF PERFORMANCE OF ANNUAL WORK - page 2

	BLM Date Stamp	PHOENIX, ARIZONA	2018 AUS 13 P 2: 2

6. That between the dates starting at 12 o'clock noon on September 1, 2017 and ending at 12 o'clock noon on September 1, 2018 at least <u>125.00</u> dollars worth of work and improvements were done and performed upon said claim(s) or upon one or more of a contiguous group of claims for the benefit of all, wholly or partly outside of a contiguous group of claims for the benefit of all, not including the location work.

7. That the following persons were employed to perform the work and improvements described herein: _____

Bryan T. Timm

7

8

9

10

8. That the work and improvements performed were: ____

Water errosion repair to roads and drainages; Reclamation of disturbed areas.

9. Dated: 8-10-) 6 Signature: _ aunt 20 SUBSCRIBED AND SWORN TO before me, a Notary Public, this ____ day of Chu Sman By: Kent K Middal Notary Public Lerre Notary Public Vevepel County, Arizona My Comm. Expires 03-18-2028 My Commission Expires x \$10 = No. of Claims: Bureau of Land Management Check No .: Arizona State Office Receipt No.X www.blm.gov/az For BLM Use Only

Form: MCF108 Revised July 2014 Page 2 of 2

This form is available from the Arizona Geological Survey and may be reproduced.

When Recorded Return Docume :

E	3.•Timm
F	P. O. Box 11468
·P	rescott, AZ 86304
	Check here is this is a change of address.
Tel	ephone: 928-445-1917

E-mail address:

AFFIDAVIT OF PERFORMANCE OF ANNUAL WORK 1. State of Arizona, County of Yavapai ss: 2. I (Name) Bryan Timm	BLM Date	PHOENIX.	2018 AUS 1	CLM AF ST	
3. Reside at (Address) P. O. Box 11468 City Prescott County Yavapai	Stamp	ARIZONA	3 P 2: 21	ATE OFFICE	

State <u>AZ Zip</u> <u>86304</u> being duly sworn, depose and say that I am a citizen of the United States, more than eighteen years of age, and that all of the facts set forth in this affidavit, subject to the provisions and penalties of 18 U.S.C. 1001 pertaining to the filing of false, fictitious, or fraudulent statements with the United States, are true and correct according to the best of my knowledge, information and belief. 4. Owner's name and address (If not shown in Items 1-3 above).

5. That I am personally acquainted with the mining claim(s). The work and improvements were made by and at the expense of the owner(s) of said claim(s). Said contiguous group of claims, listed on this document, are situated in the

San Domingo (optional) Mining District; Maricopa County, Arizona.

Line No.	AMC NUMBER	CLAIM/SITE NAME	COUNTY RECORDER DATA (If available)	TWP	RNG	SEC
4	a state of the	J&B MINING CLAIM	96-0223106	7N	4W	24
2	ar Contration	00 A4				
3		n a - na - d ann ad cumanan deban ann i				
4						
5						
6						

Form: MCF108 Revised July 2014 Page 1 of 2

	BLM Date Stamp	PHOENIX, ARIZONA
7		
8		
9 10 6. That between the dates starting at 12 o'clock noon or at least \$ 125.00 dollar		
 a contiguous group of claims for the benefit of all, not in a contiguous group of claims for the benefit of all, not in 7. That the following persons were employed to perform Bryan T. Timm 8. That the work and improvements performed were:	n the work and improvements desc	
9. Dated: <u>8-10-18</u> Signature: <u>Byg</u> SUBSCRIBED AND SWORN TO before me, a Notary	/ - /	August 20 18
By: Bryan T Timm Notary Public Austra & Migdael		Kent K Migdol Notary Publia Yavapal County, Arizona Y Comm. Expires 03-18-2022
My Commission Expires <u>03/18/2022</u> Bureau of Land Management Arizona State Office	No. of Claims: Check No.: In Receipt No.: K K K	x \$10 = it 5 \5 \5

Page 2 of 2

This form is available from the Arizona Geological Survey and may be reproduced.

Stons Hidde Hole AMC 356822

Stons Roost # 1 & 2 AMC 356823

Golden Venture # 1 AMC 356824

Crazy 8 # 1-2-3-4 AMC 356825

The Twins AMC 356826

Lucky Kathy AMC 356827

J&B Mining Claim AMC 335414

After recording, please send copies of the Stons Hidde Hole, Stons Roost # 1&2, Golden Venture # 1, Crazy 8 # 1-2-3-4, The Twins, Lucky Kathy and J&B Mining Claim Affidavit of Annual Assessment Work and Maintenance Fee Waiver Certifications.

Thank you!

Bryan T. Timm P.O. Box 11468 Prescott, AZ. 86304 928 445-1917

8/10/2018

BUW XZ STATH

2018 AUG

ω σ

Ņ

N

PHOENIX, ARIZONA





CIM AZSTIVEN TE 2018 AUG 13 P 2: 21 HOENIX, ARIZONA

B.L.M. - Arizona State Office 1 North Central Ave. Ste. 800 Phoenix, Arizona 85004-2203 Attn: Mining Claims.

United States Department of the Interior Bureau of Land Management DIV OF LANDS, MINRLS & ENERGY

ONE N CENTRAL AVE PHOENIX, AZ 85004 -4427 Phone: 602-417-9200 .

Receipt

No:

4235158

Transaction #: 4350511 Date of Transaction: 08/14/2018

incorpi

CUSTOMER:

BRYAN T TIMM PO BOX 11468 PRESCOTT,AZ 86304-1468 US

LINE #	QTY	DESCRIPTION	REMARKS	UNIT PRICE	TOTAL
1	1.00	LOCATABLE MINERALS / MINING CLAIMS- NOT NEW-UNADJUD,ONE AUTH NO. ONLY / MINING CLAIM MONEY RECEIVED CASES: AMC356822/\$70.00	POL 2018/7 WAV	- n/a -	70.00
			TOTA	AL:	\$70.00

	······································	PAYMENT INFORMATIC)N	
1	AMOUNT:	70.00	POSTMARKED:	N/A
	TYPE:	CHECK	RECEIVED:	08/13/2018
	CHECK NO:	1614		
		TIMM, BRYAN T 711 W DELANO AVE PRESCOTT AZ 86301 US		

· · · · · · · · · · · · · · · · · · ·	REMARKS	

This receipt was generated by the automated BLM Collections and Billing System and is a paper representation of a portion of the official electronic record contained therein.

https://ilmocop0ap933.blm.doi.net/cgibin/cbsp/zorder

U ED STATE Form 3830-2 DEPARTMEN I OF THE I (October 2013) BUREAU OF LAND MAN MAINTENANCE FEE WAIVER	AGEMENT (30) FORM AP	1004-0114
. SEE INSTRUCTIONS C		
 of America on September 1, <u>2017</u>. 3. The undersigned have performed the assessment work required b the undersigned must file an affidavit of assessment work with the 4. The undersigned understand that if the assessment work obligation a notice of intent to hold reciting this condition must be recorded 5. The undersigned understand that mill and tunnel sites may also b intent to hold for these sites is required to be filed with the BLM 	g claims, mill, or tunnel sites located and maintained on Federal lands in t y law for each mining claim listed prior to filing this waiver and understan e Bureau of Land Management (BLM) by the December 30th following th on has not yet come due under 30 U.S.C. 28 (for those claims in their first a by the December 30th following the filing of this waiver. e listed on this waiver and be waived from payment of the maintenance fee by the December 30th following the filing of this waiver. 3 U.S.C. 1212 and 18 U.S.C. 1001, the filing or recording of a false, fictitio prison term not to exceed five years, or both.	d that by filing this form e filing of this waiver. assessment year only), e, and that a notice of
CLAIM OR SITE NAME	BLM RECORDATION SEI	RIAL NUMBER
1. STONS HIDDE HOLE	AMC 356822	
2.		
3.		
4.		>
		1. (1966)
	5	
		N CC
ő.	6 22 A	S TATE
5. 7.	@	
6. 7. 8.		
5. 6. 7. 8. 9. 10.		
6. 7. 8. 9.		
6. 7. 8. 9. 10.		
5. 7. 8. 9. 10. The owner(s) (claimants) of the above mining claims and sites are:		
6. 7. 8. 9. 10. The owner(s) (claimants) of the above mining claims and sites are: BRYAN T. TIMM	Bryan T. Com	

(Owner's Name - Please Print)

(Owner's	Signature)

(Owner's Mailing Address) (City) (State) (Zip Code) (Owner's Name - Please Print) 81. 11 (Owner's Signature) 0 (Owner's Mailing Address) (City) (State) (Zip Code) 557 120 2 10 (Owner's Name - Please Print) (Owner's Signature) (Zip Code) (Owner's Mailing Address) (City) (State) (Continued on page 2) BY

(Owner's Name - Please Print)	(Owner's Signature)		
(Owner's Mailing Address)	(City)	(State)	(Zip Code)
(Owner's Name - Please Print)	(Own	er's Signature)	
(Owner's Mailing Address)	(City)	(State)	(Zip Code)
(Owner's Name - Please Print)	(Own	er's Signature)	
(Owner's Mailing Address)	(City)	(State)	(Zip Code)
(Owner's Name - Please Print)	(Own	er's Signature)	
(Owner's Mailing Address)	(City)	(State)	(Zip Code)
U.S.C. 1001 and 43 U.S.C. 1212 make it a crime for any person knowing se, fictitious or fraudulent statements or representations as to any matter v	ly and willfully to make to any departs vithin its jurisdiction.	ment or agency of the	United States a


INSTRUCTIONS

- 1. This certification is made under the provisions of 43 U.S.C. § 1744 and 30 U.S.C. §28-28k and the regulations thereunder (43 CFR Part 3830).
- 2. The claimant(s) must fill in the dates in paragraph 1 for the beginning and ending of the assessment year for which this waiver is sought.
- 3. The claimant(s) must fill in the date in paragraph 2 for the beginning of the assessment year for which this waiver is sought.
- 4. All claim and site names and BLM serial numbers must be listed for the mining claims, mill sites, and tunnel sites for which the waiver is sought.
- 5. All owners of the mining claims, mill sites, and tunnel sites and their addresses must be given.

S

16

- 6. This waiver form must be signed by all the claimants or their designated agent, in original form. If an agent is designated, a notarized designation of agent, signed by all of the claimants with proper address given, must be submitted with this waiver.
- 7. This form must be filed no later than September 1st for the upcoming assessment year in the BLM State Office where the mining claims or sites are recorded, or the waiver cannot be granted by the BLM. (Example: To obtain a waiver for the assessment year 2012, which begins on September 1, 2011, you must qualify for and file for a waiver no later than September 1, 2011, in the proper BLM State Office.)
- 8. For all mining claims which require assessment work, you must record an affidavit of labor on or before the December 30th immediately following the filing of this waiver. For all other mining claims or sites waived, you must record a notice of intent to hold on or before the December 30th immediately following the filing of this waiver.
- 9. Mill and tunnel sites may also be listed on this waiver and be waived from payment of the maintenance fee. A notice of intent to hold for these sites is required to be filed by the December 30th following the filing of this waiver.



	u ED STATES DEPARTMEN I OF THE INTERIOR BUREAU OF LAND MANAGEMENT MAINTENANCE FEE WAIVER CERTIFICATION	FORM APPROVED OMB NO. 1004-0114 Expires: October 31, 2016
•	SEE INSTRUCTIONS ON PAGE 2	
 The of 2 The the the The a n The inte The doc 	is small miner waiver is filed for the assessment year beginning on September 1, <u>2017</u> and ending on Sec e undersigned and all related parties owned ten or fewer mining claims, mill, or tunnel sites located and mai America on September 1, <u>2017</u> . e undersigned have performed the assessment work required by law for each mining claim listed prior to filir e undersigned must file an affidavit of assessment work with the Bureau of Land Management (BLM) by the e undersigned understand that if the assessment work obligation has not yet come due under 30 U.S.C. 28 (for otice of intent to hold reciting this condition must be recorded by the December 30th following the filing of the e undersigned understand that mill and tunnel sites may also be listed on this waiver and be waived from pay ent to hold for these sites is required to be filed with the BLM by the December 30th following the filing of the e undersigned understand and acknowledge that pursuant to 43 U.S.C. 1212 and 18 U.S.C. 1001, the filing of cument with the BLM may result in a fine of up to \$250,000, a prison term not to exceed five years, or both. e mining claims, mill or tunnel sites for which this waiver from payment of the maintenance fees is requested	ntained on Federal lands in the United States ng this waiver and understand that by filing this form, December 30th following the filing of this waiver. or those claims in their first assessment year only), this waiver. ment of the maintenance fee, and that a notice of his waiver. r recording of a false, fictitious, or fraudulent

	CLAIM OR SITE NAME	BLM RECORDATION SERIAL NUMBER
1. STONS ROOST # 1 &	2	AMC 356823
2.		
3.		
4.		
5.		
6.	· · · · · · · · · · · · · · · · · · ·	
7.		70
8.		
9.		
10.		
		L

The owner(s) (claimants) of the above mining claims and sites are:

SHARON A. MUELLER		Sharon o	2 myel	ler	
(Owner's Name - Please Print)			(Owner's Signa	iture)	
P. O. BOX 2041		CHINO VALLEY		AZ	86323
(Owner's Mailing Address)		(City)		(State)	(Zip Code)
BRYAN T. TIMM		Burn T.	<i>[</i>		
(Owner's Name - Please Print)			(Owner's Signa	iture)	
P. O. BOX 11468		PRESCOTT		AZ	86304
(Owner's Mailing Address)		(City)	-	(State)	(Zip Code)
E E			8		
(Owner's Name - Please Print)			(Öwner's Signa	iture) o	ECE
				N	Z
(Owner's Mailing Address)		(City)	8	State)	(Zip Code)
	Helevero	and proved in some limit		4 ÷	5
Owner's Name - Please Print)	yan		(Owner's Signa		
	SEI	P 0 7 2017	1 mer		-
(Owner's Mailing Address)		(City)		(State)	(Zip Code)
(Continued on page 2)	BY:				


(Owner's Name - Please Print)	(Owner's Signature)				
(Owner's Mailing Address)	(City)	(State)	(Zip Code)		
(Owner's Name - Please Print)	(Owr	er's Signature)	-		
(Owner's Mailing Address)	(City)	(State)	(Zip Code)		
(Owner's Name - Please Print)	(Own	er's Signature)			
(Owner's Mailing Address)	(City)	(State)	(Zip Code)		
(Owner's Name - Please Print)	(Own	er's Signature)			
(Owner's Mailing Address)	(City)	(State)	(Zip Code)		

INSTRUCTIONS

- 1. This certification is made under the provisions of 43 U.S.C. § 1744 and 30 U.S.C. §28-28k and the regulations thereunder (43 CFR Part 3830).
- 2. The claimant(s) must fill in the dates in paragraph 1 for the beginning and ending of the assessment year for which this waiver is sought.
- 3. The claimant(s) must fill in the date in paragraph 2 for the beginning of the assessment year for which this waiver is sought.
- 4. All claim and site names and BLM serial numbers must be listed for the mining claims, mill sites, and tunnel sites for which the waiver is sought.
- 5. All owners of the mining claims, mill sites, and tunnel sites and their addresses must be given.
- 6. This waiver form must be signed by all the claimants or their designated agent, in original form. If an agent is designated, a notarized designation of agent, signed by all of the claimants with proper address given, must be submitted with this waiver.
- 7. This form must be filed no later than September 1st for the upcoming assessment year in the BLM State Office where the mining claims or sites are recorded, or the waiver cannot be granted by the BLM. (Example: To obtain a waiver for the assessment year 2012, which begins on September 1, 2011, you must qualify for and file for a waiver no later than September 1, 2011, in the proper BLM State Office.)
- 8. For all mining claims which require assessment work, you must record an affidavit of labor on or before the December 30th immediately following the filing of this waiver. For all other mining claims or sites waived, you must record a notice of intent to hold on or before the December 30th immediately following the filing of this waiver.
- 9. Mill and tunnel sites may also be listed on this waiver and be waived from payment of the maintenance fee. A notice of intent to hold for these sites is required to be filed by the December 30th following the filing of this waiver.



Form 3830-2 (October 2013)	U ED STATES DEPARTMENT OF THE INTERIOR BUREAU OF LAND MANAGEMENT MAINTENANCE FEE WAIVER CERTIFICATION	and
	MAINTENANCE FEE WAIVER CERTIFICATION	· · · · · · · · · · · · · · · · · · ·



FORM APPROVED OMB NO. 1004-0114 Expires: October 31, 2016

SEE INSTRUCTIONS ON PAGE 2

- 1. This small miner waiver is filed for the assessment year beginning on September 1, 2017 and ending on September 1, 2018
- 2. The undersigned and all related parties owned ten or fewer mining claims, mill, or tunnel sites located and maintained on Federal lands in the United States of America on September 1, 2017.
- 3. The undersigned have performed the assessment work required by law for each mining claim listed prior to filing this waiver and understand that by filing this form, the undersigned must file an affidavit of assessment work with the Bureau of Land Management (BLM) by the December 30th following the filing of this waiver.
- 4. The undersigned understand that if the assessment work obligation has not yet come due under 30 U.S.C. 28 (for those claims in their first assessment year only), a notice of intent to hold reciting this condition must be recorded by the December 30th following the filing of this waiver.
- 5. The undersigned understand that mill and tunnel sites may also be listed on this waiver and be waived from payment of the maintenance fee, and that a notice of intent to hold for these sites is required to be filed with the BLM by the December 30th following the filing of this waiver.
- 6. The understand and acknowledge that pursuant to 43 U.S.C. 1212 and 18 U.S.C. 1001, the filing or recording of a false, fictitious, or fraudulent document with the BLM may result in a fine of up to \$250,000, a prison term not to exceed five years, or both.
- 7. The mining claims, mill or tunnel sites for which this waiver from payment of the maintenance fees is requested are:

	CLAIM OR SITE NAME	BLM RECORDATION SERIAL NUMBER
1. GOLDEN VENTURE # 7	1	- AMC 356824
2.		
3.		
4.		
5.		
6.		
7.		
8.		
9.		
10.		

The owner(s) (claimants) of the above mining claims and sites are:

SHARON A. MUELLER		Sharon a	Sharon a muella				
	(Owner's Name - Please Print)	(Owner's Signature)					
P. O. BOX 2041 (Owner's Mailing Address)		CHINO VALLEY		AZ	86323		
		(City)		(State)	(Zip Code)		
BRYAN T. TIMM		Busen 7	. Tim				
	(Owner's Name - Please Print)		(Owner's Signatu	re)			
P. O. BOX 11468		PRESCOTT		AZ	86304		
	(Owner's Mailing Address)	(City)	7	(State)	(Zip Code)		
JACKIE L. TIMM	E	Jackin A	Time		K		
P. O. BOX 11468	(Owner's Name - Please Print)	PRESCOTT	(Owner's Signatu	re)	86,304		
	(Owner's Mailing Address)	(City)	2	(State)	Zip Code)		
100	482		20	P			
any of Annotation Second Second	(Owner's Name - Please Print) SEP 0.7 201	7	(Owner's Signatu	re):	Ĉ		
	(Owner's Mailing Address)	(City)		(State)	(Zip Code)		
(Continued on page 2)	Вү:						

(Owner's Name - Please Print)	(Owr	er's Signature)	
(Owner's Mailing Address)	(City)	(State)	(Zip Code)
(Owner's Name - Please Print)	(Owr	er's Signature)	
(Owner's Mailing Address)	(City)	(State)	(Zip Code)
(Owner's Name - Please Print)	(Owr	er's Signature)	
(Owner's Mailing Address)	(City)	(State)	(Zip Code)
(Owner's Name - Please Print)	(Own	er's Signature)	
(Owner's Mailing Address)	(City)	(State)	(Zip Code)

INSTRUCTIONS

- 1. This certification is made under the provisions of 43 U.S.C. § 1744 and 30 U.S.C. §28-28k and the regulations thereunder (43 CFR Part 3830).
- 2. The claimant(s) must fill in the dates in paragraph 1 for the beginning and ending of the assessment year for which this waiver is sought.
- 3. The claimant(s) must fill in the date in paragraph 2 for the beginning of the assessment year for which this waiver is sought.
- 4. All claim and site names and BLM serial numbers must be listed for the mining claims, mill sites, and tunnel sites for which the waiver is sought.
- 5. All owners of the mining claims, mill sites, and tunnel sites and their addresses must be given.
- 6. This waiver form must be signed by all the claimants or their designated agent, in original form. If an agent is designated, a notarized designation of agent, signed by all of the claimants with proper address given, must be submitted with this waiver.
- 7. This form must be filed no later than September 1st for the upcoming assessment year in the BLM State Office where the mining claims or sites are recorded, or the waiver cannot be granted by the BLM. (Example: To obtain a waiver for the assessment year 2012, which begins on September 1, 2011, you must qualify for and file for a waiver no later than September 1, 2011, in the proper BLM State Office.)
- 8. For all mining claims which require assessment work, you must record an affidavit of labor on or before the December 30th immediately following the filing of this waiver. For all other mining claims or sites waived, you must record a notice of intent to hold on or before the December 30th immediately following the filing of this waiver.
- 9. Mill and tunnel sites may also be listed on this waiver and be waived from payment of the maintenance fee. A notice of intent to hold for these sites is required to be filed by the December 30th following the filing of this waiver.



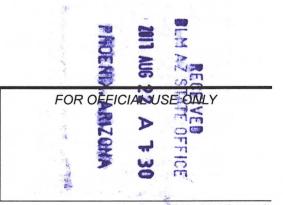


Form 3830-2 (October 2013)	U ED STATES DEPARTMEN I OF THE INTERIOR BUREAU OF LAND MANAGEMENT MAINTENANCE FEE WAIVER CERTIFIC			FORM APPR OMB NO. 100 xpires: Octobe	04-0114
	SEE INSTRUCTIONS ON PAGE 2	2		spires. Octobe	. 51, 2010
 The undersigned and a of America on Septemi The undersigned have the undersigned must f The undersigned under a notice of intent to ho The undersigned under intent to hold for these The undersigned under document with the BL 	performed the assessment work required by law for each ile an affidavit of assessment work with the Bureau of L rstand that if the assessment work obligation has not yet ld reciting this condition must be recorded by the Decem rstand that mill and tunnel sites may also be listed on this sites is required to be filed with the BLM by the Decem rstand and acknowledge that pursuant to 43 U.S.C. 1212 M may result in a fine of up to \$250,000, a prison term n ll or tunnel sites for which this waiver from payment of	I, or tunnel sites locate n mining claim listed p and Management (BLI come due under 30 U., hber 30th following the s waiver and be waived ber 30th following the and 18 U.S.C. 1001, th not to exceed five years	d and maintained on Fede rior to filing this waiver a M) by the December 30th S.C. 28 (for those claims e filing of this waiver. d from payment of the ma filing of this waiver. he filing or recording of a s, or both. s requested are:	eral lands in the nd understand th following the fi in their first asse intenance fee, a false, fictitious,	hat by filing this form, ling of this waiver. essment year only), and that a notice of or fraudulent
	CLAIM OR SITE NAME		BLM RECORD	ATION SERIA	AL NUMBER
1. CRAZY 8 # 1 - 2	- 3 - 4		AMC 356825		
2.					
3.					
4. 5.					
5. 7.			* *		
3.					
Э.					K
10.					
The owner(s) (claimants)	of the above mining claims and sites are:				1A
SHARON A. MUEL	LER	81			
	(Owner's Name - Please Print)	Shalo	(Owner's Sig	elun -	5
P. O. BOX 2041		CHINO VALLE		AZ	86323
	(Owner's Mailing Address)	(1	City)	(State)	(Zip Code)
		0			
PATRICIA L. HECK		Vance	ad. pick	•	
3501 N. LYNN DRI	(Owner's Name - Please Print)	PRESCOTT V	(Owner's Sig	gnature) AZ	86314
	(Owner's Mailing Address)		City)	(State)	(Zip Code)
BRYAN T. TIMM	3 8	Briso	n i i m		
	(Owner's Name - Please Print)	PPECOTT	(Owner's Sig		00004
P. O. BOX 11468		PRESCOTT		AZ	86304
	(Owner's Mailing Address)	()	City)	(State)	(Zip Code)
JACKIE L. TIMM	A B UNTEREN	Qual	h. Tim		
These is	(Owner's Name - Please Print)	Then	(Owner's Sig	gnature)	
P. O. BOX 11468		PRESCOTT	City)	AZ	86304 (Zip Code)

(Owner's Name - Please Print)	(Owr	er's Signature)	
(Owner's Mailing Address)	(City)	(State)	(Zip Code
(Owner's Name - Please Print)	(Owr	er's Signature)	
(Owner's Mailing Address)	(City)	(State)	(Zip Code)
(Owner's Name - Please Print)	(Own	er's Signature)	
(Owner's Mailing Address)	(City)	(State)	(Zip Code)
(Owner's Name - Please Print)	(Own	er's Signature)	
(Owner's Mailing Address)	(City)	(State)	(Zip Code

INSTRUCTIONS

- 1. This certification is made under the provisions of 43 U.S.C. § 1744 and 30 U.S.C. §28-28k and the regulations thereunder (43 CFR Part 3830).
- 2. The claimant(s) must fill in the dates in paragraph 1 for the beginning and ending of the assessment year for which this waiver is sought.
- 3. The claimant(s) must fill in the date in paragraph 2 for the beginning of the assessment year for which this waiver is sought.
- 4. All claim and site names and BLM serial numbers must be listed for the mining claims, mill sites, and tunnel sites for which the waiver is sought.
- 5. All owners of the mining claims, mill sites, and tunnel sites and their addresses must be given.
- 6. This waiver form must be signed by all the claimants or their designated agent, in original form. If an agent is designated, a notarized designation of agent, signed by all of the claimants with proper address given, must be submitted with this waiver.
- 7. This form must be filed no later than September 1st for the upcoming assessment year in the BLM State Office where the mining claims or sites are recorded, or the waiver cannot be granted by the BLM. (Example: To obtain a waiver for the assessment year 2012, which begins on September 1, 2011, you must qualify for and file for a waiver no later than September 1, 2011, in the proper BLM State Office.)
- 8. For all mining claims which require assessment work, you must record an affidavit of labor on or before the December 30th immediately following the filing of this waiver. For all other mining claims or sites waived, you must record a notice of intent to hold on or before the December 30th immediately following the filing of this waiver.
- 9. Mill and tunnel sites may also be listed on this waiver and be waived from payment of the maintenance fee. A notice of intent to hold for these sites is required to be filed by the December 30th following the filing of this waiver.



Form 3830-2 (October 2013)	U ED STATES DEPARTMENT OF THE INTERIO BUREAU OF LAND MANAGEME MAINTENANCE FEE WAIVER CERTIF	NT (Glo)	M	FORM APPF OMB NO. 10 Expires: Octob	04-0114
	SEE INSTRUCTIONS ON PAGE	E 2		Expires. Octob	er 51, 2016
 The undersigned and a of America on Septem The undersigned have the undersigned must The undersigned must The undersigned under a notice of intent to he The undersigned under intent to hold for these The undersigned under document with the BI 	ver is filed for the assessment year beginning on Septe all related parties owned ten or fewer mining claims, ber 1, <u>2017</u> . • performed the assessment work required by law for e file an affidavit of assessment work with the Bureau or erstand that if the assessment work obligation has not y old reciting this condition must be recorded by the De- erstand that mill and tunnel sites may also be listed on e sites is required to be filed with the BLM by the Dec- erstand and acknowledge that pursuant to 43 U.S.C. 12 LM may result in a fine of up to \$250,000, a prison ter ill or tunnel sites for which this waiver from payment	mill, or tunnel sites locate each mining claim listed p of Land Management (BLI yet come due under 30 U. cember 30th following the this waiver and be waived ember 30th following the 212 and 18 U.S.C. 1001, th m not to exceed five years	d and maintain rior to filing th M) by the Decc S.C. 28 (for the filing of this w I from paymen filing of this w he filing or reco , or both.	ed on Federal lands in the is waiver and understand t ember 30th following the f ose claims in their first ass vaiver. t of the maintenance fee, a vaiver. ording of a false, fictitious	hat by filing this form, iling of this waiver. essment year only), nd that a notice of
	CLAIM OR SITE NAME		BLMI	RECORDATION SERI	AL NUMBER
1. THE TWINS		×	AMC 3568	326	
2.					
3.					
4.					
5.					
6.					
7.					A10
8.				2	
9.					1
10.					
The owner(s) (claimants)	of the above mining claims and sites are:				
BRYAN T. TIMM		Buy	on T.	Tim	
	(Owner's Name - Please Print)	DDF000TT	, (C	Owner's Signature)	00004
P. O. BOX 11468		PRESCOTT		AZ	86304
	(Owner's Mailing Address)		City)	(State)	(Zip Code)
JACKIE L. TIMM		Jack	L.T	inn	
	(Owner's Name - Please Print)	DEFOCATT	(0	Owner's Signature)	86204
P. O. BOX 11468	(O	PRĚSCOTT		AZ	86304 (7in Codo)
	(Owner's Mailing Address)))	City)	(State)	(Zip Code)
1) 1000			24 23 2		
8×2 ((Owner's Name - Please Print)		((Dwne Signa ()	

(Continued on page 2)

1972 L.

-1-1-

3

6

4

(Owner's Mailing Address)

(Owner's Name - Please Print)

(Owner's Mailing Address)

483

B

SEP 67 2017

NW

(Owner') Signature

あるか

(City)

(City)

-

0 111

(State)

(State)

-7 CE (Zip Code)

(Zip Code)

(Owner's Name - Please Print)	(Owr	er's Signature)	
(Owner's Mailing Address)	(City)	(State)	(Zip Code)
(Owner's Name - Please Print)	(Own	er's Signature)	
(Owner's Mailing Address)	(City)	(State)	(Zip Code)
(Owner's Name - Please Print)	(Own	er's Signature)	
(Owner's Mailing Address)	(City)	(State)	(Zip Code)
(Owner's Name - Please Print)	(Own	er's Signature)	
(Owner's Mailing Address)	(City)	(State)	(Zip Code)

INSTRUCTIONS

- 1. This certification is made under the provisions of 43 U.S.C. § 1744 and 30 U.S.C. §28-28k and the regulations thereunder (43 CFR Part 3830).
- 2. The claimant(s) must fill in the dates in paragraph 1 for the beginning and ending of the assessment year for which this waiver is sought.
- 3. The claimant(s) must fill in the date in paragraph 2 for the beginning of the assessment year for which this waiver is sought.
- 4. All claim and site names and BLM serial numbers must be listed for the mining claims, mill sites, and tunnel sites for which the waiver is sought.
- 5. All owners of the mining claims, mill sites, and tunnel sites and their addresses must be given.

HOEMAY, ANIZONA

1

- 6. This waiver form must be signed by all the claimants or their designated agent, in original form. If an agent is designated, a notarized designation of agent, signed by all of the claimants with proper address given, must be submitted with this waiver.
- 7. This form must be filed no later than September 1st for the upcoming assessment year in the BLM State Office where the mining claims or sites are recorded, or the waiver cannot be granted by the BLM. (Example: To obtain a waiver for the assessment year 2012, which begins on September 1, 2011, you must qualify for and file for a waiver no later than September 1, 2011, in the proper BLM State Office.)
- 8. For all mining claims which require assessment work, you must record an affidavit of labor on or before the December 30th immediately following the filing of this waiver. For all other mining claims or sites waived, you must record a notice of intent to hold on or before the December 30th immediately following the filing of this waiver.
- 9. Mill and tunnel sites may also be listed on this waiver and be waived from payment of the maintenance fee. A notice of intent to hold for these sites is required to be filed by the December 30th following the filing of this waiver.

111

FOR

	Form 3830-2 (October 2013) DEPARTMENI OF THE INTERIOR BUREAU OF LAND MANAGEMENT MAINTENANCE FEE WAIVER CERTIFICATION SEE INSTRUCTIONS ON PAGE 2	<i>Am C 356 822</i> FORM APPROVED OMB NO. 1004-0114 Expires: October 31, 2016
		ptember 1, <u>2018</u> .
2.	. The undersigned and all related parties owned ten or fewer mining claims, mill, or tunnel sites located and mair of America on September 1, 2017	tained on Federal lands in the United States
3.	. The undersigned have performed the assessment work required by law for each mining claim listed prior to film	g this waiver and understand that by filing this form.
	the undersigned must file an affidavit of assessment work with the Bureau of Land Management (BLM) by the I	
4.	. The undersigned understand that if the assessment work obligation has not yet come due under 30 U.S.C. 28 (fo a notice of intent to hold reciting this condition must be recorded by the December 30th following the filing of the second seco	

5. The undersigned understand that mill and tunnel sites may also be listed on this waiver and be waived from payment of the maintenance fee, and that a notice of intent to hold for these sites is required to be filed with the BLM by the December 30th following the filing of this waiver.

6. The undersigned understand and acknowledge that pursuant to 43 U.S.C. 1212 and 18 U.S.C. 1001, the filing or recording of a false, fictitious, or fraudulent document with the BLM may result in a fine of up to \$250,000, a prison term not to exceed five years, or both.

7. The mining claims, mill or tunnel sites for which this waiver from payment of the maintenance fees is requested are:

CLAIM OR SITE NAME	/ BLM RECORDATION SERIAL NUMBER
1. LUCKY KATHY	AMC 356827
2.	
3.	
4.	
5.	
6.	
7.	
8.	
9.	
10.	

The owner(s) (claimants) of the above mining claims and sites are:

				0	(0) 6'	\ \	
(Owner's Name - Please Print)					(Owner's Signat		
P. O. BOX 11468 (Owner's Mailing Address)		PRESCOT	Т		AZ	86304	
			(City)			(Zip Code)	
JACKIE L. TIMM			Que	shin L.	Tim	_	
	(Owner's Name - Please Print)				(Owner's Signat	ture)	
P. O. BOX 11468			PRESCOT	Т		AZ	86304
	(Owner's Mailing Address)	иннания и основно и составляния.		(City)		(State)	(Zip Code)
					·····	- B k	
60.9	6-19 ST."					2 2	
2	(Owner's Name - Please Print)				(Owner's Signat		m
1.4 C	SM				2	22 3	č
	(Owner's Mailing Address)	Th		(City)		(State)	(Zip Code)
20	A N	YENTE	REN		2	-	
	(Owner's Name - Please Print)	SEP 0	7 2017		(Owner's Signat	ture 🧩 🧖	
1 1	(Owner's Mailing Address)	BY:		(City)		(State)	(Zip Code)

(Owner's Name - Please Print)	(Owner's Signature)				
(Owner's Mailing Address)	(City)	(State)	(Zip Code)		
(Owner's Name - Please Print)	(Owner's Signature)				
(Owner's Mailing Address)	(City)	(State)	(Zip Code)		
(Owner's Name - Please Print)	(Owner's Signature)				
(Owner's Mailing Address)	(City)	(State)	(Zip Code)		
(Owner's Name - Please Print)	(Owner's Signature)				
(Owner's Mailing Address)	(City)	(State)	(Zip Code)		

INSTRUCTIONS

- 1. This certification is made under the provisions of 43 U.S.C. § 1744 and 30 U.S.C. §28-28k and the regulations thereunder (43 CFR Part 3830).
- 2. The claimant(s) must fill in the dates in paragraph 1 for the beginning and ending of the assessment year for which this waiver is sought.
- 3. The claimant(s) must fill in the date in paragraph 2 for the beginning of the assessment year for which this waiver is sought.
- 4. All claim and site names and BLM serial numbers must be listed for the mining claims, mill sites, and tunnel sites for which the waiver is sought.
- 5. All owners of the mining claims, mill sites, and tunnel sites and their addresses must be given.
- 6. This waiver form must be signed by all the claimants or their designated agent, in original form. If an agent is designated, a notarized designation of agent, signed by all of the claimants with proper address given, must be submitted with this waiver.
- 7. This form must be filed no later than September 1st for the upcoming assessment year in the BLM State Office where the mining claims or sites are recorded, or the waiver cannot be granted by the BLM. (Example: To obtain a waiver for the assessment year 2012, which begins on September 1, 2011, you must qualify for and file for a waiver no later than September 1, 2011, in the proper BLM State Office.)
- 8. For all mining claims which require assessment work, you must record an affidavit of labor on or before the December 30th immediately following the filing of this waiver. For all other mining claims or sites waived, you must record a notice of intent to hold on or before the December 30th immediately following the filing of this waiver.
- 9. Mill and tunnel sites may also be listed on this waiver and be waived from payment of the maintenance fee. A notice of intent to hold for these sites is required to be filed by the December 30th following the filing of this waiver.

SE ONLY

FOROF

語れる

When Recorded Return Document to:

B. Timm

P.O. Box 11468

Prescott, AZ. 86304

Amc 335414 356822

Check here is this is a change of address.

Telephone: <u>928-445-1917</u>

E-mail address:

b

AFFIDAVIT OF PERFORMANCE OF ANNUAL WORK			2	E E		•
1. State of Arizona, County of <u>Yavapai</u>	_ss:	BLM	ENL	AUG	AZS	
2. I (Name) <u>Bryan Timm</u>	``	Date Stamp		22	CEN	
3. Reside at (Address) <u>P.O. Box 11468</u>		r	EZ.	Þ	C C	
			C NA	بہ س	FEC	
City Prescott County Yavapai			ý.	ē	m	

State <u>AZ</u> Zip <u>86304</u> being duly sworn, depose and say that I am a citizen of the United States, more than eighteen years of age, and that all of the facts set forth in this affidavit, subject to the provisions and penalties of 18 U.S.C. 1001 pertaining to the filing of false, fictitious, or fraudulent statements with the United States, are true and correct according to the best of my knowledge, information and belief. 4. Owner's name and address (If not shown in Items 1-3 above).

5. That I am personally acquainted with the mining claim(s). The work and improvements were made by and at the expense of the owner(s) of said claim(s). Said contiguous group of claims, listed on this document, are situated in the

Hassay	ampa	(optional) Mining District;	Yavapai / Walker	County,	Arizona.	
Line No.	AMC NUMBER	CLAIM/SITE NAME	COUNTY RECORDER DATA (If available)	TWP	RNG	SEC
1	356822	Stons Hidde Hole	Book 3550 - Page 479	13 N	2W	20/21 29/28
2	356823	Stons Roost # 1 & 2	Book 3429 - Page 362	13 N	2W	20/29
3	356824	Golden Venture # 1	Book 3096 - Page 774	12.5 N	2W	26
4	356825	Crazy 8 # 1 - 2 - 3 - 4	Book 3304 - Page 9 & 10	13 N	2W	32/33
5	356826	The Twins	Book 2890 - Page 051	12.5 N	2W	25/26
6	356827	Lucky Kathy	Book 2890 - Page 053	13 N	2W	32



Form: MCF108 Revised July 2014 Page 1 of 2

	BLM Date Stamp		BLU AZ SIAR
1 1 1 1 1 1 1 1 1 1 1 1 1 1 1 1 1 1 1			
13.2 1.1		1. A.	
Ł.			

6. That between the dates starting at 12 o'clock noon on September 1, 2016 and ending at 12 o'clock noon on September 1, 2017 at least <u>125.00</u> dollars worth of work and improvements were done and performed upon said claim(s) or upon one or more of a contiguous group of claims for the benefit of all, wholly or partly outside of a contiguous group of claims for the benefit of all, not including the location work.

7. That the following persons were employed to perform the work and improvements described herein:

J. McGannon and B. Timm

7

8

9

10

8. That the work and improvements performed were: _

Road repair; Water errosion repair to roads and drainages; Reclamation of disturbed areas.

9. Dated: 8-18-17 Signature: day of Cynthia Hathaway SUBSCRIBED AND SWORN TO before me, a Notary Public, this 20 Notary Public By: Yavapai County, Arizona My Comm. Expires Notary Public 03-02-2019 My Commission Expires No. of Claims: x \$10 = Check No.: P **Bureau of Land Management** Init **Arizona State Office** Receipt No.: \ www.blm.gov/az For BLM Use Only

Form: MCF108 Revised July 2014 Page 2 of 2

This form is available from the Arizona Geological Survey and may be reproduced.

When Recorded Return Document to:

B. Timm	
P. O. Box 1	1468
Prescott, AZ	86304
Check he	ere is this is a change of address.
Telephone:	928-445-1917
E-mail addres	s <u>.</u>
	lande an 1 Maria - Maria

AFFIDAVIT OF PERFORMANCE OF ANNUAL WORK				
1. State of Arizona, County of Yavapai 2. I (Name) Bryan Timm	6S:	BLM Date	PHUEK	ALH AZ
3. Reside at (Address)P. O. Box 11468		Stamp	K. ABL	STATE
City Prescott County Yavapai			-	
State <u>AZ</u> Zip <u>86304</u> being duly sworn, depose and say eighteen years of age, and that all of the facts set forth in this aff U.S.C. 1001 pertaining to the filing of false, fictitious, or frauduler	idavit, sub	pject to the pro	ovisions and	penalties of 18

atements with the United States, are true and r fraudulent st correct according to the best of my knowledge, information and belief. 4. Owner's name and address (If not shown in Items 1-3 above).

5. That I am personally acquainted with the mining claim(s). The work and improvements were made by and at the expense of the owner(s) of said claim(s). Said contiguous group of claims, listed on this document, are situated in the

an Do	omingo	(optional) Mining District;	Maricopa	County,	Arizona.	
Line No.	AMC NUMBER	CLAIM/SITE NAME	COUNTY RECORDER DATA (If available)	TWP	RNG	SEC
1	335414	J & B MINING CLAIM	96-0223106	7N	4W	24
2	le du cara de la composición de la comp Composición de la composición de la comp					
3	4 9 to 112 (
4						
5						
6						

Form: MCF108 Revised July 2014 Page 1 of 2

AFFIDAVIT OF PERFORMANCE OF ANNUAL WORK - page 2

						BLM Date Stamp	 	2 3	1 60 311 111 S	BECEIVE
7	100 100 100	- Transformer		 	and they may the		 5		,	OFFICE
8	fanstra dist 1 and 1		1	 		 	\$	ں <u>،</u>	2	m.
9		2				 	 		_	
10	475 475					 				

6. That between the dates starting at 12 o'clock noon on September 1, $20\underline{16}$ and ending at 12 o'clock noon on September 1, $20\underline{17}$ at least $\underline{125.00}$ dollars worth of work and improvements were done and performed upon said claim(s) or upon one or more of a contiguous group of claims for the benefit of all, wholly or partly outside of a contiguous group of claims for the benefit of all, not including the location work.

7. That the following persons were employed to perform the work and improvements described herein:

J. McGannon and B. Timm

8. That the work and improvements performed were: _ Road & erosion repair and reclimation of disturbed areas.

9. Dated: 8-18-17 Signature: 18-11-17	1./m	
SUBSCRIBED AND SWORN TO before me, a Notary P By:	ublic, this	day of <u>Cynthla Hathaway</u> Cynthla Hathaway Notary Public Yavapai County, Arizona My Comm. Expires 03-02-2019
Bureau of Land Management Arizona State Office www.bim.gov/az	No. of Clair Check No.: Receipt No. For BLM Us	Init

This form is available from the Arizona Geological Survey and may be reproduced.

Stons Hidde Hole AMC 356822

١

. 4

Stons Roost # 1 & 2 AMC 356823

Golden Venture # 1 AMC 356824

Crazy 8 # 1-2-3-4 AMC 356825

The Twins AMC 356826

Lucky Kathy AMC 356827

J&B Mining Claim AMC 335414

After recording, please send copies of the Stons Hidde Hole, Stons Roost # 1&2, Golden Venture # 1, Crazy 8 # 1-2-3-4, The Twins, Lucky Kathy and J&B Mining Claim Affidavit of Annual Assessment Work and Maintenance Fee Waiver Certifications.

Thank you!

n 1.1-

Bryan T. Timm P.O. Box 11468 Prescott, AZ. 86304 928 445-1917

Sar	100	181	
	DEN	2017 AUG 22	BLM AZ STATE OFFICE
		22	EN
ų.	WZG	A	OF OF
ų.	P		
4 4 H	5	129	CE.

8/18/2017

United States Department of the Interior Bureau of Land Management DIV OF LANDS, MINRLS & ENERGY ONE N CENTRAL AVE PHOENIX, AZ 85004 -4427 Phone: 602-417-9200

Receipt

No:

3949790

Transaction #: 4059516 Date of Transaction: 08/22/2017

CUSTOMER:

BRYAN TIMM 711 W DELANO AVE PRESCOTT,AZ 86301-1103 US

LINE #	QTY	DESCRIPTION	REMARKS	UNIT PRICE	TOTAL	
1	1.00	,	POL 2017/7 WAV	- n/a -	70.00	
	TOTAL:					

PAYMENT INFORMATION									
1	AMOUNT:	70.00	POSTMARKED:	08/18/2017					
	TYPE:	CHECK	RECEIVED:	08/22/2017					
	CHECK NO: 1599								
	NAME: TIMM, BRYAN T								
		711 W DELANO AVE							
		PRESCOTT AZ 86301-1103 US							

REMARKS

This receipt was generated by the automated BLM Collections and Billing System and is a paper representation of a portion of the official electronic record contained therein.

Form 38 (Octobe	17/11/0	FORM APPROVED OMB NO. 1004-0114 Expires: October 31, 2016
	SEE INSTRUCTIONS ON PAGE 2	356822
2. The u	mall miner waiver is filed for the assessment year beginning on September 1, <u>2016</u> and ending on September and all related parties owned ten or fewer mining claims, mill, or tunnel sites located and mair erica on September 1, 2016.	
3. The u	ndersigned have performed the assessment work required by law for each mining claim listed prior to filin dersigned must file an affidavit of assessment work with the Bureau of Land Management (BLM) by the I	

4. The undersigned understand that if the assessment work obligation has not yet come due under 30 U.S.C. 28 (for those claims in their first assessment year only), a notice of intent to hold reciting this condition must be recorded by the December 30th following the filing of this waiver.

5. The undersigned understand that mill and tunnel sites may also be listed on this waiver and be waived from payment of the maintenance fee, and that a notice of intent to hold for these sites is required to be filed with the BLM by the December 30th following the filing of this waiver.

6. The undersigned understand and acknowledge that pursuant to 43 U.S.C. 1212 and 18 U.S.C. 1001, the filing or recording of a false, fictitious, or fraudulent document with the BLM may result in a fine of up to \$250,000, a prison term not to exceed five years, or both.

7. The mining claims, mill or tunnel sites for which this waiver from payment of the maintenance fees is requested are:

DOTATES

	CLAIM OR SITE NAME	BLM RECORDATION SERIAL NUMBER
1. CR	AZY 8 # 1 - 2 - 3 - 4	AMC 356825
2.		
3.		
4.		X S H
5.	C V V	E AUG
6.		IX. I ST
7.	1 The Law	AR
8.		
9.		
10.		

SHARON A. MUELLER	Sharon a mu	eller			
(Owner's Name - Please Print)	(Owner's Signature)				
P. O. BOX 2041	CHINO VALLEY	AZ	86323		
(Owner's Mailing Address)	(City)	(State)	(Zip Code)		
PATRICIA L. HECK	Patricia J. Heck	>			
(Owner's Name - Please Print)	(Owner's Sign	ature)			
3501 N. LYNN DRIVE	PRESCOTT VALLEY	AZ	86314		
(Owner's Mailing Address)	(City)	(State)	(Zip Code)		
BRYAN T. TIMM	Kan Citim				
(Owner's Name - Please Print)	(Owner's Sign	ature)			
P. O. BOX 11468	PRESCOTT	AZ	86304		
(Owner's Mailing Address)	(City)	(State)	(Zip Code)		
JACKIE L. TIMM	Jackie L. Timm				
(Owner's Name - Please Print)	(Owner's Sign	ature)			
P. O. BOX 11468 483	PRESCOTT	AZ	86304		
(Owner's Mailing Astress) 6 2016	(City)	(State)	(Zip Code)		
(Continued on page 2)			NU		

(Owner's Name - Please Print)	(Owner's Signature)		
- And - Contraction of the Contr			
(Owner's Mailing Address)	(City)	(State)	(Zip Code
(Owner's Name - Please Print)	(0)	vner's Signature)	
(Owner's Mailing Address)	(City)	(State)	(Zip Code
(Owner's Name - Please Print)	(0)	vner's Signature)	
(Owner's Mailing Address)	(City)	H (Sta	Zip Code
		N S	AR
(Owner's Name - Please Print)	(0)	vner's Signature)	STATE
(Owner's Mailing Address)	(City)	RIZO (State)	Gip Code

INSTRUCTIONS

- 1. This certification is made under the provisions of 43 U.S.C. § 1744 and 30 U.S.C. §28-28k and the regulations thereunder (43 CFR Part 3830).
- 2. The claimant(s) must fill in the dates in paragraph 1 for the beginning and ending of the assessment year for which this waiver is sought.
- 3. The claimant(s) must fill in the date in paragraph 2 for the beginning of the assessment year for which this waiver is sought.
- 4. All claim and site names and BLM serial numbers must be listed for the mining claims, mill sites, and tunnel sites for which the waiver is sought.
- 5. All owners of the mining claims, mill sites, and tunnel sites and their addresses must be given.
- 6. This waiver form must be signed by all the claimants or their designated agent, in original form. If an agent is designated, a notarized designation of agent, signed by all of the claimants with proper address given, must be submitted with this waiver.
- 7. This form must be filed no later than September 1st for the upcoming assessment year in the BLM State Office where the mining claims or sites are recorded, or the waiver cannot be granted by the BLM. (Example: To obtain a waiver for the assessment year 2012, which begins on September 1, 2011, you must qualify for and file for a waiver no later than September 1, 2011, in the proper BLM State Office.)
- 8. For all mining claims which require assessment work, you must record an affidavit of labor on or before the December 30th immediately following the filing of this waiver. For all other mining claims or sites waived, you must record a notice of intent to hold on or before the December 30th immediately following the filing of this waiver.
- 9. Mill and tunnel sites may also be listed on this waiver and be waived from payment of the maintenance fee. A notice of intent to hold for these sites is required to be filed by the December 30th following the filing of this waiver.

The owner(s) (claiman BRYAN T. TIMM P. O. BOX 1146 JACKIE L. TIMM P. O. BOX 1146	1 (Owner 8 (Owner 8 (Owner (Owner (Owner	pove mining claims and sit 's Name - Please Print) er's Mailing Address) 's Name - Please Print) er's Mailing Address) 's Name - Please Print) er's Mailing Address) 's Name - Please Print) er's Mailing Address)		PRESCOT PRESCOT PRESCOT	(City) chi L.	(Owner's (Owner's (Owner's (Owner's	s Signatu	AZ (State) 	86304 (Zip Co 86304 (Zip Co (Zip Co	de) de)
BRYAN T. TIMM P. O. BOX 1146 JACKIE L. TIMM	1 (Owner 8 (Owner 8 (Owner 6 (Owner (Owner	's Name - Please Print) er's Mailing Address) 's Name - Please Print) er's Mailing Address) 's Name - Please Print) er's Mailing Address)		Ju	(City)	(Owner's	s Signatu	AZ (State) 	(Zip Co 86304 (Zip Co	de)
BRYAN T. TIMM P. O. BOX 1146 JACKIE L. TIMM	1 (Owner 8 (Owner 8 (Owner 6 (Owner	's Name - Please Print) er's Mailing Address) -'s Name - Please Print) er's Mailing Address) 	tes are:	Ju	(City)	Tinna (Owner)	s Signatu	AZ (State) 	(Zip Co 86304 (Zip Co	de)
BRYAN T. TIMM P. O. BOX 1146 JACKIE L. TIMM	1 (Owner 8 (Owner 8 (Owner	's Name - Please Print) er's Mailing Address) 's Name - Please Print) er's Mailing Address)	tes are:	Ju	(City) chi L.	Tinna (Owner)	s Signatu	AZ (State) 	(Zip Co 86304	
BRYAN T. TIMM P. O. BOX 1146 JACKIE L. TIMM	1 (Owner 8 (Owner 1 (Owner 8	's Name - Please Print) er's Mailing Address) 's Name - Please Print)	tes are:	Ju	(City) chi L.	Tinm		AZ (State) - re) AZ	(Zip Co 86304	
BRYAN T. TIMM P. O. BOX 1146 JACKIE L. TIMM	1 (Owner 8 (Owner 1 (Owner 8	's Name - Please Print) er's Mailing Address) 's Name - Please Print)	tes are:	Ju	(City) chi L.	Tinm		AZ (State) - re) AZ	(Zip Co 86304	
BRYAN T. TIMM P. O. BOX 1146	1 (Owner 8 (Owner	's Name - Please Print) er's Mailing Address)	tes are:	PRESCOT		Tinm		AZ (State)		de)
BRYAN T. TIMM	1 (Owner 8	's Name - Please Print)	tes are:	PRESCOT		(Owner's	s Signatu	AZ		de)
BRYAN T. TIMM	1 (Owner 8	's Name - Please Print)	tes are:	PRESCOT		(Owner's	s Signatu			
	1		tes are:	/5	Guyen 7	7.1~		,		
10.										
<u>8.</u> 9.					-3			m	*	
7.						ONA	4 2			
6.						ARIZ	U	NED O	<u></u>	
4. 5.	- w	2C				IX. A	5	STA		
3.	U ;					EN	N	AZR		
2.	n					HG	2015	F		
1. LUCKY KATH	IY 🚞					356827		co	6.5	V
		CLAIM OR SITE N					RDATI	ON SERL	AL NUMB	FR
 of America on Sep The undersigned h the undersigned m The undersigned w a notice of intent t The undersigned w intent to hold for t The undersigned w document with the 	tember 1, 2 nave perform ust file an af inderstand th o hold recitin inderstand th hese sites is inderstand ar \pm BLM may 1	d parties owned ten or few <u>016</u> . ted the assessment work re ffidavit of assessment work nat if the assessment work ng this condition must be r nat mill and tunnel sites ma required to be filed with th nd acknowledge that pursu result in a fine of up to \$22 nel sites for which this wa	equired by law for each k with the Bureau of L obligation has not yet recorded by the Decem ay also be listed on this he BLM by the Decem tant to 43 U.S.C. 1212 50,000, a prison term n	n mining claim lis and Management come due under a hber 30th followin s waiver and be v ber 30th followin and 18 U.S.C. 10 not to exceed five	sted prior to fill t (BLM) by the 30 U.S.C. 28 (i ng the filing of vaived from pa ng the filing of 001, the filing of years, or both.	ing this waiv December for those cla this waiver. yment of that this waiver. or recording	ver and un 30th follo ims in the e mainter	nderstand the fi owing the fi eir first asso nance fee, a	hat by filing iling of this v essment year nd that a not	this form, vaiver. only), ice of
1. This small miner v 2. The undersigned a	vaiver is file	d for the assessment year l	beginning on Septemb	er 1, <u>2016</u> at	nd ending on S	eptember 1,	2017	·		2
1 771 : 11 :		SEE INSTRUCTI	ONS ON PAGE 2	2			-	35682	er 31, 2016 22	
1 771 - 11 -						1		0.1	21 2016	
	MAIN	NTENANCE FEE W/	AIVER CERTIFIC	ATION	AA			RM APPR B NO. 10		

(Owner's Name - Please Print)	(Owner's Signature)		
1412 - 2000 - 20			
(Owner's Mailing Address)	(City)	(State) (Zip Code	
(Owner's Name - Please Print)	(Owned	er's Signature)	
(Owner's Mailing Address)	(City)	(State) (Zip Code	
(Owner's Name - Please Print)	(Owne	er's Signature)	
(Owner's Mailing Address)	(City)	(State) Dip Code	
2 2		ATE ATE	
(Owner's Name - Please Print)	(Owne	er's Signature)	
(Owner's Mailing Address)	(City)	(State Cip Code	

false, fictitious or fraudulent statements or representations as to any matter within its jurisdiction.

INSTRUCTIONS

- 1. This certification is made under the provisions of 43 U.S.C. § 1744 and 30 U.S.C. §28-28k and the regulations thereunder (43 CFR Part 3830).
- 2. The claimant(s) must fill in the dates in paragraph 1 for the beginning and ending of the assessment year for which this waiver is sought.
- 3. The claimant(s) must fill in the date in paragraph 2 for the beginning of the assessment year for which this waiver is sought.
- 4. All claim and site names and BLM serial numbers must be listed for the mining claims, mill sites, and tunnel sites for which the waiver is sought.
- 5. All owners of the mining claims, mill sites, and tunnel sites and their addresses must be given.
- 6. This waiver form must be signed by all the claimants or their designated agent, in original form. If an agent is designated, a notarized designation of agent, signed by all of the claimants with proper address given, must be submitted with this waiver.
- 7. This form must be filed no later than September 1st for the upcoming assessment year in the BLM State Office where the mining claims or sites are recorded, or the waiver cannot be granted by the BLM. (Example: To obtain a waiver for the assessment year 2012, which begins on September 1, 2011, you must qualify for and file for a waiver no later than September 1, 2011, in the proper BLM State Office.)
- 8. For all mining claims which require assessment work, you must record an affidavit of labor on or before the December 30th immediately following the filing of this waiver. For all other mining claims or sites waived, you must record a notice of intent to hold on or before the December 30th immediately following the filing of this waiver.
- 9. Mill and tunnel sites may also be listed on this waiver and be waived from payment of the maintenance fee. A notice of intent to hold for these sites is required to be filed by the December 30th following the filing of this waiver.

	UI D STATES			
Form 3830-2	DEPARTMENT OF THE INTERIO BUREAU OF LAND MANAGEME			
(October 2013)				PPROVED 1004-0114
	MAINTENANCE FEE WAIVER CERTIF	ICATION		tober 31, 2016
	SEE INSTRUCTIONS ON PAGE 2			
	is filed for the assessment year beginning on Septer			
. The undersigned and all of America on Septembe	related parties owned ten or fewer mining claims, 1	mill, or tunnel sites located and ma	intained on Federal lands in	the United States
	erformed the assessment work required by law for e	ach mining claim listed prior to fil	ing this waiver and understan	nd that by filing this for
the undersigned must file	e an affidavit of assessment work with the Bureau o	f Land Management (BLM) by the	December 30th following the	he filing of this waiver.
	and that if the assessment work obligation has not y			assessment year only),
	reciting this condition must be recorded by the Dec and that mill and tunnel sites may also be listed on			e and that a notice of
	ites is required to be filed with the BLM by the Dec			e, and that a notice of
. The undersigned underst	and and acknowledge that pursuant to 43 U.S.C. 12	212 and 18 U.S.C. 1001, the filing	or recording of a false, fictiti	ous, or fraudulent
	may result in a fine of up to \$250,000, a prison terr			
. The mining claims, mill	or tunnel sites for which this waiver from payment	of the maintenance fees is request	ed are:	
	CLAIM OR SITE NAME	В	LM RECORDATION SE	RIAL NUMBER
. THE TWINS	> ►	AMC	356826	\checkmark
	2			00
. 8. 0			HC BIG	5
635			EN N	AF
•	A State		×	SEC
			P S	
			ARIZ	30
•			N W	71 71
				2
0.				
he owner(s) (claimants) of	the above mining claims and sites are:			
BRYAN T. TIMM		Brown T	in	
((Owner's Name - Please Print)		(Owner's Signature)	
P. O. BOX 11468		PRESCOTT	AZ	86304
	(Owner's Mailing Address)	(City)	(State	e) (Zip Code)
IACKIE L. TIMM		Que 1	Turn	
	Owner's Name - Please Print)	- Jucher A	(Owner's Signature)	
P. O. BOX 11468		PRESCOTT	AZ	86304
	(Owner's Mailing Address)	(City)	(State	e) (Zip Code)

(Owner's Name - Please Print)

(Owner's Mailing Address)

(Owner's Signature)

(State) (Zip Code)

(Owner's Name - Please Print)	483 SEP 06 2016	(Owner	's Signature)	
(Owner's Mailing Address)		(City)	(State)	(Zip Code)

n

BY:

(City)

(Continued on page 2)

- - -

NWN

٠

(Owner's Name - Please Print)	(Own	ner's Signature)	
(Owner's Mailing Address)	(City)	(State)	(Zip Code
(Owner's Name - Please Print)	(Own	ner's Signature)	
(Owner's Mailing Address)	(City)	(State)	(Zip Code
			œ
(Owner's Name - Please Print)	(Ow	ner's Signature)	LMA
(Owner's Mailing Address)	(City)	(State)	Code
<u>a</u>		AR	ANE
(Owner's Name - Please Print)	(Ow	ner's Signature)	OFF
(Owner's Mailing Address)	(City)	(State)	R (Zip Code

INSTRUCTIONS

- 1. This certification is made under the provisions of 43 U.S.C. § 1744 and 30 U.S.C. §28-28k and the regulations thereunder (43 CFR Part 3830).
- 2. The claimant(s) must fill in the dates in paragraph 1 for the beginning and ending of the assessment year for which this waiver is sought.
- 3. The claimant(s) must fill in the date in paragraph 2 for the beginning of the assessment year for which this waiver is sought.
- 4. All claim and site names and BLM serial numbers must be listed for the mining claims, mill sites, and tunnel sites for which the waiver is sought.
- 5. All owners of the mining claims, mill sites, and tunnel sites and their addresses must be given.

in

- 6. This waiver form must be signed by all the claimants or their designated agent, in original form. If an agent is designated, a notarized designation of agent, signed by all of the claimants with proper address given, must be submitted with this waiver.
- 7. This form must be filed no later than September 1st for the upcoming assessment year in the BLM State Office where the mining claims or sites are recorded, or the waiver cannot be granted by the BLM. (Example: To obtain a waiver for the assessment year 2012, which begins on September 1, 2011, you must qualify for and file for a waiver no later than September 1, 2011, in the proper BLM State Office.)
- 8. For all mining claims which require assessment work, you must record an affidavit of labor on or before the December 30th immediately following the filing of this waiver. For all other mining claims or sites waived, you must record a notice of intent to hold on or before the December 30th immediately following the filing of this waiver.
- 9. Mill and tunnel sites may also be listed on this waiver and be waived from payment of the maintenance fee. A notice of intent to hold for these sites is required to be filed by the December 30th following the filing of this waiver.

Form 3830-2	U D STATES DEPARTMENT OF THE INTERIC			
(October 2013)	BUREAU OF LAND MANAGEME MAINTENANCE FEE WAIVER CERTI		FORM APPROV OMB NO. 1004-0	
	WAINTENANCE FEE WAIVER CERTI	FICATION ALL	Expires: October 31	
	SEE INSTRUCTIONS ON PAG	E 2	356822	2-
The undersigned and all of America on Septembe The undersigned have pet the undersigned must file The undersigned underst a notice of intent to hold The undersigned underst intent to hold for these si The undersigned underst document with the BLM	is filed for the assessment year beginning on Septer related parties owned ten or fewer mining claims, r 1. 2016	mill, or tunnel sites located and mainta each mining claim listed prior to filing of Land Management (BLM) by the De yet come due under 30 U.S.C. 28 (for ecember 30th following the filing of this this waiver and be waived from paym cember 30th following the filing of this 212 and 18 U.S.C. 1001, the filing or ro rm not to exceed five years, or both.	ained on Federal lands in the Unit this waiver and understand that b ecember 30th following the filing those claims in their first assessme s waiver. ent of the maintenance fee, and the s waiver. ecording of a false, fictitious, or fi	y filing this for of this waive ent year only nat a notice of
ñ n	CLAIM OR SITE NAME	BLM	I RECORDATION SERIAL N	NUMBER
STONS HIDDE HO	DLE 🗧	AMC 35	6822	\checkmark
			PH	
•				1
			NIX NG	Ē
•			S S A	m
•			RIN 0	B
•			9 ¥ ÷	1
			10E	
0.				
he owner(s) (claimants) of	the above mining claims and sites are:			
BRYAN T. TIMM		Buyan T.		
	Owner's Name - Please Print)		(Owner's Signature)	
P. O. BOX 11468		PRESCOTT		6304
	(Owner's Mailing Address)	(City)	(State)	(Zip Code)
(0	Owner's Name - Please Print)		(Owner's Signature)	
	(Owner's Mailing Address)	(City)	(State)	(Zip Code)
(0	Wener's Name - Please Print)		(Owner's Signature)	
	(Owner's Mailing Address)	(City)	(State)	(Zip Code)

(Owner's Name - Please Print)	L 483	(Owner's S	ignature)		
(Owner's Mailing Address)	SEP 0 6 2016	(City)	(State)	(Zip Code)	,
(Continued on page 2)	BY:			NN R	

(Owner's Name - Please Print)	(Owner's Signature)			
Westerspace after a col	whether protocology			
(Owner's Mailing Address)	(City)	(State)	(Zip Code	
(Owner's Name - Please Print)	(Ov	vner's Signature)		
		*		
(Owner's Mailing Address)	(City)		(Zip Code	
		PHOENI	AZ	
(Owner's Name - Please Print)	(Ov	vner's Signature)	DEIVE	
(Owner's Mailing Address)	(City)	RIZONA 2	Zip Code	
		NA 26	R	
(Owner's Name - Please Print)	(Ov	vner's Signature)	÷	
(Owner's Mailing Address)	(City)	(State)	(Zip Code	

INSTRUCTIONS

- 1. This certification is made under the provisions of 43 U.S.C. § 1744 and 30 U.S.C. §28-28k and the regulations thereunder (43 CFR Part 3830).
- 2. The claimant(s) must fill in the dates in paragraph 1 for the beginning and ending of the assessment year for which this waiver is sought.
- 3. The claimant(s) must fill in the date in paragraph 2 for the beginning of the assessment year for which this waiver is sought.
- 4. All claim and site names and BLM serial numbers must be listed for the mining claims, mill sites, and tunnel sites for which the waiver is sought.
- 5. All owners of the mining claims, mill sites, and tunnel sites and their addresses must be given.

4

- 6. This waiver form must be signed by all the claimants or their designated agent, in original form. If an agent is designated, a notarized designation of agent, signed by all of the claimants with proper address given, must be submitted with this waiver.
- 7. This form must be filed no later than September 1st for the upcoming assessment year in the BLM State Office where the mining claims or sites are recorded, or the waiver cannot be granted by the BLM. (Example: To obtain a waiver for the assessment year 2012, which begins on September 1, 2011, you must qualify for and file for a waiver no later than September 1, 2011, in the proper BLM State Office.)
- 8. For all mining claims which require assessment work, you must record an affidavit of labor on or before the December 30th immediately following the filing of this waiver. For all other mining claims or sites waived, you must record a notice of intent to hold on or before the December 30th immediately following the filing of this waiver.
- 9. Mill and tunnel sites may also be listed on this waiver and be waived from payment of the maintenance fee. A notice of intent to hold for these sites is required to be filed by the December 30th following the filing of this waiver.

Form 3830-2 DEPARTMENT OF THE INTER (October 2013) BUREAU OF LAND MANAGEM		FORM APPR	OVED
MAINTENANCE FEE WAIVER CERT	TIFICATION	OMB NO. 10	
SEE INSTRUCTIONS ON PAG	GE 2	Expires: Octobe	
 This small miner waiver is filed for the assessment year beginning on Sep. The undersigned and all related parties owned ten or fewer mining claims of America on September 1, <u>2016</u>. The undersigned have performed the assessment work required by law fo the undersigned must file an affidavit of assessment work with the Bureau. The undersigned understand that if the assessment work obligation has no a notice of intent to hold reciting this condition must be recorded by the I. The undersigned understand that mill and tunnel sites may also be listed of intent to hold for these sites is required to be filed with the BLM by the D. The undersigned understand and acknowledge that pursuant to 43 U.S.C. document with the BLM may result in a fine of up to \$250,000, a prison t. 	s, mill, or tunnel sites located and mai or each mining claim listed prior to filin u of Land Management (BLM) by the ot yet come due under 30 U.S.C. 28 (for December 30th following the filing of on this waiver and be waived from pay December 30th following the filing of t . 1212 and 18 U.S.C. 1001, the filing o term not to exceed five years, or both.	ntained on Federal lands in the ng this waiver and understand the December 30th following the fi or those claims in their first asso this waiver. Internet of the maintenance fee, a his waiver. r recording of a false, fictitious,	hat by filing this fi iling of this waive essment year only nd that a notice of
CLAIM OR SITE NAME	BI	M RECORDATION SERIA	AL NUMBER
STONS ROOST # 1 & 2	AMC 3		1
		PHOEN	BLM AZ
		× -	SEC
		ARIZ	H<
· ·			<u> </u>
		A N	5
).		o	m
0.			
The owner(s) (claimants) of the above mining claims and sites are:			
SHARON A. MUELLER	Sharon	a mulle	#
(Owner's Name - Please Print)		(Owner's Signature)	
P. O. BOX 2041	CHINO VALLEY	AZ	86323
(Owner's Mailing Address)	(City)	(State)	(Zip Code)
BRYAN T. TIMM	6 -	, ,	
(Owner's Name - Please Print)	- Sryan 1.1	(Owner's Signature)	
		AZ	
P. O. BOX 11468	PRESCOTT	AZ	86304
P. O. BOX 11468 (Owner's Mailing Address)	PRESCOTT (City)	(State)	86304 (Zip Code)

(Owner's	Name - Please Print)	-183 SEP	0 6 2016		(Owner's Signature)		
(Owner'	s Mailing Address)			(City)		(State)	(Zip Code)	
(Continued on page 2)		BY:	m				/	NWV

(Owner's Name - Please Print)	(Owr	ner's Signature)	
(Owner's Mailing Address)	(City)	(State)	(Zip Code
(Owner's Name - Please Print)	(Owr	ner's Signature)	
(Owner's Mailing Address)	(City)	(State)	(Zip Code
		P in BL	
(Owner's Name - Please Print)	(Owr	er's Strature)	RE
(Owner's Mailing Address)	(City)	× (State)	I Zip Code
		RU	EO
(Owner's Name - Please Print)	(Own	ner's Signature)	FICE
(Owner's Mailing Address)	(City)	(State)	(Zip Code

INSTRUCTIONS

- 1. This certification is made under the provisions of 43 U.S.C. § 1744 and 30 U.S.C. §28-28k and the regulations thereunder (43 CFR Part 3830).
- 2. The claimant(s) must fill in the dates in paragraph 1 for the beginning and ending of the assessment year for which this waiver is sought.
- 3. The claimant(s) must fill in the date in paragraph 2 for the beginning of the assessment year for which this waiver is sought.
- 4. All claim and site names and BLM serial numbers must be listed for the mining claims, mill sites, and tunnel sites for which the waiver is sought.
- 5. All owners of the mining claims, mill sites, and tunnel sites and their addresses must be given.

CA

- 6. This waiver form must be signed by all the claimants or their designated agent, in original form. If an agent is designated, a notarized designation of agent, signed by all of the claimants with proper address given, must be submitted with this waiver.
- 7. This form must be filed no later than September 1st for the upcoming assessment year in the BLM State Office where the mining claims or sites are recorded, or the waiver cannot be granted by the BLM. (Example: To obtain a waiver for the assessment year 2012, which begins on September 1, 2011, you must qualify for and file for a waiver no later than September 1, 2011, in the proper BLM State Office.)
- 8. For all mining claims which require assessment work, you must record an affidavit of labor on or before the December 30th immediately following the filing of this waiver. For all other mining claims or sites waived, you must record a notice of intent to hold on or before the December 30th immediately following the filing of this waiver.
- 9. Mill and tunnel sites may also be listed on this waiver and be waived from payment of the maintenance fee. A notice of intent to hold for these sites is required to be filed by the December 30th following the filing of this waiver.

	Form 3830-2 (October 2013) DEPARTMENT OF THE INTERIOR BUREAU OF LAND MANAGEMENT 245 MAINTENANCE FEE WAIVER CERTIFICATION SEE INSTRUCTIONS ON PAGE 2	FORM APPROVED OMB NO. 1004-0114 Expires: October 31, 2016 35682-2			
1.	This small miner waiver is filed for the assessment year beginning on September 1, 2016 and end	ling on September 1, 2017 .			
2.	The undersigned and all related parties owned ten or fewer mining claims, mill, or tunnel sites located of America on September 1, 2016	d and maintained on Federal lands in the United States			
3.	The undersigned have performed the assessment work required by law for each mining claim listed pr the undersigned must file an affidavit of assessment work with the Bureau of Land Management (BLM				
4.	The understand understand that if the assessment work obligation has not yet come due under 30 U.S.C. 28 (for those claims in their first assessment year only), a notice of intent to hold reciting this condition must be recorded by the December 30th following the filing of this waiver.				
5.	The undersigned understand that mill and tunnel sites may also be listed on this waiver and be waived intent to hold for these sites is required to be filed with the BLM by the December 30th following the	I from payment of the maintenance fee, and that a notice of			
6.	The undersigned understand and acknowledge that pursuant to 43 U.S.C. 1212 and 18 U.S.C. 1001, the	he filing or recording of a false, fictitious, or fraudulent			
7.	document with the BLM may result in a fine of up to \$250,000, a prison term not to exceed five years. The mining claims, mill or tunnel sites for which this waiver from payment of the maintenance fees is				
	CLAIM OR SITE NAME	BLM RECORDATION SERIAL NUMBER			

AMC 356824
X - SO
AR
► 0 E

SHARON A. MUELLER	Sharon a V	nuelle		
(Owner's Name - Please Print)	(Owner's Signature)			
P. O. BOX 2041	CHINO VALLEY	AZ	86323	
(Owner's Mailing Address)	(City)	(State)	(Zip Code)	
BRYAN T. TIMM	Burn T.T.	~		
(Owner's Name - Please Print)	(Owne	r's Signature)		
P. O. BOX 11468	PRESCOTT	AZ	86304	
(Owner's Mailing Address)	(City)	(State)	(Zip Code)	
JACKIE L. TIMM	Jackin L. Tim	v		
(Owner's Name - Please Print)	(Owne	r's Signature)		
P. O. BOX 11468	PRESCOTT	AZ	86304	
(Owner's Mailing Address)	(City)	(State)	(Zip Code)	
(Owner's Name - Please Print)	(Owne	er's Signature)		
(Owner's Mailing Address) SEP 0 6 2010	(City)	(State)	(Zip Code)	
(Continued on page 2)				

(Owner's Name - Please Print)	(Own	er's Signature)	
(Owner's Mailing Address)	(City)	(State)	(Zip Code)
(Owner's Name - Please Print)	(Own	er's Signature)	
(Owner's Mailing Address)	(City)	(State)	(Zip Code)
(Owner's Name - Please Print)	(Own	er's Signature)	
(Owner's Mailing Address)	(City)	(State)	(Zip Code)
(Owner's Name - Please Print)	(Own	er's Signature	
(Owner's Mailing Address)	(City)	OENX.	(Zip Code)
U.S.C. 1001 and 43 U.S.C. 1212 make it a crime for any person knowing e, fictitious or fraudulent statements or representations as to any matter w		ment or agency of the	
and the second se	UCTIONS $U \leq C \leq 22$ where $C \leq 22$ and the resulttions the	NA NO	2820)
nis certification is made under the provisions of 43 U.S.C. § 1744 and 30 ne claimant(s) must fill in the dates in paragraph 1 for the beginning and a	ending of the assessment year for which	ch this waiver is sought	t.
he claimant(s) must fill in the date in paragraph 2 for the beginning of the ll claim and site names and BLM serial numbers must be listed for the m	assessment year for which this waive	er is sought.	

- 5. All owners of the mining claims, mill sites, and tunnel sites and their addresses must be given.
- 6. This waiver form must be signed by all the claimants or their designated agent, in original form. If an agent is designated, a notarized designation of agent, signed by all of the claimants with proper address given, must be submitted with this waiver.
- 7. This form must be filed no later than September 1st for the upcoming assessment year in the BLM State Office where the mining claims or sites are recorded, or the waiver cannot be granted by the BLM. (Example: To obtain a waiver for the assessment year 2012, which begins on September 1, 2011, you must qualify for and file for a waiver no later than September 1, 2011, in the proper BLM State Office.)
- 8. For all mining claims which require assessment work, you must record an affidavit of labor on or before the December 30th immediately following the filing of this waiver. For all other mining claims or sites waived, you must record a notice of intent to hold on or before the December 30th immediately following the filing of this waiver.
- 9. Mill and tunnel sites may also be listed on this waiver and be waived from payment of the maintenance fee. A notice of intent to hold for these sites is required to be filed by the December 30th following the filing of this waiver.

When Recorded Return Document to:

В.	Timm

ï

P.O. Box 11468

Prescott, AZ. 86304

Check here is this is a change of address.

Telephone: 928-445-1917

E-mail address:

×		3	568.	22
AFFIDAVIT OF PERFORMANCE OF ANNUAL WORK				
1. State of Arizona, County of <u>Yavapai</u> ss: 2. I (Name) <u>Bryan Timm</u>	BLM Date Stamp	РН	2011	BLY
3. Reside at (Address) P.O. Box 11468		HOENIX.	AUG IS	RECE
City <u>Prescott</u> County <u>Yavapai</u>		ARIZ	U	IVE
State <u>AZ</u> Zip <u>86304</u> being duly sworn, depose and say that I am eighteen years of age, and that all of the facts set forth in this affidavit, subjustices. U.S.C. 1001 pertaining to the filing of false, fictitious, or fraudulent statement correct according to the best of my knowledge, information and belief. 4. Owner's name and address (If not shown in Items 1-3 above).	oct to the provini	anatond		-Q-LAO

5. That I am personally acquainted with the mining claim(s). The work and improvements were made by and at the expense of the owner(s) of said claim(s). Said contiguous group of claims, listed on this document, are situated in the

Hassa	yampa	_ (optional) Mining District;	Yavapai / Walker	County,	Arizona.	
Line No.	AMC NUMBER	CLAIM/SITE NAME	COUNTY RECORDER DATA (If available)	TWP	RNG	SEC
1	356822	Stons Hidde Hole	Book 3550 - Page 479	13 N	2W	20/21 29/28
2	1090A 1000 - 0544 100-0356823	Stons Roost # 1 & 2	Book 3429 - Page 362	13 N	2W	20/29
3	356824	Golden Venture # 1	Book 3096 - Page 774	12.5 N	2W	26
4	356825	Crazy 8 # 1 - 2 - 3 - 4	Book 3304 - Page 9 & 10	13 N	2W	32/33
5	356826	The Twins	Book 2890 - Page 051	12.5 N	2W	25/26
6	356827	Lucky Kathy	Book 2890 - Page 053	13 N	2W	32

Form: MCF108 Revised July 2014 Page 1 of 2

	BLM Date Stamp	PHOENIX, ARZONA	2016 AUG 1 S P	BLM AZ STATE	
		ZONA	3 26	VED	

6. That between the dates starting at 12 o'clock noon on September 1, 2015 and ending at 12 o'clock noon on September 1, 2016 at least \$ 125.00 dollars worth of work and improvements were done and performed upon said claim(s) or upon one or more of a contiguous group of claims for the benefit of all, wholly or partly outside of a contiguous group of claims for the benefit of all, not including the location work.

7. That the following persons were employed to perform the work and improvements described herein: ______

J. McGannon and B. Timm

7

8

9

10

8. That the work and improvements performed were: Road repair, water errosion repair to drainages, mineral exploration

and reclamation of disturbed areas.

9. Dated: 8-12-16 Signature: Bryn T.	[im			
v	12 0 12 0			
SUBSCRIBED AND SWORN TO before me, a Notary P	ublic, this day of 20 10			
By: <u>Bruth Timm</u> Notary Public <u>Rhonda Hicks</u> Notary Public <u>OZ</u> 109 12020 Wy Comm. Expires 03-08-2020				
My Commission Expires 03/04/2	My Comm. Expres cover Exer			
Bureau of Land Management Arizona State Office www.blm.gov/az	No. of Claims: $6 \times 10 \pm 100.9$ Check No.: 1579 Init. Add. Receipt No.: 363968 For BLM Use Only			

Form: MCF108 Revised July 2014 Page 2 of 2

This form is available from the Arizona Geological Survey and may be reproduced.

BLM AZ STATE OFFICE 8/12/2016 2016 AUG 15 P 3 26

Stons Hidde Hole AMC 356822

PHOENIX, ARIZONA

Stons Roost # 1 & 2 AMC 356823

Golden Venture # 1 AMC 356824

Crazy 8 # 1-2-3-4 AMC 356825

The Twins AMC 356826

Lucky Kathy AMC 356827

After recording, please send copies of the Stons Hidde Hole, Stons Roost # 1&2, Golden Venture # 1, Crazy 8 # 1-2-3-4, The Twins, and Lucky Kathy Affidavit of Annual Assessment Work and Maintenance Fee Waiver Certifications.

2.4 - 2.5

19 19

Thank you!

Bryan T. Timm P.O. Box 11468 Prescott, AZ. 86304 928 445-1917

United States Department of the Interior Bureau of Land Management DIV OF LANDS, MINRLS & ENERGY ONE N CENTRAL AVE PHOENIX, AZ 85004 -4427 Phone: 602-417-9200

Receipt

No:

3631968

Transaction #: 3735775 Date of Transaction: 08/16/2016

CUSTOMER:

BRYAN T TIMM PO BOX 11468 PRESCOTT,AZ 86304-1468 US

LINE #	QTY	DESCRIPTION	REMARKS	UNIT PRICE	TOTAL
1	1.00		WAIVER 2017 - 6 / POL 2016 - 6	- n/a -	60.00
TOTAL: \$					\$60.00

PAYMENT INFORMATION						
1	AMOUNT:	60.00	POSTMARKED:	08/12/2016		
	TYPE:	CHECK	RECEIVED:	08/15/2016		
	CHECK NO:	D: 1579				
		TIMM, BRYAN T 711 W DELANO AVE PRESCOTT AZ 86301 US				

REMARKS

This receipt was generated by the automated BLM Collections and Billing System and is a paper representation of a portion of the official electronic record contained therein.





	UNITED STATES
D	EPARTMENT OF THE INTERIOR
BU	JREAU OF LAND MANAGEMENT

Form 3830-2

(October 2013)

MAINTENANCE FEE WAIVER CERTIFICATION

7.	
Ad.	
4	

FORM APPROVED OMB NO. 1004-0114 Expires: October 31, 2016

35682

SEE INSTRUCTIONS ON PAGE 2

1. This small miner waiver is filed for the assessment year beginning on September 1, 2015 and ending on September 1, 2016

2. The undersigned and all related parties owned ten or fewer mining claims, mill, or tunnel sites located and maintained on Federal lands in the United States of America on September 1, 2015

3. The undersigned have performed the assessment work required by law for each mining claim listed prior to filing this waiver and understand that by filing this form, the undersigned must file an affidavit of assessment work with the Bureau of Land Management (BLM) by the December 30th following the filing of this waiver.

4. The undersigned understand that if the assessment work obligation has not yet come due under 30 U.S.C. 28 (for those claims in their first assessment year only), a notice of intent to hold reciting this condition must be recorded by the December 30th following the filing of this waiver.

5. The undersigned understand that mill and tunnel sites may also be listed on this waiver and be waived from payment of the maintenance fee, and that a notice of intent to hold for these sites is required to be filed with the BLM by the December 30th following the filing of this waiver.

6. The understand and acknowledge that pursuant to 43 U.S.C. 1212 and 18 U.S.C. 1001, the filing or recording of a false, fictitious, or fraudulent document with the BLM may result in a fine of up to \$250,000, a prison term not to exceed five years, or both.

7. The mining claims, mill or tunnel sites for which this waiver from payment of the maintenance fees is requested are:

AMC 356822	2015 AUG 20 P	BLM ARECEIVED
HOENIX, AR	AUG 20 F	
	20	
X, A A R	20	
27	0	il a second
RIZO	σ	
	ų	
· 1.1.2		C
(Owner's Signa		
	AZ	86304
City)	(State)	(Zip Code)
(Owner's Signa	ture)	
City)	(State)	(Zip Code)
(Owner's Signa	ture)	
City)	(State)	(Zip Code)
(Owner's Signa	nture)	
City)	(State)	(Zip Code)
L.	la la seconda	NI 9/5
	City) (Owner's Signa (Owner's Signa (Owner's Signa (Owner's Signa (Owner's Signa (Owner's Signa	(Owner's Signature) AZ City) (State) (Owner's Signature) City) (State) (Owner's Signature) City) (State) City) (State)

(Owner's Name - Please Print)	(Or	wner's Signature)	
(Owner's Mailing Address)	(City)	(State)	(Zip Code)
(Owner's Name - Please Print)	(0)	wner's Signature)	
(Owner's Mailing Address)	(City)	(State)	(Zip Code)
(Owner's Name - Please Print)	(0)	wner's Signature)	
			CU CZip Code
(Owner's Name - Please Print) (Owner's Mailing Address)	(Or (City)	PHOENIX,	CZip Code
	(City)	PHOENUS	(Zip Code

INSTRUCTIONS

- 1. This certification is made under the provisions of 43 U.S.C. § 1744 and 30 U.S.C. §28-28k and the regulations thereunder (43 CFR Part 3830).
- 2. The claimant(s) must fill in the dates in paragraph 1 for the beginning and ending of the assessment year for which this waiver is sought.
- 3. The claimant(s) must fill in the date in paragraph 2 for the beginning of the assessment year for which this waiver is sought.
- 4. All claim and site names and BLM serial numbers must be listed for the mining claims, mill sites, and tunnel sites for which the waiver is sought.
- 5. All owners of the mining claims, mill sites, and tunnel sites and their addresses must be given.
- 6. This waiver form must be signed by all the claimants or their designated agent, in original form. If an agent is designated, a notarized designation of agent, signed by all of the claimants with proper address given, must be submitted with this waiver.
- 7. This form must be filed no later than September 1st for the upcoming assessment year in the BLM State Office where the mining claims or sites are recorded, or the waiver cannot be granted by the BLM. (Example: To obtain a waiver for the assessment year 2012, which begins on September 1, 2011, you must qualify for and file for a waiver no later than September 1, 2011, in the proper BLM State Office.)
- 8. For all mining claims which require assessment work, you must record an affidavit of labor on or before the December 30th immediately following the filing of this waiver. For all other mining claims or sites waived, you must record a notice of intent to hold on or before the December 30th immediately following the filing of this waiver.
- Mill and tunnel sites may also be listed on this waiver and be waived from payment of the maintenance fee. A notice of intent to hold for these sites is
 required to be filed by the December 30th following the filing of this waiver.

356822

Form 3830-2 (October 2013)

UNITED STATES DEPARTMENT OF THE INTERIOR BUREAU OF LAND MANAGEMENT

MAINTENANCE FEE WAIVER CERTIFICATION

FORM APPROVED OMB NO. 1004-0114 Expires: October 31, 2016

2

SEE INSTRUCTIONS ON PAGE 2

1. This small miner waiver is filed for the assessment year beginning on September 1, 2015 and ending on September 1, 2016

2. The undersigned and all related parties owned ten or fewer mining claims, mill, or tunnel sites located and maintained on Federal lands in the United States of America on September 1, 2015.

3. The undersigned have performed the assessment work required by law for each mining claim listed prior to filing this waiver and understand that by filing this form, the undersigned must file an affidavit of assessment work with the Bureau of Land Management (BLM) by the December 30th following the filing of this waiver.

4. The undersigned understand that if the assessment work obligation has not yet come due under 30 U.S.C. 28 (for those claims in their first assessment year only), a notice of intent to hold reciting this condition must be recorded by the December 30th following the filing of this waiver.

5. The undersigned understand that mill and tunnel sites may also be listed on this waiver and be waived from payment of the maintenance fee, and that a notice of intent to hold for these sites is required to be filed with the BLM by the December 30th following the filing of this waiver.

6. The understand and acknowledge that pursuant to 43 U.S.C. 1212 and 18 U.S.C. 1001, the filing or recording of a false, fictitious, or fraudulent document with the BLM may result in a fine of up to \$250,000, a prison term not to exceed five years, or both.

7. The mining claims, mill or tunnel sites for which this waiver from payment of the maintenance fees is requested are:

	CLAIM OR SITE NAME	BLM RECORDATION SERIAL NUMBER
1. STONS	S ROOST # 1 & 2	AMC 356823
2.		
3.		
4.		
5.		2015 PH0
6.		
7.		NIX NIX
8.		
9.		
10.		20N
the second s		

SHARON A. MUELLER		Sharon a	muell	h
(Owner's Name - Please Print)		(Owner's Signature)		
P. O. BOX 2041		CHINO VALLEY	AZ	86323
(Owner's Mailing Address)		(City)	(State)	(Zip Code)
BRYAN T. TIMM		kun T.T.		
(Owner's Name - Please Print)		(Own	er's Signature)	
P. O. BOX 11468		PRESCOTT	AZ	86304
(Owner's Mailing Address)		(City)	(State)	(Zip Code)
(Owner's Name - Please Print)		(Own	er's Signature)	
(Owner's Mailing Address)		(City)	(State)	(Zip Code)
(Owner's Name - Please Print	INTE	(Own	er's Signature)	
(Owner's Mailing Address)	SEP 08	(City)	(State)	(Zip Code)
Continued on page 2)	BY: M			N 91

INSTRUCTIONS

- 1. This certification is made under the provisions of 43 U.S.C. § 1744 and 30 U.S.C. §28-28k and the regulations thereunder (43 CFR Part 3830).
- 2. The claimant(s) must fill in the dates in paragraph 1 for the beginning and ending of the assessment year for which this waiver is sought.
- 3. The claimant(s) must fill in the date in paragraph 2 for the beginning of the assessment year for which this waiver is sought.
- 4. All claim and site names and BLM serial numbers must be listed for the mining claims, mill sites, and tunnel sites for which the waiver is sought.
- 5. All owners of the mining claims, mill sites, and tunnel sites and their addresses must be given.
- 6. This waiver form must be signed by all the claimants or their designated agent, in original form. If an agent is designated, a notarized designation of agent, signed by all of the claimants with proper address given, must be submitted with this waiver.
- 7. This form must be filed no later than September 1st for the upcoming assessment year in the BLM State Office where the mining claims or sites are recorded, or the waiver cannot be granted by the BLM. (Example: To obtain a waiver for the assessment year 2012, which begins on September 1, 2011, you must qualify for and file for a waiver no later than September 1, 2011, in the proper BLM State Office.)
- 8. For all mining claims which require assessment work, you must record an affidavit of labor on or before the December 30th immediately following the filing of this waiver. For all other mining claims or sites waived, you must record a notice of intent to hold on or before the December 30th immediately following the filing of this waiver.
- 9. Mill and tunnel sites may also be listed on this waiver and be waived from payment of the maintenance fee. A notice of intent to hold for these sites is required to be filed by the December 30th following the filing of this waiver.

356822

Form 3830-2 (October 2013)

DEPARTMENT OF THE INTERIOR BUREAU OF LAND MANAGEMENT

UNITED STATES

MAINTENANCE FEE WAIVER CERTIFICATION

FORM APPROVED OMB NO. 1004-0114 Expires: October 31, 2016

SEE INSTRUCTIONS ON PAGE 2

1. This small miner waiver is filed for the assessment year beginning on September 1, 2015 and ending on September 1, 2016

2. The undersigned and all related parties owned ten or fewer mining claims, mill, or tunnel sites located and maintained on Federal lands in the United States of America on September 1, 2015

3. The undersigned have performed the assessment work required by law for each mining claim listed prior to filing this waiver and understand that by filing this form, the undersigned must file an affidavit of assessment work with the Bureau of Land Management (BLM) by the December 30th following the filing of this waiver.

 The undersigned understand that if the assessment work obligation has not yet come due under 30 U.S.C. 28 (for those claims in their first assessment year only), a notice of intent to hold reciting this condition must be recorded by the December 30th following the filing of this waiver.

5. The undersigned understand that mill and tunnel sites may also be listed on this waiver and be waived from payment of the maintenance fee, and that a notice of intent to hold for these sites is required to be filed with the BLM by the December 30th following the filing of this waiver.

6. The undersigned understand and acknowledge that pursuant to 43 U.S.C. 1212 and 18 U.S.C. 1001, the filing or recording of a false, fictitious, or fraudulent document with the BLM may result in a fine of up to \$250,000, a prison term not to exceed five years, or both.

7. The mining claims, mill or tunnel sites for which this waiver from payment of the maintenance fees is requested are:

	CLAIM OR SITE NAME	BLM RECORDATION SERIAL NUMBER
1. CRAZY	8 # 1 - 2 - 3 - 4	AMC 356825
2.		
3.		
4.		P 20
5.	4.1	- 5 X
6.		
7.		X, 20
8.		AR
9.		
10.		A - C

RON A. MUELLER Sharon a Wueller			h
(Owner's Name - Please Print)	(Owner's Name - Please Print) (Owner's Signature)		
P. O. BOX 2041	CHINO VALLEY	AZ	86323
(Owner's Mailing Address)	(City)	(State)	(Zip Code)
PATRICIA L. HECK	Raticia L. Heck		
(Owner's Name - Please Print)	(Owner's Si	gnature)	
3501 N. LYNN DRIVE	PRESCOTT VALLEY	AZ	86314
(Owner's Mailing Address)	(City)	(State)	(Zip Code)
BRYAN T. TIMM	kan T.T.		
(Owner's Name - Please Print)	(Owner's Signature)		
P. O. BOX 11468	PRESCOTT	AZ	86304
(Owner's Mailing Address)	(City)	(State)	(Zip Code)
JACKIE L. TIMM	Jechin L. Tim	<u>n</u>	
(Owner's Name - Please Print)	(Owner's S	ignature)	
P. O. BOX 11468	PRESCOTT	AZ	86304
(Owner's Mailing Address) > 6 8 2013	(City)	(State)	(Zip Code)
(Continued on page 2) BY: BY:			N V 1 9/8/2

(Owner's Name - Please Print)	(Ov	vner's Signature)
(Owner's Mailing Address)	(City)	(State) (Zip Code
(Owner's Name - Please Print)	(0)	vner's Signature)
(Owner's Mailing Address)	(City)	(State) (Zip Code
(Owner's Name - Please Print)	(01	vner's Signature)
(Owner's Mailing Address)	(City)	(State) Zip Code
		CZip Code
		(State) Z (Zip Code

INSTRUCTIONS

- 1. This certification is made under the provisions of 43 U.S.C. § 1744 and 30 U.S.C. §28-28k and the regulations thereunder (43 CFR Part 3830).
- 2. The claimant(s) must fill in the dates in paragraph 1 for the beginning and ending of the assessment year for which this waiver is sought.
- 3. The claimant(s) must fill in the date in paragraph 2 for the beginning of the assessment year for which this waiver is sought.
- 4. All claim and site names and BLM serial numbers must be listed for the mining claims, mill sites, and tunnel sites for which the waiver is sought.
- 5. All owners of the mining claims, mill sites, and tunnel sites and their addresses must be given.
- 6. This waiver form must be signed by all the claimants or their designated agent, in original form. If an agent is designated, a notarized designation of agent, signed by all of the claimants with proper address given, must be submitted with this waiver.
- 7. This form must be filed no later than September 1st for the upcoming assessment year in the BLM State Office where the mining claims or sites are recorded, or the waiver cannot be granted by the BLM. (Example: To obtain a waiver for the assessment year 2012, which begins on September 1, 2011, you must qualify for and file for a waiver no later than September 1, 2011, in the proper BLM State Office.)
- 8. For all mining claims which require assessment work, you must record an affidavit of labor on or before the December 30th immediately following the filing of this waiver. For all other mining claims or sites waived, you must record a notice of intent to hold on or before the December 30th immediately following the filing of this waiver.
- Mill and tunnel sites may also be listed on this waiver and be waived from payment of the maintenance fee. A notice of intent to hold for these sites is required to be filed by the December 30th following the filing of this waiver.

356822

Form 3830-2 (October 2013)

DEPARTMENT OF THE INTERIOR BUREAU OF LAND MANAGEMENT

UNITED STATES

MAINTENANCE FEE WAIVER CERTIFICATION

FORM APPROVED OMB NO. 1004-0114 Expires: October 31, 2016

SEE INSTRUCTIONS ON PAGE 2

1. This small miner waiver is filed for the assessment year beginning on September 1, 2015 and ending on September 1, 2016

2. The undersigned and all related parties owned ten or fewer mining claims, mill, or tunnel sites located and maintained on Federal lands in the United States of America on September 1, 2015.

The undersigned have performed the assessment work required by law for each mining claim listed prior to filing this waiver and understand that by filing this form, the undersigned must file an affidavit of assessment work with the Bureau of Land Management (BLM) by the December 30th following the filing of this waiver.

 The undersigned understand that if the assessment work obligation has not yet come due under 30 U.S.C. 28 (for those claims in their first assessment year only), a notice of intent to hold reciting this condition must be recorded by the December 30th following the filing of this waiver.

5. The undersigned understand that mill and tunnel sites may also be listed on this waiver and be waived from payment of the maintenance fee, and that a notice of intent to hold for these sites is required to be filed with the BLM by the December 30th following the filing of this waiver.

 The undersigned understand and acknowledge that pursuant to 43 U.S.C. 1212 and 18 U.S.C. 1001, the filing or recording of a false, fictitious, or fraudulent document with the BLM may result in a fine of up to \$250,000, a prison term not to exceed five years, or both.

7. The mining claims, mill or tunnel sites for which this waiver from payment of the maintenance fees is requested are:

CLAIM OR SITE NAME		BLM RECORDATION SERIAL NUMBER
1. GOLDE	N VENTURE # 1	AMC 356824
2.		
3.		
4.	5-0-0-0-0-0-0-0-0-0-0-0-0-0-0-0-0-0-0-0	
5.		PH0 PH0
6.		
7.		× > 200
8.		AR AR
9.		
10.		3

SHARON A. MUELL	ER		Shau	on (i.m.	ella	
(0	Owner's Name - Please Print)				(Owner's Signat	ure)	
P. O. BOX 2041			CHINO VALLE	ΞY		AZ	86323
	(Owner's Mailing Address)		((City)		(State)	(Zip Code)
BRYAN T. TIMM			Brym	1.1			
(1	Owner's Name - Please Print)				(Owner's Signat	ure)	
P. O. BOX 11468			PRESCOTT			AZ	86304
	(Owner's Mailing Address)		(City)		(State)	(Zip Code)
JACKIE L. TIMM			Orach	i L	. Tan		
()	Owner's Name - Please Print)				(Owner's Signat	ure)	
P. O. BOX 11468			PRESCOTT			AZ	86304
	(Owner's Mailing Address)		. (City)		(State)	(Zip Code)
	Owner's Name - Please Print)		and house and		(Owner's Signat	ure)	
C	owner s realie - r lease r rink)				, S		
	(Owner's Mailing Address)	SEP 68	Lovid (City)		(State)	(Zip Code)
(Continued on page 2)		BY: pr					N n 9/5

(Owner's Name - Please Print)	(Ow	mer's Signature)	
(Owner's Mailing Address)	(City)	(State)	(Zip Code)
(Owner's Name - Please Print)	(Ow	mer's Signature)	
(Owner's Mailing Address)	(City)	(State)	(Zip Code)
(Owner's Name - Please Print)	(Ow	mer's Signature)	
(Owner's Mailing Address)	(City)	NIX, State	
(Owner's Mailing Address) (Owner's Name - Please Print)			

INSTRUCTIONS

- 1. This certification is made under the provisions of 43 U.S.C. § 1744 and 30 U.S.C. §28-28k and the regulations thereunder (43 CFR Part 3830).
- 2. The claimant(s) must fill in the dates in paragraph 1 for the beginning and ending of the assessment year for which this waiver is sought.
- 3. The claimant(s) must fill in the date in paragraph 2 for the beginning of the assessment year for which this waiver is sought.
- 4. All claim and site names and BLM serial numbers must be listed for the mining claims, mill sites, and tunnel sites for which the waiver is sought.
- 5. All owners of the mining claims, mill sites, and tunnel sites and their addresses must be given.
- 6. This waiver form must be signed by all the claimants or their designated agent, in original form. If an agent is designated, a notarized designation of agent, signed by all of the claimants with proper address given, must be submitted with this waiver.
- 7. This form must be filed no later than September 1st for the upcoming assessment year in the BLM State Office where the mining claims or sites are recorded, or the waiver cannot be granted by the BLM. (Example: To obtain a waiver for the assessment year 2012, which begins on September 1, 2011, you must qualify for and file for a waiver no later than September 1, 2011, in the proper BLM State Office.)
- 8. For all mining claims which require assessment work, you must record an affidavit of labor on or before the December 30th immediately following the filing of this waiver. For all other mining claims or sites waived, you must record a notice of intent to hold on or before the December 30th immediately following the filing of this waiver.
- 9. Mill and tunnel sites may also be listed on this waiver and be waived from payment of the maintenance fee. A notice of intent to hold for these sites is required to be filed by the December 30th following the filing of this waiver.

356822

Form 3830-2 (October 2013)

UNITED STATES DEPARTMENT OF THE INTERIOR BUREAU OF LAND MANAGEMENT

MAINTENANCE FEE WAIVER CERTIFICATION

FORM APPROVED OMB NO. 1004-0114 Expires: October 31, 2016

SEE INSTRUCTIONS ON PAGE 2

1. This small miner waiver is filed for the assessment year beginning on September 1, 2015 and ending on September 1, 2016

2. The undersigned and all related parties owned ten or fewer mining claims, mill, or tunnel sites located and maintained on Federal lands in the United States of America on September 1, 2015.

3. The undersigned have performed the assessment work required by law for each mining claim listed prior to filing this waiver and understand that by filing this form, the undersigned must file an affidavit of assessment work with the Bureau of Land Management (BLM) by the December 30th following the filing of this waiver.

 The undersigned understand that if the assessment work obligation has not yet come due under 30 U.S.C. 28 (for those claims in their first assessment year only), a notice of intent to hold reciting this condition must be recorded by the December 30th following the filing of this waiver.

5. The undersigned understand that mill and tunnel sites may also be listed on this waiver and be waived from payment of the maintenance fee, and that a notice of intent to hold for these sites is required to be filed with the BLM by the December 30th following the filing of this waiver.

6. The understand and acknowledge that pursuant to 43 U.S.C. 1212 and 18 U.S.C. 1001, the filing or recording of a false, fictitious, or fraudulent document with the BLM may result in a fine of up to \$250,000, a prison term not to exceed five years, or both.

7. The mining claims, mill or tunnel sites for which this waiver from payment of the maintenance fees is requested are:

CLAIM OR SITE NAME		BLM RECORDATION SERIAL NUMBER
1. THE T	WINS	AMC 356826
2.		
3.	C. 1	
4.	**	онс 015
5.		DEN AU
6.		EC ST
7.		AR I
8.		
9.		N
10.		A - CE

A

BRYAN T. TIMM	Burn 1. 1m					
(Owner's Name - Please Print)	(Owner	(Owner's Signature)				
P. O. BOX 11468	PRESCOTT	AZ	86304			
(Owner's Mailing Address)	(City)	(State)	(Zip Code)			
JACKIE L. TIMM	Quehin L. Tu	m				
(Owner's Name - Please Print)	(Owner	's Signature)				
P. O. BOX 11468	PRESCOTT	AZ	86304			
(Owner's Mailing Address)	(City)	(State)	(Zip Code)			
(Owner's Name - Please Print)	(Owner	's Signature)				
(Owner's Mailing Address)	(City)	(State)	(Zip Code)			
(Owner's Name - Please Print)	(Owner	's Signature)				
(Owner's Mailing Address)	SEP (Search (City)	(State)	(Zip Code)			
(Continued on page 2)	y fr		NU			

(Owner's Name - Please Print)	(Owner's Signature)				
(Owner's Mailing Address)	(City)	(State)	(Zip Code)		
(Owner's Name - Please Print)	(Ow	(Owner's Signature)			
(Owner's Mailing Address)	(City)	(State)	(Zip Code)		
		2015 PHC			
(Owner's Name - Please Print)	(Ow	mer's Signature)	AZE		
(Owner's Mailing Address)	(City)	> (State)	(Zip Code)		
		D ZIX	me 00		
(Owner's Name - Please Print)	(Ow	mer's Signature)	1		
		4 -	ICE		
(Owner's Mailing Address)	(City)	(State)	(Zip Code)		

INSTRUCTIONS

- 1. This certification is made under the provisions of 43 U.S.C. § 1744 and 30 U.S.C. §28-28k and the regulations thereunder (43 CFR Part 3830).
- 2. The claimant(s) must fill in the dates in paragraph 1 for the beginning and ending of the assessment year for which this waiver is sought.
- 3. The claimant(s) must fill in the date in paragraph 2 for the beginning of the assessment year for which this waiver is sought.
- 4. All claim and site names and BLM serial numbers must be listed for the mining claims, mill sites, and tunnel sites for which the waiver is sought.
- 5. All owners of the mining claims, mill sites, and tunnel sites and their addresses must be given.
- 6. This waiver form must be signed by all the claimants or their designated agent, in original form. If an agent is designated, a notarized designation of agent, signed by all of the claimants with proper address given, must be submitted with this waiver.
- 7. This form must be filed no later than September 1st for the upcoming assessment year in the BLM State Office where the mining claims or sites are recorded, or the waiver cannot be granted by the BLM. (Example: To obtain a waiver for the assessment year 2012, which begins on September 1, 2011, you must qualify for and file for a waiver no later than September 1, 2011, in the proper BLM State Office.)
- 8. For all mining claims which require assessment work, you must record an affidavit of labor on or before the December 30th immediately following the filing of this waiver. For all other mining claims or sites waived, you must record a notice of intent to hold on or before the December 30th immediately following the filing of this waiver.
- 9. Mill and tunnel sites may also be listed on this waiver and be waived from payment of the maintenance fee. A notice of intent to hold for these sites is required to be filed by the December 30th following the filing of this waiver.

FOR OFFICIAL USE ONLY

x

356822

Form 3830-2 (October 2013)

UNITED STATES DEPARTMENT OF THE INTERIOR BUREAU OF LAND MANAGEMENT

MAINTENANCE FEE WAIVER CERTIFICATION

FORM APPROVED OMB NO. 1004-0114 Expires: October 31, 2016

SEE INSTRUCTIONS ON PAGE 2

1. This small miner waiver is filed for the assessment year beginning on September 1, 2015 and ending on September 1, 2016

2. The undersigned and all related parties owned ten or fewer mining claims, mill, or tunnel sites located and maintained on Federal lands in the United States of America on September 1, 2015

3. The undersigned have performed the assessment work required by law for each mining claim listed prior to filing this waiver and understand that by filing this form, the undersigned must file an affidavit of assessment work with the Bureau of Land Management (BLM) by the December 30th following the filing of this waiver.

4. The undersigned understand that if the assessment work obligation has not yet come due under 30 U.S.C. 28 (for those claims in their first assessment year only), a notice of intent to hold reciting this condition must be recorded by the December 30th following the filing of this waiver.

5. The undersigned understand that mill and tunnel sites may also be listed on this waiver and be waived from payment of the maintenance fee, and that a notice of intent to hold for these sites is required to be filed with the BLM by the December 30th following the filing of this waiver.

6. The undersigned understand and acknowledge that pursuant to 43 U.S.C. 1212 and 18 U.S.C. 1001, the filing or recording of a false, fictitious, or fraudulent document with the BLM may result in a fine of up to \$250,000, a prison term not to exceed five years, or both.

7. The mining claims, mill or tunnel sites for which this waiver from payment of the maintenance fees is requested are:

CLAIM OR SITE NAME	BLM RECORDATION SERIAL NUMBER
1. LUCKY KATHY	AMC 356827
2.	
3.	
4.	2015 H
5.	
6.	× S SEC
7.	A O
8.	
9.	9
10.	A I CE

BRYAN T. TIMM	Bur 1.1m	1.2.0.14	
(Owner's Name - Please Print)	(Owner's	Signature)	
P. O. BOX 11468	PRESCOTT	AZ	86304
(Owner's Mailing Address)	(City)	(State)	(Zip Code)
JACKIE L. TIMM	Juckin, L. T.	inn	
(Owner's Name - Please Print)	(Owner's	Signature)	
P. O. BOX 11468	PRECOTT	AZ	86304
(Owner's Mailing Address)	(City)	(State)	(Zip Code)
(Owner's Name - Please Print)	(Owner's	s Signature)	
(Owner's Mailing Address)	(City)	(State)	(Zip Code)
(Owner's Name - Please Print)	(Owner's	s Signature)	
(Owner's Mailing Address)	51 R 07 2015 (City)	(State)	(Zip Code)
(Continued on page 2)	56 07 2015 (City)		NW 9/81

(Owner's Name - Please Print)	(Owner's Signature)				
(Owner's Mailing Address)	(City)	(State)	(Zip Code)		
(Owner's Name - Please Print)	(Owner's Signature)				
(Owner's Mailing Address)	(City)	(State)	(Zip Code)		
(Owner's Name - Please Print)	(Own	ner's Signature)	M M A		
(Owner's Mailing Address)	(City)	NIX(State) AR	(ZipCode)		
(Owner's Name - Please Print)	(Own	ner's Signalteste)	OFF		
(Owner's Mailing Address)	(City)	(State)	(Zip Code		

INSTRUCTIONS

- 1. This certification is made under the provisions of 43 U.S.C. § 1744 and 30 U.S.C. §28-28k and the regulations thereunder (43 CFR Part 3830).
- 2. The claimant(s) must fill in the dates in paragraph 1 for the beginning and ending of the assessment year for which this waiver is sought.
- 3. The claimant(s) must fill in the date in paragraph 2 for the beginning of the assessment year for which this waiver is sought.
- 4. All claim and site names and BLM serial numbers must be listed for the mining claims, mill sites, and tunnel sites for which the waiver is sought.
- 5. All owners of the mining claims, mill sites, and tunnel sites and their addresses must be given.
- 6. This waiver form must be signed by all the claimants or their designated agent, in original form. If an agent is designated, a notarized designation of agent, signed by all of the claimants with proper address given, must be submitted with this waiver.
- 7. This form must be filed no later than September 1st for the upcoming assessment year in the BLM State Office where the mining claims or sites are recorded, or the waiver cannot be granted by the BLM. (Example: To obtain a waiver for the assessment year 2012, which begins on September 1, 2011, you must qualify for and file for a waiver no later than September 1, 2011, in the proper BLM State Office.)
- 8. For all mining claims which require assessment work, you must record an affidavit of labor on or before the December 30th immediately following the filing of this waiver. For all other mining claims or sites waived, you must record a notice of intent to hold on or before the December 30th immediately following the filing of this waiver.
- Mill and tunnel sites may also be listed on this waiver and be waived from payment of the maintenance fee. A notice of intent to hold for these sites is required to be filed by the December 30th following the filing of this waiver.

Form 3830-4 (October 2013)

UNIT STATES DEPARTMENT OF THE INTERIOR BUREAU OF LAND MANAGEMENT

AFFIDAVIT OF ANNUAL ASSESSMENT WORK

FORM APPROVED OMB NO.: 1004-0114 Expires: October 31, 2016 356822

WHEN RECORDED, MAIL DOCUMENT TO:

NAME: B. TIMM

ADDRESS: P. O. BOX 11468

CITY, STATE, ZIP: PRESCOTT, AZ. 86304

FOR COUNTY RECORDER'S USE

0

RECEIPT

x \$10/claim

Total due BLM \$

TO ALL WHOM IT MAY CONCERN:

The undersigned certifies that at least \$100 per claim was expended for development, labor and improvements, or equivalent value added, as the annual assessment work for the assessment year ending September 1, 2015 for the following contiguous unpatented mining claim(s), located in the County of YAVAPAI , in the State of ARIZONA .

BLM Serial No.	Name of Claim	Tp Exa	Rg mple: 13	Sec N 5E 14 N	Mer MDM	County Recordation Book and Page No.	Date
356822	Stons Hidde Hole	13 N	1	20/21 29/2	1	Bk 3550-Page 479	1/15/1998
356823	Stons Roost #1 & 2	13 N	2 W	20/29	GILA/SALT	Bk 3429-Page 362	10/10/1996
356824	Golden Venture # 1	2.5 N	2 W	26	GILA/SALT	Bk 3096-Page 774	10/20/1995
356825	Crazy 8 # 1 - 2 - 3 - 4	13 N	2 W	32/33	GILA/SALT	Bk 3304-Page 9	10/24/1996
356826	The Twins	12.5 N	2 W	25/26	GILA/SALT	Bk 2890-Page 051	9/1/1994
356827	Lucky Kathy	13 N	2 W	32	GILA/SALT	Bk 2890-Page 053	9/1/1994
						PF ZU	E E
						OEN OEN	
						×, 20	ST
						AR T	IVE
							$\odot \Theta$

(Continued on page 2)

2. Type of labor and improvements (specify what was done and give the total value for that labor and improvement to show at least \$100 for each claim). If a geological, geochemical, or geophysical survey was performed, as per 30 U.S.C. 28-1, reference the title of the report of survey, give cost and date of the survey and report, and indicate it was filed with the County Recorder:

Description of Work Performed	Value of Work Performed	Date Work Was Performed
RECLIMATION OF DISTURBED AREAS. AMC 356826	\$200.00	3/7/2015
EROSION REPAIRS & RECLIMATION OF DISTURBED AREAS. AMC 356824	\$320.00	3/22/2015
RECLIMATION & ABANDON MINE BARIER REPAIR AMC 356822 & 356823	\$310.00	4/11/2015
ROAD EROSION REPAIRS & REPAIR OF CULVERT. AMC 356825	\$425.00	5/23/2015
CROSS DRAIN REPAIRS & RECLIMATION OF DISTURBED AREAS. AMC 356827	\$220.00	5/24/2015

3. Name and mailing address of each person who performed the labor and improvements:

Name (please print)	Current Mailing Address (please print)		
JIM MCGANNON	4361 N. PRESTON DR. PRESCOTT VALLEY AZ. 86314		
TOM HALSTEAD	P.O. BOX 2491 PRESCOTT, AZ. 86302		
BRYAN T. TIMM	P.O. BOX 11468 PRESCOTT, AZ. 86304		

4. Name and mailing address of each person who holds and claims the subject mining claim(s) for the valuable minerals contained therein. Be sure to indicate if there is a change of address:

Name (please print)	Current Mailing Address (please print)		
SHARON A. MUELLER	P.O. BOX 2041 CHINO VALLEY, AZ. 8630	4	
PATRICIA L. HECK	3501 N. LYNN DR. PRESCOTT VALLEY, A	AZ. 86	6314
BRYAN T. TIMM	P.O. BOX 11468 PRESCOTT, AZ. 86304	20	c)
JACKIE L. TIMM	P.O. BOX 11468 PRESCOTT, AZ. 86304	15	3
-	Z	NUG	E C
	X.	20	
	RI	υ	
		بب	
	A	0	C E

5. The undersigned testifies that on the date of $August 17^{Th}$, 2015, all monuments required by law were erected upon the subject claim(s), and all notices required by law were posted on the subject claim(s) or copies thereof were in place, and at said date, each corner monument bore or contained

markings sufficient to appropriately designate the corner of the claim to which it pertains and the name of the claim(s).

I hereby certify under penalty of perjury under the laws of the State of $Arizona$ that the foregoing statements are true and correct: Buy 1. (Signature of person responsible for above statement) Date: $8-17-2015$
Title 18 U.S.C. 1001 and 43 U.S.C. 1212 make it a crime for any person knowingly and willfully to make to any department or agency of the United States any false, fictitious or fraudulent statements or representations as to any matter within its jurisdiction.
Notary Block SUBSCRIBED AND SWORN TO before me, this day of

INSTRUCTIONS

- 1. This is an optional form that may be used to satisfy the requirements for the Bureau of Land Management (BLM) under the provisions of 43 U.S.C. §1744 and 30 U.S.C. §28-28d and the regulations thereunder (43 CFR part 3835). Since local and State laws may vary, you should contact your local and State agencies where the claims are located to ensure all applicable laws and requirements are satisfied.
- The claimant(s) must fill in the date in paragraph 1 for the applicable assessment year and the county and state 2. where the claims are located.
- 3. All claim names, BLM serial numbers, legal descriptions, and original county recording information must be listed for the claims pertaining to this assessment notice.
- 4. The claimant(s) must complete paragraph 2 listing all labor or improvements which was performed on or did benefit the subject mining claims. The value and date of the labor or improvements must also be listed. The total amount of labor or improvements can be listed, but the total expenditure must equal at least \$100 for each claim.
- 5. The names and current mailing addresses of the person(s) performing the labor shall be listed in paragraph 3.
- 6. The name and current mailing address of each owner (claimant) of the claims shall be listed in paragraph 4. The mailing address shall be the owner's address and not the address of an agent or anyone representing the claimant. Be sure to note if there has been a change of address.
- 7. Paragraph 5 shall be completed to show the date it was verified that all monuments required by law were properly erected, all notices were posted, and that corners were appropriately designated for all claims listed.
- 8. An exact legible reproduction or duplicate (other than microfilm or other electronic media) of this affidavit or another type of affidavit of assessment work that you file or will file in the county where each claim is located, must be filed with the BLM on or before December 30 of the calendar year in which the assessment year ends. For mill or tunnel sites, a separate notice of intent to hold must be filed with the BLM on or before December 30. Requirements for filing a notice of intent to hold can be found at 43 CFR 3835.33. G
- 9. A processing fee of \$10 for each claim listed must be remitted to the BLM along with this or any other affidavit NIX, ARIZONA 4.20 ŝ of assessment work. 77

 \circ

(Form 3830-4, page 3)

(Continued on page 4)

8/15/2015

Stons Hidde Hole AMC 356822

Stons Roost # 1 & 2 AMC 356823

Golden Venture # 1 AMC 356824

Crazy 8 # 1-2-3-4 AMC 356825

The Twins AMC 356826

Lucky Kathy AMC 356827

After recording, please send copies of the Stons Hidde Hole, Stons Roost # 1&2, Golden Venture # 1, Crazy 8 # 1-2-3-4, The Twins, and Lucky Kathy Affidavit of Annual Assessment Work and Maintenance Fee Waiver Certifications.

Thank you!

Bryan T. Timm P.O. Box 11468 Prescott, AZ. 86304 928 445-1917 BLM AZ STATE OFFICE 2015 AUG 20 P 3: 10 Phoenix, Arizona





ZOIS AUG 20 P 3: 11 PHOENIX, ARIZONA





U.S. Dept. of the Interior B.L.M. Phoenix office One N Central Ave. STE 800 Phoenix, Arizona 85004-4427



United States Department of the Interior Bureau of Land Management LANDS/RECREATION & PLANNING ONE N CENTRAL AVE PHOENIX, AZ 85004 -2203 Phone: 602-417-9200

Receipt

No:

3373105

Transaction #: 3471306 **Date of Transaction:** 08/21/2015

. . .

CUSTOMER:

BRYAN T TIMM PO BOX 11468 PRESCOTT,AZ 86304-1468 US


LINE #	QTY	DESCRIPTION	REMARKS	UNIT PRICE	TOTAL		
1	1.00	,	MAINT FEE WAIVER (6) 2016 / POL (6) 2015	- n/a -	60.00		
	TOTAL: \$60.0						

		PAYMENT INFORMATION		
1	AMOUNT:	60.00	POSTMARKED:	08/17/2015
	TYPE:	CHECK	RECEIVED:	08/20/2015
	CHECK NO:	1560		
		TIMM, BRYAN T 711 W DELANO AVE PRESCOTT AZ 86301 US		

REMARKS

This receipt was generated by the automated BLM Collections and Billing System and is a paper representation of a portion of the official electronic record contained therein.





9-30-2014

335414 356822

Please refer this 2015 maintenance fee payment for Stons Hidde Hole Amc 356822 to Rod Ebert at BLM Arizona State office. Check # 1542 for \$ 155.00 Also note the address changes for AMC #'s 356823, 356824 356825 and 335414for Rod Ebert. Thank You! Byn 1.1.

RECEIPT # 3/4/1/5

PLICENX, ARIZONA

0

UNITED STATES DEPARTMENT OF THE INTERIOR BUREAU OF LAND MANAGEMENT

MAINTENANCE FEE WAIVER CERTIFICATION

SEE INSTRUCTIONS ON REVERSE

1. This small miner waiver is filed for the assessment year beginning at noon on September 1, 2014 and ending at noon on September 1, 2015

2. The undersigned and all related parties owned ten or fewer mining claims, mill, or tunnel sites located and maintained on Federal lands in the United States of America on September 1, 2014.

FORM APPROVED

OMB NO. 1004-0114 Expires: December 31, 2006

2

- 3. The undersigned have performed the assessment work required by law for each mining claim listed prior to filing this waiver and understand that by filing this form; an affidavit of assessment work must be recorded by the December 30th following the filing of this waiver.
- 4. The undersigned understand that if the assessment work obligation has not yet come due under 30 U.S.C. 28 (for those claims in their first assessment year only); a notice of intent to hold reciting this condition must be recorded by the December 30th following the filing of this waiver.
- 5. The undersigned understand that mill and tunnel sites may also be listed upon this waiver and be waived from payment of the maintenance fee; and that a notice of intent to hold for these sites is required to be recorded by the December 30th immediately following the filing of this waiver.
- 6. The undersigned understand and acknowledge that pursuant to 43 U.S.C. 1212 and 18 U.S.C. 1001; the filing or recording of a false, fictitious, or fraudulent document with the Bureau of Land Management may result in a fine of up to \$250,000, a prison term not to exceed five years, or both.

7. The mining claims, mill or tunnel sites for which this waiver from payment of the maintenance fees is requested are:

1. STONS ROOST # 1 & 2 AMC 356823 2. 3. 3. 4. 5. 5. 6. 7. 7. 6. 7. 6. 9. 7. 10. 7. The owner(s) (claimants) of the above mining claims and sites are: 9. S. A. MUELLER (Owner's Name - Please Print) PD. BOX 1H468 (Zip Code) PRESCOTT ARIZONA (City) (State)		CLAIM OR SI	TE NAME		BLM	RECORDA	TION SEF	UAL NUMBER
2. 3. 4. 5. 6. 7. 8. 9. 10. The owner(s) (claimants) of the above mining claims and sites are: S. A. MUELLER (Owner's Name - Please Print) PO. BOX THEE (City) (State) (Zip Code) B. T. TIMM (Owner's Name - Please Print) PO. BOX 11468 PRESCOTT ARIZONA 86304 (City) (State) (Zip Code) (Owner's Signature) OT THE (Owner's	1. STONS ROOST #1 &	2						
4. 5. 6. 7. 8. 9. 10. The owner(s) (claimants) of the above mining claims and sites are: S. A. MUELLER (Owner's Name - Please Print) P.O. BOX +H468 QO U// C hino Valley (Street or P.O. Box) PRESECOTT ARIZONA 86304 (City) (State) (Zip Code) (Owner's Signature) C Hit (Owner's S	2.					·····		
5. 6. 7. 7. 7. 7. 8. 9. 7. 9. 7. 7. 9. 7. 7. 10. 7. 7. 11. 7. 7. 12. 1. 7. 9. 1. 1. 10. 1. 1. 11. 1. 1. 12. 1. 1. 13. 1. 1. 14. 1. 1. 10. 1. 1. 11. 1. 1. 12. 1. 1. 13. 1. 1. 14. 1. 1. 15. 1. 1. 16. 1. 1. 17. 1. 1. 10. 1. 1. 11. 1. 1. 12. 1. 1. 13. 1. 1. 14. 1. 1. 14. 1. 1. 15. 1. 1. 16. 1. 1. 17. 1. 1. 18. 1. 1.	3.							
6. 7. 8. 9. 9. 10. 1. The owner(s) (claimants) of the above mining claims and sites are: 9. S. A. MUEL LER (Owner's Name - Please Print) P.O. BOX 11458 2.O. 4/// Chino Valley (Street or P.O. Box) 86.32.3 PRESECTT ARIZONA (City) (State)	4.							
7. 8. 9. 9. 10. 10. The owner(s) (claimants) of the above mining claims and sites are: S. A. MUELLER (Owner's Name - Please Print) PO. BOX 11468 20 41/2 City) (State) (City) (State)	5.							
7. 8. 9. 9. 10. 10. The owner(s) (claimants) of the above mining claims and sites are: 10. S. A. MUELLER (Owner's Name - Please Print) P.O. BOX: Https: 20 4/ C. hi no Valley (Street or P.O. Box) 26323 PRESECOTT ARIZONA (City) (State) (Owner's Name - Please Print) (Owner's Name - Please Print) (Owner's Signature) (Owner's Name - Please Print) (Owner's Signature) (Owner's Signature) (City) (Street or P.O. Box) (City) (Street or P.O. Box) (City) (City) (State)	6.							NAUR 2
8. 9. 10. The owner(s) (claimants) of the above mining claims and sites are: S. A. MUELLER (Owner's Name - Please Print) P.O. BOX 11468 Chino Valley (Street or P.O. Box) PRESECUT ARIZONA (City) (State) (Zip Code) (Owner's Signature) P.O. BOX 11468 (Owner's Name - Please Print) P.O. BOX 11468 (Street or P.O. Box) PRESCOTT ARIZONA 86304 (City) (State) (Zip Code) (Owner's Signature) (Owner's Signature) (Owner'	7.						201	
9. 10. The owner(s) (claimants) of the above mining claims and sites are: S. A. MUELLER (Owner's Name - Please Print) P.O. BOX 11468 (City) B. T. TIMM (Owner's Name - Please Print) P.O. BOX 11468 (City) (City) (Street or P.O. Box) PRESCOTT (City) (Owner's Name - Please Print) (Owner's Signature) P.O. BOX 11468 (City) (City) (Street or P.O. Box) (City) (Street or P.O. Box) (Street or P.O. Box) (City) (Street or P.O. Box) (City) (Street or P.O. Box) (City) (Street or P.O. Box) (Street or P.O. Box) (S	8.						0	10.0
10. The owner(s) (claimants) of the above mining claims and sites are: S. A. MUELLER (Owner's Name - Please Print) P.O. BOX +H468 QO 4/1 Chino Valley (Street or P.O. Box) 86323 PMSZEOTT ARIZONA (City) (Street or P.O. Box) PRESCOTT ARIZONA (Owner's Name - Please Print) Owner's Signature) P.O. BOX 11468 (City) (City) (Street or P.O. Box) PRESCOTT ARIZONA (City) (State)	9.							<u></u>
The owner(s) (claimants) of the above mining claims and sites are: S. A. MUELLER (Owner's Name - Please Print) P.O. BOX 11468 (City) (City) (City) (Owner's Name - Please Print) (Owner's Signature) (City) (City) (Street or P.O. Box) PRESCOTT (Owner's Name - Please Print) (Owner's Signature) (City) (Street or P.O. Box) (City) (Street or P.O. Box) (Street or P.O. Box) (Street or P.O. Box) (Street or P						>-		
S. A. MUELLER (Owner's Name - Please Print) P.O. BOX THEE 204/ Ching Valley (Street or P.O. Box) PRESECTT (City) Resection P.O. Box) PRESECTT (Owner's Name - Please Print) P.O. BOX 11468 (Owner's Name - Please Print) (Owner's Name - Please Print) (City) (City) (City) (City) (Street or P.O. Box) (City) (City) (Street or P.O. Box) (City) (Street or P.O. Box) (City) (Street or P.O. Box) (City) (Street or P.O. Box) (City) (City) (Street or P.O. Box) (City) (Street or P.O. Box) (Street or		ha abaya mining alai	1			R	U	- m
(Owner's Name - Please Print) PO. BOX 11468 PRESCOTT (City) (Owner's Name - Please Print) (City) (City) (City) (Street or P.O. Box) (City) (City) (Street or P.O. Box) (City) (Street or P.O. Box) (Owner's Name - Please Print) (Owner's Name - Please Print) (Owner's Signature) (City) (Street or P.O. Box) (Owner's Signature) (City) (Street or P.O. Box) (City) (Street or P.O. Box) (City) (Street or P.O. Box) (City) (State) (City) (State) (Zip Code)		he above mining claims	and sites are:	Xo		0	??	<u> </u>
P.O. BOX HAGE Q.O. 4/1 Chino Valley (Street or P.O. Box) MESCOTT ARIZONA (City) (State) (City) (State) (Owner's Name - Please Print) P.O. BOX 11468 (Owner's Name - Please Print) (Owner's Signature) (City) (Street or P.O. Box) PRESCOTT (City) (Street or P.O. Box) (City) (Street or P.O. Box) (Owner's Name - Please Print) (Owner's Signature) (Owner's Signature) (Owner's Signature) (City) (Street or P.O. Box) (Owner's Signature)	<u>S. A. MUELLER</u> (Owner	's Name - Please Print)		has	m V	1 have	reller	<u></u>
Chino Valley (Street or P.O. Box) 86-323 Mathematical Street or P.O. Box) 86-323 B. T. TIMM (City) (State) (Zip Code) B. T. TIMM Mathematical Street or P.O. Box) Mathematical Street or P.O. Box) Mathematical Street or P.O. Box) PRESCOTT ARIZONA 86304 Mathematical Street or P.O. Box) Mathematical Street or P.O. Box) (City) (Street or P.O. Box) Mathematical Street or P.O. Box) Mathematical Street or P.O. Box) Mathematical Street or P.O. Box) (Owner's Name - Please Print) (Owner's Signature) Mathematical Street or P.O. Box) Mathematical Street or P.O. Box) (City) (Street or P.O. Box) Mathematical Street or P.O. Box) Mathematical Street or P.O. Box) (City) (State) (Zip Code) Mathematical Street or P.O. Box) Mathematical Street or P.O. Box)					(Owno	er's Signature	e) 01	1 * 1
PRESECUTT / ARIZONA 000000000000000000000000000000000000	Chino Valley (St	reet or P.O. Box)	86323	-				
B. T. TIMM (Owner's Name - Please Print) P.O. BOX 11468 (Owner's Signature) PRESCOTT ARIZONA 86304 (City) (State) (Zip Code) (Owner's Signature) (Owner's Signature) (Owner's Name - Please Print) (Owner's Signature) (Owner's Signature) (Owner's Signature) (City) (State) (Zip Code)	PRESECTT	ARIZONA	80304	<u>.</u>				
(Owner's Name - Please Print) (Owner's Signature) PRESCOTT ARIZONA 86304 (City) (State) (Zip Code) (Owner's Name - Please Print) (Owner's Signature) (Owner's Name - Please Print) (Owner's Signature) (City) (State) (Zip Code) (Zip Code)	(Слу)	(State)	(Zip Code)					
(Owner's Name - Please Print) (Owner's Signature) PRESCOTT ARIZONA 86304 (City) (State) (Zip Code) (Owner's Name - Please Print) (Owner's Signature) (Owner's Name - Please Print) (Owner's Signature) (City) (State) (Zip Code) (Zip Code)	R T TIMM			4		<u> </u>		
PRESCOTT ARIZONA 86304 (City) (State) (Zip Code) (Owner's Name - Please Print) (Owner's Signature) O (City) (State) (Zip Code) (City) (State) (Zip Code) (Owner's Signature) O O (City) (State) (Zip Code) (City) (State) (Zip Code)	(Owner's	s Name - Please Print)		- finge	(0)	1		
(Owner's Name - Please Print) (Street or P.O. Box) (City) (State) (Zip Code)	P.O. BOX 11468			,	(Owne			œ
(Owner's Name - Please Print) (Street or P.O. Box) (City) (State) (Zip Code)	(Str	reet or P.O. Box)				Ŧ	2010	Ę
(Owner's Name - Please Print) (Street or P.O. Box) (City) (State) (Zip Code)		ARIZONA	_86304			0 FT	7.000	>
(Owner's Name - Please Print) (Street or P.O. Box) (City) (State) (Zip Code)	(City)	(State)	(Zip Code)			XIX		RE
						Þ		ुल
	(Owner's	Name - Please Print)			(0)		Ū_	E Contraction of the second se
					(Owner		N	
	(Str	eet or P.O. Box)				AN	- ;	
	(01)			INTER			S	רד
		(State)	(Zip Code)		n - M			
Continued on page 2)	Continued on page 2)			001 2 00	ia n	1 0 1		
Address charge				SIZ-	17	Addr	دي دي	hanges
BY: EZ enterer				BY: ES		en	tere)
Warvers Cure					A share a second second second	tita	inc	CUTO

			5	
(Owner's Name - Please Print)	(Owner			
(Street or P.O. Box)	(City)	(Stat	e)	(Zip Code)
(Owner's Name - Please Print)	(Owner	's Signature)		
(Street or P.O. Box)	(City)	(Stat	e)	(Zip Code)
			2014	
(Owner's Name - Please Print)	(Owner	's Signature)	- T00	E
(Street or P.O. Box)	(City)		ie)	(Zip Code)
		RIZ	σ	<u> </u>
(Owner's Name - Please Print)	(Owner	's Signature)	2:	
			ப (te)	(Zip Code)
(Street or P.O. Box)	(City)	(i)ta		(
	CTIONS	the three Canto	mbor lot	for the uncoming
 This certification is made under the provisions of § 1744 of Title 43 and § 28- 28k of Title 30 of the United States Code; and the regulations thereunder (43 CFR Part 3830). 	 This form must be filed not assessment year in the BLM Star recorded, or the waiver cannot b waiver for the assessment year 1999, you must qualify for and the approx PLM State O 	e granted by the 2000, which be	the minin BLM. (Egins at no	g claims or sites are xample: to obtain a on on September 1,
2. The claimant(s) must fill in the dates in paragraph 1 for the beginning and ending of the assessment year for which this waiver is sought.	1999, you must qualify for and 1999, in the proper BLM State O	file for a waiv ffice).	er no late	r than September I,
The claimant(s) must fill in the date in paragraph 2 for the beginning of the assessment year for which this waiver is sought.	8. For all mining claims which r	equire assessme	nt work, y th immed	you must record an diately following the
 All claim and site names and Bureau of Land Management (BLM) serial numbers must be listed for the mining claims, mill sites, and tunnel sites for which the waiver is sought. 	affidavit of labor on or before tiling of this waiver. For all o record a notice of intent to hold following the filing of this waive	on or before th	e Decemb	er 30th immediately

- 5. All owners of the mining claims, mill sites, and tunnel sites and their addresses must be given.
- This waiver form **must** be signed by all the claimants or their designated agent, in original form. If an agent is designated, a notarized designation of agent, signed by all of the claimants with proper address given, **must** be 6. submitted with this waiver.

The Privacy Act of 1974, as amended, and the regulation in 43 CFR 2.48(d) provide that you be furnished the following information in connection with the information required by this certification of waiver from rental fees.

AUTHORITY: 30 U.S.C. 28-28k; 43 U.S.C. 1201, 1457, 1740, and 1744; and 43 CFR 3830.

PRINCIPLE PURPOSE: This information is to be used to verify that the purper(c) (cleimente) of a mining claim has complied with 30 U.S.C. 28f and is owner(s) (claimants) of a mining claim has complied with 30 U.S.C. entitled to perform assessment work in lieu of paying the maintenance fee for the mining claims listed on this form.

ROUTINE USE: (1)Adjudication of the claimant(s) certification of waiver from paying the maintenance fee otherwise required by 30 U.S.C. 28f. (2) Disclosure may be made to appropriate Federal agencies when location is made within the agency's geographic area of responsibility. (3) Information from the record and/or the record will be transferred to the appropriate Federal, State, or local agency, or a mamber of the public in response to a specific request for pertinent information. member of the public in response to a specific request for pertinent information. (4) Information may also be provided to the Department of Justice or in a proceeding before a court or adjudicative body; or to Federal, State, local or foreign agencies when needed for enforcement of civil or criminal codes or applicable regulations concerning title rights upon the public land.

EFFECT OF NOT PROVIDING INFORMATION: Disclosure of this information is required by 30 U.S.C. 28f and 43 CFR Part 3830 for those qualified claimants wishing to take the small miner waiver allowed. Failure to supply the information required in this form to support the claimants within a supply the information required in this form to support the claimants certification of waiver from payment of the otherwise required maintenance fees will result in the waiver being disallowed and the mining claims subject to forfeiture by BLM under 30 U.S.C. 28i.

9. Mill and tunnel sites may also be listed upon this waiver and be waived from payment of the maintenance fee. A notice of intent to hold for these sites is required to be filed by the December 30th following the filing of this waiver.

NOTICE/BURDEN HOURS STATEMENT

The Paperwork Reduction Act of 1995 requires us to inform you that:

This information is being collected to allow the BLM to determine if you qualify for a waiver from the payment of \$100 per mining claim or site maintenance fee established in 30 USC. 28f and the implementing regulations at 43 CFR 3830. A response to this request is required in accordance with the statute to obtain your benefit.

BLM would like you to know that you do not have to respond to this, or any other, Federal agency-sponsored information collection unless it displays a currently valid OMB control number.

Public reporting burden for this form is estimated to average 8 minutes (0.133 rubic reporting burden for this form is estimated to average 8 minutes (0.133 hours) per response, including time to review instructions, gathering and maintaining data, and completing and reviewing the form. Direct comments regarding this burden estimate, or any other aspect of this form, to the U.S. Department of the Interior, Bureau of Land Management, (1004-0114) Bureau Information Collection Clearance Officer (WO-630), Mail Stop 401 LS, 1849 C St, N.W., Washington, D.C. 20240.

FOR OFFICIAL USE ONLY

· (173)

UNITED STATES DEPARTMENT OF THE INTERIOR BUREAU OF LAND MANAGEMENT

MAINTENANCE FEE WAIVER CERTIFICATION

SEE INSTRUCTIONS ON REVERSE

1. This small miner waiver is filed for the assessment year beginning at noon on September 1, 2014 and ending at noon on September 1, 2015 .

- 2. The undersigned and all related parties owned ten or fewer mining claims, mill, or tunnel sites located and maintained on Federal lands in the United States of America on September 1, _2014 .
- 3. The undersigned have performed the assessment work required by law for each mining claim listed prior to filing this waiver and understand that by filing this form; an affidavit of assessment work must be recorded by the December 30th following the filing of this waiver.
- 4. The understand understand that if the assessment work obligation has not yet come due under 30 U.S.C. 28 (for those claims in their first assessment year only); a notice of intent to hold reciting this condition must be recorded by the December 30th following the filing of this waiver.
- 5. The undersigned understand that mill and tunnel sites may also be listed upon this waiver and be waived from payment of the maintenance fee; and that a notice of intent to hold for these sites is required to be recorded by the December 30th immediately following the filing of this waiver.
- 6. The understand and acknowledge that pursuant to 43 U.S.C. 1212 and 18 U.S.C. 1001; the filing or recording of a false, fictitious, or fraudulent document with the Bureau of Land Management may result in a fine of up to \$250,000, a prison term not to exceed five years, or both.

7. The mining claims, mill or tunnel sites for which this waiver from payment of the maintenance fees is requested are:

CLAIM OR SITE NAME	BLM RECORDATION SERIAL NUMBER
1. GOLDEN VENTURE # 1	AMC 356824
2.	
3.	
4.	PH ZUII
5.	
6.	e l
7.	
8.	
9.	P. FI
10.	m nv

00

The owner(s) (claimants) of the above mining claims and sites are:

S. A. MUELLER			Shaim a Willellie
•	Name - Please Print)		(Owner's Signature)
P.O. BOX 1448 204	11		
Chino Valley (Str PRESCOTE	eet or P.O. Box)	86323	
(City)	(State)	(Zip Code)	
			1
B. T. TIMM			Brand 1 million (1)
(Owner's	Name - Please Print)		(Owner's Signature)
P.O. BOX 11468			· · · · · · · · · · · · · · · · · · ·
(Stre	eet or P.O. Box)		territoria and territoria
PRESCOTT	ARIZONA	86304	
(City)	(State)	(Zip Code)	
J. L. TIMM			Jack f. Time D
(Owner's	Name - Please Print)		(Owner's Signature)
P.O. BOX 11468			
(Stre	eet or P.O. Box)		
PRESCOTT	ARIZONA	86304	
(City)	(State)	(Zip Code)	
(Continued on page 2)			

FORM APPROVED OMB NO. 1004-0114

. 00

Expires: December 31, 2006

ty) (Owner's Si	(State) ignature))	(Zip Code)
(Owner's Si	ignature)		
ty)	(State)	<u> </u>	(Zip Code)
·	a a		
(Owner's Si	Signature)	1	
ity)		e) U	(Zip Code)
(Owner's S	Signature)	<u>_</u>	- 71
	(State	σ	(Zip Code)
ity)) (State (Owner's Signature))(State) Owner's Signature) کے رOwner's Signature) کے

- This certification is made under the provisions of § 1744 of Title 43 and § 28-28k of Title 30 of the United States Code; and the regulations thereunder (43 1 CFR Part 3830).
- The claimant(s) must fill in the dates in paragraph 1 for the beginning and ending of the assessment year for which this waiver is sought.
- The claimant(s) must till in the date in paragraph 2 for the beginning of the 3. assessment year for which this waiver is sought.
- All claim and site names and Bureau of Land Management (BLM) serial numbers must be listed for the mining claims, mill sites, and tunnel sites for which the waiver is sought.
- All owners of the mining claims, mill sites, and tunnel sites and their 5. addresses must be given.
- This waiver form **must** be signed by all the claimants or their designated agent, in original form. If an agent is designated, a notarized designation of agent, signed by all of the claimants with proper address given, **must** be submitted with this waiver. 6.

The Privacy Act of 1974, as amended, and the regulation in 43 CFR 2.48(d) provide that you be furnished the following information in connection with the information required by this certification of waiver from rental fees.

AUTHORITY: 30 U.S.C. 28-28k; 43 U.S.C. 1201, 1457, 1740, and 1744; and 43 CFR 3830.

PRINCIPLE PURPOSE: This information is to be used to verify that the owner(s) (claimants) of a mining claim has complied with 30 U.S.C. 28f and is entitled to perform assessment work in lieu of paying the maintenance fee for the mining claims listed on this form.

ROUTINE USE: (1) Adjudication of the claimant(s) certification of waiver from paying the maintenance fee otherwise required by 30 U.S.C. 28f. (2) Disclosure may be made to appropriate Federal agencies when location is made within the agency's geographic area of responsibility. (3) Information from the record and/or the record will be transferred to the appropriate Federal, State, or local agency, or a member of the public in response to a specific request for pertinent information. (4) Information may also be provided to the Department of Justice or in a proceeding before a court or adjudicative body; or to Federal, State, local or foreign agencies when needed for enforcement of civil or criminal codes or applicable regulations concerning title rights upon the public land.

EFFECT OF NOT PROVIDING INFORMATION: Disclosure of this information is required by 30 U.S.C. 28f and 43 CFR Part 3830 for those qualified claimants wishing to take the small miner waiver allowed. Failure to supply the information required in this form to support the claimants withing to take the small miner waiver allowed. Failure to supply the information required in this form to support the claimants certification of waiver from payment of the otherwise required maintenance fees will result in the waiver being disallowed and the mining claims subject to forfeiture by BLM under 30 U.S.C. 28i.

- 7. This form must be filed no later than September 1st for the upcoming assessment year in the BLM State Office where the mining claims or sites are recorded, or the waiver cannot be granted by the BLM. (Example: to obtain a waiver for the assessment year 2000, which begins at noon on September 1, 1999, you must qualify for and file for a waiver no later than September 1, 1999, in the proper BLM State Office).
- 8. For all mining claims which require assessment work, you must record an affidavit of labor on or before the December 30th immediately following the filing of this waiver. For all other mining claims or sites waived, you must record a notice of intent to hold on or before the December 30th immediately following the filing of this variant. following the filing of this waiver.
- Mill and tunnel sites may also be listed upon this waiver and be waived from payment of the maintenance fee. A notice of intent to hold for these sites is required to be filed by the December 30th following the filing of this waiver.

NOTICE/BURDEN HOURS STATEMENT

The Paperwork Reduction Act of 1995 requires us to inform you that:

This information is being collected to allow the BLM to determine if you qualify for a waiver from the payment of \$100 per mining claim or site maintenance fee established in 30 U.S.C. 28f and the implementing regulations at 43 CFR 3830. A response to this request is required in accordance with the statute to obtain your benefit.

BLM would like you to know that you do not have to respond to this, or any other, Federal agency-sponsored information collection unless it displays a currently valid OMB control number.

Public reporting burden for this form is estimated to average 8 minutes (0.133 rublic reporting burden for this form is estimated to average 8 minutes (0.133 hours) per response, including time to review instructions, gathering and maintaining data, and completing and reviewing the form. Direct comments regarding this burden estimate, or any other aspect of this form, to the U.S. Department of the Interior, Bureau of Land Management, (1004-0114) Bureau Information Collection Clearance Officer (WO-630), Mail Stop 401 LS, 1849 C St, N.W., Washington, D.C. 20240.

FOR OFFICIAL USE ONLY

UNITED STATES DEPARTMENT OF THE INTERIOR BUREAU OF LAND MANAGEMENT

FORM APPROVED OMB NO. 1004-0114 Expires: December 31, 2006

MAINTENANCE FEE WAIVER CERTIFICATION

SEE INSTRUCTIONS ON REVERSE

- 1. This small miner waiver is filed for the assessment year beginning at noon on September 1, 2014 and ending at noon on September 1, 2015 ...
- 2. The undersigned and all related parties owned ten or fewer mining claims, mill, or tunnel sites located and maintained on Federal lands in the United States of America on September 1, 2014.
- 3. The undersigned have performed the assessment work required by law for each mining claim listed prior to filing this waiver and understand that by filing this form; an affidavit of assessment work must be recorded by the December 30th following the filing of this waiver.
- 4. The understand understand that if the assessment work obligation has not yet come due under 30 U.S.C. 28 (for those claims in their first assessment year only); a notice of intent to hold reciting this condition **must** be recorded by the December 30th following the filing of this waiver.
- 5. The undersigned understand that mill and tunnel sites may also be listed upon this waiver and be waived from payment of the maintenance fee; and that a notice of intent to hold for these sites is required to be recorded by the December 30th immediately following the filing of this waiver.
- 6. The undersigned understand and acknowledge that pursuant to 43 U.S.C. 1212 and 18 U.S.C. 1001; the filing or recording of a false, fictitious, or fraudulent document with the Bureau of Land Management may result in a fine of up to \$250,000, a prison term not to exceed five years, or both.

7. The mining claims, mill or tunnel sites for which this waiver from payment of the maintenance fees is requested are:

1. CRAZY 8#1-2-3-4 2. 3. 4. 5. 6. 7. 8. 9.	
3. 4. 5. 6. 7. 8.	OENIX, ARIZONA
4. 5. 6. 7. 8.	OENIX, ARIZONA
5. 6. 7. 8.	OENIX, ARIZONA
6. 7. 8.	OENIX, ARIZONA
7. 8.	OENIX, ARIZONA
8.	X. ARIZONA
9.	
10.	
The owner(s) (claimants) of the above mining claims and sites are:	
S. A. MUELLER	Show a mueller,
(Owner's Name - Please Print) P.O. BOX 11468 2041	(Owner's Signature)
Chino Valley (Street or P.O. Box) 86323 PRESCOTT ARIZONA 86323	
(City) (State) (Zip Code)	
P. L. HECK	Patricia fun Vick
(Owner's Name - Please Print) P.O. BOTHERS 350/ N Lynn Dr. (Street or P.O. Box)	(Qwner's Signature)
PRESCOTT ValleyARIZONA	ří o 🐤
(City) (State) (Zip Code)	NIX, -
_B. T. TIMM	Bur T B
(Owner's Name - Please Print) P.O. BOX 11468	(Owner's Signa(ure)
(Street or P.O. Box)	S S
PRESCOTTARIZONA86304(City)(State)(Zip Code)	
(City) (State) (Zip Code) (Continued on page 2)	

			•
	Justin L. T.		
(Owner's Name - Please Print)	(Owned	er's Signature)	-
	PRESCOTT	ARIZONA	86304
P.O. BOX 11468 (Street or P.O. Box)	(City)	(State)	(Zip Code)
in the Diana Drint)	(Own	er's Signature)	
(Owner's Name - Please Print)	·		
	(City)	(State)	(Zip Code)
(Street or P.O. Box)			
(Owner's Name - Please Print)	(Own	er's Signature)	
			Zip Code)
(Street or P.O. Box)	(City)	><(State)	
		AR F	
(Que de Monte Disease Print)	(Owr	ner's Signature)	<u></u>
(Owner's Name - Please Print)		ON 2:	
(Street or P.O. Box)	(City)	(State	(Zip Code)
(Street of F.O. Box)			
 2. The claimant(s) must fill in the dates in paragraph 1 for the beginning and cnding of the assessment year for which this waiver is sought. 3. The claimant(s) must fill in the date in paragraph 2 for the beginning of the assessment year for which this waiver is sought. 4. All claim and site names and Bureau of Land Management (BLM) serial numbers must be listed for the mining claims, mill sites, and tunnel sites for which the waiver is sought. 5. All owners of the mining claims, mill sites, and tunnel sites and their addresses must be given. 6. This waiver form must be signed by all the claimants or their designated agent, signed by all of the claimants with proper address given, must be submitted with this waiver. 8. The Privacy Act of 1974, as amended, and the regulation in 43 CFR 2.48(d) provide that you be furnished the following information in connection with the information required by this certification of waiver from rental fees. AUTHORITY: 30 U.S.C. 28-28k; 43 U.S.C. 1201, 1457, 1740, and 1744; and 43 CFR 3830. PRINCIPLE PURPOSE: This information is to be used to verify that the owner(s) (claimants) of a mining claim has complied with 30 U.S.C. 28f and is entitled to perform assessment work in lieu of paying the maintenance fee for the mining claim list of paying the maintenance fee otherwise required by 30 U.S.C. 28f. (2) Disclosure may be made to appropriate Federal agencies when location is made within the agency's geographic area of responsibility. (3) Information from the record and/or the expression of the appropriate Federal, State, or local agency, or a member of the public in response to a specific request for pertinent information. (4) Information may also be provided to the Department of Justice or in a proceeding before a court or adjudicative body; or to Federal, State, local or foreign agencies when neceled for enforcement of civil or criminal codes or apublic be regulations concerning title rights upon the	The Paperwork Reduction Act of This information is being collect for a waiver from the payment o established in 30 US.C. 28f and response to this request is requir benefit. BLM would like you to know tha Federal agency-sponsored inform OMB control number. Public reporting burden for this hours) per response, includin maintaining data, and complet regarding this burden estimate, Department of the Interior, Bu Information Collection Clearance St, N.W., Washington, D.C. 20240.	require assessment we e the December 30th in other mining claims o old on or before the De iver. o be listed upon this we fee. A notice of inten cember 30th following to 1995 requires us to infor ed to allow the BLM to f \$100 per mining clai the implementing regul ed in accordance with t you do not have to re- ation collection unless i is form is estimated to g time to review ins- ing and reviewing the	ork, you must record ar nmediately following the r sites waived, you musi cember 30th immediately aiver and be waived from t to hold for these sites i the filing of this waiver. m you that: o determine if you qualiff m or site maintenance fe ations at 43 CFR 3830. A the statute to obtain you spond to this, or any othe t displays a currently vali average 8 minutes (0.13 form. Direct commen of this form, to the U.3 nent, (1004-0114) Bures ail Stop 401 LS, 1849 C
EFFECT OF NOT PROVIDING INFORMATION: Disclosure of this information is required by 30 U.S.C. 28f and 43 CFR Part 3830 for those qualified claimants wishing to take the small miner waiver allowed. Failure to supply the information required in this form to support the claimants certification of waiver from payment of the otherwise required maintenance fees will result in the waiver being disallowed and the mining claims subject to forfeiture by BLM under 30			
U.S.C. 28i.			

UNITED STATES DEPARTMENT OF THE INTERIOR BUREAU OF LAND MANAGEMENT

FORM APPROVED OMB NO. 1004-0114 Expires: December 31, 2006

MAINTENANCE FEE WAIVER CERTIFICATION SEE INSTRUCTIONS ON REVERSE

- 1. This small miner waiver is filed for the assessment year beginning at noon on September 1, 2014, and ending at noon on September 1, 2015.
- 2. The undersigned and all related parties owned ten or fewer mining claims, mill, or tunnel sites located and maintained on Federal lands in the United States of America on September 1, 2014.
- 3. The undersigned have performed the assessment work required by law for each mining claim listed prior to filing this waiver and understand that by filing this form; an affidavit of assessment work must be recorded by the December 30th following the filing of this waiver.
- 4. The undersigned understand that if the assessment work obligation has not yet come due under 30 U.S.C. 28 (for those claims in their first assessment year only); a notice of intent to hold reciting this condition must be recorded by the December 30th following the filing of this waiver.
- 5. The undersigned understand that mill and tunnel sites may also be listed upon this waiver and be waived from payment of the maintenance fee; and that a notice of intent to hold for these sites is required to be recorded by the December 30th immediately following the filing of this waiver.
- 6. The understand and acknowledge that pursuant to 43 U.S.C. 1212 and 18 U.S.C. 1001; the filing or recording of a false, fictitious, or fraudulent document with the Bureau of Land Management may result in a fine of up to \$250,000, a prison term not to exceed five years, or both.

7. The mining claims, mill or tunnel sites for which this waiver from payment of the maintenance fees is requested are:

1. J & B MINING CLAIM AMC 335414 2. 3. 3.	CLAIM OR SITE NAME			BLM RECORDATION SERIAL NUMBER
2. 3. 4. 5. 6. 7. 8. 9. 10. 10. 10. 10. 10. 10. 10. 10	1. J & B MINING CLAIN	M		
4.	2.			
5. 3 6. 3 7. 3 8. 3 9. 3 10. 3 The owner(s) (claimants) of the above mining claims and sites are: 3 B. Timm 3 (Owner's Name - Please Print) 3 P.O. BOX 11468 3 (City) (State) (City) (State) (Owner's Name - Please Print) 3 P.O. BOX 11468 3 (Owner's Name - Please Print) 3 (Owner's Signature) 4 (City) $(State)$ (City) $(State)$ (Owner's Signature) 4 (Owner's Signature) 4 (Owner's Signature) 4 (Owner's Signature) $(0$ (Street or P.O. Box) 4 (Street or P.O. Box) 4 (Street or P.O. Box) 4	3.			
5. 6. 7. 7. × 1 8. > 1 9. 10. × 1 The owner(s) (claimants) of the above mining claims and sites are: 0. × 1 B. Timm (Owner's Name - Please Print) Ø. Ø. Ø. P.O. BOX 11468 (Owner's Signature) Ø. Ø. Ø. Jim McKee (Owner's Name - Please Print) Ø. Ø. Ø. Jim McKee (Owner's Name - Please Print) Ø. Ø. Ø. Jim McKee (Owner's Name - Please Print) Ø. Ø. Ø. Jim McKee (Owner's Name - Please Print) Ø. Ø. Ø. Street or P.O. Box) (Owner's Signature) Ø. Ø. Ø.	4.			
6. 7. 8. 9. 10. The owner(s) (claimants) of the above mining claims and sites are: B. Timm (Owner's Name - Please Print) P.O. BOX 11468 (Street or P.O. Box) Prescott (City) (State) (Street or P.O. Box) Prescott (Owner's Name - Please Print) P.O. BOX 11468 (City) (State) (Street or P.O. Box) (Street or P.O. Box)	5.			
7. A A A 8. P P P 9. P P P 10. P P P B. Timm (Owner's Name - Please Print) P P P.O. BOX 11468 (Owner's Signature) P P Jim McKee (Owner's Name - Please Print) P P Jim McKee (Owner's Name - Please Print) P P (Street or P.O. Box) P P P Jim McKee (Owner's Signature) P P (Owner's Signature) P P P (Street or P.O. Box) P P P (Street or P	6.			C
8. 9. 9. 10. 10. 20. B. Timm 00 mer's Name - Please Print) P.O. BOX 11468 (Owner's Signature) Prescott Arizona (City) (State) (City) (State) (Owner's Name - Please Print) P.O. BOX 11468 (Owner's Name - Please Print) (City) (State) (State) (Zip Code) Jim McKee (Owner's Signature) (Owner's Name - Please Print) Jim McKee (Owner's Name - Please Print) Jim McKee (Owner's Signature) (Owner's Signature)	7.			the second se
9. 10. 10. The owner(s) (claimants) of the above mining claims and sites are: B. Timm (Owner's Name - Please Print) P.O. BOX 11468 (Street or P.O. Box) Prescott (City) (State) (State) (City) P.O. BOX 11468 (City) (State) (State) (City) (State) (State) (City) (State) (City) (State) (City) (State) (City) (State) (City) (State) (Sta	8.			
10. Image: Street or P.O. Box) Prescott Arizona (City) (Street or P.O. Box) Jim McKee (Owner's Name - Please Print) (Owner's Name - Please Print) Jim McKee (Owner's Name - Please Print) (Owner's Signature) Jim McKee (Owner's Name - Please Print) (Owner's Name - Please Print) (Owner's Signature) (Street or P.O. Box) (Owner's Signature)	9.			
The owner(s) (claimants) of the above mining claims and sites are: B. Timm (Owner's Name - Please Print) P.O. BOX 11468 (Street or P.O. Box) Prescott (City) (State) (State) (State) (Owner's Name - Please Print) P.O. BOX 11468 (Owner's Name - Please Print) (Owner's Signature)	10.	· · · · · · · · · · · · · · · · · · ·	·	
B. Timm (Owner's Name - Please Print) P.O. BOX 11468 (Street or P.O. Box) Prescott (City) (State) (State) (City) (State) (State) (Owner's Signature) (Owner's Signature) (Owner's Signature) (Owner's Signature) (Owner's Signature) (Owner's Signature)	The owner(s) (claimants) of	the above mining claim	s and sites are	<u></u>
(Owner's Name - Please Print) P.O. BOX 11468 (Street or P.O. Box) Prescott (City) (State) (State) (City) P.O. BOX 11468 (City) (State) (State) (City) (State) (Zip Code) (Owner's Signature) (Owner's Signature) (Owner's Signature) (Owner's Signature)				B
P.O. BOX 11468 (Street or P.O. Box) Prescott (City) (State) (State) (Zip Code) Jim McKee (Owner's Name - Please Print) P.O. BOX 11468 (Owner's Name - Please Print) (Owner's Signature)	(Owner	's Name - Please Print	\	
(Street or P.O. Box) Prescott (City) (State) (Zip Code) Jim McKee (Owner's Name - Please Print) P.O. BOX 11468 (Street or P.O. Box) (Street or P.O. Box)			,	/ (Owner's Signature)
(City) (State) (Zip Code) Jim McKee (Owner's Name - Please Print) (Owner's Signature) P.O. BOX 11468 11781 (Street or P.O. Box)	(S	treet or P.O. Box)		
Jim McKee (Owner's Name - Please Print) P.O. BOX 11468 11781 (Street or P.O. Box)				
(Owner's Name - Please Print) P.O. BOX 11468 11781 (Owner's Signature) (Street or P.O. Box)	(City)	(State)	(Zip Code)	· · · · · · · · · · · · · · · · · · ·
(Owner's Name - Please Print) P.O. BOX 11468 11781 (Owner's Signature) (Street or P.O. Box)	T 16 17			9. m.L
P.O. BOX 11468 11791 (Street or P.O. Box)	Jim McKee (Owner	S Name - Please Print		II CROE
(Street or P.O. Box)		•		(Owner's Signature)
Prescott Arizona 86304 (City) (State) (Zip Code) (Owner's Name - Please Print) (Owner's Signature) (Owner's Signature) (Owner's Signature) (Street or P.O. Box) (Zip Code) (City) (State) (Zip Code)	P.O. BOX PHON / / /	treet or P.O. Box)		
(City) (State) (Zip Code) (Owner's Name - Please Print) (Owner's Signature) (Owner's Signature) (Owner's Signature) (Street or P.O. Box) (Owner's Signature) (City) (State) (City) (State) (Zip Code) (Zip Code)		•	86304	
(Owner's Name - Please Print) (Owner's Signature) (Street or P.O. Box) (City) (State) (Zip Code)	(City)			
(Owner's Name - Please Print) (Owner's Signature) (Street or P.O. Box) Image: City) (City) (State)				
(Owner's Signature) (Street or P.O. Box) (City) (State) (Zip Code) (Owner's Signature)	(Aumad	a Name Diagon Datat		
(Street or P.O. Box)	(Owner	s wane - riease r mit)		(Owner's Signature)
(City) (State) (Zip Code)	(St	reet or P.O. Box)		
	(City)	(Stata)	(7:= 0 - 4-)	NON SEF
(Continued on page 2)	(Continued on page 2)	(State)	(Lip Code)	<u> </u>

				· • • •
			<u></u>	
(Owner's Name - Please Print)	(Owner's S	ignature)		
	(City)	(State	:)	(Zip Code)
(Street or P.O. Box)				
	(Owner's S	Signature)		
(Owner's Name - Please Print)				
(Street or P.O. Box)	(City)	(State		Zip Code)
		õ	0	22 19 -
Disco Dist	(Owner's S	Signaturo)		്ന
(Owner's Name - Please Print)		X. 2		<u>, 17 n</u>
(Street or P.O. Box)	(City)	_(Stat	e) 	(Zip Code)
(,,,,,,,,,,,,,,,,,,,,,,,,,,,,,,,,,,,,,,		ZON	2	
(Owner's Name - Please Print)	(Owner's	Signature)	сл U	0
(Owned S realing - From Friday)			σ-	
(Street or P.O. Box)	(City)	(Stat	te)	(Zip Code)
INSTRU	CTIONS 7. This form must be filed no late	-		. C
 CFR Part 3830). 2. The claimant(s) must fill in the dates in paragraph 1 for the beginning and ending of the assessment year for which this waiver is sought. 3. The claimant(s) must fill in the date in paragraph 2 for the beginning of the assessment year for which this waiver is sought. 4. All claim and site names and Bureau of Land Management (BLM) serial numbers must be listed for the mining claims, mill sites, and tunnel sites for which the waiver is sought. 5. All owners of the mining claims, mill sites, and tunnel sites and their addresses must be given. 6. This waiver form must be signed by all the claimants or their designated agent, in original form. If an agent is designated, a notarized designation of agent, signed by all of the claimants with proper address given, must be submitted with this waiver. 	 recorded, or the waiver cannot be g waiver for the assessment year 200 1999, you must qualify for and fi 1999, in the proper BLM State Office 8. For all mining claims which requaffidavit of labor on or before the filing of this waiver. For all other record a notice of intent to hold or following the filing of this waiver. 9. Mill and tunnel sites may also be payment of the maintenance fee. required to be filed by the Decemb 	ire assessmer December 30 r mining clair or before the listed upon th	nt work, oth imme ns or situ e Decem is waive	you must record an diately following the es waived, you must ber 30th immediately r and be waived from bold for these sites is
	HOURS STATEMENT The Paperwork Reduction Act of 1995	requires us to	inform y	ou that:
The Privacy Act of 1974, as amended, and the regulation in 43 CFR 2.48(d) provide that you be furnished the following information in connection with the information required by this certification of waiver from rental fees. AUTHORITY: 30 U.S.C. 28-28k; 43 U.S.C. 1201, 1457, 1740, and 1744; and 43 CFR 3830.	This information is being collected to for a waiver from the payment of \$10 established in 30 U.S.C. 28f and the in response to this request is required in benefit.	allow the BL 0 per mining aplementing r accordance v	claim of egulation with the	r site maintenance fee is at 43 CFR 3830. A statute to obtain your
PRINCIPLE PURPOSE: This information is to be used to verify that the owner(s) (claimants) of a mining claim has complied with 30 U.S.C. 28f and is entitled to perform assessment work in lieu of paying the maintenance fee for the mining claims listed on this form.	BLM would like you to know that you Federal agency-sponsored information OMB control number. Public reporting burden for this form	is astimated	i to aver	age 8 minutes (0.133
ROUTINE USE: (1)Adjudication of the claimant(s) certification of waiver from paying the maintenance fee otherwise required by 30 U.S.C. 28f. (2) Disclosure may be made to appropriate Federal agencies when location is made within the agency's geographic area of responsibility. (3) Information from the record and/or the record will be transferred to the appropriate Federal, State, or local agency, or a member of the public in response to a specific request for pertinent information. (4) Information may also be provided to the Department of Justice or in a	hours) per response, including thin maintaining data, and completing an regarding this burden estimate, or a Department of the Interior, Bureau Information Collection Clearance Offi St., N.W., Washington, D.C. 20240.	nd reviewing any other asp of Land Man cer (WO-630)	the form bect of the agement Mail S	m. Direct comments his form, to the U.S.
proceeding before a court of autotative outpy of covid or criminal codes or applicable regulations concerning title rights upon the public land. EFFECT OF NOT PROVIDING INFORMATION: Disclosure of this information is required by 30 U.S.C. 28f and 43 CFR Part 3830 for those qualified claimants wishing to take the small miner waiver allowed. Failure to supply the information required in this form to support the claimants certification of waiver from payment of the otherwise required maintenance fees will result in the waiver being disallowed and the mining claims subject to forfeiture by BLM under 30 U.S.C. 28i.	FOR OFFIC			
			(F	Form 3830-2, page 2)

United States Department of the Interior	
Bureau of Land Management	
LANDS/RECREATION & PLANNING	
ONE N CENTRAL AVE	
PHOENIX, AZ 85004 -2203	
Phone: 602-417-9200	

1111

Receipt

No:

3141115

Transaction #: 3233249 Date of Transaction: 10/02/2014

CUSTOMER:

BRYAN T TIMM PO BOX 11468 PRESCOTT,AZ 86304-1468 US

LINE #	QTY	DESCRIPTION	REMARKS	UNIT PRICE	TOTAL
1	1.00	NOT NEW-UNADJUD,ONE AUTH NO. ONLY / MINING CLAIM MONEY RECEIVED	MAINT FEE PYMNT (1) 2015	- n/a -	155.00
			ΤΟΤΑ	AL:	\$155.00

		PAYMENT INFORMATION		
1	AMOUNT:	155.00	POSTMARKED:	09/30/2014
	TYPE:	CHECK	RECEIVED:	10/01/2014
	CHECK NO:	1542		
		TIMM, BRYAN 711 DELANO AVE PRESCOTT AZ 86301 US		

REMARKS

This receipt was generated by the automated BLM Collections and Billing System and is a paper representation of a portion of the official electronic record contained therein.

http://ilmnirm0ap301/cgibin/cbsp/zorder_search?screen_mode=RECEIPT

Decided to pay 2015 MA ble B. Albright might not be able to sign waiver win 3 months due to out of town EIPT 10/15/2014 RZ 10/3 2014

form 3830-2	
October 2013)	

12371-224]
UNITED STATES	1

DEPARTMENT OF THE INTERIOR BUREAU OF LAND MANAGEMENT

MAINTENANCE FEE WAIVER CERTIFICATION

356822 FORM APPROVED OMB NO. 1004-0114 Expires: October 31, 2016

Uh

335414

SEE INSTRUCTIONS ON PAGE 2

1. This small miner waiver is filed for the assessment year beginning on September 1, 2014 and ending on September 1, 2015

2. The undersigned and all related parties owned ten or fewer mining claims, mill, or tunnel sites located and maintained on Federal lands in the United States of America on September 1, 2014 .

The undersigned have performed the assessment work required by law for each mining claim listed prior to filing this waiver and understand that by filing this form, the undersigned must file an affidavit of assessment work with the Bureau of Land Management (BLM) by the December 30th following the filing of this waiver.
 The undersigned understand that if the assessment work obligation has not yet come due under 30 U.S.C. 28 (for those claims in their first assessment year only),

a notice of intent to hold reciting this condition must be recorded by the December 30th following the filing of this waiver.
5. The undersigned understand that mill and tunnel sites may also be listed on this waiver and be waived from payment of the maintenance fee, and that a notice of

5. The undersigned understand that mill and tunnel sites may also be listed on this waiver and be waived from payment of the maintenance fee, and that a notice of intent to hold for these sites is required to be filed with the BLM by the December 30th following the filing of this waiver.

 The undersigned understand and acknowledge that pursuant to 43 U.S.C. 1212 and 18 U.S.C. 1001, the filing or recording of a false, fictitious, or fraudulent document with the BLM may result in a fine of up to \$250,000, a prison term not to exceed five years, or both.

7. The mining claims, mill or tunnel sites for which this waiver from payment of the maintenance fees is requested are:

CLAIM OR SITE NAME	BLM RECORDATION SERIAL NUMBER
1. J & B MINING CLAIM	✓ AMC 335414 → \O ~
2.	
3.	
4.	P 20
5.	
6.	AUG AR
7.	25 STE
8.	R T
9.	0.0
10.	

The owner(s) (claimants) of the above mining claims and sites are:

B. Timm	904		k			
	(Owner's Name - Please Print)		Jorque	(Owner's Signat	ure)	
P. O. BOX 11468	T X		PRESCOTT		AZ	86304
	(Owner's Mailing Address)		(City)		(State)	(Zip Code)
Jim McKee	7 V		Jim	M Apa		
	(Owner's Name - Please Print)			(Owner's Signat	ure)	
P. O. BOX 11468			PRESCOTT		AZ	86304
	(Owner's Mailing Address)		(City)		(State)	(Zip Code)
	(Owner's Mailing Address)		(City)	(Owner's Signat	(State)	(Zip Code)
	(Owner's Name - Please Print)		BA	(Owner's Signat	ure)	
	(Owner's Mailing Address)	- Her	(City)		(State)	(Zip Code)
Continued on page 2)4	SEP 1 2 2014		LALE	Uplater	ald	claims e
. to	BY: 112	(warver	RS	9/17/12

(Owner's Name - Please Print)	(Owner's Signature)		
(Owner's Mailing Address)	(City)	(State)	(Zip Code)
(Owner's Name - Please Print)	(Own	ner's Signature)	
(Owner's Mailing Address)	(City)	(State)	(Zip Code)
(Owner's Name - Please Print)	(Own	ner's Signature)	
(Owner's Mailing Address)	(City)	(State)	(Zip Code)
(Owner's Name - Please Print)	(Own	ner's Signature)	
(Owner's Mailing Address)	(City)	(State)	(Zip Code)
3 U.S.C. 1001 and 43 U.S.C. 1212 make it a crime for any person knowin lse, fictitious or fraudulent statements or representations as to any matter		ment or agency of the	United States a
INSTI This certification is made under the provisions of 43 U.S.C. § 1744 and 30 The claimant(s) must fill in the dates in paragraph 1 for the beginning and The claimant(s) must fill in the date in paragraph 2 for the beginning of the All claim and site names and BLM serial numbers must be listed for the r All owners of the mining claims, mill sites, and tunnel sites and their addr This waiver form must be signed by all the claimants or their designated a court of the all of the algorithm with proper address given, must be signed by	I ending of the assessment year for whi ne assessment year for which this waive nining claims, mill sites, and tunnel sit	ch this waiver is sough er is sought. es forwhich e waiver	t. is sought.

- 7. This form must be filed no later than September 1st for the upcoming assessment year in the BLM State Office where the mining claims or sites are recorded, or the waiver cannot be granted by the BLM. (Example: To obtain a waiver for the assessment year 2012, which begins on September 1, 2011, you must qualify for and file for a waiver no later than September 1, 2011, in the proper BLM State Office.)
- 8. For all mining claims which require assessment work, you must record an affidavit of labor on or before the December 30th immediately following the filing of this waiver. For all other mining claims or sites waived, you must record a notice of intent to hold on or before the December 30th immediately following the filing of this waiver.
- following the filing of this waiver. 9. Mill and tunnel sites may also be listed on this waiver and be waived from payment of the maintenance fee. A notice of intent to hold for these sites is required to be filed by the December 30th following the filing of this waiver.

(Continued	on	page	3)
------------	----	------	---	---

(Form 3830-2, page 2)

FOR OFFICIAL USE ONLY

UNITED STATES DEPARTMENT OF THE INTERIOR BUREAU OF LAND MANAGEMENT

MAINTENANCE FEE WAIVER CERTIFICATION

SEE INSTRUCTIONS ON REVERSE

- 1. This small miner waiver is filed for the assessment year beginning at noon on September 1, 2014 and ending at noon on September 1, 2015.
- The undersigned and all related parties owned ten or fewer mining claims, mill, or tunnel sites located and maintained on Federal lands in the United States of America on September 1, <u>2014</u>.
- 3. The undersigned have performed the assessment work **required by law** for each mining claim listed **prior to filing this waiver** and understand that by filing this form; an affidavit of assessment work **must** be recorded by the December 30th following the filing of this waiver.
- 4. The undersigned understand that if the assessment work obligation has not yet come due under 30 U.S.C. 28 (for those claims in their first assessment year only); a notice of intent to hold reciting this condition **must** be recorded by the December 30th following the filing of this waiver.
- 5. The undersigned understand that mill and tunnel sites may also be listed upon this waiver and be waived from payment of the maintenance fee; and that a notice of intent to hold for these sites is required to be recorded by the December 30th immediately following the filing of this waiver.
- 6. The undersigned understand and acknowledge that pursuant to 43 U.S.C. 1212 and 18 U.S.C. 1001; the filing or recording of a false, fictitious, or fraudulent document with the Bureau of Land Management may result in a fine of up to \$250,000, a prison term not to exceed five years, or both.

7. The mining claims, mill or tunnel sites for which this waiver from payment of the maintenance fees is requested are:

CLAIM OR SITE NAME		BLM RECORDATION SERIAL NUMBE		
1. J & B MINING CLAIM			AMC 335414	
2.				
3.				
4.				
5.	÷ 477			
6.				
7.				
8.				
9.				
10.				
The owner(s) (claimants) of th			Buy T.T.	
(Owner	s Name - Please Print)	(Owner's Signature)	
P.O. BOX 11468	reet or P.O. Box)			
Prescott	Arizona	86304		
(City)	(State)	(Zip Code)		
Jim McKee (Owner	's Name - Please Print)	Jim Mckee (Owner's Signature)	
P.O. BOX 11468				
	treet or P.O. Box)		F73	
Prescott (City)	<u>Arizona</u> (State)	86304 (Zip Code)	PHO PHO	
e de la companya de l La companya de la comp			OENIX NUG	
(Owner's Name - Please Print))	(Owner's Signature)	
(S)	treet or P.O. Box)		PHOENIX STATE OFFICE (Owner's Signature) (Owner's Signature) (Owner's Signature)	
(City)	(State)	(Zip Code)	A IC	

(Continued on page 2)

OF THE INTERIOR AGEMENT

FORM APPROVED OMB NO. 1004-0114

Expires: December 31, 2006 235414

			1
(Owner's Name - Please Print)	(Owne	er's Signature)	
(Streat or D.O. Day)	(City)	(State)	(Zin Code)
(Street or P.O. Box)	(City)	(State)	(Zip Code)
(Owner's Name - Please Print)	(Owne	er's Signature)	· · · · · · · · · · · · · · · · · · ·
(Street or P.O. Box)	(City)	(State)	(Zip Code)
(Owner's Name - Please Print)	(Owne	er's Signature)	
(Street or P.O. Box)	(City)	(State)	(Zip Code)
(Owner's Name - Please Print)	(Own	er's Signature)	
(Street or P.O. Box)	(City)	(State)	(Zip Code)
INSTRU	CTIONS		
 This certification is made under the provisions of § 1744 of Title 43 and § 28-28k of Title 30 of the United States Code; and the regulations thereunder (43 CFR Part 3830). The claimant(s) must fill in the dates in paragraph 1 for the beginning and ending of the assessment year for which this waiver is sought. The claimant(s) must fill in the date in paragraph 2 for the beginning of the assessment year for which this waiver is sought. All claim and site names and Bureau of Land Management (BLM) serial numbers must be listed for the mining claims, mill sites, and tunnel sites for which the waiver is sought. All owners of the mining claims, mill sites, and tunnel sites and their addresses must be given. This waiver form must be signed by all the claimants or their designated agent, in original form. If an agent is designated, a notarized designation of agent, signed by all of the claimants with proper address given, must be submitted with this waiver. 	 This form must be filed no assessment year in the BLM St recorded, or the waiver cannot waiver for the assessment year 1999, you must qualify for an 1999, in the proper BLM State C For all mining claims which a affidavit of labor on or before filing of this waiver. For all c record a notice of intent to hol following the filing of this waiv Mill and tunnel sites may also payment of the maintenance for required to be filed by the Dece 	 be listed upon this waiver to be the set of th	on on September 1, er than September 1, you must record an diately following the es waived, you must ber 30th immediately and be waived from old for these sites is
NOTICE/BURDEN H	IOURS STATEMENT		
The Privacy Act of 1974, <i>as amended</i> , and the regulation in 43 CFR 2.48(d) provide that you be furnished the following information in connection with the information required by this certification of waiver from rental fees. AUTHORITY: 30 U.S.C. 28-28k; 43 U.S.C. 1201, 1457, 1740, and 1744; and 43 CFR 3830.	The Paperwork Reduction Act of 19 This information is being collected for a waiver from the payment of established in 30 U.S.C. 28f and the response to this request is required benefit.	to allow the BLM to dete \$100 per mining claim or e implementing regulation:	ermine if you qualify site maintenance fee s at 43 CFR 3830. A
PRINCIPLE PURPOSE: This information is to be used to verify that the owner(s) (claimants) of a mining claim has complied with 30 U.S.C. 28f and is entitled to perform assessment work in lieu of paying the maintenance fee for the mining claims listed on this form.	BLM would like you to know that y Federal agency-sponsored informat OMB control number.	ion collection unless it disp	plays a currently valid
ROUTINE USE: (1) Adjudication of the claimant(s) certification of waiver from paying the maintenance fee otherwise required by 30 U.S.C. 28f. (2) Disclosure may be made to appropriate Federal agencies when location is made within the agency's geographic area of responsibility. (3) Information from the record and/or the record will be transferred to the appropriate Federal, State, or local agency, or a member of the public in response to a specific request for pertinent information. (4) Information may also be provided to the Department of Justice or in a proceeding before a court or adjudicative body; or to Federal, State, local or	Public reporting burden for this f hours) per response, including maintaining data, and completing regarding this burden estimate, of Department of the Interior, Bure Information Collection Clearance O St., N.W., Washington, D.C. 20240.	time to review instruct g and reviewing the form or any other aspect of th au of Land Management,	ions, gathering and Direct comments is form, to the U.S. (1004-0114) Bureau
 EFFECT OF NOT PROVIDING INFORMATION: Disclosure of this information is required by 30 U.S.C. 28f and 43 CFR Part 3830 for those qualified claimants wishing to take the small miner waiver allowed. Failure to supply the information of the otherwise required maintenance fees will result in the waiver from payment of the otherwise required maintenance fees will result in the waiver being disallowed and the mining claims subject to forfeiture by BLM under 30 U.S.C. 28i. 	FOR OFF	FICIAL USE ONLY	

Form 383	30-2
October	2013)

UNITED STATES 1231 DEPARTMENT OF THE INTERIOR BUREAU OF LAND MANAGEMENT
MAINTENANCE FEE WAIVER CERTIFICATION

FORM APPROVED OMB NO. 1004-0114 Expires: October 31, 2016

Mh

SEE INSTRUCTIONS ON PAGE 2

1. This small miner waiver is filed for the assessment year beginning on September 1, 2014 and ending on September 1, 2015

2. The undersigned and all related parties owned ten or fewer mining claims, mill, or tunnel sites located and maintained on Federal lands in the United States of America on September 1, 2014.

3. The undersigned have performed the assessment work required by law for each mining claim listed prior to filing this waiver and understand that by filing this form, the undersigned must file an affidavit of assessment work with the Bureau of Land Management (BLM) by the December 30th following the filing of this waiver.

4.	The undersigned understand that if the assessment work obligation has not yet come due under 30 U.S.C. 28 (for those claims in their first assessment year only),
	a notice of intent to hold reciting this condition must be recorded by the December 30th following the filing of this waiver.
-	

5. The undersigned understand that mill and tunnel sites may also be listed on this waiver and be waived from payment of the maintenance fee, and that a notice of intent to hold for these sites is required to be filed with the BLM by the December 30th following the filing of this waiver.

6. The undersigned understand and acknowledge that pursuant to 43 U.S.C. 1212 and 18 U.S.C. 1001, the filing or recording of a false, fictitious, or fraudulent document with the BLM may result in a fine of up to \$250,000, a prison term not to exceed five years, or both.

7. The mining claims, mill or tunnel sites for which this waiver from payment of the maintenance fees is requested are:

CLAIM OR SITE NAME		BLM RECORDATION SERIAL NUMBER		
1. STONS HIDDE HOLE	νA	MC 356822 200	_	
2.				
3.				
4.				
5.		9		
6.		PH	BLI	
7.		HO	-12	
8.		HOEN	N	RE
9.		X. 22		Ē
10.		ART		
The owner(s) (claimants) of the above mining claims and sites are:		ZO	2 7	1
The owner(s) (elamans) of the above mining claims and sites are.		2	- 7	5
B. T. TIMM	ka		0	1
(Owner's Name - Please Print)	pzy	(Owner's Signature))	
P. O. BOX 11468	PRESCOTT		AZ	86304
(Owner's Mailing Address)	(City) (State)	(Zip Code)
B. ALBRIGHT	B. /-) lbut t		
(Owner's Name - Please Print)	V	(Owner's Signature))	
P. O. BOX 11468	PRESCOTT		AZ	86304
(Owner's Mailing Address)	(City) (State)	(Zip Code)
(Owner's Name - Please Print)		(Owner's Signature)	
(Owner's Mailing Address)	(City) ((State)	(Zip Code)
	Contract Mark	1 . 24		
(Owner's Name - Please Print)	EFE NW 28	9.23(Owner's Signature))	
(Owner's Mailing Address)	12-2014 (City		State)	(Zip Code)
(Continued on page 2)	RE			

(Owner's Name - Please Print)	(Own	ner's Signature)	
(Owner's Mailing Address)	(City)	(State)	(Zip Code)
(Owner's Name - Please Print)	(Own	ner's Signature)	
(Owner's Mailing Address)	(City)	(State)	(Zip Code)
(Owner's Name - Please Print)	(Own	ner's Signature)	
(Owner's Mailing Address)	(City)	(State)	(Zip Code)
(Owner's Name - Please Print)	(Own	ner's Signature)	
(Owner's Mailing Address)	(City)	(State)	(Zip Code)

18 U.S.C. 1001 and 43 U.S.C. 1212 make it a crime for any person knowingly and willfully to make to any department or agency of the United States any false, fictitious or fraudulent statements or representations as to any matter within its jurisdiction.

INSTRUCTIONS

- 1. This certification is made under the provisions of 43 U.S.C. § 1744 and 30 U.S.C. §28-28k and the regulations thereunder 43 CF art 3830).
- 2. The claimant(s) must fill in the dates in paragraph 1 for the beginning and ending of the assessment year for which this waiver is sought.
- 3. The claimant(s) must fill in the date in paragraph 2 for the beginning of the assessment year for which this waiver is sough
- 4. All claim and site names and BLM serial numbers must be listed for the mining claims, mill sites, and tunnel sites for which the warver is sought. Im
- 5. All owners of the mining claims, mill sites, and tunnel sites and their addresses must be given.
- 6. This waiver form must be signed by all the claimants or their designated agent, in original form. If an agent is designated anotarized designation of agent, signed by all of the claimants with proper address given, must be submitted with this waiver. m
- agent, signed by all of the claimants with proper address given, must be submitted with this waiver. recorded, or the waiver cannot be granted by the BLM. (Example: To obtain a waiver for the assessment year 2012, whic Begins September 1, 2011, you must qualify for and file for a waiver no later than September 1, 2011, in the proper BLM State Office.)
- For all mining claims which require assessment work, you must record an affidavit of labor on or before the December 30th immediately following the 8. filing of this waiver. For all other mining claims or sites waived, you must record a notice of intent to hold on or before the December 30th immediately following the filing of this waiver.
- 9. Mill and tunnel sites may also be listed on this waiver and be waived from payment of the maintenance fee. A notice of intent to hold for these sites is required to be filed by the December 30th following the filing of this waiver.

FOR OFFICIAL USE ONLY

FORM APPROVED OMB NO. 1004-0114

Expires: December 31, 2006

Form 3830-2 (January 2004)

UNITED STATES DEPARTMENT OF THE INTERIOR BUREAU OF LAND MANAGEMENT

MAINTENANCE FEE WAIVER CERTIFICATION

SEE INSTRUCTIONS ON REVERSE

- 1. This small miner waiver is filed for the assessment year beginning at noon on September 1, 2014 and ending at noon on September 1, 2015.
- 2. The undersigned and all related parties owned ten or fewer mining claims, mill, or tunnel sites located and maintained on Federal lands in the United States of America on September 1, <u>2014</u>.
- 3. The undersigned have performed the assessment work **required by law** for each mining claim listed **prior to filing this waiver** and understand that by filing this form; an affidavit of assessment work **must** be recorded by the December 30th following the filing of this waiver.
- 4. The undersigned understand that if the assessment work obligation has not yet come due under 30 U.S.C. 28 (for those claims in their first assessment year only); a notice of intent to hold reciting this condition **must** be recorded by the December 30th following the filing of this waiver.
- 5. The undersigned understand that mill and tunnel sites may also be listed upon this waiver and be waived from payment of the maintenance fee; and that a notice of intent to hold for these sites is required to be recorded by the December 30th immediately following the filing of this waiver.
- 6. The undersigned understand and acknowledge that pursuant to 43 U.S.C. 1212 and 18 U.S.C. 1001; the filing or recording of a false, fictitious, or fraudulent document with the Bureau of Land Management may result in a fine of up to \$250,000, a prison term not to exceed five years, or both.

7. The mining claims, mill or tunnel sites for which this waiver from payment of the maintenance fees is requested are:

1. STONS HIDDE HOLE AMC 356822 2. 3. 4. 5. 6. 7. 7. 8. 9. 10. 10. 10. The owner(s) (claimants) of the above mining claims and sites are: B. T. TIMM P.O. BOX 11468 (Owner's Name - Please Print) P.O. BOX 11468 (City) (Street or P.O. Box) PRESCOTT P.A. BARIZONA 86304 (City) (State)		CLAIM OR SIT	E NAME	BLM RECORDATION SERIAL NUMBER
4. 5. 6. 7. 8. 9. 10. The owner(s) (claimants) of the above mining claims and sites are: B. T. TIMM (Owner's Name - Please Print) PO. BOX 11468 (City) (State) (Zip Code) B. ALBRIGHT (Owner's Name - Please Print) PO. BOX 11468 (City) (State) (Zip Code) (Owner's Signature) PO. BOX 11468 (City) (State) (Zip Code) (Owner's Signature) (Owner's S	1. STONS HIDDE HOLE AMC 356822			AMC 356822
4. 5. 6. 7. 8. 9. 10. The owner(s) (claimants) of the above mining claims and sites are: B. T. TIMM (Owner's Name - Please Print) PO. BOX 11468 (City) (State) (Zip Code) B. ALBRIGHT (Owner's Name - Please Print) PO. BOX 11468 (City) (State) (Zip Code) (Owner's Signature) PO. BOX 11468 (City) (State) (Zip Code) (Owner's Signature) (Owner's S	2.			
5. 6. 7. 8. 9. 10. The owner(s) (claimants) of the above mining claims and sites are: B. T. TIMM (Owner's Name - Please Print) PO. BOX 11468 (Street or P.O. Box) PRESCOTT ARIZONA 86304 (City) (State) (Zip Code) B. ALBRIGHT (Owner's Name - Please Print) PO. BOX 11468 (Owner's Name - Please Print) (Owner's Signature) (Owner's Signature) (Owner	3.			
6. 7. 8. 9. 10. 11. 11. 12. 13. 14. 14. 15. 15. 15. 15. 15. 15. 15. 15. 15. 15	4.			
7. 8. 9. 10. The owner(s) (claimants) of the above mining claims and sites are:	5.			
8. 9. 10. The owner(s) (claimants) of the above mining claims and sites are: B. T. TIMM (Owner's Name - Please Print) P.O. BOX 11468 (City) (State) (Zip Code) B. ALBRIGHT (Owner's Name - Please Print) P.O. BOX 11468 (Owner's Name - Please Print) P.O. BOX 11468 (Owner's Name - Please Print) P.O. BOX 11468 (Owner's Name - Please Print) (Owner's Signature) (Owner's Signa	6.			
9. 10. The owner(s) (claimants) of the above mining claims and sites are: B.T. TIMM (Owner's Name - Please Print) P.O. BOX 11468 (Street or P.O. Box) PRESCOTT (Owner's Name - Please Print) P.O. BOX 11468 (Street or P.O. Box) PRESCOTT (Owner's Name - Please Print) (Owner's Signature) (Owner's Name - Please Print) (Owner's Signature) (Owner's	7.			
10. The owner(s) (claimants) of the above mining claims and sites are: B. T. TIMM (Owner's Name - Please Print) P.O. BOX 11468 (Owner's Signature) PRESCOTT ARIZONA 86304 (City) (State) (Zip Code) B. ALBRIGHT (Owner's Name - Please Print) (Owner's Signature) P.O. BOX 11468 (Street or P.O. Box) (Owner's Signature) PRESCOTT ARIZONA 86304 (City) (State) (Zip Code) (Owner's Name - Please Print) (Owner's Signature) (Owner's Signature) (Owner's Name - Please Print) (Owner's Signature) (Owner's Signature) (Owner's Name - Please Print) (Owner's Signature) (Owner's Signature) (Owner's Name - Please Print) (Owner's Signature) (Owner's Signature) (Street or P.O. Box) (Owner's Signature) (Owner's Signature)	8.			
The owner(s) (claimants) of the above mining claims and sites are: B. T. TIMM (Owner's Name - Please Print) P.O. BOX 11468 (Owner's Name - Please Print) PRESCOTT ARIZONA B. ALBRIGHT (Owner's Name - Please Print) (Owner's Name - Please Print) (Owner's Signature) P.O. BOX 11468 (Owner's Name - Please Print) (Owner's Name - Please Print) (Owner's Signature) PRESCOTT ARIZONA 86304 (City) (City) (Street or P.O. Box) PRESCOTT ARIZONA (City) (State) (Owner's Signature) (Owner's Signature) (Owner's Name - Please Print) (Owner's Signature) (Owner's Signature) (Owner's Signature) (Owner's Signature) (Owner's Signature) (Owner's Signature) (Owner's Signature)	9.			
B. T. TIMM (Owner's Name - Please Print) P.O. BOX 11468 (Street or P.O. Box) PRESCOTT ARIZONA (City) (State) (Owner's Name - Please Print) (Owner's Signature) P.O. BOX 11468 (Owner's Signature) (Owner's Name - Please Print) (Owner's Signature) PRESCOTT ARIZONA (City) (Street or P.O. Box) PRESCOTT ARIZONA (City) (State) (Street or P.O. Box) (Owner's Signature) (Street or P.O. Box) (Owner's Signature)	10.			
P.O. BOX 11468 (Street or P.O. Box) PRESCOTT ARIZONA 86304 (City) (State) (Zip Code) B. ALBRIGHT D. A MACHAE (Owner's Name - Please Print) (Owner's Signature) PRESCOTT ARIZONA 86304 (City) (Street or P.O. Box) PRESCOTT ARIZONA 86304 (City) (State) (Zip Code) (Owner's Name - Please Print) (Owner's Signature) O (Owner's Name - Please Print) (Owner's Signature) O (Owner's Name - Please Print) (Owner's Signature) O (Street or P.O. Box) O O O	B. T. TIMM		and sites are:	(Owner's Signature)
(Street or P.O. Box) PRESCOTT ARIZONA 86304 (City) (State) (Zip Code) B. ALBRIGHT Ø. A UAAA (Owner's Name - Please Print) (Owner's Signature) PRESCOTT ARIZONA (City) (Street or P.O. Box) PRESCOTT ARIZONA (City) (State) (Owner's Name - Please Print) (Owner's Signature) (Owner's Signature)	(Owner's Name - Please Print) P.O. BOX 11468			(
(City) (State) (Zip Code) B. ALBRIGHT (Owner's Name - Please Print) (Owner's Signature) P.O. BOX 11468 (Street or P.O. Box) PRESCOTT ARIZONA 86304 (City) (State) (Zip Code) (City) (State) (Zip Code) (Owner's Name - Please Print) (Owner's Signature) 0 (Owner's Name - Please Print) (Owner's Signature) 0 (Street or P.O. Box) (Street or P.O. Box) 0	(S	treet or P.O. Box)		
B. ALBRIGHT (Owner's Name - Please Print) P.O. BOX 11468 (Owner's Signature) (Street or P.O. Box) 86304 PRESCOTT ARIZONA (City) (State) (Owner's Name - Please Print) (Owner's Signature) (Owner's Signature) (Owner's Signature) (Owner's Signature) (Street or P.O. Box) (Street or P.O. Box)				
PRESCOTT ARIZONA 86304 (City) (State) (Zip Code) (Owner's Name - Please Print) (Owner's Signature) 7 (Street or P.O. Box) 5 7	(City)	(State)	(Zip Code)	- 4 -
PRESCOTT ARIZONA 86304 (City) (State) (Zip Code) (Owner's Name - Please Print) (Owner's Signature) 7 (Street or P.O. Box) 5 7	B. ALBRIGHT (Owner	's Name - Please Print)		(Owner's Signature)
(Street or P.O. Box)	P.O. BOX 11468	treet or P O Box)	a a far a	A S
(Street or P.O. Box)			86304	6 SZZ
(Street or P.O. Box)				
(Street or P.O. Box)				
(Street or P.O. Box)	(Owner	's Name - Please Print)		(Owner's Signature)
(City) (State) (Zip Code)	(S	treet or P.O. Box)		
	(City)	(State)	(Zip Code)	

(Continued on page 2)

(Owner's Name - Please Print)	(Own	er's Signature)	
(Street or P.O. Box)	(City)	(State)	(Zip Code)
(Owner's Name - Please Print)	(Own	er's Signature)	
(Street or P.O. Box)	(City)	(State)	(Zip Code)
(Owner's Name - Please Print)	(Own	er's Signature)	and an and a second
(Street or P.O. Box)	(City)	(State)	(Zip Code)
(Owner's Name - Please Print)	(Own	er's Signature)	
(Street or P.O. Box)	(City)	(State)	(Zip Code)
 This certification is made under the provisions of § 1744 of Title 43 and § 28-28k of Title 30 of the United States Code; and the regulations thereunder (43 CFR Part 3830). The claimant(s) must fill in the dates in paragraph 1 for the beginning and ending of the assessment year for which this waiver is sought. The claimant(s) must fill in the date in paragraph 2 for the beginning of the assessment year for which this waiver is sought. All claim and site names and Bureau of Land Management (BLM) serial numbers must be listed for the mining claims, mill sites, and tunnel sites for which the waiver is sought. All owners of the mining claims, mill sites, and tunnel sites and their addresses must be given. This waiver form must be signed by all the claimants or their designated agent, in original form. If an agent is designated, a notarized designation of agent, signed by all of the claimants with proper address given, must be submitted with this waiver. 	 This form must be filed no assessment year in the BLM St recorded, or the waiver cannot waiver for the assessment year 1999, you must qualify for an 1999, in the proper BLM State O For all mining claims which affidavit of labor on or before filing of this waiver. For all of record a notice of intent to hol following the filing of this waive Mill and tunnel sites may also payment of the maintenance for required to be filed by the Decer 	require assessment work, y the December 30th immed other mining claims or site d on or before the Decemb er. be listed upon this waiver ee. A notice of intent to h	you must record an diately following the s waived, you must er 30th immediately and be waived from old for these sites is
	HOURS STATEMENT		
The Privacy Act of 1974, <i>as amended</i> , and the regulation in 43 CFR 2.48(d) provide that you be furnished the following information in connection with the information required by this certification of waiver from rental fees. AUTHORITY: 30 U.S.C. 28-28k; 43 U.S.C. 1201, 1457, 1740, and 1744; and 43 CFR 3830.	The Paperwork Reduction Act of 19 This information is being collected for a waiver from the payment of 9 established in 30 U.S.C. 28f and the response to this request is required benefit.	to allow the BLM to dete \$100 per mining claim or implementing regulations	rmine if you qualify site maintenance fee at 43 CFR 3830. A
PRINCIPLE PURPOSE: This information is to be used to verify that the owner(s) (claimants) of a mining claim has complied with 30 U.S.C. 28f and is entitled to perform assessment work in lieu of paying the maintenance fee for the mining claims listed on this form.	BLM would like you to know that y Federal agency-sponsored informati OMB control number.	ou do not have to respond on collection unless it displ	to this, or any other, lays a currently valid
ROUTINE USE: (1) Adjudication of the claimant(s) certification of waiver from paying the maintenance fee otherwise required by 30 U.S.C. 28f. (2) Disclosure may be made to appropriate Federal agencies when location is made within the agency's geographic area of responsibility. (3) Information from the record and/or the record will be transferred to the appropriate Federal, State, or local agency, or a member of the public in response to a specific request for pertinent information. (4) Information may also be provided to the Department of Justice or in a proceeding before a court or adjudicative body; or to Federal, State, local or	Public reporting burden for this form is estimated to average 8 minu hours) per response, including time to review instructions, gath- maintaining data, and completing and reviewing the form. Direct of regarding this burden estimate, or any other aspect of this form, to Department of the Interior, Bureau of Land Management, (1004-011- Information Collection Clearance Officer (WO-630), Mail Stop 401 LS, St. N.W.Washington, DC. 20240.		ons, gathering and Direct comments s form, to the U.S. (1004-0114) Bureau
foreign agencies when needed for enforcement of civil or criminal codes or applicable regulations concerning title rights upon the public land. EFFECT OF NOT PROVIDING INFORMATION: Disclosure of this information is required by 30 U.S.C. 28f and 43 CFR Part 3830 for those qualified claimants wishing to take the small miner waiver allowed. Failure to supply the information required in this form to support the claimants certification of waiver from payment of the otherwise required maintenance fees will result in the waiver being disallowed and the mining claims subject to forfeiture by BLM under 30 U.S.C. 28i.	FOR OFF	FICIAL USE ONLY	

. , `

. . .

Form 3830-2	
(October 2013)	

UNITED STATES	232
DEPARTMENT OF THE IN'	TERIOR
BUREAU OF LAND MANAG	GEMENT

MAINTENANCE FEE WAIVER CERTIFICATION

BU

FORM APPROVED OMB NO. 1004-0114 Expires: October 31, 2016

m

SEE INSTRUCTIONS ON PAGE 2

This small miner waiver is filed for the assessment year beginning on September 1, 2014 and ending on September 1, 2015 1.

2. The undersigned and all related parties owned ten or fewer mining claims, mill, or tunnel sites located and maintained on Federal lands in the United States of America on September 1, 2014

3 The undersigned have performed the assessment work required by law for each mining claim listed prior to filing this waiver and understand that by filing this form, the undersigned must file an affidavit of assessment work with the Bureau of Land Management (BLM) by the December 30th following the filing of this waiver.

4.	The undersigned understand that if the assessment work obligation has not yet come due under 30 U.S.C. 28 (for those claims in their first assessment y	year only)
	a notice of intent to hold reciting this condition must be recorded by the December 30th following the filing of this waiver.	

5. The undersigned understand that mill and tunnel sites may also be listed on this waiver and be waived from payment of the maintenance fee, and that a notice of intent to hold for these sites is required to be filed with the BLM by the December 30th following the filing of this waiver.

6 The undersigned understand and acknowledge that pursuant to 43 U.S.C. 1212 and 18 U.S.C. 1001, the filing or recording of a false, fictitious, or fraudulent document with the BLM may result in a fine of up to \$250,000, a prison term not to exceed five years, or both.

7. The mining claims, mill or tunnel sites for which this waiver from payment of the maintenance fees is requested are:

CLAIM OR SITE NAME		BLM RECORDATION SERIAL NUMBER			
1. STONS ROOST # 1 & 2			AMC 356823 30 a		
2.					
3.					
1.					
i.					
			3		σ
					X
			0 E	AUG	> 170
0.			×	62	ECE
The owner(s) (claimants) of the above mining claims and sites are:		, AR		IVE
S. A. MUELLER	YIC NO.	Scha	una va	netle	
	(Owner's Name - Please Print)		(Owner's Sign	ature	Π
P. O. BOX 11468	TT DE	PRESCOTT		AZ	86304
	(Owner's Mailing Address)	(C	`ity)	(State)	(Zip Code)
3. Т. ТІММ	7 05	Brum		_	
	(Owner's Name - Please Print)		(Owner's Sign	ature)	
P. O. BOX 11468		PRESCOTT		AZ	86304
	(Owner's Mailing Address)	(C	`ity) 	(State)	(Zip Code)
	(Owner's Name - Please Print)		(Owner's Sign	ature)	
	(Owner's Mailing Address)	(C	ity)	(State)	(Zip Code)
			W 23.14		
	(Owner's Name - Please Print)	5 + 3 2RSL	PZ (Owner's Sign	ature)	
	(Owner's Mailing Address)		'ity)	(State)	(Zip Code)
Continued on page 2)	BY:	KE			

(Owner's Name - Please Print)	(Owr	er's Signature)	
(Owner's Mailing Address)	(City)	(State)	(Zip Code)
(Owner's Name - Please Print)	(Owr	er's Signature)	
(Owner's Mailing Address)	(City)	(State)	(Zip Code)
(Owner's Name - Please Print)	(Owr	er's Signature)	
(Owner's Mailing Address)	(City)	(State)	(Zip Code)
(Owner's Name - Please Print)	(Owr	er's Signature)	
(Owner's Mailing Address)	(City)	(State)	(Zip Code)

18 U.S.C. 1001 and 43 U.S.C. 1212 make it a crime for any person knowingly and willfully to make to any department or agency of the United States any false, fictitious or fraudulent statements or representations as to any matter within its jurisdiction.

INSTRUCTIONS

- 1. This certification is made under the provisions of 43 U.S.C. § 1744 and 30 U.S.C. §28-28k and the regulations thereunder (43 CFR Part 3830).
- 2. The claimant(s) must fill in the dates in paragraph 1 for the beginning and ending of the assessment year for which this waiver is sought.
- 3. The claimant(s) must fill in the date in paragraph 2 for the beginning of the assessment year for which this waiver is sought. E
- 4. All claim and site names and BLM serial numbers must be listed for the mining claims, mill sites, and tunnel sites for which a waiver is sought. 5. All owners of the mining claims mill sites and tunnel sites and their addresses must be site.
- 5. All owners of the mining claims, mill sites, and tunnel sites and their addresses must be given.
- 6. This waiver form must be signed by all the claimants or their designated agent, in original form. If an agent is designated, a nonarized designation of
- 7. This form must be filed no later than September 1st for the upcoming assessment year in the BLM State Office where the mining claims of sites are recorded, or the waiver cannot be granted by the BLM. (Example: To obtain a waiver for the assessment year 2012 This for the the mining claims of sites are recorded, or the waiver cannot be granted by the BLM. (Example: To obtain a waiver for the assessment year 2012, which begins on September 1, 2011, you must qualify for and file for a waiver no later than September 1, 2011, in the proper BLM State Office.) mm 20 υ
- 8. For all mining claims which require assessment work, you must record an affidavit of labor on or before the December 30th immediately following the filing of this waiver. For all other mining claims or sites waived, you must record a notice of intent to hold on or before the December 30th immediately following the filing of this waiver. -0
- 9. Mill and tunnel sites may also be listed on this waiver and be waived from payment of the maintenance fee. A notice of intent hold for these sites is required to be filed by the December 30th following the filing of this waiver.

FOR OFFICIAL USE ONLY

UNITED STATES DEPARTMENT OF THE INTERIOR BUREAU OF LAND MANAGEMENT

MAINTENANCE FEE WAIVER CERTIFICATION

SEE INSTRUCTIONS ON REVERSE

- 1. This small miner waiver is filed for the assessment year beginning at noon on September 1, 2014 and ending at noon on September 1, 2015 .
- 2. The undersigned and all related parties owned ten or fewer mining claims, mill, or tunnel sites located and maintained on Federal lands in the United States of America on September 1, 2014.
- 3. The undersigned have performed the assessment work required by law for each mining claim listed prior to filing this waiver and understand that by filing this form; an affidavit of assessment work must be recorded by the December 30th following the filing of this waiver.
- 4. The undersigned understand that if the assessment work obligation has not vet come due under 30 U.S.C. 28 (for those claims in their first assessment year only); a notice of intent to hold reciting this condition **must** be recorded by the December 30th following the filing of this waiver.
- 5. The undersigned understand that mill and tunnel sites may also be listed upon this waiver and be waived from payment of the maintenance fee; and that a notice of intent to hold for these sites is required to be recorded by the December 30th immediately following the filing of this waiver.
- 6. The undersigned understand and acknowledge that pursuant to 43 U.S.C. 1212 and 18 U.S.C. 1001; the filing or recording of a false, fictitious, or fraudulent document with the Bureau of Land Management may result in a fine of up to \$250,000, a prison term not to exceed five years, or both.

7. The mining claims, mill or tunnel sites for which this waiver from payment of the maintenance fees is requested are:

	CLAIM OR SITE	ENAME		BLM RECORDAT	TON SERIAL NUMBER
1. STONS ROOST #1 & 2		AMC 356823			
2.					
3.					
4.					
5.					
6.					
7.		and a second			
8.					
9.					
10.					
	he above mining claims a 's Name - Please Print)	nd sites are:	Shar	(Owner's Signatur	elle.
<u>P.O. BOX 11468</u> (S	treet or P.O. Box)				
PRESCOTT	ARIZONA	86304			
(City)	(State)	(Zip Code)			
B. T. TIMM (Owner P.O. BOX 11468	's Name - Please Print)		-pm	(Owner's Signatur	E CONTRA DE LA CON
(S	treet or P.O. Box)			B	2014
	ARIZONA(State)	86304 (Zip Code)		PHOENIX,	AZ STATE
(2)				AR	
(Owner	's Name - Please Print)			(Owner's Signature	
(S	treet or P.O. Box)			(Owner's Signature)	e) 2: FFCE
(City)	(State)	(Zip Code)			

(Continued on page 2)

FORM APPROVED OMB NO. 1004-0114 Expires: December 31, 2006

			· . · · · · · ·
(Owner's Name - Please Print)	(Owner's Signature)		
(Street or P.O. Box)	(City)	(State)	(Zip Code)
(Owner's Name - Please Print)	(Owner	's Signature)	s de la
(Street or P.O. Box)	(City)	(State)	(Zip Code)
(Owner's Name - Please Print)	(Owner	's Signature)	
(Street or P.O. Box)	(City)	(State)	(Zip Code)
(Owner's Name - Please Print)	(Owner	's Signature)	
(Street or P.O. Box)	(City)	(State)	(Zip Code)
 This certification is made under the provisions of § 1744 of Title 43 and § 28-28k of Title 30 of the United States Code; and the regulations thereunder (43 CFR Part 3830). The claimant(s) must fill in the dates in paragraph 1 for the beginning and ending of the assessment year for which this waiver is sought. The claimant(s) must fill in the date in paragraph 2 for the beginning of the assessment year for which this waiver is sought. All claim and site names and Bureau of Land Management (BLM) serial numbers must be listed for the mining claims, mill sites, and tunnel sites for which the waiver is sought. All owners of the mining claims, mill sites, and tunnel sites and their addresses must be given. This waiver form must be signed by all the claimants or their designated agent, in original form. If an agent is designated, a notarized designation of agent, signed by all of the claimants with proper address given, must be submitted with this waiver. 	 This form must be filed no later than September 1st for the upcc assessment year in the BLM State Office where the mining claims or sit recorded, or the waiver cannot be granted by the BLM. (Example: to ob waiver for the assessment year 2000, which begins at noon on Septem 1999, you must qualify for and file for a waiver no later than Septem 1999, in the proper BLM State Office). For all mining claims which require assessment work, you must recor affidavit of labor on or before the December 30th immediately followin filing of this waiver. For all other mining claims or sites waived, you record a notice of intent to hold on or before the December 30th immediately following the filing of this waiver. Mill and tunnel sites may also be listed upon this waiver and be waived payment of the maintenance fee. A notice of intent to hold for these s required to be filed by the December 30th following the filing of this wai 		
e Privacy Act of 1974, as amended, and the regulation in 43 CFR 2.48(d)	The Paperwork Reduction Act of 199	5 requires us to inform yo	u that:
UTHORITY: 30 U.S.C. 28-28k; 43 U.S.C. 1201, 1457, 1740, and 1744; and 43 FR 3830. RINCIPLE PURPOSE: This information is to be used to verify that the	This information is being collected t for a waiver from the payment of \$1 established in 30 U.S.C. 28f and the response to this request is required benefit.	o allow the BLM to dete 00 per mining claim or implementing regulations in accordance with the s	rmine if you qualify site maintenance fee at 43 CFR 3830. A latute to obtain your
 CINCIPLE PURPOSE: This information is to be used to verify that the vner(s) (claimants) of a mining claim has complied with 30 U.S.C. 28f and is titled to perform assessment work in lieu of paying the maintenance fee for the ining claims listed on this form. OUTINE USE: (1)Adjudication of the claimant(s) certification of waiver from ying the maintenance fee otherwise required by 30 U.S.C. 28f. (2) Disclosure ay be made to appropriate Federal agencies when location is made within the ency's geographic area of responsibility. (3) Information from the record and/or e record will be transferred to the appropriate Federal, State, or local agency, or a ember of the public in response to a specific request for pertinent information. Information may also be provided to the Department of Justice or in a occeeding before a court or adjudicative body; or to Federal, State, local or reign agencies when needed for enforcement of civil or criminal codes or 	Information Collection Clearance Officer (WO-650), Mail Stop 401 LS, 184 St., N.W., Washington, D.C. 20240.		
CFFECT OF NOT PROVIDING INFORMATION: Disclosure of this normalized by the second sec	FOR OFFI	CIAL USE ONLY	

Form 383	0-2
October .	2013)

1000/	1
UNITED STATES 233	
DEPARTMENT OF THE INTERIOR	
BUREAU OF LAND MANAGEMENT	

MAINTENANCE FEE WAIVER CERTIFICATION

FORM APPROVED OMB NO. 1004-0114 Expires: October 31, 2016

C

fr

SEE INSTRUCTIONS ON PAGE 2

1. This small miner waiver is filed for the assessment year beginning on September 1, 2014 and ending on September 1, 2015

2. The undersigned and all related parties owned ten or fewer mining claims, mill, or tunnel sites located and maintained on Federal lands in the United States of America on September 1, 2014.

The undersigned have performed the assessment work required by law for each mining claim listed prior to filing this waiver and understand that by filing this form, the undersigned must file an affidavit of assessment work with the Bureau of Land Management (BLM) by the December 30th following the filing of this waiver.
 The undersigned understand that if the assessment work obligation has not yet come due under 30 U.S.C. 28 (for those claims in their first assessment year only).

	The understand understand under non-second under second
	a notice of intent to hold reciting this condition must be recorded by the December 30th following the filing of this waiver.
5	The understand understand that mill and tunnal sites may also be listed on this waiver and be usived from normant of the maintenance fee, and that a notice of

5. The undersigned understand that mill and tunnel sites may also be listed on this waiver and be waived from payment of the maintenance fee, and that a notice of intent to hold for these sites is required to be filed with the BLM by the December 30th following the filing of this waiver.

6. The undersigned understand and acknowledge that pursuant to 43 U.S.C. 1212 and 18 U.S.C. 1001, the filing or recording of a false, fictitious, or fraudulent document with the BLM may result in a fine of up to \$250,000, a prison term not to exceed five years, or both.

7. The mining claims, mill or tunnel sites for which this waiver from payment of the maintenance fees is requested are:

CLAIM OR SITE NAME		BLM RECORDA	ATION SERIA	AL NUMBER
1. GOLDEN VENTURE # 1	\checkmark	AMC 356824	60 a	
2.				
3.				
4.				
5.				
6.				
7				
8.			7 12	8
9.			2014 PHO	3
10.			2014 AUG	RE
The owner(s) (claimants) of the above mining claims and sites are:			XN	TAR
5			ARI	THEO OT
S. A. MUELLER	Shar	on a m	wellar.	
(Owner's Name - Please Print)		(Owner's Sig	nature)	0
P. O. BOX 11468	PRESCOTT		AZO	86304
(Owner's Mailing Address)	(C	ity)	(State)	(Zip Code)
B. T. TIMM	kum			
(Owner's Name - Please Print)	109	(Owner's Sig	nature)	
P. O. BOX 11468	PRESCOTT		AZ	86304
(Owner's Mailing Address)	(C	ity)	(State)	(Zip Code)
J. L. TIMM	Qachin	X. Tinn		_
(Owner's Name - Please Print)		(Owner's Sig		
P. O. BOX 11468	PRESCOTT		AZ	86304
(Owner's Mailing Address)	(C	ity)	(State)	(Zip Code)
1	TEREN "	Nq.23-14		
(Owner's Name - Please Print)	SEP 1 2 2014 P	Q (Owner's Sign	nature)	
(Owner's Mailing Address)	R2 10	ity)	(State)	(Zip Code)
(Continued on page 2)				

(Owner's Name - Please Print)	(Owner's Signature)			
(Owner's Name - Please Print) (Owner's Mailing Address) (Owner's Name - Please Print) (Owner's Mailing Address) (Owner's Name - Please Print) (Owner's Mailing Address)	(City)	(State)	(Zip Code)	
(Owner's Name - Please Print)	(Own	er's Signature)		
(Owner's Mailing Address)	(City)	(State)	(Zip Code)	
(Owner's Name - Please Print)	(Own	er's Signature)		
(Owner's Mailing Address)	(City)	(State)	(Zip Code)	
(Owner's Name - Please Print)	(Own	er's Signature)		
(Owner's Mailing Address)	(City)	(State)	(Zip Code)	
18 U.S.C. 1001 and 43 U.S.C. 1212 make it a crime for any person knowing false, fictitious or fraudulent statements or representations as to any matter w		nent or agency of the	United States any	
INSTRU This certification is made under the provisions of 43 U.S.C. § 1744 and 30 The claimant(s) must fill in the dates in paragraph 1 for the beginning and 6 The claimant(s) must fill in the date in paragraph 2 for the beginning of the All claim and site names and BLM serial numbers must be listed for the mili- All owners of the mining claims, mill sites, and tunnel sites and their addre This waiver form must be signed by all the claimants or their designated ag agent, signed by all of the claimants with proper address given, must be sul This form must be filed no later than September 1st for the upcoming assess recorded, or the waiver cannot be granted by the BLM. (Example: To obtai you must qualify for and file for a waiver no later than September 1, 2011, For all mining claims which require assessment work, you must record an a filing of this waiver. For all other mining claims or sites waived, you must following the filing of this waiver. Mill and tunnel sites may also be listed on this waiver and be waived from required to be filed by the December 30th following the filing of this waiver	ending of the assessment year for which assessment year for which this waive ining claims, mill sites, and tunnel site asses must be given. gent, in original form. If an agent is de- binitted with this waiver. assment year in the BLM State Office w n a waiver for the assessment year 201 in the proper BLM State Office.) affidavit of labor on or before the Deco record a notice of intent to hold on or payment of the maintenance fee. A no	th this waiter is sough r is sough s for which the waiter signated, a matarized there the mining claim 12, which begins on Se ember 30th immediate before the December 3	t. is sought esignation of or sites are eptember 1, 2011, ly following the oth immediately	

FOR OFFICIAL USE ONLY

. .

UNITED STATES DEPARTMENT OF THE INTERIOR BUREAU OF LAND MANAGEMENT

MAINTENANCE FEE WAIVER CERTIFICATION

SEE INSTRUCTIONS ON REVERSE

- 1. This small miner waiver is filed for the assessment year beginning at noon on September 1, 2014 and ending at noon on September 1, 2015 .
- The undersigned and all related parties owned ten or fewer mining claims, mill, or tunnel sites located and maintained on Federal lands in the United States of America on September 1, <u>2014</u>.

FORM APPROVED OMB NO. 1004-0114

Expires: December 31, 2006

- 3. The undersigned have performed the assessment work **required by law** for each mining claim listed **prior to filing this waiver** and understand that by filing this form; an affidavit of assessment work **must** be recorded by the December 30th following the filing of this waiver.
- 4. The undersigned understand that if the assessment work obligation has not yet come due under 30 U.S.C. 28 (for those claims in their first assessment year only); a notice of intent to hold reciting this condition **must** be recorded by the December 30th following the filing of this waiver.
- 5. The undersigned understand that mill and tunnel sites may also be listed upon this waiver and be waived from payment of the maintenance fee; and that a notice of intent to hold for these sites is required to be recorded by the December 30th immediately following the filing of this waiver.
- 6. The undersigned understand and acknowledge that pursuant to 43 U.S.C. 1212 and 18 U.S.C. 1001; the filing or recording of a false, fictitious, or fraudulent document with the Bureau of Land Management may result in a fine of up to \$250,000, a prison term not to exceed five years, or both.
- 7. The mining claims, mill or tunnel sites for which this waiver from payment of the maintenance fees is requested are:

CLAIM OR SITE NAME	BLM RECORDATION SERIAL NUMBER
1. GOLDEN VENTURE # 1	AMC 356824
2.	
3.	
4.	PH 201
5.	
6.	6 I ST
7.	
8.	
9.	2: 1 DN/
10.	v m

The owner(s) (claimants) of the above mining claims and sites are:

S. A. MUELLER			Sharon a Muellu (Owner's Signature)
(Owner	s Name - Please Print)	an fa fa fa fa sa an an san an a	(Owner's Signature)
P.O. BOX 11468			
(St	reet or P.O. Box)		
PRESCOTT	ARIZONA	86304	
(City)	(State)	(Zip Code)	
			6
B. T. TIMM			Rom 1 1
(Owner	's Name - Please Print)		(Owner's Signature)
P.O. BOX 11468			
(St	reet or P.O. Box)		
PRESCOTT	ARIZONA	86304	
(City)	(State)	(Zip Code)	
			$\Lambda \sim 1 -$
J. L. TIMM			Jacki L. Timm
(Owner	's Name - Please Print)		(Owner's Signature)
P.O. BOX 11468			V
(St	reet or P.O. Box)		
PRESCOTT	ARIZONA	86304	
(City)	(State)	(Zip Code)	
(Continued on page 2)			

(Owner's Name - Please Print)	(Own	er's Signature)	
(Street or P.O. Box)	(City)	(State)	(Zip Code)
(Owner's Name - Please Print)	(Own	er's Signature)	
(Street or P.O. Box)	(City)	(State)	(Zip Code)
(Owner's Name - Please Print)	(Own	er's Signature)	
(Street or P.O. Box)	(City)	(State)	(Zip Code)
(Owner's Name - Please Print)	(Own	er's Signature)	
(Street or P.O. Box)	(City)	(State)	(Zip Code)
INSTRU	ICTIONS		
 This certification is made under the provisions of § 1744 of Title 43 and § 28-28k of Title 30 of the United States Code; and the regulations thereunder (43 CFR Part 3830). The claimant(s) must fill in the dates in paragraph 1 for the beginning and ending of the assessment year for which this waiver is sought. The claimant(s) must fill in the date in paragraph 2 for the beginning of the assessment year for which this waiver is sought. All claim and site names and Bureau of Land Management (BLM) serial numbers must be listed for the mining claims, mill sites, and tunnel sites for which the waiver is sought. All owners of the mining claims, mill sites, and tunnel sites and their addresses must be given. This waiver form must be signed by all the claimants or their designated agent, in original form. If an agent is designated, a notarized designation of agent, signed by all of the claimants with proper address given, must be submitted with this waiver. The Privacy Act of 1974, as amended, and the regulation in 43 CFR 2.48(d) provide that you be furnished the following information in connection with the information required by this certification of waiver from rental fees. AUTHORITY: 30 U.S.C. 28-28k; 43 U.S.C. 1201, 1457, 1740, and 1744; and 43 CFR 3830. PRINCIPLE PURPOSE: This information is to be used to verify that the 	The Paperwork Reduction Act of 1 This information is being collected for a waiver from the payment of established in 30 U.S.C. 28f and the response to this request is require benefit. BLM would like you to know that	require assessment work, the December 30th imme- other mining claims or site ld on or before the Decemb ver. be listed upon this waiver fee. A notice of intent to hember 30th following the fil 995 requires us to inform you d to allow the BLM to dete \$100 per mining claim or he implementing regulations d in accordance with the site you do not have to respond	you must record an diately following the swaived, you must ber 30th immediately and be waived from hold for these sites is ling of this waiver. but that: ermine if you qualify site maintenance fer s at 43 CFR 3830. A statute to obtain your
 ROUTINE FOR OSE. This information is to be used with 30 U.S.C. 28f and is entitled to perform assessment work in lieu of paying the maintenance fee for the mining claims listed on this form. ROUTINE USE: (1)Adjudication of the claimant(s) certification of waiver from paying the maintenance fee otherwise required by 30 U.S.C. 28f. (2) Disclosure may be made to appropriate Federal agencies when location is made within the agency's geographic area of responsibility. (3) Information from the record and/or the record will be transferred to the appropriate Federal, State, or local agency, or a member of the public in response to a specific request for pertinent information. (4) Information may also be provided to the Department of Justice or in a proceeding before a court or adjudicative body; or to Federal, State, local or foreign agencies when needed for enforcement of civil or criminal codes or applicable regulations concerning title rights upon the public land. EFFECT OF NOT PROVIDING INFORMATION: Disclosure of this information is required by 30 U.S.C. 28f and 43 CFR Part 3830 for those qualified claimants wishing to take the small miner waiver allowed. Failure to supply the information required in this form to support the claimants certification of waiver from payment of the otherwise required maintenance fees will result in the waiver being disallowed and the mining claims subject to forfeiture by BLM under 30 U.S.C. 28i. 	Federal agency-sponsored informat OMB control number. Public reporting burden for this hours) per response, including maintaining data, and completin regarding this burden estimate, Department of the Interior, Burd Information Collection Clearance of St., N.W., Washington, D.C. 20240.	form is estimated to avera time to review instruct or any other aspect of the	age 8 minutes (0.13) age 8 minutes (0.13) ions, gathering and . Direct comments is form, to the U.S

. . '

• '

Form 3830-2 (October 2013)	UND STATES A DEPARTMENT OF THE INT BUREAU OF LAND MANAC MAINTENANCE FEE WAIVER CE	GEMENT		FORM APPR OMB NO. 100		
	SEE INSTRUCTIONS ON		m	Expires: October 31, 2016		
	aiver is filed for the assessment year beginning or d all related parties owned ten or fewer mining cl ember 1, 2014			2015 .		
 The undersigned ha the undersigned mu The undersigned un a notice of intent to The undersigned un intent to hold for th The undersigned un document with the l 	we performed the assessment work required by la st file an affidavit of assessment work with the Bu derstand that if the assessment work obligation h hold reciting this condition must be recorded by derstand that mill and tunnel sites may also be lis ese sites is required to be filed with the BLM by t derstand and acknowledge that pursuant to 43 U. BLM may result in a fine of up to \$250,000, a pri- mill or tunnel sites for which this waiver from pa	areau of Land Management (BLM) as not yet come due under 30 U.S. the December 30th following the fi ted on this waiver and be waived f he December 30th following the fi S.C. 1212 and 18 U.S.C. 1001, the son term not to exceed five years, o	by the December 30 C. 28 (for those claim iling of this waiver. irom payment of the n ling of this waiver. filing or recording of or both. equested are:	th following the fi is in their first asso naintenance fee, a f a false, fictitious,	ling of this waiver. essment year only), nd that a notice of or fraudulent	
	CLAIM OR SITE NAME		BLM RECOR	DATION SERIA	AL NUMBER	
1. CRAZY 8 # 1 -	2 - 3 - 4	V	AMC 356825	80a		
2.						
3.						
4.						
5.						
5.						
7.						
3.					eu	
9.				0Ho	X	
10.					AZ	
The owner(s) (claimant	ts) of the above mining claims and sites are:			25 F	STATE	
S. A. MUELLER		Sharo	na.m	Alles	0	
	(Owner's Name - Please Print)	/	(Owner's S	Signature)	<u> </u>	
P. O. BOX 11468	42 - C)	PRESCOTT		AØ	86304	
	(Owner's Mailing Address)	(Cit	y)	(State)	(Zip Code)	
P. L. HECK		Qu'	lun Alerte			
	(Owner's Name - Please Print)	Januna	(Owner's S	Signature)		
P. O. BOX 11468		PRESCOTT		AZ	86304	
	(Owner's Mailing Address)	(Cit	y)	(State)	(Zip Code)	
В. Т. ТІММ		1 -				
D . 1	(Owner's Name - Please Print)	Bry	(Owner's S	lianatura)		
P. O. BOX 11468		PRESCOTT	(Owner's 3	AZ	86304	
	(Owner's Mailing Address)		y)	(State)	(Zip Code)	
J. L. TIMM	INTE	Jachin	X. IIN	m		
P. O. BOX 11468		2 2014 PRESCOTT	(Owner's S	AZ	86304	
	(Owner's Mailing Address)	Z (Cit	y)	(State)	(Zip Code)	
(Continued on page 2)		2 Nw J 9.23.14				

(Owner's Name - Please Print)	(Owner's Signature)			
(Owner's Mailing Address)	(City)	(State)	(Zip Code)	
(Owner's Name - Please Print)	(Ow	mer's Signature)		
(Owner's Mailing Address)	(City)	(State)	(Zip Code)	
(Owner's Name - Please Print)	(Ow	mer's Signature)		
(Owner's Mailing Address)	(City)	(State)	(Zip Code)	
(Owner's Name - Please Print)	(Ow	ner's Signature)		
(Owner's Mailing Address)	(City)	(State)	(Zip Code)	

false, fictitious or fraudulent statements or representations as to any matter within its jurisdiction.

INSTRUCTIONS

- 1. This certification is made under the provisions of 43 U.S.C. § 1744 and 30 U.S.C. §28-28k and the regulations thereunder (43 CFR Part 3830).
- 2. The claimant(s) must fill in the dates in paragraph 1 for the beginning and ending of the assessment year for which this waiver is sought.
- 3. The claimant(s) must fill in the date in paragraph 2 for the beginning of the assessment year for which this waiver's sought
- 4. All claim and site names and BLM serial numbers must be listed for the mining claims, mill sites, and tunnel sites for which the waiver is sought.
- 5. All owners of the mining claims, mill sites, and tunnel sites and their addresses must be given.
- 6. This waiver form must be signed by all the claimants or their designated agent, in original form. If an agent is designated, a notarized designation of agent, signed by all of the claimants with proper address given, must be submitted with this waiver.
- 7. This form must be filed no later than September 1st for the upcoming assessment year in the BLM State Office where the mining claims or sites are recorded, or the waiver cannot be granted by the BLM. (Example: To obtain a waiver for the assessment year 2012 which begins on September 1, 2011, you must qualify for and file for a waiver no later than September 1, 2011, in the proper BLM State Office.)
- For all mining claims which require assessment work, you must record an affidavit of labor on or before the December 30th immediately following the filing of this waiver. For all other mining claims or sites waived, you must record a notice of intent to hold on or before the December 30th immediately following the filing of this waiver.
- 9. Mill and tunnel sites may also be listed on this waiver and be waived from payment of the maintenance fee. A notice of intent to hold for these sites is required to be filed by the December 30th following the filing of this waiver.

FOR OFFICIAL USE ONLY

UNITED STATES DEPARTMENT OF THE INTERIOR BUREAU OF LAND MANAGEMENT

MAINTENANCE FEE WAIVER CERTIFICATION

SEE INSTRUCTIONS ON REVERSE

- 1. This small miner waiver is filed for the assessment year beginning at noon on September 1, 2014 and ending at noon on September 1, 2015 .
- 2. The undersigned and all related parties owned ten or fewer mining claims, mill, or tunnel sites located and maintained on Federal lands in the United States of America on September 1, 2014.
- 3. The undersigned have performed the assessment work required by law for each mining claim listed prior to filing this waiver and understand that by filing this form; an affidavit of assessment work must be recorded by the December 30th following the filing of this waiver.
- 4. The undersigned understand that if the assessment work obligation has not vet come due under 30 U.S.C. 28 (for those claims in their first assessment year only); a notice of intent to hold reciting this condition must be recorded by the December 30th following the filing of this waiver.
- 5. The undersigned understand that mill and tunnel sites may also be listed upon this waiver and be waived from payment of the maintenance fee; and that a notice of intent to hold for these sites is required to be recorded by the December 30th immediately following the filing of this waiver.
- 6. The understand and acknowledge that pursuant to 43 U.S.C. 1212 and 18 U.S.C. 1001; the filing or recording of a false, fictitious, or fraudulent document with the Bureau of Land Management may result in a fine of up to \$250,000, a prison term not to exceed five years, or both.

7. The mining claims, mill or tunnel sites for which this waiver from payment of the maintenance fees is requested are:

	CLAIM OR SITE	ENAME	BLM RECORDATION SERIAL NUMBER
1. CRAZY 8 # 1 - 2 - 3 - 4			AMC 356825
2.	5155		
3.			
4.			
5.			PAR
6.			
7.		an na barbard na bia yan na fiyo na kata ku na mara na	
8.			
9.			ATE OFFIC ARIZON
10.			1200 2: F
The owner(s) (claimants) of the	ne above mining claims a	and sites are:	
S. A. MUELLER			Sharon a muelle
(Owner	's Name - Please Print)		(Owner's Signature)
P.O. BOX 11468			
(St	reet or P.O. Box)		
PRESCOTT	ARIZONA	86304	그는 그는 것은 것을 하는 것을 다 같은 것을 가지 않는 것을 하는 것을 수 있다. 물건을 하는 것을 하는 것을 하는 것을 하는 것을 하는 것을 수 있는 것을 것을 수 있는 것을 수 있는 것을 수 있는 것을 것을 수 있는 것을 것을 수 있는 것을 수 있는 것을 것을 수 있는 것을 것을 것을 것을 것 같이 않는 것을 것 같이 않는 것을 것을 것 같이 않는 것 않는 것 같이 않는 것 같이 않는 것 않는 것 같이 않는 것 않는 것 같이 않는 것 않는 것 않는 것 같이 않는 것 않는 것 않는 것 같이 않는 것 않는
(City)	(State)	(Zip Code)	
			Coloring Weak
P. L. HECK	's Name - Please Print)		(Qwner's Signature)
	s runne - rieuse r rint)		(Buner s or Purate)
P.O. BOX 11468	treet or P.O. Box)		
PRESCOTT	ARIZONA	86304	
(City)	(State)	(Zip Code)	
B. T. TIMM			Burn I Tim
(Owner	's Name - Please Print)		(Owner's Signature)
P.O. BOX 11468			옷 신 집가 많은 것 같은 갑자가 다 다 있는
(S	treet or P.O. Box)		가는 것은 것은 것은 것은 것이 있는 것이 있는 것을 가지 않는 것을 가지 않는다. 같은 것은 것은 것은 것은 것은 것이 같은 것은 것이 같은 것이 같은 것이 같은 것이 같은 것이 같이 같이 있다. 것은 것은 것은 것은 것은 것은 것이
PRESCOTT	ARIZONA	86304	
(City)	(State)	(Zip Code)	

(Continued on page 2)

FORM APPROVED OMB NO. 1004-0114

Expires: December 31, 2006

		a tura quanta da fina funcia da	
J. L. TIMM	Queli h	linn	
(Owner's Name - Please Print)	(Ow	ner's Signature)	
P.O. BOX 11468	PRESCOTT	ARIZONA	86304
(Street or P.O. Box)	(City)	(State)	(Zip Code)
(Owner's Name - Please Print)	(Ow	ner's Signature)	
(Street or P.O. Box)	(City)	(State)	(Zip Code)
(Sheet of 1.0. Box)	(City)	(State)	(21) Code)
(Owner's Name - Please Print)	(Ow	ner's Signature)	
(Street or P.O. Box)	(City)	(State)	(Zip Code)
(Owner's Name - Please Print)	(Ow	ner's Signature)	an han sa mana mang mang mang mang mang mang man
(Street or P.O. Box)	(City)	(State)	(Zip Code)
INSTRU	CTIONS	**	
 This certification is made under the provisions of § 1744 of Title 43 and § 28-28k of Title 30 of the United States Code; and the regulations thereunder (43 CFR Part 3830). The claimant(s) must fill in the dates in paragraph 1 for the beginning and ending of the assessment year for which this waiver is sought. The claimant(s) must fill in the date in paragraph 2 for the beginning of the assessment year for which this waiver is sought. All claim and site names and Bureau of Land Management (BLM) serial numbers must be listed for the mining claims, mill sites, and tunnel sites for which the waiver is sought. All owners of the mining claims, mill sites, and tunnel sites and their addresses must be given. This waiver form must be signed by all the claimants or their designated agent, in original form. If an agent is designated, a notarized designation of agent, signed by all of the claimants with proper address given, must be submitted with this waiver. The Privacy Act of 1974, <i>as amended</i>, and the regulation in 43 CFR 2.48(d) provide that you be furnished the following information in connection with the information required by this certification of waiver from rental fees. AUTHORITY: 30 U.S.C. 28-28k; 43 U.S.C. 1201, 1457, 1740, and 1744; and 43 CFR 3830. PRINCIPLE PURPOSE: This information is to be used to verify that the owner(s) (claimants) of a mining claim has complied with 30 U.S.C. 28f and is entitled to perform assessment work in lieu of paying the maintenance fee for the 	 7. This form must be filed na assessment year in the BLM S recorded, or the waiver canno waiver for the assessment ye 1999, you must qualify for a 1999, in the proper BLM State 8. For all mining claims which affidavit of labor on or befor filing of this waiver. For all record a notice of intent to he following the filing of this wai 9. Mill and tunnel sites may als payment of the maintenance required to be filed by the Decord to be filed by the Decord This information is being collecter for a waiver from the payment of established in 30 U.S.C. 28f and the response to this request is required to know that Federal agency-sponsored information number. 	require assessment work, e the December 30th imme other mining claims or sit old on or before the Decem iver. o be listed upon this waiver fee. A notice of intent to cember 30th following the fin 1995 requires us to inform ye d to allow the BLM to det \$100 per mining claim or he implementing regulation ed in accordance with the syou do not have to respond	you must record an diately following the es waived, you must ber 30th immediately r and be waived from hold for these sites is ling of this waiver. ou that: ermine if you qualify site maintenance fe s at 43 CFR 3830. A statute to obtain your d to this, or any other,
 mining claims listed on this form. ROUTINE USE: (1)Adjudication of the claimant(s) certification of waiver from paying the maintenance fee otherwise required by 30 U.S.C. 28f. (2) Disclosure may be made to appropriate Federal agencies when location is made within the agency's geographic area of responsibility. (3) Information from the record and/or the record will be transferred to the appropriate Federal, State, or local agency, or a member of the public in response to a specific request for pertinent information. (4) Information may also be provided to the Department of Justice or in a proceeding before a court or adjudicative body; or to Federal, State, local or foreign agencies when needed for enforcement of civil or criminal codes or applicable regulations concerning title rights upon the public land. EFFECT OF NOT PROVIDING INFORMATION: Disclosure of this information is required by 30 U.S.C. 28f and 43 CFR Part 3830 for those qualified claimants wishing to take the small miner waiver allowed. Failure to supply the information required in this form to support the claimants certification of waiver from payment of the otherwise required maintenance fees will result in the waiver being disallowed and the mining claims subject to forfeiture by BLM under 30 U.S.C. 28i. 	Public reporting burden for this hours) per response, including maintaining data, and completin regarding this burden estimate, Department of the Interior, Bur Information Collection Clearance St, N.W., Washington, D.C. 20240.	g time to review instruct ng and reviewing the form or any other aspect of the reau of Land Management,	tions, gathering and n. Direct comments is form, to the U.S. (1004-0114) Bureau

۰,

Form 3830-2	
(October 2013)	

UNITED STATES 235
DEPARTMENT OF THE INTERIOR
BUREAU OF LAND MANAGEMENT

MAINTENANCE FEE WAIVER CERTIFICATION

FORM APPROVED OMB NO. 1004-0114 Expires: October 31, 2016

356822

On

SEE INSTRUCTIONS ON PAGE 2

1. This small miner waiver is filed for the assessment year beginning on September 1, 2014 and ending on September 1, 2015

2. The undersigned and all related parties owned ten or fewer mining claims, mill, or tunnel sites located and maintained on Federal lands in the United States of America on September 1, 2014

3.	The undersigned have performed the assessment work required by law for each mining claim listed prior to filing this waiver and understand that by filing this form,
	the undersigned must file an affidavit of assessment work with the Bureau of Land Management (BLM) by the December 30th following the filing of this waiver.

	the undersigned must me an amount of assessment work with the Dureau of Eand Management (DEM) by the December 50th following the ming of this warver.
4.	The undersigned understand that if the assessment work obligation has not yet come due under 30 U.S.C. 28 (for those claims in their first assessment year only),
	a notice of intent to hold reciting this condition must be recorded by the December 30th following the filing of this waiver.

5. The undersigned understand that mill and tunnel sites may also be listed on this waiver and be waived from payment of the maintenance fee, and that a notice of intent to hold for these sites is required to be filed with the BLM by the December 30th following the filing of this waiver.

6. The undersigned understand and acknowledge that pursuant to 43 U.S.C. 1212 and 18 U.S.C. 1001, the filing or recording of a false, fictitious, or fraudulent document with the BLM may result in a fine of up to \$250,000, a prison term not to exceed five years, or both.

7. The mining claims, mill or tunnel sites for which this waiver from payment of the maintenance fees is requested are:

	CLAIM OR SITE NAME	BLM F	RECORDATION SERIA	L NUMBER
1. THE TWINS		AMC 3568	326 40a	
2.				
3.				
4.				
5.				
6.			a H	œ
7.				
8.	Carriero a pro- manente pro- manente pro- manente pro-		HOEN	ARE
9.	Y []			
10.	01		01	AK
The owner(s) (claimar	nts) of the above mining claims and sites are:		ARIZONA	, FT
B. T. TIMM	2 TUD	Bay T.	I A to	P. In
	(Owner's Name - Please Print)	(C	wner's Signature)	
P. O. BOX 1146	8	PRESCOTT	AZ	86304
	(Owner's Mailing Address)	(City)	(State)	(Zip Code)
J. L. TIMM		Juckin C	L. Tim	
P. O. BOX 11468	(Owner's Name - Please Print) 3	PRESCOTT	wner's Signature) AZ	86304
	(Owner's Mailing Address)	(City)	(State)	(Zip Code)
	(Owner's Name - Please Print)	(C	wner's Signature)	
	(Owner's Mailing Address)	(City)	(State)	(Zip Code)
		(City) NW -23-14 RE 9-23-14 (C		
	(Owner's Name - Please Print)	RE 9-2 (C	wner's Signature)	
	(Owner's Mailing Address)	(City)	(State)	(Zip Code)
(Continued on page 2)	BY: E	annual 100 01 0		

(Owner's Name - Please Print)	(Owner's Signature)		
(Owner's Mailing Address)	(City)	(State)	(Zip Code)
(Owner's Name - Please Print)	(Own	ner's Signature)	
(Owner's Mailing Address)	(City)	(State)	(Zip Code)
(Owner's Name - Please Print)	(Own	(Owner's Signature)	
(Owner's Mailing Address)	(City)	(State)	(Zip Code)
(Owner's Name - Please Print)		(Owner's Signature)	
(Owner's Mailing Address)	(City)	(State)	(Zip Code)
8 U.S.C. 1001 and 43 U.S.C. 1212 make it a crime for any person know alse, fictitious or fraudulent statements or representations as to any mat			United States a
И	STRUCTIONS	HOE	>
This certification is made under the provisions of 43 U.S.C. § 1744 an The claimant(s) must fill in the dates in paragraph 1 for the beginning The claimant(s) must fill in the date in paragraph 2 for the beginning of All claim and site names and BLM serial numbers must be listed for the All owners of the mining claims, mill sites, and tunnel sites and their a This waiver form must be signed by all the claimants or their designat agent, signed by all of the claimants with proper address given, must be This form must be filed no later than September 1st for the upcoming recorded, or the waiver cannot be granted by the BLM. (Example: To	and ending of the assessment year for whi of the assessment year for which this waive he mining claims, mill sites, and tunnel sit addresses must be given. ted agent, in original form. If an agent is do be submitted with this waiver. assessment year in the BLM State Office v	ch this waiven is sought er is sought. es for which the waiver esign fred, a not or ized do where the mining claims	signation of

- 8. For all mining claims which require assessment work, you must record an affidavit of labor on or before the December 30th immediately following the filing of this waiver. For all other mining claims or sites waived, you must record a notice of intent to hold on or before the December 30th immediately following the filing of this waiver.
- 9. Mill and tunnel sites may also be listed on this waiver and be waived from payment of the maintenance fee. A notice of intent to hold for these sites is required to be filed by the December 30th following the filing of this waiver.

FOR OFFICIAL USE ONLY

UNITED STATES DEPARTMENT OF THE INTERIOR BUREAU OF LAND MANAGEMENT

MAINTENANCE FEE WAIVER CERTIFICATION

SEE INSTRUCTIONS ON REVERSE

- 1. This small miner waiver is filed for the assessment year beginning at noon on September 1, 2014 and ending at noon on September 1, 2015 .
- 2. The undersigned and all related parties owned ten or fewer mining claims, mill, or tunnel sites located and maintained on Federal lands in the United States of America on September 1, 2014.
- The undersigned have performed the assessment work required by law for each mining claim listed prior to filing this waiver and understand that by 3. filing this form; an affidavit of assessment work must be recorded by the December 30th following the filing of this waiver.
- 4. The undersigned understand that if the assessment work obligation has not vet come due under 30 U.S.C. 28 (for those claims in their first assessment year only); a notice of intent to hold reciting this condition must be recorded by the December 30th following the filing of this waiver.
- 5. The undersigned understand that mill and tunnel sites may also be listed upon this waiver and be waived from payment of the maintenance fee; and that a notice of intent to hold for these sites is required to be recorded by the December 30th immediately following the filing of this waiver.
- 6. The undersigned understand and acknowledge that pursuant to 43 U.S.C. 1212 and 18 U.S.C. 1001; the filing or recording of a false, fictitious, or fraudulent document with the Bureau of Land Management may result in a fine of up to \$250,000, a prison term not to exceed five years, or both.

7. The mining claims, mill or tunnel sites for which this waiver from payment of the maintenance fees is requested are:

	CLAIM OR SITE	ENAME		BLM RECORDATION SERIAL NUMBER
1. THE TWINS			1	AMC 356826
2.				
3.				
4.				
5.				
6.				PHOENIX, ARIZONA
7.				S I SEC
8.				AF
9.				
10.				NA ICE
The owner(s) (claimants) of t	he above mining claims a	and sites are:	/	N N
B. T. TIMM			Bry	1.1.m
(Owner	r's Name - Please Print)		/ /	(Owner's Signature)
P.O. BOX 11468				
(S	treet or P.O. Box)			
PRESCOTT	ARIZONA	86304		
(City)	(State)	(Zip Code)		
T T TYPE ARA			Anti	(Owner's Signature)
J. L. TIMM (Owner	r's Name - Please Print)	an a	Juchu	(Owner's Signature)
				()
<u>P.O. BOX 11468</u>	Street or P.O. Box)			
PRESCOTT	ARIZONA	86304		
(City)	(State)	(Zip Code)		
(Owner	r's Name - Please Print)			(Owner's Signature)
(S	Street or P.O. Box)			
(City)	(State)	(Zip Code)		

(Continued on page 2)

FORM APPROVED OMB NO. 1004-0114

Expires: December 31, 2006

(Owner's Name - Please Print)	(Owner's Signature)				
(Street or P.O. Box)	(City)	(State)	(Zip Code)		
(Owner's Name - Please Print)	(Own	er's Signature)			
(Street or P.O. Box)	(City)	(State)	(Zip Code)		
(Owner's Name - Please Print)	(Own	er's Signature)			
(Street or P.O. Box)	(City)	(State)	(Zip Code)		
(Owner's Name - Please Print)	(Own	er's Signature)			
(Street or P.O. Box)	(City)	(State)	(Zip Code)		
	UCTIONS				
 This certification is made under the provisions of § 1744 of Title 43 and § 28-28k of Title 30 of the United States Code; and the regulations thereunder (43 CFR Part 3830). The claimant(s) must fill in the dates in paragraph 1 for the beginning and ending of the assessment year for which this waiver is sought. The claimant(s) must fill in the date in paragraph 2 for the beginning of the assessment year for which this waiver is sought. All claim and site names and Bureau of Land Management (BLM) serial numbers must be listed for the mining claims, mill sites, and tunnel sites for which the waiver is sought. All owners of the mining claims, mill sites, and tunnel sites and their addresses must be given. This waiver form must be signed by all the claimants or their designated agent, in original form. If an agent is designated, a notarized designation of agent, signed by all of the claimants with proper address given, must be submitted with this waiver. 	 This form must be filed no assessment year in the BLM S recorded, or the waiver cannot waiver for the assessment yea 1999, you must qualify for a 1999, in the proper BLM State For all mining claims which affidavit of labor on or before filing of this waiver. For all record a notice of intent to ho following the filing of this wai Mill and tunnel sites may also payment of the maintenance of required to be filed by the Decord 	be granted by the BLM. (1 ir 2000, which begins at no nd file for a waiver no late Office). require assessment work, the December 30th imme other mining claims or site ld on or before the Decemb ver.	Example: to obtain a point on September 1, er than September 1, you must record an diately following the es waived, you must ber 30th immediately er and be waived from pold for these sites is		
NOTICE/BURDEN	HOURS STATEMENT				
The Privacy Act of 1974, <i>as amended</i> , and the regulation in 43 CFR 2.48(d) provide that you be furnished the following information in connection with the information required by this certification of waiver from rental fees. AUTHORITY: 30 U.S.C. 28-28k; 43 U.S.C. 1201, 1457, 1740, and 1744; and 43	The Paperwork Reduction Act of 1 This information is being collecte for a waiver from the payment of established in 30 U.S.C. 28f and the response to this request is required	d to allow the BLM to dete \$100 per mining claim or be implementing regulation	ermine if you qualify site maintenance fee s at 43 CFR 3830. A		
CFR 3830. PRINCIPLE PURPOSE: This information is to be used to verify that the owner(s) (claimants) of a mining claim has complied with 30 U.S.C. 28f and is entitled to perform assessment work in lieu of paying the maintenance fee for the mining claims listed on this form.	benefit. BLM would like you to know that Federal agency-sponsored informa OMB control number. Public reporting burden for this	tion collection unless it disp	plays a currently valid		
ROUTINE USE: (1)Adjudication of the claimant(s) certification of waiver from paying the maintenance fee otherwise required by 30 U.S.C. 28f. (2) Disclosure may be made to appropriate Federal agencies when location is made within the agency's geographic area of responsibility. (3) Information from the record and/or the record will be transferred to the appropriate Federal, State, or local agency, or a member of the public in response to a specific request for pertinent information. (4) Information may also be provided to the Department of Justice or in a proceeding before a court or adjudicative body; or to Federal, State, local or foreign agencies when needed for enforcement of civil or criminal codes or	hours) per response, including maintaining data, and completin regarding this burden estimate, Department of the Interior, Bur Information Collection Clearance St., N.W., Washington, D.C. 20240.	time to review instruct ag and reviewing the form or any other aspect of th eau of Land Management, Officer (WO-630), Mail St	n. Direct comments		
 EFFECT OF NOT PROVIDING INFORMATION: Disclosure of this information is required by 30 U.S.C. 28f and 43 CFR Part 3830 for those qualified claimants wishing to take the small miner waiver allowed. Failure to supply the information required in this form to support the claimants certification of waiver from payment of the otherwise required maintenance fees will result in the waiver being disallowed and the mining claims subject to forfeiture by BLM under 30 U.S.C. 28i 	FOR OF	FICIAL USE ONLY			

. . '

· · · `

Form 3830-2	
(October 2013)	

UNITED STATES DEPARTMENT OF THE INTERIOR BUREAU OF LAND MANAGEMENT

MAINTENANCE FEE WAIVER CERTIFICATION

FORM APPROVED OMB NO. 1004-0114 Expires: October 31, 2016

en

SEE INSTRUCTIONS ON PAGE 2

1. This small miner waiver is filed for the assessment year beginning on September 1, 2014 and ending on September 1, 2015

2. The undersigned and all related parties owned ten or fewer mining claims, mill, or tunnel sites located and maintained on Federal lands in the United States of America on September 1, 2014 .

The undersigned have performed the assessment work required by law for each mining claim listed prior to filing this waiver and understand that by filing this form, the undersigned must file an affidavit of assessment work with the Bureau of Land Management (BLM) by the December 30th following the filing of this waiver.
 The undersigned understand that if the assessment work obligation has not yet come due under 30 U.S. C. 28 (for those claims in their first assessment year only).

	a notice of intent to hold reciting this condition must be recorded by the December 30th following the filing of this waiver.
4.	The undersigned understand that if the assessment work obligation has not yet come due under 30 U.S.C. 28 (for those claims in their first assessment year only)

5. The undersigned understand that mill and tunnel sites may also be listed on this waiver and be waived from payment of the maintenance fee, and that a notice of intent to hold for these sites is required to be filed with the BLM by the December 30th following the filing of this waiver.

6. The undersigned understand and acknowledge that pursuant to 43 U.S.C. 1212 and 18 U.S.C. 1001, the filing or recording of a false, fictitious, or fraudulent document with the BLM may result in a fine of up to \$250,000, a prison term not to exceed five years, or both.

7. The mining claims, mill or tunnel sites for which this waiver from payment of the maintenance fees is requested are:

CLAIM OR SITE N	VAME		BLM RECORI	DATION SERIA	AL NUMBER
1. LUCKY KATHY			AMC 356827	40a	
2.					
3.					
4.					
5.					
6.					
7.				2	
8.			HO	E X	
).			E R	AUG AT	Ω Ω
10.			X.	25	-
The owner(s) (claimants) of the above mining claims and si	tes are:		ARIZ	DIEO	IVFD
B. T. TIMM		Bu	n I. (H	2: 4	
(Owner's Name - Please Print)			(Owner's Si		
P. O. BOX 11468		PRESCOTT		AZ	86304
(Owner's Mailing Address)		(0	City)	(State)	(Zip Code)
J. L. TIMM		Grad	in L-	Timm	
(Owner's Name - Please Print)			(Owner's Si		
P. O. BOX 11468		PRESCOTT		AZ	86304
(Owner's Mailing Address)		((City)	(State)	(Zip Code)
(Owner's Name - Please Print)			(Owner's Si	gnature)	
(Owner's Mailing Address)		(0	City)	(State)	(Zip Code)
(Owner's Name - Please Print)		100 mm Nu	9.23.1 (Owner's Si	gnature)	
(Owner's Mailing Address)	ST2 12	2014 (city)	(State)	(Zip Code)
(Continued on page 2)	RY RS				

(Owner's Name - Please Print)	(Owner's Signature)			
(Owner's Mailing Address)	(City)	(State)	(Zip Code)	
(Owner's Name - Please Print)	(Owr	er's Signature)		
(Owner's Mailing Address)	(City)	(State)	(Zip Code)	
(Owner's Name - Please Print)	(Owr	er's Signature)		
(Owner's Mailing Address)	(City)	(State)	(Zip Code)	
(Owner's Name - Please Print)	(Owr	er's Signature)		
(Owner's Mailing Address)	(City)	(State)	(Zip Code)	

18 U.S.C. 1001 and 43 U.S.C. 1212 make it a crime for any person knowingly and willfully to make to any department or agency of the United States any false, fictitious or fraudulent statements or representations as to any matter within its jurisdiction.

INSTRUCTIONS

- 1. This certification is made under the provisions of 43 U.S.C. § 1744 and 30 U.S.C. §28-28k and the regulations thereunder (43 CFR Part 3830).
- 2. The claimant(s) must fill in the dates in paragraph 1 for the beginning and ending of the assessment year for which mix waiver is sought.
- 3. The claimant(s) must fill in the date in paragraph 2 for the beginning of the assessment year for which this waiver is sought.
- 4. All claim and site names and BLM serial numbers must be listed for the mining claims, mill sites, and tunnel sites for which the waiver is sought.
- 5. All owners of the mining claims, mill sites, and tunnel sites and their addresses must be given.
- 5 6. This waiver form must be signed by all the claimants or their designated agent, in original form. If an agent is designated, a notarized designation of agent, signed by all of the claimants with proper address given, must be submitted with this waiver. Im S
- 7. This form must be filed no later than September 1st for the upcoming assessment year in the BLM State Office where the mining claims or sites are recorded, or the waiver cannot be granted by the BLM. (Example: To obtain a waiver for the assessment year 2012, which begins on september 1, 2011, you must qualify for and file for a waiver no later than September 1, 2011, in the proper BLM State Office.)
- 8. For all mining claims which require assessment work, you must record an affidavit of labor on or before the December 30th immediately following the filing of this waiver. For all other mining claims or sites waived, you must record a notice of intent to hold on or before the December 30th immediately following the filing of this waiver.
- 9. Mill and tunnel sites may also be listed on this waiver and be waived from payment of the maintenance fee. A notice of intent to hold for these sites is required to be filed by the December 30th following the filing of this waiver.

FOR OFFICIAL USE ONLY

ND

. . .

UNITED STATES DEPARTMENT OF THE INTERIOR BUREAU OF LAND MANAGEMENT

FORM APPROVED OMB NO. 1004-0114 Expires: December 31, 2006

- SEE INSTRUCTIONS ON REVERSE
- 1. This small miner waiver is filed for the assessment year beginning at noon on September 1, 2014 and ending at noon on September 1, 2015 .
- The undersigned and all related parties owned ten or fewer mining claims, mill, or tunnel sites located and maintained on Federal lands in the United States of America on September 1, <u>2014</u>.
- 3. The undersigned have performed the assessment work required by law for each mining claim listed prior to filing this waiver and understand that by filing this form; an affidavit of assessment work must be recorded by the December 30th following the filing of this waiver.
- 4. The undersigned understand that if the assessment work obligation has not yet come due under 30 U.S.C. 28 (for those claims in their first assessment year only); a notice of intent to hold reciting this condition **must** be recorded by the December 30th following the filing of this waiver.
- 5. The undersigned understand that mill and tunnel sites may also be listed upon this waiver and be waived from payment of the maintenance fee; and that a notice of intent to hold for these sites is required to be recorded by the December 30th immediately following the filing of this waiver.
- 6. The undersigned understand and acknowledge that pursuant to 43 U.S.C. 1212 and 18 U.S.C. 1001; the filing or recording of a false, fictitious, or fraudulent document with the Bureau of Land Management may result in a fine of up to \$250,000, a prison term not to exceed five years, or both.
- 7. The mining claims, mill or tunnel sites for which this waiver from payment of the maintenance fees is requested are:

	CLAIM OR SITE	E NAME		BLM RECORDATION SERIAL NUMBER
1. LUCKY KATHY			ll and an and an	AMC 356827
2.				
3.				
4.				
5.				HOENIX,
6.				
7.				AR T
8.				ATE OFFIC
9.				
10.				Su u
The owner(s) (claimants) of the owner(s) (Claimants) of the owner (Owner) of the owner (Owner) of the owner of the owner) of the owner of the owner of the owner of the owner of the owner) of the owner of the owner) of the owner own	the above mining claims a	and sites are:	By	(Owner's Signature)
P.O. BOX 11468	,			
(S	Street or P.O. Box)			
PRESCOTT	ARIZONA	86304		
(City)	(State)	(Zip Code)		
J. L. TIMM			Jack	(Owner's Signature)
(Owne	er's Name - Please Print)			(Owner's Signature)
P.O. BOX 11468	Street or P.O. Box)		v	
PRESCOTT	ARIZONA	86304		
(City)	(State)	(Zip Code)		
(Owne	er's Name - Please Print)			(Owner's Signature)
(5	Street or P.O. Box)			
(City)	(State)	(Zip Code)		아이는 아파 맛있는 것 못 싶는 것 않네.
(Continued on page 2)		n daga ang ang ang ang ang ang ang ang ang		

			,
(Owner's Name - Please Print)		er's Signature)	
(Streat or D.O. Dow)	(C:h)	(State)	(Zin Coda)
(Street or P.O. Box)	(City)	(State)	(Zip Code)
(Owner's Name - Please Print)	(Own	er's Signature)	
(Street or P.O. Box)	(City)	(State)	(Zip Code)
(Owner's Name - Please Print)	(Own	er's Signature)	
(Street or P.O. Box)	(City)	(State)	(Zip Code)
(Owner's Name - Please Print)	(Own	er's Signature)	
(Street or P.O. Box)	(City)	(State)	(Zip Code)
 This certification is made under the provisions of § 1744 of Title 43 and § 28-28k of Title 30 of the United States Code; and the regulations thereunder (43 CFR Part 3830). The claimant(s) must fill in the dates in paragraph 1 for the beginning and ending of the assessment year for which this waiver is sought. The claimant(s) must fill in the date in paragraph 2 for the beginning of the assessment year for which this waiver is sought. All claim and site names and Bureau of Land Management (BLM) serial numbers must be listed for the mining claims, mill sites, and tunnel sites for which the waiver is sought. All owners of the mining claims, mill sites, and tunnel sites and their addresses must be given. This waiver form must be signed by all the claimants or their designated agent, in original form. If an agent is designated, a notarized designation of agent, signed by all of the claimants with proper address given, must be 	 CTIONS 7. This form must be filed no assessment year in the BLM Strecorded, or the waiver cannot waiver for the assessment yea 1999, you must qualify for ar 1999, in the proper BLM State C 8. For all mining claims which affidavit of labor on or before filing of this waiver. For all or record a notice of intent to hol following the filing of this waive 9. Mill and tunnel sites may also payment of the maintenance for required to be filed by the Decomparent of the maintenance for the second and the second and the second and the second and the maintenance for the main	be granted by the BLM. (E r 2000, which begins at no d file for a waiver no late Diffice). require assessment work, y the December 30th immed other mining claims or site d on or before the Decemb yer. be listed upon this waiver ee. A notice of intent to h	ixample: to obtain a yon on September 1, er than September 1, you must record an diately following the swaived, you must ber 30th immediately and be waived from yold for these sites is
submitted with this waiver.	I IOURS STATEMENT		
The Privacy Act of 1974, <i>as amended</i> , and the regulation in 43 CFR 2.48(d) provide that you be furnished the following information in connection with the information required by this certification of waiver from rental fees. AUTHORITY: 30 U.S.C. 28-28k; 43 U.S.C. 1201, 1457, 1740, and 1744; and 43 CFR 3830. PRINCIPLE PURPOSE: This information is to be used to verify that the owner(s) (claimants) of a mining claim has complied with 30 U.S.C. 28f and is entitled to perform assessment work in lieu of paying the maintenance fee for the writing of the privace of the term of term	 The Paperwork Reduction Act of 19 This information is being collected for a waiver from the payment of established in 30 U.S.C. 28f and the response to this request is required benefit. BLM would like you to know that y Federal agency-sponsored information 	I to allow the BLM to dete \$100 per mining claim or e implementing regulations d in accordance with the s	ermine if you qualify site maintenance fee s at 43 CFR 3830. A tatute to obtain your to this, or any other,
 mining claims listed on this form. ROUTINE USE: (1)Adjudication of the claimant(s) certification of waiver from paying the maintenance fee otherwise required by 30 U.S.C. 28f. (2) Disclosure may be made to appropriate Federal agencies when location is made within the agency's geographic area of responsibility. (3) Information from the record and/or the record will be transferred to the appropriate Federal, State, or local agency, or a member of the public in response to a specific request for pertinent information. (4) Information may also be provided to the Department of Justice or in a proceeding before a court or adjudicative body; or to Federal, State, local or foreign agencies when needed for enforcement of civil or criminal codes or the provided to the provided by the productive body. 	Public reporting burden for this f hours) per response, including maintaining data, and completing regarding this burden estimate, o Department of the Interior, Bure Information Collection Clearance O St., N.W., Washington, D.C. 20240.	time to review instructi g and reviewing the form or any other aspect of this au of Land Management.	ions, gathering and Direct comments is form, to the U.S. (1004-0114) Bureau
applicable regulations concerning title rights upon the public land. EFFECT OF NOT PROVIDING INFORMATION: Disclosure of this information is required by 30 U.S.C. 28f and 43 CFR Part 3830 for those qualified claimants wishing to take the small miner waiver allowed. Failure to supply the information required in this form to support the claimants certification of waiver from payment of the otherwise required maintenance fees will result in the waiver being disallowed and the mining claims subject to forfeiture by BLM under 30 U.S.C. 28i.			

. • • • • • •

When Recorded Return Documer B. Timm

P.O. Box 11468

Prescott, AZ 86304

AMC356827 335414

Check here is this is a change of address.

Telephone: 928-445-1917

E-mail address:

AFFIDAVIT OF PERFORMANCE OF ANNUAL WORK

City <u>Prescott</u> County Yavapai		ZONA	2: 14	OFFICE
3. Reside at (Address) <u>P.O. Box 11468</u>	F	RIZ	σ	TEO
2. I (Name) _ Bryan Timm	Date Stamp	X, A		STA
1. State of Arizona, County of <u>Yavapai</u> ss:	BLM	OEN	AUG	AZ

State AZ Zip 86304 being duly sworn, depose and say that I am a citizen of the United States, more than eighteen years of age, and that all of the facts set forth in this affidavit, subject to the provisions and penalties of 18 U.S.C. 1001 pertaining to the filing of false, fictitious, or fraudulent statements with the United States, are true and correct according to the best of my knowledge, information and belief. 4. Owner's name and address (If not shown in Items 1-3 above).

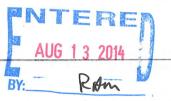
5. That I am personally acquainted with the mining claim(s). The work and improvements were made by and at the expense of the owner(s) of said claim(s). Said contiguous group of claims, listed on this document, are situated in the

Hassayampa _____ (optional) Mining District; Yavapai / Walker _____ County, Arizona.


10

11

Line No	AMC NUMBER	CLAIM/SITE NAME	COUNTY RECORDER DATA (If available)	TWP	RNG	SEC
1	356822	Stons Hidde Hole	Book 3550 - Page 479	13 N	2 W	20/21 29/28
2	356823	Stons Roost #1 & 2	Book 3429 - Page 362	13 N	2 W	20/29
3	356824	Golden Venture # 1	Book 3096 - Page 774	12.5 N	2 W	26
4	356825	Crazy 8 # 1 - 2 - 3 - 4	Book 3304 - Page 9 & 10	13 N	2 W	32/33
5	356826	The Twins	Book 2890 - Page 051	12.5 N	2 W	25/26
6	356827	Lucky Kathy	Book 2890 - Page 053	13 N	2 W	32



Form: MCF108 Revised Jan. 2006 Page 1 of 2



7		-	
8			
9			 · · · ·
10			

6. That between the dates starting at 12 o'clock noon on September 1, 20 <u>13</u> and ending at 12 o'clock noon on September 1, 20 <u>14</u> at least \$ <u>155.00</u> dollars worth of work and improvements were done and performed upon said claim(s) or upon one or more of a contiguous group of claims for the benefit of all, wholly or partly outside of a contiguous group of claims for the benefit of all, not including the location work.

7. That the following persons were employed to perform the work and improvements described herein:

B. Timm, and P. L. Heck

8. That the work and improvements performed were: Road repair & improvements, mineral exploration and

reclamation of disturbed areas.

9. Dated: 8-8-14 Signature: Bry SUBSCRIBED AND SWORN TO before me, a No	
By:	Hyan Wood Notary Public Yavapai County, Arizona My Comm. Expires 05-06-18
Bureau of Land Management Arizona State Office www.az.blm.gov	No. of Claims: $4 \times 10 = 70$ Check No.: 1540 Init. 400 Receipt No.: 3099005 For BLM Use Only

Form: MCF108 Revised Jan. 2006 Page 2 of 2

This form is available from the Arizona Department of Mines & Mineral Resources and may be reproduced

When Recorded Return Docume B. Timm

P.O. Box 11468 Prescott, AZ 86304

Check here is this is a change of address.

Telephone: 928-445-1917

E-mail address:

AFFIDAVIT OF PERFORMANCE OF ANNUAL WORK

1. State of Arizona, County of <u>Yavapai</u> ss: 2. I (Name) <u>Bryan Timm</u>	BLM Date Stamp	PHOENIX	2014 AUG	BLM AZ S
3. Reside at (Address) <u>P.O. Box 11468</u>	Stamp	(, ARIZO		CEIVED TATE OF
City Prescott County Yavapai		ANC	2:-5	F C


State AZ Zip 86304 being duly sworn, depose and say that I am a citizen of the United States, more than eighteen years of age, and that all of the facts set forth in this affidavit, subject to the provisions and penalties of 18 U.S.C. 1001 pertaining to the filing of false, fictitious, or fraudulent statements with the United States, are true and correct according to the best of my knowledge, information and belief. 4. Owner's name and address (If not shown in Items 1-3 above).

5. That I am personally acquainted with the mining claim(s). The work and improvements were made by and at the expense of the owner(s) of said claim(s). Said contiguous group of claims, listed on this document, are situated in the

San Domingo (optional) Mining District; Maricopa

County, Arizona.

Line No.	AMC NUMBER	CLAIM/SITE NAME	COUNTY RECORDER DATA (If available)	TWP	RNG	SEC
1	335414	J & B Mining Claim	96-0223106	7N	4 W	24
2	lighten ng lin	n:00				
3						
4						
5						
6						



Form: MCF108 Revised Jan. 2006 Page 1 of 2

AMC 335414

	BLM Date Stamp	 Þ.	BLM AUG II D 2
<u> </u>		· · · ·	
<u></u>			

6. That between the dates starting at 12 o'clock noon on September 1, 20 <u>13</u> and ending at 12 o'clock noon on September 1, 20 <u>14</u> at least \$ <u>155.00</u> dollars worth of work and improvements were done and performed upon said claim(s) or upon one or more of a contiguous group of claims for the benefit of all, wholly or partly outside of a contiguous group of claims for the benefit of all, not including the location work.

7. That the following persons were employed to perform the work and improvements described herein:

B. Timm and P. L. Heck

1.10

7

8

9

10

8. That the work and improvements performed were: <u>Road repair & improvements, mineral exploration and</u>

reclamation of disturbed areas.

9. Dated: <u>8-8-14</u> Signature: <u>Buy</u> SUBSCRIBED AND SWORN TO before me, a Notar By: <u>Public</u> Notary Public <u>Solution</u> My Commission Expires <u>Solution</u>	y Public, this 3ryca Tima 8	day of <u>Augus</u> + 20/4 Ryan Wood Notary Public Yavapai County, Arizona My Comm. Expires 05-06-18
Bureau of Land Management Arizona State Office www.az.blm.gov	No. of Claims: Check No.: Receipt No.: For BLM Use Only	x \$10 = Init Form: MCF10

Form: MCF108 Revised Jan. 2006 Page 2 of 2

This form is available from the Arizona Department of Mines & Mineral Resources and may be reproduced.

Stons Hidde Hole AMC 356822

8/8/2014

Stons Roost # 1 & 2 AMC 356823

Golden Venture # 1 AMC 356824

Crazy 8 # 1-2-3-4 AMC 356825

The Twins AMC 356826

Lucky Kathy AMC 356827

J & B Mining Claim AMC 335414

Please send copies of the Stons Hidde Hole, Stons Roost # 1&2, Golden Venture # 1, Crazy 8 # 1-2-3-4, The Twins, Luck Kathy, and J & B Mining Claim Affidavit of Performance of annual Work and Maintenance Fee Waiver Certifications with their new BLM stamps on them.

Thank you!PHOENIX, ARIZONAPHOENIX, ARIZONAPHOENIX, ARIZONAPHOENIX, ARIZONAPHOENIX, ARIZONAB. Timm
P.O. Box 11468
Prescott, AZ. 86304
928 445-1917PHOENIX, ARIZONAP 2: The office off



	VT		n	
Ry.	AUG	1 3 2014 R Am	Rec	eipt

No:

3099065

Transacti	ion #: 3190595	
Date of T	ransaction: 08/12/2014	
		CUSTOMER:
BRY	YAN T TIMM	
PO H	3OX 11468	
PRE	SCOTT,AZ 86304-1468 US	

LINE #	QTY	DESCRIPTION	REMARKS	UNIT PRICE	TOTAL	
1	1.00	LOCATABLE MINERALS / MINING CLAIMS- NOT NEW-UNADJUD,ONE AUTH NO. ONLY / MINING CLAIM MONEY RECEIVED CASES: AMC356822/\$70.00	POL 2014/7 WAV	- n/a -	70.00	
	TOTAL: \$70.00					

PAYMENT INFORMATION						
1	AMOUNT:	70.00	POSTMARKED:	08/08/2014		
	TYPE:	CHECK	RECEIVED:	08/11/2014		
	CHECK NO:	1540				
	NAME:	TIMM, BRYAN T Po Box 11468 Prescott Az 86304-1468 US				

REMARKS

This receipt was generated by the automated BLM Collections and Billing System and is a paper representation of a portion of the official electronic record contained therein.

Receipt

Page 1 of 1

U	nited States Department of the Interior
	Bureau of Land Management
	LANDS/RECREATION & PLANNING
	ONE N CENTRAL AVE
	PHOENIX, AZ 85004 -2203
	Phone: 602-417-9200

Amc	335414
Receipt	356822

No:

2853750

Transaction #: 2939527 Date of Transaction: 08/13/2013	ENTERED INTO COMPUTER
	CUSTOMER: SEP 18 2013
BRYAN T TIMM PO BOX 11468 PRESCOTT,AZ 86304-1468	US

LINE #	QTY	DESCRIPTION	REMARKS	UNIT PRICE	TOTAL
1	1.00	AUTH NO. ONLY / MINING CLAIM	MAINT FEE WAIVER (7) 2014 / POL (7) 2013	- n/a -	70.00
	TOTAL:				

		PAYMENT INFORMATION		
1	AMOUNT:	70.00	POSTMARKED:	08/09/2013
	TYPE:	CHECK	RECEIVED:	08/12/2013
	CHECK NO:	1532		
		TIMM, BRYAN T 711 DELANO AVE PRESCOTT AZ 86301 US		

REMARKS

This receipt was generated by the automated BLM Collections and Billing System and is a paper representation of a portion of the official electronic record contained therein.

UNITED STATES DEPARTMENT OF THE INTERIOR BUREAU OF LAND MANAGEMENT

MAINTENANCE FEE WAIVER CERTIFICATION

SEE INSTRUCTIONS ON REVERSE

FORM APPROVED OMB NO. 1004-0114 Expires: December 31, 2006 Am c 335414

- 1. This small miner waiver is filed for the assessment year beginning at noon on September 1, 2013 and ending at noon on September 1, 2014 .
- 2. The undersigned and all related parties owned ten or fewer mining claims, mill, or tunnel sites located and maintained on Federal lands in the United States of America on September 1, _2013.
- 3. The undersigned have performed the assessment work required by law for each mining claim listed prior to filing this waiver and understand that by filing this form; an affidavit of assessment work must be recorded by the December 30th following the filing of this waiver.
- 4. The undersigned understand that if the assessment work obligation has not yet come due under 30 U.S.C. 28 (for those claims in their first assessment year only); a notice of intent to hold reciting this condition **must** be recorded by the December 30th following the filing of this waiver.
- 5. The undersigned understand that mill and tunnel sites may also be listed upon this waiver and be waived from payment of the maintenance fee; and that a notice of intent to hold for these sites is required to be recorded by the December 30th immediately following the filing of this waiver.
- 6. The undersigned understand and acknowledge that pursuant to 43 U.S.C. 1212 and 18 U.S.C. 1001; the filing or recording of a false, fictitious, or fraudulent document with the Bureau of Land Management may result in a fine of up to \$250,000, a prison term not to exceed five years, or both.

7. The mining claims, mill or tunnel sites for which this waiver from payment of the maintenance fees is requested are:

	CLAIM OR SIT	'E NAME		BLM RECORDAT	ION SERIAL NUMBER
1. J & B MINING CLAIM	1		/	AMC 335414	
2.		· · · · · · · · · · · · · · · · · · ·			
3.	<u>,,,,,,,,,,,,,,,,,,,,,,,,,,,,,,,,,,,,,</u>				
4.					
5.	*****				
6.	······				
7.					
8.		· ·	······································		·· ·
9.					
10.					
The owner(s) (claimants) of	the above mining claims	and sites are:	6 -	· ·	
B. Timm (Owne	r's Name - Please Print)	/	- fange	(Owner's Signature	1
P.O. BOX 11468	· · · · · · · · · · · · · · · · · · ·			(Owner 5 Signatur	•)
(S	treet or P.O. Box)	· · · ·			
Prescott	Arizona	86304			
(City)	(State)	(Zip Code)			
J. McKee			jim	Mckee	
	r's Name - Please Print)	1		(Owner's Signature	e)
	street or P.O. Box)				1997 1997.
Prescott	Arizona	86304		,	
(City)	(State)	(Zip Code)			
(Owner	r's Name - Please Print)			(Owner's Signature	a filmer
(S	street or P.O. Box)		ENTER	D INTO COM	· · ·
(City)	(State)	(Zip Code)	JEP I	⁸ 2013 (B	•π ••σ•β b en β <u>β</u>

		د. مراجع المراجع ا	2 k 1
(Owner's Name - Please Print)	(Owner's	Signature)	
(Street or P.O. Box)	(City)	(State)	(Zip Code)
(Owner's Name - Please Print)	(Owner's	Signature)	
(Street or P.O. Box)	(City)	(State)	(Zip Code)
(Owner's Name - Please Print)	(Owner's	Signature)	
(Street or P.O. Box)	(City)	(State)	(Zip Code)
(Owner's Name - Please Print)	(Owner's	Signature)	
(Street or P.O. Box)	(City)	(State)	(Zip Code)
INSTRU	CTIONS		
 ending of the assessment year for which this waiver is sought. The claimant(s) must fill in the date in paragraph 2 for the beginning of the assessment year for which this waiver is sought. All claim and site names and Bureau of Land Management (BLM) serial numbers must be listed for the mining claims, mill sites, and tunnel sites for which the waiver is sought. All owners of the mining claims, mill sites, and tunnel sites and their addresses must be given. This waiver form must be signed by all the claimants or their designated agent, in original form. If an agent is designated, a notarized designation of agent, signed by all of the claimants with proper address given, must be submitted with this waiver. 	 assessment year in the Burd state recorded, or the waiver cannot be g waiver for the assessment year 20 1999, you must qualify for and fi 1999, in the proper BLM State Offic 8. For all mining claims which requ affidavit of labor on or before the filing of this waiver. For all othe record a notice of intent to hold on following the filing of this waiver. 9. Mill and tunnel sites may also be payment of the maintenance fee. required to be filed by the Decemb 	tire assessment work, December 30th imme r mining claims or site n or before the Decemb listed upon this waiver A notice of intent to l	you must record an diately following the swaived, you must ber 30th immediately and be waived from hold for these sites is
NOTICE/BURDEN	HOURS STATEMENT		
ne Privacy Act of 1974, as amended, and the regulation in 43 CFR 2.48(d) ovide that you be furnished the following information in connection with the formation required by this certification of waiver from rental fees. UTHORITY: 30 U.S.C. 28-28k; 43 U.S.C. 1201, 1457, 1740, and 1744; and 43 FR 3830.	The Paperwork Reduction Act of 1995 This information is being collected to for a waiver from the payment of \$10 established in 30 U.S.C. 28f and the in response to this request is required in benefit	allow the BLM to det 0 per mining claim or polementing regulation	ermine if you qualify site maintenance fee s at 43 CFR 3830. A
RINCIPLE PURPOSE: This information is to be used to verify that the wner(s) (claimants) of a mining claim has complied with 30 U.S.C. 28f and is ntitled to perform assessment work in lieu of paying the maintenance fee for the ining claims listed on this form.	benefit. BLM would like you to know that you Federal agency-sponsored information OMB control number.	collection unless it dis	plays a currently valid
OUTINE USE: (1)Adjudication of the claimant(s) certification of waiver from aying the maintenance fee otherwise required by 30 U.S.C. 28f. (2) Disclosure hay be made to appropriate Federal agencies when location is made within the gency's geographic area of responsibility. (3) Information from the record and/or he record will be transferred to the appropriate Federal, State, or local agency, or a nember of the public in response to a specific request for pertinent information. 4) Information may also be provided to the Department of Justice or in a roceeding before a court or adjudicative body; or to Federal, State, local or oreign agencies when needed for enforcement of civil or criminal codes or	Public reporting burden for this form hours) per response, including tin maintaining data, and completing an regarding this burden estimate, or a Department of the Interior, Bureau Information Collection Clearance Offi St, N.W., Washington, D.C. 20240.	ne to review instruct nd reviewing the form any other aspect of the of Land Management, cer (WO-630). Mail S	tions, gathering and n. Direct comments is form, to the U.S. (1004-0114) Bureau top 401 T.S., 1849 C
pplicable regulations concerning title rights upon the public land. EFFECT OF NOT PROVIDING INFORMATION: Disclosure of this nformation is required by 30 U.S.C. 28f and 43 CFR Part 3830 for those qualified claimants wishing to take the small miner waiver allowed. Failure to supply the nformation required in this form to support the claimants certification of waiver rom payment of the otherwise required maintenance fees will result in the waiver peing disallowed and the mining claims subject to forfeiture by BLM under 30 U.S.C. 28i.		ARIZO 27 57	

э.

When Recorded Return Document.

B. Timm

P.O. Box 11468

Prescott, AZ 86304

Check here is this is a change of address.

Telephone: <u>928-445-1917</u>

E-mail address: ___

San Domingo

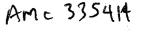
AFFIDAVIT OF PERFORMANCE OF ANNUAL WORK 2003 50 PHOENIX, ARIZONA -1 1. State of Arizona, County of Yavapai SS: BLM Date 2. I (Name) Bryan Timm Stamp 22 3. Reside at (Address) P.O. Box 11468 \sim া County Yavapai City Prescott


State <u>AZ</u> Zip <u>86304</u> being duly sworn, depose and say that I am a citizen of the United States, more than eighteen years of age, and that all of the facts set forth in this affidavit, subject to the provisions and penalties of 18 U.S.C. 1001 pertaining to the filing of false, fictitious, or fraudulent statements with the United States, are true and correct according to the best of my knowledge, information and belief. 4. Owner's name and address (If not shown in Items 1-3 above).

5. That I am personally acquainted with the mining claim(s). The work and improvements were made by and at the expense of the owner(s) of said claim(s). Said contiguous group of claims, listed on this document, are situated in the

(optional) Mining District; Maricopa

COUNTY RECORDER AMC SEC TWP RNG CLAIM/SITE NAME Line DATA (If available) NUMBER No. <u>ا</u> 4 W 96-0223106 7N 1 335414 J & B Mining Claim 2 3 4 5 6





County, Arizona.

NUAL \	N	ORK	– p	age 2
--------	---	-----	-----	-------

					г	· ·		<u></u>	<u></u>	
						BLM Date Stamp		PHOENIX, AN	1.42	BLW AZ ST.
	•• ··· ···	an a gana an an an				4 <u>24 </u>	<u></u>		2	; `
7						i e generer	a a ser de la Constante de la C	and for the second s	153 153	
8			14 14						d Har	
9		••••••••••••••••••••••••••••••••••••••			n an	nin Million Million				
10						an a				
	between the da	ates starting a at least \$ 125		noon on Se	eptember	1, 20 <u>12</u>	and ending	at 12 o'clo were done	ck noon	on ormed

6. That between the dates starting at 12 o'clock noon on September 1, 20 <u>12</u> and ending at 12 o'clock noon on September 1, 20 <u>13</u> at least \$ <u>125.00</u> dollars worth of work and improvements were done and performed upon said claim(s) or upon one or more of a contiguous group of claims for the benefit of all, wholly or partly outside of a contiguous group of claims for the benefit of all, not including the location work.

7. That the following persons were employed to perform the work and improvements described herein: _____

B. Timm and P. L. Heck

8. That the work and improvements performed were: Road repair & improvements, mineral exploration and

reclamation of disturbed areas.

SUBSCRIBED AND SWORN TO before me, a Notary Public, this day of 20^{20} By:	9. Dated: 8-9-13 Signature:	The first and the second se
Notary Public $\mathcal{HIONIJA}$ HICKS Notary Public $\mathcal{HIONIJA}$ HICKS Notary PublicMy Commission Expires $\mathcal{OS}(09/201)$ $\mathcal{OS}(09/201)$ My Commission Expires $\mathcal{OS}(09/201)$ \mathcal{March} 9, 2016Bureau of Land Management Arizona State Office www.az.blm.govNo. of Claims: $/$ x \$10 = $\frac{10}{20}$ Receipt No.: $/532$ Init. $(A : A)$ Receipt No.: 2853252	SUBSCRIBED AND SWORN TO before me, a Notary I	Public, this day of aug 20_B
Notary Public	By: Bryan Timm	
Bureau of Land Management No. of Claims: $/$ x \$10 = $\frac{10}{2}$ Arizona State Office Check No.: $/532$ Init. $/$ $. +/$ www.az.blm.gov Receipt No.: 2853252	Notary Public Hander Hick	Notary Public - State of Arizona YAVAPAI COUNTY My Commission Expires
Bureau of Land Management Check No.: 1537 Init. 16 Arizona State Office Receipt No.: 2853250	My Commission Expires 0510912011	March 9, 2016
	Arizona State Office	Check No.: <u>7537</u> Init. <u>A</u> .t. Receipt No.: <u>7537</u> 250

Form: MCF108 Revised Jan. 2006 Page 2 of 2

This form is available from the Arizona Department of Mines & Mineral Resources and may be reproduced.

Stons Hidde Hole AMC 356822 8/9/2013

..... 10

3

<u>ې</u>

WOINX, ARIZON

Stons Roost # 1 & 2 AMC 356823

Golden Venture #1 AMC 356824

Crazy 8 # 1-2-3-4 AMC 356825

The Twins AMC 356826

Lucky Kathy AMC 356827

J & B Mining Claim AMC 335414

Please send copies of the Stons Hidde Hole, Stons Roost # 1&2, Golden Venture # 1, Crazy 8 # 1-2-3-4, The Twins, Luck Kathy, and J & B Mining Claim Affidavit of Performance of annual Work and Maintenance Fee Waiver Certification with their new 2012 BLM stamps on them.

Thank you! Bry T.

B. Timm P.O. Box 11468 Prescott, AZ. 86304 928 445-1917

UNITED STATES DEPARTMENT OF THE INTERIOR BUREAU OF LAND MANAGEMENT

MAINTENANCE FEE WAIVER CERTIFICATION SEE INSTRUCTIONS ON REVERSE

uff	FORM APPROVED OMB NO. 1004-0114 Expires: December 31, 2006
	Amc 356822

- 1. This small miner waiver is filed for the assessment year beginning at noon on September 1, 2013 and ending at noon on September 1, 2014 .
- The undersigned and all related parties owned ten or fewer mining claims, mill, or tunnel sites located and maintained on Federal lands in the United States of America on September 1, 2013.
- 3. The undersigned have performed the assessment work required by law for each mining claim listed prior to filing this waiver and understand that by filing this form; an affidavit of assessment work must be recorded by the December 30th following the filing of this waiver.
- 4. The undersigned understand that if the assessment work obligation has not yet come due under 30 U.S.C. 28 (for those claims in their first assessment year only); a notice of intent to hold reciting this condition **must** be recorded by the December 30th following the filing of this waiver.
- 5. The undersigned understand that mill and tunnel sites may also be listed upon this waiver and be waived from payment of the maintenance fee; and that a notice of intent to hold for these sites is required to be recorded by the December 30th immediately following the filing of this waiver.
- 6. The undersigned understand and acknowledge that pursuant to 43 U.S.C. 1212 and 18 U.S.C. 1001; the filing or recording of a false, fictitious, or fraudulent document with the Bureau of Land Management may result in a fine of up to \$250,000, a prison term not to exceed five years, or both.
- 7. The mining claims, mill or tunnel sites for which this waiver from payment of the maintenance fees is requested are:

	CLAIM OR SIT	ENAME		BLM RECORD	ATION SERIAL NUMBER
1. STONS HIDDE HOLE		· · · · · · · · · · · · · · · · · · ·	1	AMC 356822	
2.		<u> </u>			
3.					
4.	<u>.</u>				
5.					<u>,</u>
6.					
7.		- <u>-</u>			
8.	· · · · · · · · · · · · · · · · · · ·	<u></u>			
9.			·	· · · · · · · · · · · · · · · · · · ·	· · · · · · · · · · · · · · · · · · ·
10.	******	······································			
The owner(s) (claimants) of	the above mining claims a	and sites are:	1		
B. Timm			Bry		
(Owne	r's Name - Please Print)			(Owner's Signa	ture)
P.O. BOX 11468					
	Street or P.O. Box)	0/004			
PRESCOTT (City)	ARIZONA(State)	86304 (Zip Code)			
		(
B. ALBRIGHT		.1	B.	Allright	
(Owne	r's Name - Please Print)			(Owner's Signa	ture)
P.O. BOX 11468					
(S	Street or P.O. Box)				<u>a</u> 2 3 9
PRESCOTT	ARIZONA	86304			
(City)	(State)	(Zip Code)			
(Owne	r's Name - Please Print)		(Owner's Signature)		
			ENTE	RED INTO	ANDUR-
(8	Street or P.O. Box)		SEP	18 2013	COMPUTER
(City)	(State)	(Zip Code)		h h	
(Continued on page 2)					

(Owner's Name - Please Print)	(Owner'	s Signature)	
(Street or P.O. Box)	(City)	(State)	(Zip Code)
(Owner's Name - Please Print)	(Owner	s Signature)	
(Street or P.O. Box)	(City)	(State)	(Zip Code)
(Owner's Name - Please Print)	(Owner	's Signature)	
(Street or P.O. Box)	(City)	(State)	(Zip Code)
(Owner's Name - Please Print)	(Owner	's Signature)	
(Street or P.O. Box)	(City)	(State)	(Zip Code)
INSTRU	CTIONS		
 This certification is made under the provisions of § 1744 of Title 43 and § 28-28k of Title 30 of the United States Code; and the regulations thereunder (43 CFR Part 3830). The claimant(s) must fill in the dates in paragraph 1 for the beginning and ending of the assessment year for which this waiver is sought. The claimant(s) must fill in the date in paragraph 2 for the beginning of the assessment year for which this waiver is sought. All claim and site names and Bureau of Land Management (BLM) serial numbers must be listed for the mining claims, mill sites, and tunnel sites for which the waiver is sought. All owners of the mining claims, mill sites, and tunnel sites and their addresses must be given. This waiver form must be signed by all the claimants or their designated agent, in original form. If an agent is designated, a notarized designation of agent, signed by all of the claimants with proper address given, must be submitted with this waiver. 	 This form must be filed no la assessment year in the BLM Stat recorded, or the waiver cannot be waiver for the assessment year 2 1999, you must qualify for and 1999, in the proper BLM State Of For all mining claims which reaffidavit of labor on or before th filing of this waiver. For all oth record a notice of intent to hold following the filing of this waiver Mill and tunnel sites may also be payment of the maintenance fee required to be filed by the Decem 	e Office where the minir granted by the BLM. (f 2000, which begins at no file for a waiver no late fice). quire assessment work, the December 30th immed are mining claims or site on or before the December e listed upon this waiver . A notice of intent to h	g claims or sites are example: to obtain a pon on September 1, or than September 1, you must record an diately following the as waived, you must ber 30th immediately and be waived from odd for these sites is
NOTICE/BURDEN H	IOURS STATEMENT		
The Privacy Act of 1974, as amended, and the regulation in 43 CFR 2.48(d) provide that you be furnished the following information in connection with the information required by this certification of waiver from rental fees. AUTHORITY: 30 U.S.C. 28-28k; 43 U.S.C. 1201, 1457, 1740, and 1744; and 43 CFR 3830. PRINCIPLE PURPOSE: This information is to be used to verify that the owner(s) (claimants) of a mining claim has complied with 30 U.S.C. 28f and is entitled to perform assessment work in lieu of paying the maintenance fee for the mining claims listed on this form.	The Paperwork Reduction Act of 199 This information is being collected t for a waiver from the payment of \$1 established in 30 U.S.C. 28f and the response to this request is required benefit. BLM would like you to know that yo Federal agency-sponsored informatio OMB control number.	o allow the BLM to dete 00 per mining claim or implementing regulation in accordance with the s ou do not have to respond n collection unless it disp	ermine if you qualify site maintenance fee s at 43 CFR 3830. A statute to obtain your I to this, or any other, plays a currently valid
 ROUTINE USE: (1)Adjudication of the claimant(s) certification of waiver from paying the maintenance fee otherwise required by 30 U.S.C. 28f. (2) Disclosure may be made to appropriate Federal agencies when location is made within the agency's geographic area of responsibility. (3) Information from the record and/or the record will be transferred to the appropriate Federal, State, or local agency, or a member of the public in response to a specific request for pertinent information. (4) Information may also be provided to the Department of Justice or in a proceeding before a court or adjudicative body; or to Federal, State, local or foreign agencies when needed for enforcement of civil or criminal codes or applicable regulations concerning title rights upon the public land. EFFECT OF NOT PROVIDING INFORMATION: Disclosure of this 	Public reporting burden for this for hours) per response, including ti maintaining data, and completing regarding this burden estimate, or Department of the Interior, Bureau Information Collection Clearance Of St., N.W., Washington, D.C. 20240. FOR OFFI	and reviewing the form and reviewing the form any other aspect of the of Land Management.	tions, gathering and h. Direct comments is form, to the U.S. (1004-0114) Bureau top 401 LST 1849 C
information is required by 30 U.S.C. 28f and 43 CFR Part 3830 for those qualified claimants wishing to take the small miner waiver allowed. Failure to supply the information required in this form to support the claimants certification of waiver from payment of the otherwise required maintenance fees will result in the waiver being disallowed and the mining claims subject to forfeiture by BLM under 30 U.S.C. 28i.		بر کی محک	

L. L.

UNITED STATES DEPARTMENT OF THE INTERIOR BUREAU OF LAND MANAGEMENT

MAINTENANCE FEE WAIVER CERTIFICATION

FORM APPROVED OMB NO. 1004-0114 Expires: December 31, 2006 356822 Amc.

SEE INSTRUCTIONS ON REVERSE

1. This small miner waiver is filed for the assessment year beginning at noon on September 1, 2013 and ending at noon on September 1, 2014 .

2. The undersigned and all related parties owned ten or fewer mining claims, mill, or tunnel sites located and maintained on Federal lands in the United States of America on September 1, 2013.

3. The undersigned have performed the assessment work required by law for each mining claim listed prior to filing this waiver and understand that by filing this form; an affidavit of assessment work must be recorded by the December 30th following the filing of this waiver.

4. The undersigned understand that if the assessment work obligation has not yet come due under 30 U.S.C. 28 (for those claims in their first assessment year only); a notice of intent to hold reciting this condition **must** be recorded by the December 30th following the filing of this waiver.

5. The undersigned understand that mill and tunnel sites may also be listed upon this waiver and be waived from payment of the maintenance fee; and that a notice of intent to hold for these sites is required to be recorded by the December 30th immediately following the filing of this waiver.

6. The undersigned understand and acknowledge that pursuant to 43 U.S.C. 1212 and 18 U.S.C. 1001; the filing or recording of a false, fictitious, or fraudulent document with the Bureau of Land Management may result in a fine of up to \$250,000, a prison term not to exceed five years, or both.

7. The mining claims, mill or tunnel sites for which this waiver from payment of the maintenance fees is requested are:

	CLAIM OR SITE	ENAME		BLM RECORDATION SERIAL NUMBER
1. STONS ROOST # 1 & 2			1	AMC 356823
2.				
3.				
4.	· · · · · · · · · · · · · · · · · · ·			
5.				
6.				
7.				
8.	· · · · · · · · · · · · · · · · · · ·			
9.				
10.				
	he above mining claims a 's Name - Please Print)	and sites are:	Shar	97) Marcellee) (Owner's Signature)
<u>P.O. BOX 11468</u> (S	treet or P.O. Box)			
PRESCOTT	ARIZONA	86304		
(City)	(State)	(Zip Code)		
B, TIMM (Owner P.O. BOX 11468	's Name - Please Print)		Bry T	(Owner's Signature)
(S	treet or P.O. Box)			
(City)	ARIZONA(State)	86304 (Zip Code)		
(Owner	's Name - Please Print)			(Owner's Signature)
(S (City)	treet or P.O. Box) (State)	(Zip Code)	ENTE SEP 1	RED INTO COMPUTER

(Owner's Name - Please Print)	(Owner	's Signature)	
(Street or P.O. Box)	(City)	(State)	(Zip Code)
(Owner's Name - Please Print)	(Owner	's Signature)	
(Street or P.O. Box)	(City)	(State)	(Zip Code)
(Owner's Name - Please Print)	(Owner	's Signature)	·····
(Street or P.O. Box)	(City)	(State)	(Zip Code)
(Owner's Name - Please Print)	(Owner	's Signature)	
(Street or P.O. Box)	(City)	(State)	(Zip Code)
INSTRU			
 This certification is made under the provisions of § 1744 of Title 43 and § 28-28k of Title 30 of the United States Code; and the regulations thereunder (43 CFR Part 3830). The claimant(s) must fill in the dates in paragraph 1 for the beginning and ending of the assessment year for which this waiver is sought. The claimant(s) must fill in the date in paragraph 2 for the beginning of the assessment year for which this waiver is sought. All claim and site names and Bureau of Land Management (BLM) serial numbers must be listed for the mining claims, mill sites, and tunnel sites for which the waiver is sought. All owners of the mining claims, mill sites, and tunnel sites and their addresses must be given. This waiver form must be signed by all the claimants or their designated agent, in original form. If an agent is designated, a notarized designation of agent, signed by all of the claimants with proper address given, must be submitted with this waiver. 	 This form must be filed no l assessment year in the BLM Starccorded, or the waiver cannot b waiver for the assessment year 1999, you must qualify for and 1999, in the proper BLM State Of For all mining claims which reaffidavit of labor on or before t filing of this waiver. For all ot record a notice of intent to hold following the filing of this waive Mill and tunnel sites may also b payment of the maintenance for required to be filed by the Decempton of the maintenance for the main	e granted by the BLM. (1 2000, which begins at no fife for a waiver no late fifee). equire assessment work, he December 30th imme her mining claims or site on or before the Decemb r. we listed upon this waiver by A notice of intent to h	example: to obtain a bon on September 1, er than September 1, you must record an diately following the es waived, you must ber 30th immediately and be waived from old for these sites is
NOTICE/BURDEN H	IOURS STATEMENT		2. S.
The Privacy Act of 1974, as amended, and the regulation in 43 CFR 2.48(d) provide that you be furnished the following information in connection with the information required by this certification of waiver from rental fees. AUTHORITY: 30 U.S.C. 28-28k; 43 U.S.C. 1201, 1457, 1740, and 1744; and 43 CFR 3830. PRINCIPLE PURPOSE: This information is to be used to verify that the	The Paperwork Reduction Act of 199 This information is being collected for a waiver from the payment of \$ established in 30 U.S.C. 28f and the response to this request is required benefit. BLM would like you to know that you	to allow the BLM to det 100 per mining claim or implementing regulation in accordance with the ou do not have to respond	ermine if you qualify site maintenance fee s at 43 CFR 3830. A statute to obtain your l to this, or any other,
 owner(s) (claimants) of a mining claim has complied with 30 U.S.C. 28f and is entitled to perform assessment work in lieu of paying the maintenance fee for the mining claims listed on this form. ROUTINE USE: (1)Adjudication of the claimant(s) certification of waiver from paying the maintenance fee otherwise required by 30 U.S.C. 28f. (2) Disclosure may be made to appropriate Federal agencies when location is made within the agency's geographic area of responsibility. (3) Information from the record and/or the record will be transferred to the appropriate Federal, State, or local agency, or a member of the public in response to a specific request for pertinent information. (4) Information may also be provided to the Department of Justice or in a proceeding before a court or adjudicative body; or to Federal, State, local or foreign agencies when needed for enforcement of civil or criminal codes or applicable regulations concerning title rights upon the public land. EFFECT OF NOT PROVIDING INFORMATION: Disclosure of this information is required by 30 U.S.C. 28f and 43 CFR Part 3830 for those qualified claimants wishing to take the small miner waiver allowed. Failure to supply the information required in this form to support the claimants certification of waiver from payment of the otherwise required maintenance fees will result in the waiver being disallowed and the mining claims subject to forfeiture by BLM under 30 U.S.C. 28i. 	Federal agency-sponsored informatic OMB control number. Public reporting burden for this fo hours) per response, including t maintaining data, and completing regarding this burden estimate, oi Department of the Interior, Burea Information Collection Clearance O St, N.W., Washington, D.C. 20240. FOR OFF	orm is estimated to avera time to review instruct and reviewing the form r any other aspect of th u of Land Management.	age 8 minutes (0.133 tions, gathering and a. Direct comments its form 40 the U.S. (1004 40114) Bureau top 401 LS, 1849 C

UNITED STATES DEPARTMENT OF THE INTERIOR BUREAU OF LAND MANAGEMENT

MAINTENANCE FEE WAIVER CERTIFICATION

FORM APPROVED OMB NO. 1004-0114 Expires: December 31, 2006 Amc 356822

SEE INSTRUCTIONS ON REVERSE

1. This small miner waiver is filed for the assessment year beginning at noon on September 1, 2013 and ending at noon on September 1, 2014 .

- 2. The undersigned and all related parties owned ten or fewer mining claims, mill, or tunnel sites located and maintained on Federal lands in the United States of America on September 1, _2013.
- 3. The undersigned have performed the assessment work required by law for each mining claim listed prior to filing this waiver and understand that by filing this form; an affidavit of assessment work must be recorded by the December 30th following the filing of this waiver.
- 4. The undersigned understand that if the assessment work obligation has not yet come due under 30 U.S.C. 28 (for those claims in their first assessment year only); a notice of intent to hold reciting this condition **must** be recorded by the December 30th following the filing of this waiver.
- 5. The undersigned understand that mill and tunnel sites may also be listed upon this waiver and be waived from payment of the maintenance fee; and that a notice of intent to hold for these sites is required to be recorded by the December 30th immediately following the filing of this waiver.
- 6. The undersigned understand and acknowledge that pursuant to 43 U.S.C. 1212 and 18 U.S.C. 1001; the filing or recording of a false, fictitious, or fraudulent document with the Bureau of Land Management may result in a fine of up to \$250,000, a prison term not to exceed five years, or both.

7. The mining claims, mill or tunnel sites for which this waiver from payment of the maintenance fees is requested are:

	CLAIM OR SITE	NAME		BLM RECORDATION SERIAL NUMI	BER
1. GOLDEN VENTURE #	1 .		/	AMC 356824	
2.					
3.					
4.					
5.		<u> </u>			
6.	<u></u>			· · · · · · · · · · · · · · · · · · ·	
7.	<u>in a na mana ao amin'ny sora amin'ny sora</u> na amin'ny sora amin'ny sora amin'ny sora amin'ny sora amin'ny sora a				
8.					
9.		<u> </u>			
10.		*****			
The owner(s) (claimants) of t	he above mining claims a	nd sites are:	00		
S. A. MUELLER			Share	n Muella	
(Owner	's Name - Please Print)		· · · · ·	(Owner's Signature)	
<u>P.O. BOX 11468</u>	treet or P.O. Box)				
PRESCOTT	ARIZONA	86304			
(City)	(State)	(Zip Code)			
		_	6 -	· · ·	
B. TIMM (Owner	r's Name - Please Print)		- Burn	(Owner's Signature)	
			6	(Owner's Signature)	
	treet or P.O. Box)				20
PRESCOTT	ARIZONA	86304		ter and the second s	77 75
(City)	(State)	(Zip Code)		i da serie da serie Mante da serie	71
			Λ , .		3
J. L. TIMM			Jach	-A. Jumo	
(Owner	r's Name - Please Print)			(Owner's Signature)	
P.O. BOX 11468			. V	the second s	
	treet or P.O. Box)		Exit	EDEN INTA AALA	
PRESCOTT	ARIZONA	<u>86304</u>	SEP	ERED INTO COMPUTER	
(City)	(State)	(Zip Code)		TO LUIJ	

(Owner's Name - Please Print)	(Owner	's Signature)	
(Street or P.O. Box)	(City)	(State)	(Zip Code)
(Owner's Name - Please Print)	(Owner	's Signature)	
(Street or P.O. Box)	(City)	(State)	(Zip Code)
(Owner's Name - Please Print)	(Owner	's Signature)	·
(Street or P.O. Box)	(City)	(State)	(Zip Code)
(Owner's Name - Please Print)	(Owner	's Signature)	
(Street or P.O. Box)	(City)	(State)	(Zip Code)
	UCTIONS		
 This certification is made under the provisions of § 1744 of Title 43 and § 28-28k of Title 30 of the United States Code; and the regulations thereunder (43 CFR Part 3830). The claimant(s) must fill in the dates in paragraph 1 for the beginning and ending of the assessment year for which this waiver is sought. The claimant(s) must fill in the date in paragraph 2 for the beginning of the assessment year for which this waiver is sought. All claim and site names and Bureau of Land Management (BLM) serial numbers must be listed for the mining claims, mill sites, and tunnel sites for which the waiver is sought. All owners of the mining claims, mill sites, and tunnel sites and their addresses must be given. This waiver form must be signed by all the claimants or their designated agent, in original form. If an agent is designated, a notarized designation of agent, signed by all of the claimants with proper address given, must be submitted with this waiver. 	 This form must be filed no la assessment year in the BLM Star recorded, or the waiver cannot be waiver for the assessment year 1999, you must qualify for and 1999, in the proper BLM State Of For all mining claims which re affidavit of labor on or before the filing of this waiver. For all ot record a notice of intent to hold following the filing of this waive Mill and tunnel sites may also be payment of the maintenance fee required to be filed by the Decem 	 e Office where the mining granted by the BLM. (1) 2000, which begins at ne file for a waiver no later fice). quire assessment work, ne December 30th imme her mining claims or site on or before the December. e listed upon this waiver a A notice of intent to learned. 	ng claims or sites are Example: to obtain a bon on September 1, er than September 1, you must record an diately following the as waived, you must ber 30th immediately and be waived from hold for these sites is
NOTICE/BURDEN	HOURS STATEMENT		
 The Privacy Act of 1974, as amended, and the regulation in 43 CFR 2.48(d) provide that you be furnished the following information in connection with the information required by this certification of waiver from rental fees. AUTHORITY: 30 U.S.C. 28-28k; 43 U.S.C. 1201, 1457, 1740, and 1744; and 43 CFR 3830. PRINCIPLE PURPOSE: This information is to be used to verify that the owner(s) (claimants) of a mining claim has complied with 30 U.S.C. 28f and is entitled to perform assessment work in lieu of paying the maintenance fee for the mining claims listed on this form. ROUTINE USE: (1)Adjudication of the claimant(s) certification of waiver from paying the maintenance fee otherwise required by 30 U.S.C. 28f. (2) Disclosure may be made to appropriate Federal agencies when location is made within the agency's geographic area of responsibility. (3) Information from the record and/or the record will be transferred to the appropriate Federal, State, or local agency, or a member of the public in response to a specific request for pertinent information. (4) Information may also be provided to the Department of Justice or in a proceeding before a court or adjudicative body; or to Federal, State, local or applicable regulations concerning title rights upon the public land. EFFECT OF NOT PROVIDING INFORMATION: Disclosure of this information is required by 30 U.S.C. 28f and 43 CFR Part 3830 for those qualified claimants wishing to take the small miner waiver allowed. Failure to supply the information required in this form to support the claimants certification of waiver from payment of the otherwise required maintenance fees will result in the waiver from payment of the otherwise required maintenance fees will result in the waiver from payment of the otherwise required maintenance fees will result in the waiver from agencies when needed for enforcement of civil or criminal codes or applicable regulations concerning title rights upon the public land. 	The Paperwork Reduction Act of 199 This information is being collected for a waiver from the payment of \$ established in 30 U.S.C. 28f and the response to this request is required benefit. BLM would like you to know that yu Federal agency-sponsored information OMB control number. Public reporting burden for this for hours) per response, including t maintaining data, and completing regarding this burden estimate, on Department of the Interior, Burea Information Collection Clearance O St, N.W., Washington, D.C. 20240. FOR OFF	to allow the BLM to det 100 per mining claim or implementing regulation in accordance with the ou do not have to respondent on collection unless it disp rm is estimated to avern ime to review instruct and reviewing the form and reviewing the form any other aspect of the u of Land Management, fficer (WO-630), Mail S	ermine if you qualify site maintenance fee s at 43 CFR 3830. A statute to obtain your i to this, or any other, plays a currently valid age 8 minutes (0.133 tions, gathering and n. Direct comments is form, to the U.S (1004:0L14) Bureau top 401-LS, 1849 C
0.0.0			

UNITED STATES DEPARTMENT OF THE INTERIOR **BUREAU OF LAND MANAGEMENT**

MAINTENANCE FEE WAIVER CERTIFICATION

FORM APPROVED OMB NO. 1004-0114 Expires: December 31, 2006 256822 ΧM

SEE INSTRUCTIONS ON REVERSE

- 1. This small miner waiver is filed for the assessment year beginning at noon on September 1, 2013 and ending at noon on September 1, 2014 .
- 2. The undersigned and all related parties owned ten or fewer mining claims, mill, or tunnel sites located and maintained on Federal lands in the United States of America on September 1, 2013.
- 3. The undersigned have performed the assessment work required by law for each mining claim listed prior to filing this waiver and understand that by filing this form; an affidavit of assessment work must be recorded by the December 30th following the filing of this waiver.
- 4. The undersigned understand that if the assessment work obligation has not yet come due under 30 U.S.C. 28 (for those claims in their first assessment year only); a notice of intent to hold reciting this condition must be recorded by the December 30th following the filing of this waiver.
- 5. The undersigned understand that mill and tunnel sites may also be listed upon this waiver and be waived from payment of the maintenance fee; and that a notice of intent to hold for these sites is required to be recorded by the December 30th immediately following the filing of this waiver.
- 6. The undersigned understand and acknowledge that pursuant to 43 U.S.C. 1212 and 18 U.S.C. 1001; the filing or recording of a false, fictitious, or fraudulent document with the Bureau of Land Management may result in a fine of up to \$250,000, a prison term not to exceed five years, or both.

7. The mining claims, mill or tunnel sites for which this waiver from payment of the maintenance fees is requested are:

	CLAIM OR SITE	NAME		BLM RECORDATION S	SERIAL NUMBER
1. CRAZY 8#1-2-2	3 - 4		v	AMC 356825	
2.					
3.	<u> </u>				
4.		<u>, , , , , , , , , , , , , , , , , , , </u>			
5.			<u></u>		
6.					
7.					
8.		<u></u>			
9.					
10.		,	······································		
The owner(s) (claimant	s) of the above mining claims a	nd sites are:	1 D		
S. A. MUELLER			Sharo	v Muellie)
(0	Owner's Name - Please Print)		/	(Owner's Signature)	
P.O. BOX 11468	(Street or P.O. Box)				
PRESCOTT	(Sueer of P.O. Box)	86304			
(City)	(State)	(Zip Code)			
			\bigcirc	β	
P. L. HECK		/	Vatures	Jun Heck	
(0	Owner's Name - Please Print)			(Owner's Signature)	
P.O. BOX 11468		·····			
	(Street or P.O. Box)	0.600		5°	2 773
(City)	ARIZONA (State)			1975) 1975 - 1975 1975 - 1975 1976 - 1977 1977 - 1977 - 1977 1977 - 1977 - 1977 1977 - 1977 - 1977 - 1977 1977 - 1977	
(City)	(State)				
			· 6	A Construction of the second s	3
<u>B. TIMM</u> ((Owner's Name - Please Print)		13 min 1	(Owner's Signature)	
	······				Ś
DVA 11400	(Street or P.O. Box)	ENT			· · · · · · · · · · · · · · · · · · ·
PRESCOTT	ARIZONA	_86304	ERED INTO C	ΟΜΡιπερ 🖉 🖏	2.11
(City)	(State)	(Zip Code) 5	P 18 2013 pg		
(Continued on page 2)					· · · · — — —

<u>J. L. TIMM</u>	Dachi X.	Tim	
(Owner's Name - Please Print)		wner's Signature)	
P.O. BOX 11468	PRESCOTT	ARIZONA	86304
(Street or P.O. Box)	(City)	(State)	(Zip Code)
(Owner's Name - Please Print)	(0)	wner's Signature)	
/0		·	· · · · · · · · · · · · · · · · · · ·
(Street or P.O. Box)	(City)	(State)	(Zip Code)
(Owner's Name - Please Print)		wner's Signature)	······································
(Street or P.O. Box)	(City)	(State)	(Zip Code)
(Owner's Name - Please Print)		vner's Signature)	
(Street or P.O. Box)	(City)	(State)	(Zip Code)
INSTR	UCTIONS		
 This certification is made under the provisions of § 1744 of Title 43 and § 28-28k of Title 30 of the United States Code; and the regulations thereunder (43 CFR Part 3830). The claimant(s) must fill in the dates in paragraph 1 for the beginning and ending of the assessment year for which this waiver is sought. The claimant(s) must fill in the date in paragraph 2 for the beginning of the assessment year for which this waiver is sought. All claim and site names and Bureau of Land Management (BLM) serial numbers must be listed for the mining claims, mill sites, and tunnel sites for which the waiver is sought. All owners of the mining claims, mill sites, and tunnel sites and their addresses must be given. This waiver form must be signed by all the claimants or their designated agent, in original form. If an agent is designated, a notarized designation of agent, signed by all of the claimants with proper address given, must be submitted with this waiver. 	 This form must be filed r assessment year in the BLM recorded, or the waiver cannon waiver for the assessment year 1999, you must qualify for 1999, in the proper BLM State For all mining claims which affidavit of labor on or befor filing of this waiver. For al record a notice of intent to h following the filing of this wat Mill and tunnel sites may als payment of the maintenance required to be filed by the De 	of be granted by the BLM. (gear 2000, which begins at no and file for a waiver no late e Office). h require assessment work, re the December 30th imme l other mining claims or site old on or before the Decemb aiver. so be listed upon this waiver fee. A notice of intent to h	Example: to obtain a oon on September 1, er than September 1, you must record an diately following the es waived, you must ber 30th immediately
NOTICE/BURDEN	HOURS STATEMENT		
The Privacy Act of 1974, as amended, and the regulation in 43 CFR 2.48(d) provide that you be furnished the following information in connection with the information required by this certification of waiver from rental fees. AUTHORITY: 30 U.S.C. 28-28k; 43 U.S.C. 1201, 1457, 1740, and 1744; and 43 CFR 3830.	The Paperwork Reduction Act of This information is being collect for a waiver from the payment or established in 30 U.S.C. 28f and t response to this request is requir benefit.	ed to allow the BLM to dete f \$100 per mining claim or the implementing regulations	ermine if you qualify site maintenance fee
PRINCIPLE PURPOSE: This information is to be used to verify that the owner(s) (claimants) of a mining claim has complied with 30 U.S.C. 28f and is entitled to perform assessment work in lieu of paying the maintenance fee for the mining claims listed on this form.	BLM would like you to know tha Federal agency-sponsored informa OMB control number.	t you do not have to respond ation collection unless it disp	to this, or any other, lays a currently valid
ROUTINE USE: (1) Adjudication of the claimant(s) certification of waiver from paying the maintenance fee otherwise required by 30 U.S.C. 28f. (2) Disclosure may be made to appropriate Federal agencies when location is made within the agency's geographic area of responsibility. (3) Information from the record and/or the record will be transferred to the appropriate Federal, State, or local agency, or a member of the public in response to a specific request for pertinent information. (4) Information may also be provided to the Department of Justice or in a proceeding before a court or adjudicative body; or to Federal, State, local or	Public reporting burden for this hours) per response, including maintaining data, and completi regarding this burden estimate, Department of the Interior, Bun Information Collection Clearance St., N.W., Washington, D.C. 20240.	g time to review instruct ng and reviewing the form or any other aspect of thi reau of Land Management	ions, gathering and Direct comments form, to the U.S.
applicable regulations concerning title rights upon the public land.	FOR OF	FICIAL USE ONLY	• <u>.</u>
EFFECT OF NOT PROVIDING INFORMATION: Disclosure of this information is required by 30 U.S.C. 28f and 43 CFR Part 3830 for those qualified claimants wishing to take the small miner waiver allowed. Failure to supply the information required in this form to support the claimants certification of waiver from payment of the otherwise required maintenance fees will result in the waiver being disallowed and the mining claims subject to forfeiture by BLM under 30 U.S.C. 28i.			
	1		

UNITED STATES DEPARTMENT OF THE INTERIOR BUREAU OF LAND MANAGEMENT

MAINTENANCE FEE WAIVER CERTIFICATION

A.H. Z31 FORM APPROVED OMB NO. 1004-0114 Expires: December 31, 2006 AMC 356822

SEE INSTR	RUCTIONS ON	REVERSE
-----------	-------------	---------

- 1. This small miner waiver is filed for the assessment year beginning at noon on September 1, 2013 and ending at noon on September 1, 2014 .
- 2. The undersigned and all related parties owned ten or fewer mining claims, mill, or tunnel sites located and maintained on Federal lands in the United States of America on September 1, 2013.
- 3. The undersigned have performed the assessment work required by law for each mining claim listed prior to filing this waiver and understand that by filing this form; an affidavit of assessment work must be recorded by the December 30th following the filing of this waiver.
- 4. The undersigned understand that if the assessment work obligation has not yet come due under 30 U.S.C. 28 (for those claims in their first assessment year only); a notice of intent to hold reciting this condition **must** be recorded by the December 30th following the filing of this waiver.
- 5. The undersigned understand that mill and tunnel sites may also be listed upon this waiver and be waived from payment of the maintenance fee; and that a notice of intent to hold for these sites is required to be recorded by the December 30th immediately following the filing of this waiver.
- 6. The undersigned understand and acknowledge that pursuant to 43 U.S.C. 1212 and 18 U.S.C. 1001; the filing or recording of a false, fictitious, or fraudulent document with the Bureau of Land Management may result in a fine of up to \$250,000, a prison term not to exceed five years, or both.

7. The mining claims, mill or tunnel sites for which this waiver from payment of the maintenance fees is requested are:

CLAIM OR SITE NAME		BLM RECORDATION SERIAL NUMBER		
1. THE TWINS			1	AMC 356826
2.				
3.				
4.				
5.				
6.				
7.				
8.				
9.				
10.				
The owner(s) (claimants) of	the above mining claims a	nd sites are:		· · ·
B. TIMM		V	Bryn 1	· /
	r's Name - Please Print)		V <i>V</i>	(Owner's Signature)
<u>P.O. BOX 11468</u> (S	Street or P.O. Box)			
PRESCOTT	ARIZONA	86304		
(City)	(State)	(Zip Code)		
		/	Jach	X. Turn
J. L. TIMM (Owne	r's Name - Please Print)	<u> </u>	Them	(Owner's Signature)
P.O. BOX 11468			V	
(S	Street or P.O. Box)	<u> </u>		
PRESCOTT	ARIZONA	86304		
(City)	(State)	(Zip Code)		Press, 1
(Owner's Name - Please Print)		(Owner's Signature)		
			FNTED	ED INTO COMPUTER
(2	Street or P.O. Box)			UNIC COMPUTER
(City)	(State)	(Zip Code)	SEP 18 20	¹³ <i>QB</i>

÷

(Owner's Name - Please Print)	(Owner's Signature)			
(Street or P.O. Box)	(City)	(State)	(Zip Code)	
(Owner's Name - Please Print)	(Owner	's Signature)		
(Street or P.O. Box)	(City)	(State)	(Zip Code)	
(Owner's Name - Please Print)	(Owner	r's Signature)		
(Street or P.O. Box)	(City)	(State)	(Zip Code)	
(Owner's Name - Please Print)	(Owner	r's Signature)		
(Street or P.O. Box)	(City)	(State)	(Zip Code)	
	ICTIONS			
 This certification is made under the provisions of § 1744 of Title 43 and § 28-28k of Title 30 of the United States Code; and the regulations thereunder (43 CFR Part 3830). The claimant(s) must fill in the dates in paragraph 1 for the beginning and ending of the assessment year for which this waiver is sought. The claimant(s) must fill in the date in paragraph 2 for the beginning of the assessment year for which this waiver is sought. All claim and site names and Bureau of Land Management (BLM) serial numbers must be listed for the mining claims, mill sites, and tunnel sites for which the waiver is sought. All owners of the mining claims, mill sites, and tunnel sites and their addresses must be given. This waiver form must be signed by all the claimants or their designated agent, in original form. If an agent is designated, a notarized designation of agent, signed by all of the claimants with proper address given, must be submitted with this waiver. 	 This form must be filed no l assessment year in the BLM Starecorded, or the waiver cannot b waiver for the assessment year 1999, you must qualify for and 1999, in the proper BLM State O For all mining claims which reaffidavit of labor on or before t filing of this waiver. For all of record a notice of intent to hold following the filing of this waived Mill and tunnel sites may also I payment of the maintenance for required to be filed by the Decert 	te Office where the mining e granted by the BLM. (1 2000, which begins at no 1 file for a waiver no late ffice). equire assessment work, he December 30th imme ther mining claims or site on or before the December. be listed upon this waiver e. A notice of intent to l	ng claims or sites are Example: to obtain a boon on September 1, er than September 1, you must record an diately following the se waived, you must ber 30th immediately	
NOTICE/BURDEN	HOURS STATEMENT			
The Privacy Act of 1974, as amended, and the regulation in 43 CFR 2.48(d) provide that you be furnished the following information in connection with the information required by this certification of waiver from rental fees. AUTHORITY: 30 U.S.C. 28-28k; 43 U.S.C. 1201, 1457, 1740, and 1744; and 43 CFR 3830. PRINCIPLE PURPOSE: This information is to be used to verify that the owner(s) (claimants) of a mining claim has complied with 30 U.S.C. 28f and is	The Paperwork Reduction Act of 19 This information is being collected for a waiver from the payment of \$ established in 30 U.S.C. 28f and the response to this request is required benefit. BLM would like you to know that y Federal agency-sponsored information	to allow the BLM to det 100 per mining claim or implementing regulation in accordance with the ou do not have to respond	ermine if you qualify site maintenance fee s at 43 CFR 3830. A statute to obtain your d to this, or any other,	
 entitled to perform assessment work in lieu of paying the maintenance fee for the mining claims listed on this form. ROUTINE USE: (1)Adjudication of the claimant(s) certification of waiver from paying the maintenance fee otherwise required by 30 U.S.C. 28f. (2) Disclosure may be made to appropriate Federal agencies when location is made within the agency's geographic area of responsibility. (3) Information from the record and/or the record will be transferred to the appropriate Federal, State, or local agency, or a member of the public in response to a specific request for pertinent information. (4) Information may also be provided to the Department of Justice or in a proceeding before a court or adjudicative body; or to Federal, State, local or foreign agencies when needed for enforcement of civil or criminal codes or applicable regulations concerning title rights upon the public land. EFFECT OF NOT PROVIDING INFORMATION: Disclosure of this information is required by 30 U.S.C. 28f and 43 CFR Part 3830 for those qualified claimants wishing to take the small miner waiver allowed. Failure to supply the information required in this form to support the claimants certification of waiver from payment of the otherwise required maintenance fees will result in the waiver being disallowed and the mining claims subject to forfeiture by BLM under 30 U.S.C. 28i. 	OMB control number. Public reporting burden for this for hours) per response, including maintaining data, and completing regarding this burden estimate, o Department of the Interior, Burea Information Collection Clearance O St., N.W., Washington, D.C. 20240.	orm is estimated to aver- time to review instruct and reviewing the form r any other aspect of the u of Land Management.	age 8 minutes (0.133 tions, gathering and n. Direct comments is form to the U.S. 5 (1004-0F14) Bureau top 401 LS, 1849 C	
			and the second second	

UNITED STATES DEPARTMENT OF THE INTERIOR BUREAU OF LAND MANAGEMENT

MAINTENANCE FEE WAIVER CERTIFICATION SEE INSTRUCTIONS ON REVERSE

Alli	FORM APPROVED OMB NO. 1004-0114 Expires: December 31, 2006
	Ame 356822

1. This small miner waiver is filed for the assessment year beginning at noon on September 1, 2013 and ending at noon on September 1, 2014 .

Inis small miner waiver is filed for the assessment year beginning at noon on September 1, <u>were</u> and onlining at noon on September 1, <u>were</u>
 The undersigned and all related parties owned ten or fewer mining claims, mill, or tunnel sites located and maintained on Federal lands in the United States of America on September 1, <u>2013</u>.

The undersigned have performed the assessment work required by law for each mining claim listed prior to filing this waiver and understand that by filing this form; an affidavit of assessment work must be recorded by the December 30th following the filing of this waiver.

The undersigned understand that if the assessment work obligation has not yet come due under 30 U.S.C. 28 (for those claims in their first assessment year only); a notice of intent to hold reciting this condition must be recorded by the December 30th following the filing of this waiver.

The undersigned understand that mill and tunnel sites may also be listed upon this waiver and be waived from payment of the maintenance fee; and that a notice of intent to hold for these sites is required to be recorded by the December 30th immediately following the filing of this waiver.

6. The understand and acknowledge that pursuant to 43 U.S.C. 1212 and 18 U.S.C. 1001; the filing or recording of a false, fictitious, or fraudulent document with the Bureau of Land Management may result in a fine of up to \$250,000, a prison term not to exceed five years, or both.

7. The mining claims, mill or tunnel sites for which this waiver from payment of the maintenance fees is requested are:

CLAIM OR SITE NAME		BLM RECORDATIO	N SERIAL NUMBER		
1. LUCKY KATHY	7		1	AMC 356827	· · · · · · · · · · · · · · · · · · ·
2.			·····		<u></u>
3.				·	
4.			·		
5.					<u></u>
6.					
7.					
8.					
9.					
10.					
P.O. BOX 11468	(Owner's Name - Please Print) (Street or P.O. Box)	96204		(Owner's Signature)	
PRESCOTT (City)	ARIZONA (State)	<u>86304</u> (Zip Code)			
J. L. TIMM	(Owner's Name - Please Print)	✓	Jack	- C. Tim (Owner's Signature)
P.O. BOX 11468	(Street or P.O. Box)		•		
PRESCOTT (City)	ARIZONA (State)	<u>86304</u> (Zip Code)			A R An
	(Owner's Name - Please Print)	ENT	ERED INTO C	Owner's Signature	The second se
	(Street or P.O. Box)		10 2013	fB	2:57 0NA
(City)	(State)	(Zip Code)			

(Owner's Name - Please Print)	(Owne	er's Signature)	
(Street or P.O. Box)	(City)	(State)	(Zip Code)
(Owner's Name - Please Print)	(Owne	er's Signature)	
(Street or P.O. Box)	(City)	(State)	(Zip Code)
(Owner's Name - Please Print)	(Owne	r's Signature)	
(Street or P.O. Box)	(City)	(State)	(Zip Code)
(Owner's Name - Please Print)	(Owne	r's Signature)	
(Street or P.O. Box)	(City)	(State)	(Zip Code)
INSTR	UCTIONS	(0000)	
 This certification is made under the provisions of § 1744 of Title 43 and § 28-28k of Title 30 of the United States Code; and the regulations thereunder (43 CFR Part 3830). The claimant(s) must fill in the dates in paragraph 1 for the beginning and ending of the assessment year for which this waiver is sought. The claimant(s) must fill in the date in paragraph 2 for the beginning of the assessment year for which this waiver is sought. All claim and site names and Bureau of Land Management (BLM) serial numbers must be listed for the mining claims, mill sites, and tunnel sites for which the waiver is sought. All owners of the mining claims, mill sites, and tunnel sites and their addresses must be given. This waiver form must be signed by all the claimants or their designated agent, in original form. If an agent is designated, a notarized designation of agent, signed by all of the claimants with proper address given, must be submitted with this waiver. 	 This form must be filed no 1 assessment year in the BLM Sta recorded, or the waiver cannot b waiver for the assessment year 1999, you must qualify for and 1999, in the proper BLM State Of For all mining claims which re affidavit of labor on or before the filing of this waiver. For all ot record a notice of intent to hold following the filing of this waive Mill and tunnel sites may also b payment of the maintenance fee required to be filed by the Decem 	quire assessment work, y the December 30th immed her mining claims or sites on or before the December r.	you must record an iately following the s waived, you must er 30th immediately
	HOURS STATEMENT		
 The Privacy Act of 1974, as amended, and the regulation in 43 CFR 2.48(d) provide that you be furnished the following information in connection with the information required by this certification of waiver from rental fees. AUTHORITY: 30 U.S.C. 28-28k; 43 U.S.C. 1201, 1457, 1740, and 1744; and 43 CFR 3830. PRINCIPLE PURPOSE: This information is to be used to verify that the powner(s) (claimants) of a mining claim has complied with 30 U.S.C. 28f and is entitled to perform assessment work in lieu of paying the maintenance fee for the mining claims listed on this form. ROUTINE USE: (1)Adjudication of the claimant(s) certification of waiver from paying the maintenance fee otherwise required by 30 U.S.C. 28f. (2) Disclosure may be made to appropriate Federal agencies when location is made within the agency's geographic area of responsibility. (3) Information from the record and/or he record will be transferred to the appropriate Federal, State, or local agency, or a nember of the public in response to a specific request for pertinent information. 4) Information may also be provided to the Department of Justice or in a proceeding before a court or adjudicative body; or to Federal, State, local or or oreign agencies when needed for enforcement of civil or criminal codes or pupilicable regulations concerning title rights upon the public land. EFFECT OF NOT PROVIDING INFORMATION: Disclosure of this nformation is required by 30 U.S.C. 28f and 43 CFR Part 3830 for those qualified claimants wishing to take the small miner waiver allowed. Failure to supply the nformation required in this form to support the claimants certification of waiver rom payment of the otherwise required maintenance fees will result in the waiver proveing disallowed and the mining claims subject to forfeiture by BLM under 30 J.S.C. 28i. 	 This information is being collected t for a waiver from the payment of \$1 established in 30 U.S.C. 28f and the response to this request is required benefit. BLM would like you to know that yo Federal agency-sponsored information OMB control number. Public reporting burden for this for hours) per response, including ti maintaining data, and completing a regarding this burden estimate, or Department of the Interior, Bureau Information Collection Clearance Off St, N.W., Washington, D.C. 20240. 	o allow the BLM to deter 00 per mining claim or s implementing regulations in accordance with the sta u do not have to respond t n collection unless it displa m is estimated to averag me to reviewinstruction and reviewing_the form. any of L and Managements?	mine if you qualify ite maintenance fee at 43 CFR 3830. A atute to obtain your o this, or any other, ays a currently valid e 8 minutes (0.133 ons, gathering and Direct comments form, to the U.S.
AUX, 201.			

When Recorded Return DocumerII-U. B. Timm

P.O. Box 11468

Prescott, AZ 86304

Ame 356822

Check here is this is a change of address.

Telephone: <u>928-445-1917</u>

E-mail address:

AFFIDAVIT OF PERFORMANCE OF ANNUAL WORK 1. State of Arizona, County of <u>Yavapai</u> ss: 2. I (Name) <u>Bryan Timm</u> 3. Reside at (Address) <u>P.O. Box 11468</u> City <u>Prescott</u> <u>County Yavapai</u>

State <u>AZ</u> Zip <u>86304</u> being duly sworn, depose and say that I am a citizen of the United States, more than eighteen years of age, and that all of the facts set forth in this affidavit, subject to the provisions and penalties of 18 U.S.C. 1001 pertaining to the filing of false, fictitious, or fraudulent statements with the United States, are true and correct according to the best of my knowledge, information and belief. 4. Owner's name and address (If not shown in Items 1-3 above).

5. That I am personally acquainted with the mining claim(s). The work and improvements were made by and at the expense of the owner(s) of said claim(s). Said contiguous group of claims, listed on this document, are situated in the

Hassayampa

(optional) Mining District; Yavapai / Walker

County, Arizona.

Form: MCF108

SEP 0 3 2013

AT

BY:

1 of 2

Line No.	AMC NUMBER	CLAIM/SITE NAME	COUNTY RECORDER DATA (If available)	TWP	RNG	SEC
1	356822	Stons Hidde Hole	Book 3550 - Page 479	13 N	2 W	20/21 29/28
2	356823	Stons Roost #1 & 2	Book 3429 - Page 362	13 N	2 W	20/29
3	356824	Golden Venture # 1	Book 3096 - Page 774	12.5 N	2 W	26
4	356825	Crazy 8 # 1 - 2 - 3 - 4	Book 3304 - Page 9 & 10	13 N	2 W	32/33
5	356826	The Twins	Book 2890 - Page 051	12.5 N	2 W	25/26
6	356827	Lucky Kathy	Book 2890 - Page 053	13 N	2 W	32

			BLM Date Stamp		2013 AUS 12 PHOENIX, ARIE	BLM AZ STATE
1				· · · · · · · · · · · · · · · · · · ·		
						and a second second Second second second Second second
				e an de segund		
	· · · · · · · · · · · · · · · · · · ·			an M 1 Anna Anna Anna Anna Anna Anna Anna Anna		

6. That between the dates starting at 12 o'clock noon on September 1, 20 <u>12</u> and ending at 12 o'clock noon on September 1, 20 <u>13</u> at least \$ <u>125.00</u> dollars worth of work and improvements were done and performed upon said claim(s) or upon one or more of a contiguous group of claims for the benefit of all, wholly or partly outside of a contiguous group of claims for the benefit of all, not including the location work.

7. That the following persons were employed to perform the work and improvements described herein:

B. Timm and P. L. Heck

8

9

10

8. That the work and improvements performed were: Road repair & improvements, mineral exploration and

reclamation of disturbed areas.

9. Dated: 8-9-13 Signature: 12-17	Frinning states in the
SUBSCRIBED AND SWORN TO before me, a Notary F	Public, this <u>9</u> day of <u>Aug</u> 20 <u>13</u>
By: <u>Dripin I IMM</u> Notary Public <u>ADMIN HUM</u> My Commission Expires <u>0310912016</u>	RHONDA HICKS Notary Public - State of Arizona YAVAPAI COUNTY My Commission Expires March 9, 2016
Bureau of Land Management Arizona State Office www.az.blm.gov	No. of Claims: $4 \times 10 = 460.22$ Check No.: $153 \ge 1$ Init. 44 Receipt No.: 285375 For BLM Use Only
	Form: MCF108

Form: MCF108 Revised Jan. 2006 Page 2 of 2

This form is available from the Arizona Department of Mines & Mineral Resources and may be reproduced.

8/9/2013

PHOENIX, ARIZON:

212

्र

Stons Hidde Hole AMC 356822

Stons Roost # 1 & 2 AMC 356823

Golden Venture # 1 AMC 356824

Crazy 8 # 1-2-3-4 AMC 356825

The Twins AMC 356826


Lucky Kathy AMC 356827

J & B Mining Claim AMC 335414

Please send copies of the Stons Hidde Hole, Stons Roost # 1&2, Golden Venture # 1, Crazy 8 # 1-2-3-4, The Twins, Luck Kathy, and J & B Mining Claim Affidavit of Performance of annual Work and Maintenance Fee Waiver Certification with their new 2012 BLM stamps on them.

Thank you! Bry 1.,


B. Timm P.O. Box 11468 Prescott, AZ. 86304 928 445-1917



RECEIVED BLM A7 STITE OFFICE 2013 AUG 1.2 PM 2: 56 PHOFENX ADDAMA



Bureau of Land Management Arizona State Office One North Central Avenue Suite 800 Phoenix, Arizona 85004-2203



When Recorded Return Document to: B. Timm P.O. Box 11468

Prescott, AZ 86304

Amc 356822 Amc 335414

Check here is this is a change of address. Telephone: 928-445-1917 E-mail address:

AFFIDAVIT OF PERFORMANCE OF ANNUAL WORK

1. State of Arizona, County of <u>Yavapai</u> ss:	BLM			~	22
2. I (Name) <u>Bryan Timm</u>	Date Stamp		HO	~~~	
3. Reside at (Address) <u>P.O. Box 11468</u>	Stamp		-	AUG	RE
			X	F	CEIN
City <u>Prescott</u> County <u>Yavapai</u>			N N N	U	E OF
State <u>AZ</u> Zip <u>86304</u> being duly sworn, depose and say that I am a eighteen years of age, and that all of the facts set forth in this affidavit, subject U.S.C. 1001 pertaining to the filing of false, fictitious, or fraudulent statement correct according to the best of my knowledge, information and belief.	act to the	nroviniona	andma	m a lain a	10

4. Owner's name and address (If not shown in Items 1-3 above).

5. That I am personally acquainted with the mining claim(s). The work and improvements were made by and at the expense of the owner(s) of said claim(s). Said contiguous group of claims, listed on this document, are situated in the

Line No.	AMC NUMBER	CLAIM/SITE NAME	COUNTY RECORDER DATA (If available)	TWP	RNG	SEC
1	356822	Stons Hidde Hole	Book 3550 - Page 479	13 N	2 W	20/21 29/28
2	356823	Stons Roost # 1 & 2	Book 3429 - Page 362	13 N	2 W	20/29
3	356824	Golden Venture # 1	Book 3096 - Page 774	12.5 N	2 W	26
4	356825	Crazy 8 # 1 - 2 - 3 - 4	Book 3304 - Page 9 & 10	13 N	2 W	32/33
5	356826	The Twins	Book 2890 - Page 051	12.5 N	2 W	25/26
6	356827	Lucky Kathy	Book 2890 - Page 053	13 N	2 W	32

Form: MCF108 Revised Jan. 2006 Page 1 of 2

Hassayampa (optional) Mining District: Yayanai / Walker County Arizona

	BLM Date Stamp		PHOENIX, ARIZON	2012 AUG 14 P 3:	BLM AZ STATE OFFICE
		ľ.	1000	24	â
5			2.12.22		
			. In the second		

6. That between the dates starting at 12 o'clock noon on September 1, 20 <u>11</u> and ending at 12 o'clock noon on September 1, 20 <u>12</u> at least \$ <u>125.00</u> dollars worth of work and improvements were done and performed upon said claim(s) or upon one or more of a contiguous group of claims for the benefit of all, wholly or partly outside of a contiguous group of claims for the benefit of all, not including the location work.

7. That the following persons were employed to perform the work and improvements described herein: ____

B. Timm, and P. L. Heck

7

8

9

10

8. That the work and improvements performed were: <u>Road repair & improvements, mineral exploration and</u>

reclamation of disturbed areas.

9. Dated: 8/13/2012 Signature: Brym C.	- (min
SUBSCRIBED AND SWORN TO before me, a Notary P	ublic, this 13774 day of 202
By: BRYAN TIMM Notary Public	Miguel/Espinoza Notary Public Yavapai County, Arizona My Comm. Expires February 27, 2016
My Commission Expires 2/27//6	
Bureau of Land Management Arizona State Office www.az.blm.gov	No. of Claims: $4 x \$10 = (e0.)$ Check No.: 157 Init. 44 Receipt No.: 263097 / For BLM Use Only

Form: MCF108 Revised Jan. 2006 Page 2 of 2

This form is available from the Arizona Department of Mines & Mineral Resources and may be reproduced.

When Recorded Return Document to: B. Timm P.O. Box 11468

Prescott, AZ 86304

Check here is this is a change of address.
 Telephone: <u>928-445-1917</u>
 E-mail address:

AFFIDAVIT OF PERFORMANCE OF ANNUAL WORK

1. State of Arizona, County of <u>Yavapai</u> ss:	
2. I (Name) _ Bryan Timm	BLM Date Stamp Z G 12
3. Reside at (Address) <u>P.O. Box 11468</u>	ECELY STATE
City <u>Prescott</u> County <u>Yavapai</u>	
State <u>AZ_Zip 86304</u> being duly sworn, depose and say that I ar	m a citizen of the United States more than

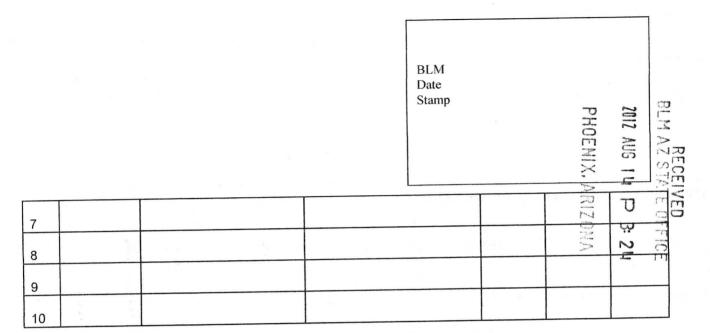
eighteen years of age, and that all of the facts set forth in this affidavit, subject to the provisions and penalties of 18 U.S.C. 1001 pertaining to the filing of false, fictitious, or fraudulent statements with the United States, are true and correct according to the best of my knowledge, information and belief. 4. Owner's name and address (If not shown in Items 1-3 above).

5. That I am personally acquainted with the mining claim(s). The work and improvements were made by and at the expense of the owner(s) of said claim(s). Said contiguous group of claims, listed on this document, are situated in the

San Domingo (optional) Mining District: Maricopa County, Arizona. AMC COUNTY RECORDER Line CLAIM/SITE NAME TWP RNG SEC NUMBER DATA (If available) No. 1 335414 J & B Mining Claim 96-0223106 7N 4 W 24 2 3 4 5 6

Form: MCF108 Revised Jan. 2006 ENTERED INTO COMPUTER

AFFIDAVIT OF PERFORMANCE OF ANNUAL WORK - page 2



6. That between the dates starting at 12 o'clock noon on September 1, 20 <u>11</u> and ending at 12 o'clock noon on September 1, 20 <u>12</u> at least \$ <u>125.00</u> dollars worth of work and improvements were done and performed upon said claim(s) or upon one or more of a contiguous group of claims for the benefit of all, wholly or partly outside of a contiguous group of claims for the benefit of all, not including the location work.

7. That the following persons were employed to perform the work and improvements described herein:

B. Timm and P.L. Heck

8. That the work and improvements performed were: <u>Road repair & improvements, mineral exploration and</u>

reclamation of disturbed areas.

/	
9. Dated: <u>8/13/2012</u> Signature:	r (-(main and a state of the st
SUBSCRIBED AND SWORN TO before me, a N	lotary Public, this 13774 day of AUGUST 20_12
By: BRYAN TIMM Notary Public My Commission Expires 2/27/16	Miguel/Espinoza Notary Public Yavapai County, Arizona My Comm. Expires February 27, 2016
	1 00 \$10 00
Bureau of Land Management Arizona State Office www.az.bim.gov	No. of Claims: $1 \times \$10 = \10.55 Check No.: 1551 Init. 4.4 Receipt No.: 263097 For BLM Use Only

Form: MCF108 Revised Jan. 2006 Page 2 of 2

This form is available from the Arizona Department of Mines & Mineral Resources and may be reproduced.

8/13/2012

Stons Hidde Hole AMC 356822

2

Stons Roost # 1 & 2 AMC 356823

Golden Venture # 1 AMC 356824

Crazy 8 # 1-2-3-4 AMC 356825

The Twins AMC 356826

Lucky Kathy AMC 356827

J & B Mining Claim AMC 335414

Please send copies of the Stons Hidde Hole, Stons Roost # 1&2, Golden Venture # 1, Crazy 8 # 1-2-3-4, The Twins, Luck Kathy, and J & B Mining Claim Affidavit of Performance of annual Work and Maintenance Fee Waiver Certification with their new 2012 BLM stamps on them.

Thank you! Buy

B. Timm P.O. Box 11468 Prescott, AZ. 86304 928 445-1917 BLM AZ STATE OFFICE 2012 AUG 14 P 3: 23 PHOENIX, ARIZONA **--**-

• ~

~

RECEIVED RECEIVED 2012 AUG ILL P 3: 24 PHOENIX, ARIZONA

AMC 335414 Amc356822

UNITED STATES DEPARTMENT OF THE INTERIOR BUREAU OF LAND MANAGEMENT

MAINTENANCE FEE WAIVER CERTIFICATION

\$

FORM APPROVED OMB NO. 1004-0114 Expires: December 31, 2006

SEE INSTRUCTIONS ON REVERSE

1. This small miner waiver is filed for the assessment year beginning at noon on September 1, 2012 and ending at noon on September 1, 2013 .

- The undersigned and all related parties owned ten or fewer mining claims, mill, or tunnel sites located and maintained on Federal lands in the United States of America on September 1, <u>2012</u>.
- 3. The undersigned have performed the assessment work **required by law** for each mining claim listed **prior to filing this waiver** and understand that by filing this form; an affidavit of assessment work **must** be recorded by the December 30th following the filing of this waiver.
- 4. The undersigned understand that if the assessment work obligation has not yet come due under 30 U.S.C. 28 (for those claims in their first assessment year only); a notice of intent to hold reciting this condition **must** be recorded by the December 30th following the filing of this waiver.
- 5. The undersigned understand that mill and tunnel sites may also be listed upon this waiver and be waived from payment of the maintenance fee; and that a notice of intent to hold for these sites is required to be recorded by the December 30th immediately following the filing of this waiver.
- 6. The understand and acknowledge that pursuant to 43 U.S.C. 1212 and 18 U.S.C. 1001; the filing or recording of a false, fictitious, or fraudulent document with the Bureau of Land Management may result in a fine of up to \$250,000, a prison term not to exceed five years, or both.

7. The mining claims, mill or tunnel sites for which this waiver from payment of the maintenance fees is requested are:

CLUDIOR COM

	CLAIM OK SITE NAME		BLM RECORDATION SERIAL NUMBER				
1. STONS HIDDE HO	DLE			✓	✓ AMC 356822		
2.							
3.		****					
4.							
5.							
6.							
7.							
8.							
9.							
10.							
The owner(s) (claimants B. TIMM (O		e mining claims a - Please Print)	nd sites are:	Bry	(Owner's Signature)		
P.O. BOX 11468							
	(Street or	P.O. Box)					
PRESCOTT		ARIZONA	86304				
(City)		(State)	(Zip Code)				
B.ALBRIGHT				B.A	llrrytt (Owner's Signature)		
	wner's Name	- Please Print)			(Owner's Signature)		
P.O. BOX 11468	(Street or)	DO Daw)				~	
PRESCOTT	(Succe of)		0(201		σ	2012	
(City)	- Ch	ARIZONA (State)	86304 (Zip Code)		Н		
E S	- 52				PHOENIX.	AUG I	
arresta desta	wnor's Nomo	- Please Print)				CEI STA	
	wher's tvame	- Please Print)			(Owner's Signature)	D THE	
4 1 1 1 1 1 1 1 1 1 1 1 1 1 1 1 1 1 1 1	(Street or I	P.O. Box)			(Owner's Signature)	₩ 7	
(City)		(State)	(Zip Code)		N	ICE	
(Continued on page 2)				8/3-	/2012 TS OMPUTER	· · · · · · · · · · · · · · · · · · ·	

			1999-1999 - Martine Coop - Harrison Am
(Owner's Name - Please Print)	(Own	er's Signature)	
(Street or P.O. Box)	(City)	(State)	(Zip Code)
(Owner's Name - Please Print)	(Own	er's Signature)	
(Street or P.O. Box)	(City)	(State)	(Zip Code)
(Owner's Name - Please Print)	(Owno	er's Signature)	
(Street or P.O. Box)	(City)	(State)	(Zip Code)
(Owner's Name - Please Print)	(Owne	er's Signature)	
(Street or P.O. Box)	(City)	(State)	(Zip Code)
INSTRU	UCTIONS		
 This certification is made under the provisions of § 1744 of Title 43 and § 28-28k of Title 30 of the United States Code; and the regulations thereunder (43 CFR Part 3830). The claimant(s) must fill in the dates in paragraph 1 for the beginning and ending of the assessment year for which this waiver is sought. The claimant(s) must fill in the date in paragraph 2 for the beginning of the assessment year for which this waiver is sought. All claim and site names and Bureau of Land Management (BLM) serial numbers must be listed for the mining claims, mill sites, and tunnel sites for which the waiver is sought. All owners of the mining claims, mill sites, and tunnel sites and their addresses must be given. This waiver form must be signed by all the claimants or their designated agent, in original form. If an agent is designated, a notarized designation of agent, signed by all of the claimants with proper address given, must be submitted with this waiver. 	 This form must be filed no assessment year in the BLM St recorded, or the waiver cannot I waiver for the assessment year 1999, you must qualify for an 1999, in the proper BLM State C For all mining claims which r affidavit of labor on or before filing of this waiver. For all o record a notice of intent to hold following the filing of this waive Mill and tunnel sites may also payment of the maintenance fe required to be filed by the Decer 	require assessment work, y the December 30th immed ther mining claims or site d on or before the Decemb er. be listed upon this waiver the. A notice of intent to h	ou must record an iately following the swaived, you must er 30th immediately and be waived from old for these sites is
NOTICE/BURDEN	HOURS STATEMENT		
The Privacy Act of 1974, <i>as amended</i> , and the regulation in 43 CFR 2.48(d) provide that you be furnished the following information in connection with the information required by this certification of waiver from rental fees. AUTHORITY: 30 U.S.C. 28-28k; 43 U.S.C. 1201, 1457, 1740, and 1744; and 43 CFR 3830.	The Paperwork Reduction Act of 19 This information is being collected for a waiver from the payment of \$ established in 30 U.S.C. 28f and the response to this request is required benefit.	to allow the BLM to deter 5100 per mining claim or s implementing regulations in accordance with the st	mine if you qualify ite maintenance fee at 43 CFR 3830. A atute to obtain your
 PRINCIPLE PURPOSE: This information is to be used to verify that the owner(s) (claimants) of a mining claim has complied with 30 U.S.C. 28f and is entitled to perform assessment work in lieu of paying the maintenance fee for the mining claims listed on this form. ROUTINE USE: (1)Adjudication of the claimant(s) certification of waiver from paying the maintenance fee otherwise required by 30 U.S.C. 28f. (2) Disclosure may be made to appropriate Federal agencies when location is made within the agency's geographic area of responsibility. (3) Information from the record and/or the record will be transferred to the appropriate Federal, State, or local agency, or a member of the public in response to a specific request for pertinent information. (4) Information may also be provided to the Department of Justice or in a proceeding before a court or adjudicative body; or to Federal, State, local or foreign agencies when needed for enforcement of civil or criminal codes or applicable regulations concerning tille rights upon the public land. EFFECT OF NOT PROVIDING INFORMATION: Disclosure of this information is required by 30 U.S.C. 28f and 43 CFR Part 3830 for those qualified claimants wishing to take the small miner waiver allowed. Failure to supply the information required in this form to support the claimants certification of waiver from payment of the otherwise required maintenance fees will result in the waiver being disallowed and the mining claims subject to forfeiture by BLM under 30 U.S.C. 28i. 	BLM would like you to know that y Federal agency-sponsored information OMB control number. Public reporting burden for this for hours) per response, including the maintaining data, and completing regarding this burden estimate, o Department of the Interior, Burea Information Collection Clearance O St., N.W., Washington, D.C. 20240. FOR OFF	on collection unless if displ orm is estimated to averag time to review instruction and reviewing the form, r any other aspect of this u of Land Management.	ays a currently valid ons, gathering and Direct comments is form, to the U.S. 1004-0114) Bureau

. .

;

UNITED STATES DEPARTMENT OF THE INTERIOR BUREAU OF LAND MANAGEMENT

MAINTENANCE FEE WAIVER CERTIFICATION

FORM APPROVED OMB NO. 1004-0114 Expires: December 31, 2006

SEE INSTRUC	CTIONS ON	REVERSE
-------------	-----------	---------

1. This small miner waiver is filed for the assessment year beginning at noon on September 1, 2012 and ending at noon on September 1, 2013 .

- 2. The undersigned and all related parties owned ten or fewer mining claims, mill, or tunnel sites located and maintained on Federal lands in the United States of America on September 1, 2012.
- 3. The undersigned have performed the assessment work **required by law** for each mining claim listed **prior to filing this waiver** and understand that by filing this form; an affidavit of assessment work **must** be recorded by the December 30th following the filing of this waiver.
- 4. The undersigned understand that if the assessment work obligation has not yet come due under 30 U.S.C. 28 (for those claims in their first assessment year only); a notice of intent to hold reciting this condition **must** be recorded by the December 30th following the filing of this waiver.
- 5. The undersigned understand that mill and tunnel sites may also be listed upon this waiver and be waived from payment of the maintenance fee; and that a notice of intent to hold for these sites is required to be recorded by the December 30th immediately following the filing of this waiver.
- 6. The undersigned understand and acknowledge that pursuant to 43 U.S.C. 1212 and 18 U.S.C. 1001; the filing or recording of a false, fictitious, or fraudulent document with the Bureau of Land Management may result in a fine of up to \$250,000, a prison term not to exceed five years, or both.

	CLAIM OR SITE NAME		BLM RECORDATION SERIAL NUMBER	
1. STONS ROOST # 1 & 2	DNS ROOST # 1 & 2		AMC 356823	
2.				
3.				
4.				
5.		1		
6.				
7.				
8.				
9.				
10.				
P.O. BOX 11468	e above mining claims and s Name - Please Print) reet or P.O. Box)	sites are:	She	(Owner's Signature)
PRESCOTT		86304		
(City)	(State)	(Zip Code)		
B. TIMM (Owner's	s Name - Please Print)		Bu	(Owner's Signature)
P.O. BOX 11468				
(Sti PRESCOTT (City)	reet or P.O. Box) <u>ARIZONA</u> (State)	86304 (Zip Code)		PHOEN AZ
(Owner)	s Name - Please Print) reet or P.O. Box)			(Owner's Signature)
(City)	(State)	(Zip Code)		P 3 2
(Continued on page 2)		ENT	8/3 ERED INTC	COMPUTER

	21-10 - 21-17 2000 servers ave		0.154
(Owner's Name - Please Print)	(Owne	er's Signature)	่า≊่องใ⊂่อนมุยมา
(Street or P.O. Box)	(City)	(State)	(Zip Code)
(Owner's Name - Please Print)	(Owne	er's Signature)	in p
(Street or P.O. Box)	(City)	(State)	(Zip Code)
(Owner's Name - Please Print)	(Owne	er's Signature)	
(Street or P.O. Box)	(City)	(State)	(Zip Code)
(Owner's Name - Please Print)	(Owne	er's Signature)	
(Street or P.O. Box)	(City)	(State)	(Zip Code)
INSTRU	CTIONS		
 This certification is made under the provisions of § 1744 of Title 43 and § 28-28k of Title 30 of the United States Code; and the regulations thereunder (43 CFR Part 3830). The claimant(s) must fill in the dates in paragraph 1 for the beginning and ending of the assessment year for which this waiver is sought. The claimant(s) must fill in the date in paragraph 2 for the beginning of the assessment year for which this waiver is sought. All claim and site names and Bureau of Land Management (BLM) serial numbers must be listed for the mining claims, mill sites, and tunnel sites for which the waiver is sought. All owners of the mining claims, mill sites, and tunnel sites and their addresses must be given. This waiver form must be signed by all the claimants or their designated agent, in original form. If an agent is designated, a notarized designation of agent, signed by all of the claimants with proper address given, must be submitted with this waiver. 	 This form must be filed no assessment year in the BLM Sta recorded, or the waiver cannot be waiver for the assessment year 1999, you must qualify for and 1999, in the proper BLM State O For all mining claims which re affidavit of labor on or before to filing of this waiver. For all or record a notice of intent to hold following the filing of this waived Mill and tunnel sites may also be payment of the maintenance fer required to be filed by the Decent 	the Office where the minim be granted by the BLM. (f 2000, which begins at no d file for a waiver no late office). equire assessment work, y the December 30th immed ther mining claims or site d on or before the December. be listed upon this waiver e. A notice of intent to h	g claims or sites are example: to obtain a oon on September 1, er than September 1, you must record an diately following the s waived, you must ber 30th immediately and be waived from old for these sites is
NOTICE/BURDEN H	HOURS STATEMENT		
The Privacy Act of 1974, <i>as amended</i> , and the regulation in 43 CFR 2.48(d) provide that you be furnished the following information in connection with the information required by this certification of waiver from rental fees. AUTHORITY: 30 U.S.C. 28-28k; 43 U.S.C. 1201, 1457, 1740, and 1744; and 43 CFR 3830.	The Paperwork Reduction Act of 19 This information is being collected for a waiver from the payment of \$ established in 30 U.S.C. 28f and the response to this request is required benefit.	to allow the BLM to dete 100 per mining claim or implementing regulations	ermine if you qualify site maintenance fee at 43 CFR 3830. A
PRINCIPLE PURPOSE: This information is to be used to verify that the owner(s) (claimants) of a mining claim has complied with 30 U.S.C. 28f and is entitled to perform assessment work in lieu of paying the maintenance fee for the mining claims listed on this form.	BLM would like you to know that y Federal agency-sponsored informatic OMB control number.	ou do not have to respond on collection unless it disp	to this, or any other, lays a currently valid
ROUTINE USE: (1)Adjudication of the claimant(s) certification of waiver from paying the maintenance fee otherwise required by 30 U.S.C. 28f. (2) Disclosure may be made to appropriate Federal agencies when location is made within the agency's geographic area of responsibility. (3) Information from the record and/or the record will be transferred to the appropriate Federal, State, or local agency, or a member of the public in response to a specific request for pertinent information. (4) Information may also be provided to the Department of Justice or in a	Public reporting burden for this for hours) per response, including t maintaining data, and completing regarding this burden estimate, of Department of the Interior, Burea Information Collection Clearance O St., N.W., Washington, D.C. 20240.	time to review instruction and reviewing the form r any other aspect of this to of Land Management,	ons, gathering and Direct comments form, to the U.S. (1004-0114) Bureau
proceeding before a court or adjudicative body; or to Federal, State, local or foreign agencies when needed for enforcement of civil or criminal codes or applicable regulations concerning title rights upon the public land.	FOR OFF	ICIAL USE ONLY	A
EFFECT OF NOT PROVIDING INFORMATION: Disclosure of this information is required by 30 U.S.C. 28f and 43 CFR Part 3830 for those qualified claimants wishing to take the small miner waiver allowed. Failure to supply the information required in this form to support the claimants certification of waiver from payment of the otherwise required maintenance fees will result in the waiver being disallowed and the mining claims subject to forfeiture by BLM under 30 U.S.C. 28i.		ENIX, ARIZON	RECEIVED Z STATE OFFI

UNITED STATES DEPARTMENT OF THE INTERIOR BUREAU OF LAND MANAGEMENT

MAINTENANCE FEE WAIVER CERTIFICATION



FORM APPROVED OMB NO. 1004-0114 Expires: December 31, 2006

.....

SEE INSTRUCTIONS ON REVERSE

1. This small miner waiver is filed for the assessment year beginning at noon on September 1, 2012 and ending at noon on September 1, 2013 .

- The undersigned and all related parties owned ten or fewer mining claims, mill, or tunnel sites located and maintained on Federal lands in the United States of America on September 1, 2012.
- The undersigned have performed the assessment work required by law for each mining claim listed prior to filing this waiver and understand that by filing this form; an affidavit of assessment work must be recorded by the December 30th following the filing of this waiver.
- 4. The understand understand that if the assessment work obligation has not yet come due under 30 U.S.C. 28 (for those claims in their first assessment year only); a notice of intent to hold reciting this condition **must** be recorded by the December 30th following the filing of this waiver.
- 5. The undersigned understand that mill and tunnel sites may also be listed upon this waiver and be waived from payment of the maintenance fee; and that a notice of intent to hold for these sites is required to be recorded by the December 30th immediately following the filing of this waiver.
- 6. The undersigned understand and acknowledge that pursuant to 43 U.S.C. 1212 and 18 U.S.C. 1001; the filing or recording of a false, fictitious, or fraudulent document with the Bureau of Land Management may result in a fine of up to \$250,000, a prison term not to exceed five years, or both.

CLAIM OR SITE NAME		BLM RECORDA	BLM RECORDATION SERIAL NUMBER	
1. GOLDEN VENTURE # 1	GOLDEN VENTURE # 1			
2.				
3.				
4.				
5.				
6.				
7.				
8.				
9.				
10.				
The owner(s) (claimants) of the above mining claims a S. A. MUELLER (Owner's Name - Please Print)	nd sites are:	<u>Sharon</u> a v (Owner's Signat	mueller	
P.O. BOX 11468				
(Street or P.O. Box)	0.0001			
PRESCOTT ARIZONA (City) (State)	86304 (Zip Code)			
B. TIMM (Owner's Name - Please Print)		Bryn (Owner's Signat	ure)	
P.O. BOX 11468 (Street or P.O. Box)				
PRESCOTT ARIZONA (City) (State)	86304 (Zip Code)	PHO		
J. L. TIMM		Juchi L. Timer (Owner's Signat	AUG L	
(Owner's Name - Please Print) P.O. BOX 11468				
Image: PRESCOTT Image: Control of the second s	86304 (Zip Code)	ARIZONA	OFFICE	
(Continued on page 2)	FNI	8/30/2012 TA		

(Owner's Name - Please Print)	(Owne	r's Signature)	¥
(Street or P.O. Box)	(City)	(State)	(Zip Code)
(Owner's Name - Please Print)	(Owne	r's Signature)	
(Street or P.O. Box)	(City)	(State)	(Zip Code)
(Owner's Name - Please Print)	(Owne	r's Signature)	
(Street or P.O. Box)	(City)	(State)	(Zip Code)
(Owner's Name - Please Print)	(Owne	r's Signature)	· · · · · · · · · · · · · · · · · · ·
(Street or P.O. Box)	(City)	(State)	(Zip Code)
INSTRU	ICTIONS		
 This certification is made under the provisions of § 1744 of Title 43 and § 28-28k of Title 30 of the United States Code; and the regulations thereunder (43 CFR Part 3830). The claimant(s) must fill in the dates in paragraph 1 for the beginning and ending of the assessment year for which this waiver is sought. The claimant(s) must fill in the date in paragraph 2 for the beginning of the assessment year for which this waiver is sought. All claim and site names and Bureau of Land Management (BLM) serial numbers must be listed for the mining claims, mill sites, and tunnel sites for which the waiver is sought. All owners of the mining claims, mill sites, and tunnel sites and their addresses must be given. This waiver form must be signed by all the claimants or their designated agent, in original form. If an agent is designated, a notarized designation of agent, signed by all of the claimants with proper address given, must be submitted with this waiver. 	 This form must be filed no lassessment year in the BLM Starecorded, or the waiver cannot b waiver for the assessment year 1999, you must qualify for and 1999, in the proper BLM State O For all mining claims which reaffidavit of labor on or before t filing of this waiver. For all of record a notice of intent to hold following the filing of this waive Mill and tunnel sites may also b payment of the maintenance fee required to be filed by the Decert 	equire assessment work, the December 30th immed ther mining claims or site l on or before the Decemb er.	you must record an diately following the es waived, you must er 30th immediately
NOTICE/BURDEN I	HOURS STATEMENT		
The Privacy Act of 1974, <i>as amended</i> , and the regulation in 43 CFR 2.48(d) provide that you be furnished the following information in connection with the information required by this certification of waiver from rental fees. AUTHORITY: 30 U.S.C. 28-28k; 43 U.S.C. 1201, 1457, 1740, and 1744; and 43 CFR 3830.	The Paperwork Reduction Act of 199 This information is being collected for a waiver from the payment of \$ established in 30 U.S.C. 28f and the response to this request is required benefit.	to allow the BLM to dete 100 per mining claim or implementing regulations	ermine if you qualify site maintenance fee s at 43 CFR 3830. A
PRINCIPLE PURPOSE: This information is to be used to verify that the owner(s) (claimants) of a mining claim has complied with 30 U.S.C. 28f and is entitled to perform assessment work in lieu of paying the maintenance fee for the mining claims listed on this form.	BLM would like you to know that you federal agency-sponsored informatic OMB control number.	ou do not have to respond on collection unless it disp	to this, or any other, lays a currently valid
ROUTINE USE: (1)Adjudication of the claimant(s) certification of waiver from paying the maintenance fee otherwise required by 30 U.S.C. 28f. (2) Disclosure may be made to appropriate Federal agencies when location is made within the agency's geographic area of responsibility. (3) Information from the record and/or the record will be transferred to the appropriate Federal, State, or local agency, or a member of the public in response to a specific request for pertinent information. (4) Information may also be provided to the Department of Justice or in a proceeding before a court or adjudicative body: or to Federal, State, local or	Public reporting burden for this fo hours) per response, including t maintaining data, and completing regarding this burden estimate, or Department of the Interior, Burea Information Collection Clearance Of St., N.W., Washington, D.C. 20240.	ime to review instruct and reviewing the form r any other aspect of thi u of Land Management, fficer (WO-630), Mail Sto	ions, gathering and Direct comments
applicable regulations concerning title rights upon the public land.	FOR OFFI	ICIAL USE ONLY	REC
EFFECT OF NOT PROVIDING INFORMATION: Disclosure of this information is required by 30 U.S.C. 28f and 43 CFR Part 3830 for those qualified claimants wishing to take the small miner waiver allowed. Failure to supply the information required in this form to support the claimants certification of waiver from payment of the otherwise required maintenance fees will result in the waiver being disallowed and the mining claims subject to forfeiture by BLM under 30 U.S.C. 28i.	ed i Lesion - Chidab Lesion - Specific	14 P 3 24 X. ARIZONA	TATE OFFICE

/

(Form 3830-2, page 2)

, ·

;

UNITED STATES DEPARTMENT OF THE INTERIOR BUREAU OF LAND MANAGEMENT

MAINTENANCE FEE WAIVER CERTIFICATION



FORM APPROVED OMB NO. 1004-0114 Expires: December 31, 2006

1. This small miner waiver is filed for the assessment year beginning at noon on September 1, 2012 and ending at noon on September 1, 2013

2. The undersigned and all related parties owned ten or fewer mining claims, mill, or tunnel sites located and maintained on Federal lands in the United States of America on September 1, 2012.

3. The undersigned have performed the assessment work required by law for each mining claim listed prior to filing this waiver and understand that by filing this form; an affidavit of assessment work must be recorded by the December 30th following the filing of this waiver.

4. The undersigned understand that if the assessment work obligation has not vet come due under 30 U.S.C. 28 (for those claims in their first assessment year only); a notice of intent to hold reciting this condition must be recorded by the December 30th following the filing of this waiver.

5. The undersigned understand that mill and tunnel sites may also be listed upon this waiver and be waived from payment of the maintenance fee; and that a notice of intent to hold for these sites is required to be recorded by the December 30th immediately following the filing of this waiver.

6. The understand and acknowledge that pursuant to 43 U.S.C. 1212 and 18 U.S.C. 1001; the filing or recording of a false, fictitious, or fraudulent document with the Bureau of Land Management may result in a fine of up to \$250,000, a prison term not to exceed five years, or both.

7. The mining claims, mill or tunnel sites for which this waiver from payment of the maintenance fees is requested are:

1. CRAZY 8 # 1 - 2 - 3 - 4	/ AMC 356825
2.	
2.	
3.	
4.	
5.	
6.	
7.	
8.	
9.	
10.	
The owner(s) (claimants) of the above mining claims and sites are:	SP - C loo - D
S. A. MUELLER (Owner's Name - Please Print)	(Owner's Signature)
P.O. BOX 11468	
(Street or P.O. Box)	
PRESCOTT ARIZONA 86304 (City) (State) (Zip Code)	
P. L. HECK	Y.J. Deck
(Owner's Name - Please Print)	(Owner's Signature)
P.O. BOX 11468 (Street or P.O. Box)	PHOE PHOE
PRESCOTT ARIZONA 86304	H II M
(City) (State) (Zip Code)	PHOENIX.
B. TIMM	Bun T. The E
(Owner's Name - Please Print)	(Owner's Signature)
P.O. BOX 11468	
(Street or P O Box)	IZONA
PRESCOTT ARIZONA 86304	NA 21 CE
(City) (State) (Zip Code)	
(Continued on page 2)	8/30/2012 18

VIERED INTO COMPUTER

	Aut of	Tim	
J. L. TIMM (Owner's Name - Please Print)	Jachen X.	ner's Signature)	
	v		96204
P.O. BOX 11468 (Street or P.O. Box)	PRESCOTT (City)	ARIZONA (State)	<u>86304</u> (Zip Code)
(Owner's Name - Please Print)	(Ow	ner's Signature)	
(Street or P.O. Box)	(City)	(State)	(Zip Code)
(Owner's Name - Please Print)	(Ow	ner's Signature)	
(Street or P.O. Box)	(City)	(State)	(Zip Code)
(Owner's Name - Please Print)	(Ow	ner's Signature)	
(Street or P.O. Box)	(City)	(State)	(Zip Code)
 This certification is made under the provisions of § 1744 of Title 43 and § 28-28k of Title 30 of the United States Code; and the regulations thereunder (43 CFR Part 3830). The claimant(s) must fill in the dates in paragraph 1 for the beginning and ending of the assessment year for which this waiver is sought. The claimant(s) must fill in the date in paragraph 2 for the beginning of the assessment year for which this waiver is sought. All claim and site names and Bureau of Land Management (BLM) serial numbers must be listed for the mining claims, mill sites, and tunnel sites for which the waiver is sought. All owners of the mining claims, mill sites, and tunnel sites and their addresses must be given. This waiver form must be signed by all the claimants or their designated agent, in original form. If an agent is designated, a notarized designation of agent, signed by all of the claimants with proper address given, must be submitted with this waiver. 	 This form must be filed no assessment year in the BLM 1 recorded, or the waiver canno waiver for the assessment ye 1999, you must qualify for a 1999, in the proper BLM State For all mining claims which affidavit of labor on or befor filing of this waiver. For all record a notice of intent to he following the filing of this wa Mill and tunnel sites may als payment of the maintenance required to be filed by the Decord 	t be granted by the BLM. ar 2000, which begins at r and file for a waiver no la Office). require assessment work, e the December 30th imm other mining claims or si old on or before the Decen iver.	(Example: to obtain a noon on September 1, ter than September 1, , you must record an ediately following the tes waived, you must aber 30th immediately er and be waived from hold for these sites is
NOTICE/BURDEN H	OURS STATEMENT		
The Privacy Act of 1974, <i>as amended</i> , and the regulation in 43 CFR 2.48(d) provide that you be furnished the following information in connection with the information required by this certification of waiver from rental fees. AUTHORITY: 30 U.S.C. 28-28k; 43 U.S.C. 1201, 1457, 1740, and 1744; and 43 CFR 3830.	The Paperwork Reduction Act of This information is being collect for a waiver from the payment of established in 30 U.S.C. 28f and t response to this request is requir benefit.	ed to allow the BLM to de f \$100 per mining claim o the implementing regulation	termine if you qualify r site maintenance fee ns at 43 CFR 3830. A
PRINCIPLE PURPOSE: This information is to be used to verify that the owner(s) (claimants) of a mining claim has complied with 30 U.S.C. 28f and is entitled to perform assessment work in lieu of paying the maintenance fee for the	BLM would like you to know that Federal agency-sponsored informa OMB control number.	t you do not have to respon ation collection unless it dis	d to this, or any other, plays a currently valid
 mining claims listed on this form. ROUTINE USE: (1)Adjudication of the claimant(s) certification of waiver from paying the maintenance fee otherwise required by 30 U.S.C. 28f. (2) Disclosure may be made to appropriate Federal agencies when location is made within the agency's geographic area of responsibility. (3) Information from the record and/or the record will be transferred to the appropriate Federal, State, or local agency, or a member of the public in response to a specific request for pertinent information. (4) Information may also be provided to the Department of Justice or in a proceeding before a court or adjudicative body; or to Federal, State, local or 	Public reporting burden for this hours) per response, including maintaining data, and completi regarding this burden estimate, Department of the Interior, Bur Information Collection Clearance St., N.W., Washington, D.C. 20240.	g time to review instructing and reviewing the for or any other aspect of the aspect o	tions, gathering and m. Direct comments is form, to the U.S. (1004-0114) Bureau stop 404 LS, 1849 C
Foreign agencies when needed for enforcement of civil or criminal codes or applicable regulations concerning title rights upon the public land. EFFECT OF NOT PROVIDING INFORMATION: Disclosure of this information is required by 30 U.S.C. 28f and 43 CFR Part 3830 for those qualified claimants wishing to take the small miner waiver allowed. Failure to supply the information required in this form to support the claimants certification of waiver from payment of the otherwise required maintenance fees will result in the waiver being disallowed and the mining claims subject to forfeiture by BLM under 30 U.S.C. 28i.	FOR OF	FICIAL USE ONLY P 3 24	IVED TE OFFIC

; ;

UNITED STATES DEPARTMENT OF THE INTERIOR BUREAU OF LAND MANAGEMENT

MAINTENANCE FEE WAIVER CERTIFICATION



FORM APPROVED OMB NO. 1004-0114 Expires: December 31, 2006

SEE INSTRUCTIONS ON REVERSE

1. This small miner waiver is filed for the assessment year beginning at noon on September 1, 2012 and ending at noon on September 1, 2013 .

2. The undersigned and all related parties owned ten or fewer mining claims, mill, or tunnel sites located and maintained on Federal lands in the United States of America on September 1, 2012.

3. The undersigned have performed the assessment work **required by law** for each mining claim listed **prior to filing this waiver** and understand that by filing this form; an affidavit of assessment work **must** be recorded by the December 30th following the filing of this waiver.

4. The undersigned understand that if the assessment work obligation has not yet come due under 30 U.S.C. 28 (for those claims in their first assessment year only); a notice of intent to hold reciting this condition **must** be recorded by the December 30th following the filing of this waiver.

5. The undersigned understand that mill and tunnel sites may also be listed upon this waiver and be waived from payment of the maintenance fee; and that a notice of intent to hold for these sites is required to be recorded by the December 30th immediately following the filing of this waiver.

6. The understand and acknowledge that pursuant to 43 U.S.C. 1212 and 18 U.S.C. 1001; the filing or recording of a false, fictitious, or fraudulent document with the Bureau of Land Management may result in a fine of up to \$250,000, a prison term not to exceed five years, or both.

CLAIM OR SITE NAME			BLM RECORDATION SERIAL NUMBER	
1. THE TWINS			AMC 356826	
2.				
3.				
4.				
5.				
6.				
7.				
8.				
9.				
10.				
The owner(s) (claimants) of	the above mining claims	and sites are:	l	
B. TIMM	r's Name - Please Print)			(Owner's Signature)
P.O. BOX 11468	rs Name - Flease Filmt)		0	(Owner's Signature)
<u>F.O. BOA 11408</u> (S	Street or P.O. Box)			
PRESCOTT	ARIZONA	86304		
(City)	(State)	(Zip Code)		
J. L. TIMM			Jackin	L'Tames
(Owne	er's Name - Please Print)		gueres	(Owner's Signature)
P.O. BOX 11468			v	N 6 SE
	Street or P.O. Box)			XII
PRESCOTT	ARIZONA	86304		A T THE
(City)	(State)	(Zip Code)		
				ARIZOWA
(Owne	r's Name - Please Print)	wy go allo a' far hig statistic tais for mar al benefit der statistic to prove the statistic of the statistic t		(Owner's Signature)
	^m			(Onior o Signaturo)
	Street or P.O. Box)			
- 20	×			
(City)	(State)	(Zip Code)	1 1	
(Continued on page 2)	2		8/30/201 RED INTO CO	218
C W		East V Lucha Toris	DED INTO AP	NAME
E. M		ENIE	NED INIO CC	INITUIEK

(Owner's Name - Please Print)	(Owne	r's Signature)	
	(ound	i s signature)	
(Street or P.O. Box)	(City)	(State)	(Zip Code)
(Owner's Name - Please Print)	(Owne	r's Signature)	
(Street or P.O. Box)	(City)	(State)	(Zip Code)
(Owner's Name - Please Print)	(Owne	r's Signature)	
(Street or P.O. Box)	(City)	(State)	(Zip Code)
(Owner's Name - Please Print)	(Owne	r's Signature)	
(Street or P.O. Box)	(City)	(State)	(Zip Code)
INSTRU	CTIONS	n gelekeren surien zur ein dernite mangetat	
 This certification is made under the provisions of § 1744 of Title 43 and § 28-28k of Title 30 of the United States Code; and the regulations thereunder (43 CFR Part 3830). The claimant(s) must fill in the dates in paragraph 1 for the beginning and ending of the assessment year for which this waiver is sought. The claimant(s) must fill in the date in paragraph 2 for the beginning of the assessment year for which this waiver is sought. All claim and site names and Bureau of Land Management (BLM) serial numbers must be listed for the mining claims, mill sites, and tunnel sites for which the waiver is sought. All owners of the mining claims, mill sites, and tunnel sites and their addresses must be given. This waiver form must be signed by all the claimants or their designated agent, in original form. If an agent is designated, a notarized designation of agent, signed by all of the claimants with proper address given, must be submitted with this waiver. 	 This form must be filed no 1 assessment year in the BLM Sta recorded, or the waiver cannot be waiver for the assessment year 1999, you must qualify for and 1999, in the proper BLM State OI For all mining claims which re affidavit of labor on or before t filing of this waiver. For all ot record a notice of intent to hold following the filing of this waive Mill and tunnel sites may also b payment of the maintenance fee required to be filed by the Decen 	equire assessment work, y he December 30th immed her mining claims or site on or before the Decemb r. e listed upon this waiver A notice of intent to h	you must record an liately following the s waived, you must er 30th immediately and be waived from old for these sites is
NOTICE/BURDEN H	OURS STATEMENT		
The Privacy Act of 1974, <i>as amended</i> , and the regulation in 43 CFR 2.48(d) provide that you be furnished the following information in connection with the information required by this certification of waiver from rental fees. AUTHORITY: 30 U.S.C. 28-28k; 43 U.S.C. 1201, 1457, 1740, and 1744; and 43 CFR 3830. PRINCIPLE PURPOSE: This information is to be used to verify that the owner(s) (claimants) of a mining claim has complied with 30 U.S.C. 28f and is entitled to perform assessment work in lieu of paying the maintenance fee for the	The Paperwork Reduction Act of 199 This information is being collected t for a waiver from the payment of \$1 established in 30 U.S.C. 28f and the response to this request is required benefit. BLM would like you to know that you Federal agency-sponsored informatio OMB control number.	to allow the BLM to deter 100 per mining claim or s implementing regulations in accordance with the st ou do not have to respond	rmine if you qualify site maintenance fee at 43 CFR 3830. A atute to obtain your to this, or any other,
 mining claims listed on this form. ROUTINE USE: (1)Adjudication of the claimant(s) certification of waiver from paying the maintenance fee otherwise required by 30 U.S.C. 28f. (2) Disclosure may be made to appropriate Federal agencies when location is made within the agency's geographic area of responsibility. (3) Information from the record and/or the record will be transferred to the appropriate Federal, State, or local agency, or a member of the public in response to a specific request for pertinent information. (4) Information may also be provided to the Department of Justice or in a proceeding before a court or adjudicative body; or to Federal, State, local or foreign agencies when needed for enforcement of civil or criminal codes or 	Public reporting burden for this for hours) per response, including ti maintaining data, and completing regarding this burden estimate, or Department of the Interior, Bureau Information Collection Clearance Of St., N.W., Washington, D.C. 20240.	me to review instruction and reviewing the form, any other aspect of this of Land Management, (ficer (WO-630), Mail Sto	ons, gathering and Direct comments s form, to the U.S. (1004-0114) Bureau
EFFECT OF NOT PROVIDING INFORMATION: Disclosure of this information is required by 30 U.S.C. 28f and 43 CFR Part 3830 for those qualified claimants wishing to take the small miner waiver allowed. Failure to supply the information required in this form to support the claimants certification of waiver from payment of the otherwise required maintenance fees will result in the waiver being disallowed and the mining claims subject to forfeiture by BLM under 30 U.S.C. 28i.	FOR OFFI	CIAL USE ONLE AUG ILL F	BLM AZ STATE

(Form 3830-2, page 2)

•

•

UNITED STATES DEPARTMENT OF THE INTERIOR BUREAU OF LAND MANAGEMENT

MAINTENANCE FEE WAIVER CERTIFICATION



FORM APPROVED OMB NO. 1004-0114 Expires: December 31, 2006

SEE INSTRUCTIONS ON REVERSE

1. This small miner waiver is filed for the assessment year beginning at noon on September 1, 2012 and ending at noon on September 1, 2013 .

- 2. The undersigned and all related parties owned ten or fewer mining claims, mill, or tunnel sites located and maintained on Federal lands in the United States of America on September 1, 2012.
- 3. The undersigned have performed the assessment work **required by law** for each mining claim listed **prior to filing this waiver** and understand that by filing this form; an affidavit of assessment work **must** be recorded by the December 30th following the filing of this waiver.
- 4. The undersigned understand that if the assessment work obligation has not yet come due under 30 U.S.C. 28 (for those claims in their first assessment year only); a notice of intent to hold reciting this condition **must** be recorded by the December 30th following the filing of this waiver.
- 5. The undersigned understand that mill and tunnel sites may also be listed upon this waiver and be waived from payment of the maintenance fee; and that a notice of intent to hold for these sites is required to be recorded by the December 30th immediately following the filing of this waiver.
- 6. The undersigned understand and acknowledge that pursuant to 43 U.S.C. 1212 and 18 U.S.C. 1001; the filing or recording of a false, fictitious, or fraudulent document with the Bureau of Land Management may result in a fine of up to \$250,000, a prison term not to exceed five years, or both.

	CLAIM OR SITI	E NAME		BLM RECORDATION SERIAL NUMBER
1. LUCKY KATHY			J	AMC 356827
2.	-			
3.				
4.				
5.				
6.				
7.				
8.				
9.				
10.				
The owner(s) (claimants) of the	above mining claims	and sites are:	/	
B. TIMM			Bry	~ C. from
(Owner's	Name - Please Print)			(Owner's Signature)
P.O. BOX 11468				
(Stre	eet or P.O. Box)			
PRESCOTT	ARIZONA	86304		
(City)	(State)	(Zip Code)		
			Λ	47
J. L. TIMM			Chach	(Owner's Signature)
(Owner's	Name - Please Print)			(Owner's Signature)
P.O. BOX 11468			V	
(Stre	eet or P.O. Box)			
PRESCOTT	ARIZONA	86304		
(City)	(State)	(Zip Code)		
				OE AU AR
(Owner's	Name - Please Print)			(Owner's Signature)
100 S . D.				× I X
	eet or P.O. Box)			
< 5 D				R D B
(City)	(State)	(Zip Code)	n lin dan ta	ARIZON 24 2012 SHOP
(Continued on page 2)	a y Lanna y a star y da da ana da ana ana ana ana ana ana an		- 1-	2012 2 2 8
an p			8/301	2012 1 5 1
			EDED INTO	ONDITED
i w			EUEN INIA (JUNIPUIEK

(Owner's Name - Please Print)		ner's Signature)	
(Owner's Name - Flease Finit)	(Ow)	ier s Signature)	
(Street or P.O. Box)	(City)	(State)	(Zip Code)
(Owner's Name - Please Print)	(Own	ner's Signature)	
(Street or P.O. Box)	(City)	(State)	(Zip Code)
(Owner's Name - Please Print)	(Own	ner's Signature)	<u>ai , a</u> 1
(Street or P.O. Box)	(City)	(State)	(Zip Code)
(Owner's Name - Please Print)	(Own	ner's Signature)	
(Street or P.O. Box)	(City)	(State)	(Zip Code)
INSTR	UCTIONS		
 This certification is made under the provisions of § 1744 of Title 43 and § 28-28k of Title 30 of the United States Code; and the regulations thereunder (43 CFR Part 3830). The claimant(s) must fill in the dates in paragraph 1 for the beginning and ending of the assessment year for which this waiver is sought. The claimant(s) must fill in the date in paragraph 2 for the beginning of the assessment year for which this waiver is sought. All claim and site names and Bureau of Land Management (BLM) serial numbers must be listed for the mining claims, mill sites, and tunnel sites for which the waiver is sought. All owners of the mining claims, mill sites, and tunnel sites and their addresses must be given. This waiver form must be signed by all the claimants or their designated agent, in original form. If an agent is designated, a notarized designation of agent, signed by all of the claimants with proper address given, must be submitted with this waiver. 	 This form must be filed no assessment year in the BLM S recorded, or the waiver cannot waiver for the assessment yea 1999, you must qualify for a 1999, in the proper BLM State For all mining claims which affidavit of labor on or before filing of this waiver. For all record a notice of intent to ho following the filing of this wai Mill and tunnel sites may also payment of the maintenance frequired to be filed by the Dec 	be granted by the BLM. (I ar 2000, which begins at no nd file for a waiver no late Office). require assessment work, y the December 30th imme other mining claims or site ld on or before the Decemb ver.	Example: to obtain a son on September 1, er than September 1, you must record an diately following the es waived, you must ber 30th immediately and be waived from old for these sites is
NOTICE/BURDEN	HOURS STATEMENT		
The Privacy Act of 1974, <i>as amended</i> , and the regulation in 43 CFR 2.48(d) provide that you be furnished the following information in connection with the information required by this certification of waiver from rental fees. AUTHORITY: 30 U.S.C. 28-28k; 43 U.S.C. 1201, 1457, 1740, and 1744; and 43 CFR 3830.	The Paperwork Reduction Act of 1 This information is being collecter for a waiver from the payment of established in 30 U.S.C. 28f and th response to this request is require benefit.	d to allow the BLM to dete \$100 per mining claim or e implementing regulations	ermine if you qualify site maintenance fee s at 43 CFR 3830. A
PRINCIPLE PURPOSE: This information is to be used to verify that the owner(s) (claimants) of a mining claim has complied with 30 U.S.C. 28f and is entitled to perform assessment work in lieu of paying the maintenance fee for the mining claims listed on this form.	BLM would like you to know that Federal agency-sponsored informat OMB control number.	you do not have to respond ion collection unless it disp	to this, or any other, lays a currently valid
ROUTINE USE: (1)Adjudication of the claimant(s) certification of waiver from paying the maintenance fee otherwise required by 30 U.S.C. 28f. (2) Disclosure may be made to appropriate Federal agencies when location is made within the agency's geographic area of responsibility. (3) Information from the record and/or the record will be transferred to the appropriate Federal, State, or local agency, or a member of the public in response to a specific request for pertinent information. (4) Information may also be provided to the Department of Justice or in a proceeding before a court or adjudicative body; or to Federal, State, local or	Public reporting burden for this f hours) per response, including maintaining data, and completin regarding this burden estimate, of Department of the Interior, Bure Information Collection Clearance of St., N.W., Washington, D.C. 20240.	time to review instructi g and reviewing the form	ions, gathering and Direct comments
foreign agencies when needed for enforcement of civil or criminal codes or applicable regulations concerning title rights upon the public land.	FOR OF	FICIAL USE ONLY	
EFFECT OF NOT PROVIDING INFORMATION: Disclosure of this information is required by 30 U.S.C. 28f and 43 CFR Part 3830 for those qualified claimants wishing to take the small miner waiver allowed. Failure to supply the information required in this form to support the claimants certification of waiver from payment of the otherwise required maintenance fees will result in the waiver being disallowed and the mining claims subject to forfeiture by BLM under 30 U.S.C. 28i.		2012 AUG I PHOENIX,	BLM AZ S

1

X. A PIZONA Y. A PIZONA X. A PIZONA Y. A

.

UNITED STATES DEPARTMENT OF THE INTERIOR BUREAU OF LAND MANAGEMENT

MAINTENANCE FEE WAIVER CERTIFICATION





SEE INSTRUCTIONS ON REVERSE

1. This small miner waiver is filed for the assessment year beginning at noon on September 1, 2012 and ending at noon on September 1, 2013 .

2. The undersigned and all related parties owned ten or fewer mining claims, mill, or tunnel sites located and maintained on Federal lands in the United States of America on September 1, 2012.

3. The undersigned have performed the assessment work required by law for each mining claim listed prior to filing this waiver and understand that by filing this form; an affidavit of assessment work must be recorded by the December 30th following the filing of this waiver.

4. The undersigned understand that if the assessment work obligation has not yet come due under 30 U.S.C. 28 (for those claims in their first assessment year only); a notice of intent to hold reciting this condition **must** be recorded by the December 30th following the filing of this waiver.

5. The undersigned understand that mill and tunnel sites may also be listed upon this waiver and be waived from payment of the maintenance fee; and that a notice of intent to hold for these sites is required to be recorded by the December 30th immediately following the filing of this waiver.

6. The understand and acknowledge that pursuant to 43 U.S.C. 1212 and 18 U.S.C. 1001; the filing or recording of a false, fictitious, or fraudulent document with the Bureau of Land Management may result in a fine of up to \$250,000, a prison term not to exceed five years, or both.

	CLAIM OR SI	TE NAME		BLM RECORDATION SERIAL NUMBER
1. J & B MINING CLAIM	. J & B MINING CLAIM			AMC 335414
2.				
3.				
4.				
5.				
6.				
7.				
8.				
9.				
10.	*****			
The owner(s) (claimants) of the s B. Timm (Owner's N	above mining claim Name - Please Print		Bry	(Owner's Signature)
P.O. BOX 11468				
(Stree	et or P.O. Box)			
Prescott (City)	<u>Arizona</u> (State)	86304 (Zip Code)		
Jim McKee (Owner's N	Name - Please Print		jin	(Owner's Signature)
P.O. BOX 11468 (Stree	et or P.O. Box)			PH 2012
Prescott	Arizona	86304		HORA
City)	(State)	(Zip Code)		M AZ STA
(Qwner's N	Name - Please Print)		(Owner's Signature)
	et or P.O. Box)			FFICE 3 24
(City)	(State)	(Zip Code)		· · · ·
(Continued on page 2)		EN	8 /30 /201 TERED INTO	2 TS COMPUTER

(Owner's Name - Please Print)	(Owne	er's Signature)	
(Street or P.O. Box)	(City)	(State)	(Zip Code)
(Owner's Name - Please Print)	(Owne	er's Signature)	
(Street or P.O. Box)	(City)	(State)	(Zip Code)
(Owner's Name - Please Print)	(Owned	er's Signature)	
(Street or P.O. Box)	(City)	(State)	(Zip Code)
(Owner's Name - Please Print)	(Owne	er's Signature)	
(Street or P.O. Box)	(City)	(State)	(Zip Code)
 This certification is made under the provisions of § 1744 of Title 43 and § 28-28k of Title 30 of the United States Code; and the regulations thereunder (43 CFR Part 3830). The claimant(s) must fill in the dates in paragraph 1 for the beginning and ending of the assessment year for which this waiver is sought. The claimant(s) must fill in the date in paragraph 2 for the beginning of the assessment year for which this waiver is sought. All claim and site names and Bureau of Land Management (BLM) serial numbers must be listed for the mining claims, mill sites, and tunnel sites for which the waiver is sought. All owners of the mining claims, mill sites, and tunnel sites and their addresses must be given. This waiver form must be signed by all the claimants or their designated agent, in original form. If an agent is designated, a notarized designation of agent, signed by all of the claimants with proper address given, must be submitted with this waiver. 	 This form must be filed no assessment year in the BLM St recorded, or the waiver cannot waiver for the assessment year 1999, you must qualify for an 1999, in the proper BLM State C For all mining claims which a affidavit of labor on or before filing of this waiver. For all c record a notice of intent to hol following the filing of this waiv Mill and tunnel sites may also payment of the maintenance for required to be filed by the December 2010. 	be granted by the BLM. (f r 2000, which begins at no d file for a waiver no late Office). require assessment work, y the December 30th immed other mining claims or site d on or before the Decemb yer. be listed upon this waiver	example: to obtain a on on September I, r than September I, you must record an liately following the s waived, you must er 30th immediately and be waived from old for these sites is
	HOURS STATEMENT The Paperwork Reduction Act of 19	995 requires us to inform vo	ou that:
The Privacy Act of 1974, <i>as amended</i> , and the regulation in 43 CFR 2.48(d) provide that you be furnished the following information in connection with the information required by this certification of waiver from rental fees. AUTHORITY: 30 U.S.C. 28-28k; 43 U.S.C. 1201, 1457, 1740, and 1744; and 43 CFR 3830.	This information is being collected for a waiver from the payment of established in 30 U.S.C. 28f and the response to this request is required benefit. BLM would like you to know that y	t to allow the BLM to dete \$100 per mining claim or e implementing regulations d in accordance with the s	ermine if you qualify site maintenance fea at 43 CFR 3830. A tatute to obtain your to this, or any other
 PRINCIPLE PURPOSE: This information is to be used to verify that the owner(s) (claimants) of a mining claim has complied with 30 U.S.C. 28f and is entitled to perform assessment work in lieu of paying the maintenance fee for the mining claims listed on this form. ROUTINE USE: (1)Adjudication of the claimant(s) certification of waiver from paying the maintenance fee otherwise required by 30 U.S.C. 28f. (2) Disclosure may be made to appropriate Federal agencies when location is made within the agency's geographic area of responsibility. (3) Information from the record and/or the record will be transferred to the appropriate Federal, State, or local agency, or a member of the public in response to a specific request for pertinent information. (4) Information may also be provided to the Department of Justice or in a proceeding before a court or adjudicative body; or to Federal, State, local or foreign agencies when needed for enforcement of civil or criminal codes or applicable regulations concerning title rights upon the public land. EFFECT OF NOT PROVIDING INFORMATION: Disclosure of this information is required by 30 U.S.C. 28f and 43 CFR Part 3830 for those qualified claimants wishing to take the small miner waiver allowed. Failure to supply the information required in this form to support the claimants certification of waiver from payment of the otherwise required maintenance fees will result in the waiver being disallowed and the mining claims subject to forfeiture by BLM under 30 U.S.C. 28i. 	 Federal agency-sponsored informat OMB control number. Public reporting burden for this f hours) per response, including maintaining data, and completing regarding this burden estimate, c Department of the Interior, Bure Information Collection Clearance C St., N.W., Washington, D.C. 20240. 	orm is estimated to avera time G review instruct g and reviewing the form or any other aspect of th au of Land Management. Officer (WO-630), Mail St	ge 8 minutes (0.13) fors, gathering and birect comments of form, to the U.S form, to the U.S form, to the U.S

Bryan Timm 711 W Delano Ave Prescott Az. 86301-1103





U.S. Department of the Interior B.L.M. Arizona State Office One North Central AVE. Suite 800 Phoenix, Arizona. 85004-4427



. .

United States Department of the Interior Bureau of Land Management LANDS/RECREATION & PLANNING ONE N CENTRAL AVE PHOENIX, AZ 85004 -2203 Phone: 602-417-9200

Receipt

No:

2630971

Transaction #: 2711469 Date of Transaction: 08/15/2012

CUSTOMER:

BRYAN T TIMM PO BOX 11468 PRESCOTT,AZ 86304-1468 US

LINE #	QTY	DESCRIPTION	REMARKS	UNIT PRICE	TOTAL
1	1.00	$ N \cap \Gamma N \in W_{-}[N \cap D D \cap N \in \cap D \cap D \cap O \cap D = V$	MAINT FEE WAIVER (7) 2013 / POL (7) 2012	- n/a -	70.00
			ТОТА	L:	\$70.00

PAYMENT INFORMATION					
1	AMOUNT:	70.00	POSTMARKED:	08/13/2012	
	TYPE:	CHECK	RECEIVED:	08/15/2012	
	CHECK NO:	1521			
	NAME:	TIMM, BRYAN T 711 DELANO AVE PRESCOTT AZ 86301 US			

REMARKS

This receipt was generated by the automated BLM Collections and Billing System and is a paper representation of a portion of the official electronic record contained therein.

UNITED STATES DEPARTMENT OF THE INTERIOR BUREAU OF LAND MANAGEMENT

MAINTENANCE FEE WAIVER CERTIFICATION

SEE INSTRUCTIONS ON REVERSE

1. This small miner waiver is filed for the assessment year beginning at noon on September 1, 2011, and ending at noon on September 1, 2012.

2. The undersigned and all related parties owned ten or fewer mining claims, mill, or tunnel sites located and maintained on Federal lands in the United States of America on September 1, 2011.

3. The undersigned have performed the assessment work required by law for each mining claim listed prior to filing this waiver and understand that by filing this form; an affidavit of assessment work must be recorded by the December 30th following the filing of this waiver.

4. The undersigned understand that if the assessment work obligation has not yet come due under 30 U.S.C. 28 (for those claims in their first assessment year only); a notice of intent to hold reciting this condition **must** be recorded by the December 30th following the filing of this waiver.

5. The undersigned understand that mill and tunnel sites may also be listed upon this waiver and be waived from payment of the maintenance fee; and that a notice of intent to hold for these sites is required to be recorded by the December 30th immediately following the filing of this waiver.

6. The undersigned understand and acknowledge that pursuant to 43 U.S.C. 1212 and 18 U.S.C. 1001; the filing or recording of a false, fictitious, or fraudulent document with the Bureau of Land Management may result in a fine of up to \$250,000, a prison term not to exceed five years, or both.

7. The mining claims, mill or tunnel sites for which this waiver from payment of the maintenance fees is requested are:

CLAIM OR SITE NAME	BLM RECORDATION SERIAL NUMBER
1. STONS HIDDE HOLE	/ AMC 356822
2.	
3.	
4.	201 L.M
5.	AU
6.	IX. SIC
7.	AF
8.	A EED
9.	
10.	CE CE

The owner(s) (claimants) of the above mining claims and sites are:

(Owner's Name - Please Print)

(Owner's Signature)

FORM APPROVED OMB NO. 1004-0114

Expires: December 31, 2006

356822

P.O. BOX 11468			
(Str	eet or P.O. Box)		
PRESCOTT	ARIZONA	86304	
(City)	(State)	(Zip Code)	
			DAM
B. ALBRIGHT	and the second		- Unight
(Owner's	Name - Please Print)		(Owner's Signature)
P.O. BOX 11468	in the second second	1	
(Str	eet or P.O. Box)		
PRESCOTT	ARIZONA	86304	
(City)	(State)	(Zip Code)	

m. A	ame - Please Print)	1974 - 19 4 4 5 1 1 1 1 1 1 1 1 1 1 1 1 1 1 1 1 1	(Owner's Signature)
(Street	or P.O. Box)		ENTERED IN COMPUTER
(City)	(State)	(Zip Code)	RS 8-19-11

(Continued on page 2)

B. TIMM

(Owner's Signature)		
(City)	(State)	(Zip Code)
(Owner'	's Signature)	ala se
(City)	(State)	(Zip Code)
(City)	(State)	(Zip Code)
(Owner	's Signature)	119. 1
(City)	(State)	(Zip Code)
(Owner	's Signature)	
(City)	(State)	(Zip Code)
CTIONS		C. (A sub-para)
 waiver for the assessment year 2 1999, you must qualify for and 1999, in the proper BLM State Off For all mining claims which rec affidavit of labor on or before th filing of this waiver. For all oth record a notice of intent to hold of following the filing of this waiver Mill and tunnel sites may also be payment of the maintenance fee. 	2000, which begins at no file for a waiver no late fice). quire assessment work, y e December 30th immed ther mining claims or site on or before the Decemb e listed upon this waiver A notice of intent to h	on on September I, r than September I, you must record an liately following the s waived, you must er 30th immediately and be waived from old for these sites is
OURS STATEMENT		1 A. 1 M.
This information is being collected to for a waiver from the payment of \$1 established in 30 U.S.C. 28f and the i response to this request is required i benefit. BLM would like you to know that you Federal agency-sponsored information OMB control number. Public reporting burden for this form hours) per response, including the maintaining data, and completing a	b allow the BLM to dete 00 per mining claim or mplementing regulations n accordance with the st a do not have to respond n collection unless it displ m is estimated to average me to review instruction and reviewing the form	rmine if you qualify site maintenance fee at 43 CFR 3830. A tatute to obtain your to this, or any other, lays a currently valid ge 8 minutes (0.133 ons, gathering and Direct comments
Department of the Interior, Bureau Information Collection Clearance Off St., N.W., Washington, D.C. 20240.	of Land Martement, icer (WO-630), Mail Ste CIAL-USE OF LY	(1004-0114) Bureau
	(City) (Owner (City) (Owner (City) (Owner (City) (Owner (City) (Owner (City) (Owner (City) (Owner (City) (Owner (City) CTIONS 7. This form must be filed no la assessment year in the BLM State recorded, or the waiver cannot be waiver for the assessment year 2 1999, you must qualify for and 1999, in the proper BLM State Off 8. For all mining claims which rec affidavit of labor on or before the filing of this waiver. For all oth record a notice of intent to hold of following the filing of this waiver 9. Mill and tunnel sites may also be payment of the maintenance fee. required to be filed by the Decem OURS STATEMENT The Paperwork Reduction Act of 1999. This information is being collected to for a waiver from the payment of \$1 established in 30 U.S.C. 28f and the i response to this request is required i benefit. BLM would like you to know that you Federal agency-sponsored information OMB control number. Public reporting burden for this for hours) per response, including tin maintaining data, and completing a regarding this burden estimate, or Department of the Interior, Bureau Information Collection Clearance Off St, N.W.,Washington, D.C. 20240.	(City) (State) (Owner's Signature) (Owner's Signature) (City) (State) (Owner's Signature) (Owner's Signature) (City) (State) (Owner's Signature) (Owner's Signature) (City) (State) (City) (State) (City) (State) (City) (State) (City) (State) (THONS (State) 7. This form must be filed no later than September 1st assessment year in the BLM State Office where the minin recorded, or the waiver cannot be granted by the BLM. (Ewaiver of the assessment year) on before the December 30th immec filed of a notice of intent to hold on or before the December 30th immec filed at of a hotice of intent to hold on or before the December 30th immec filed at ot a notice of intent to hold on or before the December 30th following the file of this waiver. 9. Mill and tunnel sites may also be listed upon this waiver payment of the maintenance fee. A notice of intent to hold or or before the December 30th following the file of a waiver from the payment of \$100 per mining claims or site required to be filed by the December 30th following the file OURS STATEMENT Multi and tunnel sites may also be listed upon this waiver payment of S100 per mining claim or site incourdance with the subsection accordance with the subsection accordance with the subenefit. DURS STATEM

UNITED STATES DEPARTMENT OF THE INTERIOR BUREAU OF LAND MANAGEMENT

MAINTENANCE FEE WAIVER CERTIFICATION

FORM APPROVED OMB NO. 1004-0114 Expires: December 31, 2006

SEE INSTRUCTIONS ON REVERSE

1. This small miner waiver is filed for the assessment year beginning at noon on September 1, 2011 and ending at noon on September 1, 2012 .

- 2. The undersigned and all related parties owned ten or fewer mining claims, mill, or tunnel sites located and maintained on Federal lands in the United States of America on September 1, 2011.
- 3. The undersigned have performed the assessment work required by law for each mining claim listed prior to filing this waiver and understand that by filing this form; an affidavit of assessment work must be recorded by the December 30th following the filing of this waiver.
- 4. The undersigned understand that if the assessment work obligation has not yet come due under 30 U.S.C. 28 (for those claims in their first assessment year only); a notice of intent to hold reciting this condition **must** be recorded by the December 30th following the filing of this waiver.
- 5. The undersigned understand that mill and tunnel sites may also be listed upon this waiver and be waived from payment of the maintenance fee; and that a notice of intent to hold for these sites is required to be recorded by the December 30th immediately following the filing of this waiver.
- 6. The undersigned understand and acknowledge that pursuant to 43 U.S.C. 1212 and 18 U.S.C. 1001; the filing or recording of a false, fictitious, or fraudulent document with the Bureau of Land Management may result in a fine of up to \$250,000, a prison term not to exceed five years, or both.

7. The mining claims, mill or tunnel sites for which this waiver from payment of the maintenance fees is requested are:

	CLAIM OR SITE NAME		BLM RECORDATION SERIAL NUMBER
1. STON	S ROOST # 1 & 2	/	AMC 356823
2.			
3.	2FG		P 20
4.		$(z, \bar{z}, \bar{z}) = (z, \bar{z}, \bar{z}) + (z, $	HORINA
5.			
6.			AE
7.	10 19 1		RIPE
8.			
9.			A S IC
10.			

The owner(s) (claimants) of the above mining claims and sites are:

S. A. MUELLER (Owner's Name - Please Print)

haron (Owner's Signature)

P.O. BOX 11468 (S	Street or P.O. Box)	1
PRESCOTT	ARIZONA	86304
(City)	(State)	(Zip Code)
	1	
B. TIMM		1. 1. 1. 1. 1. 1. 1. 1. 1. 1. 1. 1. 1. 1

(Owner's Name - Please Print)

P.O. BOX 11468	(Street o	r P.O. Box)	
PRESCOTT		ARIZONA	86304
(City)	<u> </u>	(State)	(Zip Code)
	5		
	Ownor's Nor	Diago Drint)	
		ne - Please Print)	
82	(Street o	r P.O. Box)	
(City)	Sector Se	(State)	(Zip Code)

(Continued on page 2)

(Owner's Signature)

(Owner's Signature)

9-11

(Owner's Name - Please Print)	(Owne	er's Signature)	to the specific test
(Street or P.O. Box)	(City)	(State)	(Zip Code)
(Owner's Name - Please Print)	(Owne	er's Signature)	
(Street or P.O. Box)	(City)	(State)	(Zip Code)
(Owner's Name - Please Print)	(Owne	er's Signature)	n nada c A an an
(Street or P.O. Box)	(City)	(State)	(Zip Code)
(Owner's Name - Please Print)	(Owne	er's Signature)	
(Street or P.O. Box)	(City)	(State)	(Zip Code)
INSTRU	JCTIONS		
 This certification is made under the provisions of § 1744 of Title 43 and § 28-28k of Title 30 of the United States Code; and the regulations thereunder (43 CFR Part 3830). The claimant(s) must fill in the dates in paragraph 1 for the beginning and ending of the assessment year for which this waiver is sought. The claimant(s) must fill in the date in paragraph 2 for the beginning of the assessment year for which this waiver is sought. All claim and site names and Bureau of Land Management (BLM) serial numbers must be listed for the mining claims, mill sites, and tunnel sites for which the waiver is sought. All owners of the mining claims, mill sites, and tunnel sites and their addresses must be given. This waiver form must be signed by all the claimants or their designated agent, in original form. If an agent is designated, a notarized designation of agent, signed by all of the claimants with proper address given, must be submitted with this waiver. 	 This form must be filed no assessment year in the BLM St recorded, or the waiver cannot h waiver for the assessment year 1999, you must qualify for an 1999, in the proper BLM State C For all mining claims which r affidavit of labor on or before filing of this waiver. For all o record a notice of intent to hold following the filing of this waiv Mill and tunnel sites may also payment of the maintenance fe required to be filed by the Dece 	ate Office where the minir be granted by the BLM. (If 2000, which begins at no d file for a waiver no late Office). require assessment work, y the December 30th immed ther mining claims or site d on or before the December. be listed upon this waiver	ng claims or sites are Example: to obtain a bon on September 1, er than September 1, you must record an diately following the se waived, you must ber 30th immediately
NOTICE/BURDEN I	HOURS STATEMENT		
 The Privacy Act of 1974, as amended, and the regulation in 43 CFR 2.48(d) provide that you be furnished the following information in connection with the information required by this certification of waiver from rental fees. AUTHORITY: 30 U.S.C. 28-28k; 43 U.S.C. 1201, 1457, 1740, and 1744; and 43 CFR 3830. PRINCIPLE PURPOSE: This information is to be used to verify that the owner(s) (claimants) of a mining claim has complied with 30 U.S.C. 28f and is entitled to perform assessment work in lieu of paying the maintenance fee for the mining claims listed on this form. ROUTINE USE: (1)Adjudication of the claimant(s) certification of waiver from 	The Paperwork Reduction Act of 19 This information is being collected for a waiver from the payment of \$ established in 30 U.S.C. 28f and the response to this request is required benefit. BLM would like you to know that y Federal agency-sponsored information OMB control number. Public reporting burden for this for hours) per response, including	to allow the BLM to dete 5100 per mining claim or 5 implementing regulations in accordance with the s rou do not have to respond on collection unless it disp form is estimated to avera time to review instruct	ermine if you qualify site maintenance fee s at 43 CFR 3830. A statute to obtain your to this, or any other, olays a currently valid age 8 minutes (0.133 ions, gathering and
 paying the maintenance fee otherwise required by 30 U.S.C. 28f. (2) Disclosure may be made to appropriate Federal agencies when location is made within the agency's geographic area of responsibility. (3) Information from the record and/or the record will be transferred to the appropriate Federal, State, or local agency, or a member of the public in response to a specific request for pertinent information. (4) Information may also be provided to the Department of Justice or in a proceeding before a court or adjudicative body; or to Federal, State, local or foreign agencies when needed for enforcement of civil or criminal codes or applicable regulations concerning title rights upon the public land. EFFECT OF NOT PROVIDING INFORMATION: Disclosure of this information is required by 30 U.S.C. 28f and 43 CFR Part 3830 for those qualified claimants wishing to take the small miner waiver allowed. Failure to supply the information required in this form to support the claimants certification of waiver from payment of the otherwise required maintenance fees will result in the waiver being disallowed and the mining claims subject to forfeiture by BLM under 30 U.S.C. 28i. 	maintaining data, and completing regarding this burden estimate, o Department of the Interior, Burea Information Collection Clearance O St., N.W., Washington, D.C. 20240.	g and reviewing the form r any other aspect of this au of Land Management Hitter WO-6400 Mail HITCHALUSE ONLY	Direct comments is form, to the U.S. (1004-0114) Bureau p 401 LS, 1849 C
		co r	

UNITED STATES DEPARTMENT OF THE INTERIOR BUREAU OF LAND MANAGEMENT

MAINTENANCE FEE WAIVER CERTIFICATION

FORM APPROVED OMB NO. 1004-0114 Expires: December 31, 2006

SEE INSTRUCTIONS ON REVERSE

1. This small miner waiver is filed for the assessment year beginning at noon on September 1, 2011 and ending at noon on September 1, 2012

- 2. The undersigned and all related parties owned ten or fewer mining claims, mill, or tunnel sites located and maintained on Federal lands in the United States of America on September 1, 2011.
- 3. The undersigned have performed the assessment work **required by law** for each mining claim listed **prior to filing this waiver** and understand that by filing this form; an affidavit of assessment work **must** be recorded by the December 30th following the filing of this waiver.
- 4. The undersigned understand that if the assessment work obligation has not yet come due under 30 U.S.C. 28 (for those claims in their first assessment year only); a notice of intent to hold reciting this condition **must** be recorded by the December 30th following the filing of this waiver.
- 5. The undersigned understand that mill and tunnel sites may also be listed upon this waiver and be waived from payment of the maintenance fee; and that a notice of intent to hold for these sites is required to be recorded by the December 30th immediately following the filing of this waiver.
- 6. The understand and acknowledge that pursuant to 43 U.S.C. 1212 and 18 U.S.C. 1001; the filing or recording of a false, fictitious, or fraudulent document with the Bureau of Land Management may result in a fine of up to \$250,000, a prison term not to exceed five years, or both.

7. The mining claims, mill or tunnel sites for which this waiver from payment of the maintenance fees is requested are:

	CLAIM OR SITE NAME	BLM RECORD	ATION SEF	IAL NUMBER
1. GOL	DEN VENTURE # 1	AMC 356824		
2.				<u>m</u>
3.			T 2	Z
4.			AUG	NRE
5.		in the second second	× =	THE T
6.		113 ₆ - 1 - 1	AR	THE AL
7.	and the second		17	90
8.				T O
9.			00	m
10.			1947 (N. 1947) (N. 1947)	

The owner(s) (claimants) of the above mining claims and sites are:

(Owner's Name - Please Print)

tharow (Owner's Signature)

P.O. BOX 11468 (S	treet or P.O. Box)		
PRESCOTT	ARIZONA	86304	
(City)	(State)	(Zip Code)	
B. TIMM	×		
(Owner	's Name - Please Print)		-/
P.O. BOX 11468			

(Stre	eet or P.O. Box)	
PRESCOTT	ARIZONA	86304
(City)	(State)	(Zip Code)

S. A. MUELLER

(Own	er's Name - Please Print)	
P.O. BOX 11468	5	
	Street or P.O. Box)	
PRESCOTT	ARIZONA	86304
(City)	(State)	(Zip Code)

(Continued on page 2)

Owner's Signature)

Owner's Signature)

11-91-8 25

(Owner's Name - Please Print)	(Owner's Signature)			
(Street or P.O. Box)	(City)	(State)	(Zip Code)	
(Owner's Name - Please Print)	(Own	er's Signature)		
(Street or P.O. Box)	(City)	(State)	(Zip Code)	
(Owner's Name - Please Print)	(Own	er's Signature)		
(Street or P.O. Box)	(City)	(State)	(Zip Code)	
(Owner's Name - Please Print)	(Own	er's Signature)	neside Miller Julia	
(Street or P.O. Box)	(City)	(State)	(Zip Code)	
	UCTIONS			
 This certification is made under the provisions of § 1744 of Title 43 and § 28-28k of Title 30 of the United States Code; and the regulations thereunder (43 CFR Part 3830). The claimant(s) must fill in the dates in paragraph 1 for the beginning and ending of the assessment year for which this waiver is sought. The claimant(s) must fill in the date in paragraph 2 for the beginning of the assessment year for which this waiver is sought. All claim and site names and Bureau of Land Management (BLM) serial numbers must be listed for the mining claims, mill sites, and tunnel sites for which the waiver is sought. All owners of the mining claims, mill sites, and tunnel sites and their addresses must be given. This waiver form must be signed by all the claimants or their designated agent, in original form. If an agent is designated, a notarized designation of agent, signed by all of the claimants with proper address given, must be submitted with this waiver. 	 This form must be filed no assessment year in the BLM St recorded, or the waiver cannot waiver for the assessment yea 1999, you must qualify for ar 1999, in the proper BLM State O For all mining claims which affidavit of labor on or before filing of this waiver. For all of record a notice of intent to hol following the filing of this waive Mill and tunnel sites may also payment of the maintenance for required to be filed by the Decord 	be granted by the BLM. (I r 2000, which begins at no di file for a waiver no late Office). require assessment work, y the December 30th immeted other mining claims or site d on or before the Decemb yer. be listed upon this waiver ee. A notice of intent to h	Example: to obtain a son on September I, er than September I, you must record an diately following the es waived, you must ber 30th immediately and be waived from old for these sites is	
NOTICE/BURDEN	HOURS STATEMENT			
The Privacy Act of 1974, <i>as amended</i> , and the regulation in 43 CFR 2.48(d) provide that you be furnished the following information in connection with the information required by this certification of waiver from rental fees. AUTHORITY: 30 U.S.C. 28-28k; 43 U.S.C. 1201, 1457, 1740, and 1744; and 43 CFR 3830. PRINCIPLE PURPOSE: This information is to be used to verify that the owner(s) (claimants) of a mining claim has complied with 30 U.S.C. 28f and is entitled to perform assessment work in lieu of paying the maintenance fee for the	The Paperwork Reduction Act of 19 This information is being collected for a waiver from the payment of the established in 30 U.S.C. 28f and the response to this request is required benefit. BLM would like you to know that y Federal agency-sponsored information OMB control number.	to allow the BLM to dete \$100 per mining claim or e implementing regulations d in accordance with the s you do not have to respond	ermine if you qualify site maintenance fee s at 43 CFR 3830. A statute to obtain your to this, or any other,	
 mining claims listed on this form. ROUTINE USE: (1)Adjudication of the claimant(s) certification of waiver from paying the maintenance fee otherwise required by 30 U.S.C. 28f. (2) Disclosure may be made to appropriate Federal agencies when location is made within the agency's geographic area of responsibility. (3) Information from the record and/or the record will be transferred to the appropriate Federal, State, or local agency, or a member of the public in response to a specific request for pertinent information. (4) Information may also be provided to the Department of Justice or in a proceeding before a court or adjudicative body; or to Federal, State, local or foreign agencies when needed for enforcement of civil or criminal codes or applicable regulations concerning tille rights upon the public land. EFFECT OF NOT PROVIDING INFORMATION: Disclosure of this information is required by 30 U.S.C. 28f and 43 CFR Part 3830 for those qualified claimants wishing to take the small miner waiver allowed. Failure to supply the information required in this form to support the claimants certification of waiver from payment of the otherwise required maintenance fees will result in the waiver being disallowed and the mining claims subject to forfeiture by BLM under 30 U.S.C. 28i. 	Public reporting burden for this f hours) per response, including maintaining data, and completing regarding this burden estimate, of Department of the Interior, Bure Information Collection Clearance O St., N.W., Washington, D.C. 20240.	time to review instruction and reviewing the form	ions, gathering and Direct comments	
1. 1. 2 . 2		00	m	

UNITED STATES DEPARTMENT OF THE INTERIOR BUREAU OF LAND MANAGEMENT

MAINTENANCE FEE WAIVER CERTIFICATION

FORM APPROVED OMB NO. 1004-0114 Expires: December 31, 2006

SEE INSTRUCTIONS ON REVERSE

1. This small miner waiver is filed for the assessment year beginning at noon on September 1, 2011 and ending at noon on September 1, 2012 .

- 2. The undersigned and all related parties owned ten or fewer mining claims, mill, or tunnel sites located and maintained on Federal lands in the United States of America on September 1, 2011 .
- 3. The undersigned have performed the assessment work required by law for each mining claim listed prior to filing this waiver and understand that by filing this form; an affidavit of assessment work must be recorded by the December 30th following the filing of this waiver.
- 4. The undersigned understand that if the assessment work obligation has not yet come due under 30 U.S.C. 28 (for those claims in their first assessment year only); a notice of intent to hold reciting this condition **must** be recorded by the December 30th following the filing of this waiver.
- 5. The undersigned understand that mill and tunnel sites may also be listed upon this waiver and be waived from payment of the maintenance fee: and that a notice of intent to hold for these sites is required to be recorded by the December 30th immediately following the filing of this waiver.
- 6. The understand and acknowledge that pursuant to 43 U.S.C. 1212 and 18 U.S.C. 1001; the filing or recording of a false, fictitious, or fraudulent document with the Bureau of Land Management may result in a fine of up to \$250,000, a prison term not to exceed five years, or both.

CLAIM OR SIT	CLAIM OR SITE NAME		
1. CRAZY 8 # 1 - 2 - 3 - 4		/ AMC 356825	
2.			
3.			
4.			
5.		PH 20	
6.			
7.		ENUS SC	
8.			
9.	and a second	RT > CO	
10.		ATEOFF	
The owner(s) (claimants) of the above mining claims S. A. MUELLER		Sharon a Mueller	
(Owner's Name - Please Print)		(Owner's Signature)	
P.O. BOX 11468 (Street or P.O. Box) PRESCOTT ARIZONA	96204		
(City) (State)	86304 (Zip Code)		
P. L. HECK (Owner's Name - Please Print)		- Caticia Sur Deck (Owner's Signature)	
P.O. BOX 11468 (Street or P.O. Box)	fanter en		
PRESCOTT ARIZONA (City) (State)	86304 (Zip Code)		
B. TIMM		Byn T. (Owner's Signature)	
P.O. BOX 11468		(Owner's Signature)	
(Street or P.O. Box) PRESCOTT (City) (State)	86304 (Zip Code)	ENTERED IN COMPUTER	
(Continued on page 2)	(Zip Code)	RE 8.19-11	

SCOTT (City)	er's Signature) ARIZONA	
SCOTT	5 ,	
	ARIZONA	
(City)		86304
	(State)	(Zip Code)
(Own	er's Signature)	
(City)	(State)	(Zip Code)
(Own	er's Signature)	
(City)	(State)	(Zip Code)
(Own	er's Signature)	
(City)	(State)	(Zip Code)
6		
recorded, or the warver cannot waiver for the assessment yea 1999, you must qualify for ar 1999, in the proper BLM State C For all mining claims which affidavit of labor on or before filing of this waiver. For all or record a notice of intent to hol following the filing of this waiv Mill and tunnel sites may also payment of the maintenance for	be granted by the BLM. (1 r 2000, which begins at no d file for a waiver no late Office). require assessment work, the December 30th imme- other mining claims or site d on or before the Decemb /er. be listed upon this waiver ee. A notice of intent to h	Example: to obtain a bon on September 1, er than September 1, you must record an diately following the es waived, you must ber 30th immediately
STATEMENT		
information is being collected waiver from the payment of a lished in 30 U.S.C. 28f and the onse to this request is required fit.	t to allow the BLM to dett \$100 per mining claim or e implementing regulations d in accordance with the s	ermine if you qualify site maintenance fee s at 43 CFR 3830. A statute to obtain your
ral agency-sponsored informat 3 control number. ic reporting burden for this f (s) per response, including itaining data, and completing rding this burden estimate, c artment of the Interior, Bure rmation Collection Clearance C	orm is estimated to avera time to review instruct g and reviewing the form or any other aspect of the au of hand Management Officer (WO-630) Mail St	age 8 minutes (0.133 ions, gathering and Direct comments form, to the U.S. (1004-0114) Bureau or 401 LS, 1849 C
FOR OFF	FICIAL SUSE ONLY	RECEIVED RECEIVED RECEIVED FICE
	(City) (Own (City) (Own (City) (Own (City) 5 This form must be filed no assessment year in the BLM S recorded, or the waiver cannot waiver for the assessment yea 1999, you must qualify for an 1999, in the proper BLM State (For all mining claims which affidavit of labor on or before filing of this waiver. For all or record a notice of intent to hol following the filing of this waive Mill and tunnel sites may also payment of the maintenance f required to be filed by the Deco STATEMENT Paperwork Reduction Act of 19 information is being collected waiver from the payment of blished in 30 US.C. 28f and th onse to this request is required fit. I would like you to know that y ral agency-sponsored informat 3 control number. ic reporting burden for this f s) per response, including ntaining data, and completin rating this burden estimate, or artment of the Interior, Bure mation Collection Clearance O U.W,Washington, D.C. 20240.	(Owner's Signature) (City) (State) (Owner's Signature) (City) (State) (City) (State) (City) (State) (City) (State) (City) (State) (State) (State) (City) (State) (State) (State

UNITED STATES DEPARTMENT OF THE INTERIOR BUREAU OF LAND MANAGEMENT

MAINTENANCE FEE WAIVER CERTIFICATION

FORM APPROVED OMB NO. 1004-0114 Expires: December 31, 2006

SEE INSTRUCTIONS ON REVERSE

1. This small miner waiver is filed for the assessment year beginning at noon on September 1, 2011 and ending at noon on September 1, 2012

2. The undersigned and all related parties owned ten or fewer mining claims, mill, or tunnel sites located and maintained on Federal lands in the United States of America on September 1, 2011.

3. The undersigned have performed the assessment work required by law for each mining claim listed prior to filing this waiver and understand that by filing this form; an affidavit of assessment work must be recorded by the December 30th following the filing of this waiver.

4. The undersigned understand that if the assessment work obligation has not yet come due under 30 U.S.C. 28 (for those claims in their first assessment year only); a notice of intent to hold reciting this condition **must** be recorded by the December 30th following the filing of this waiver.

5. The undersigned understand that mill and tunnel sites may also be listed upon this waiver and be waived from payment of the maintenance fee; and that a notice of intent to hold for these sites is required to be recorded by the December 30th immediately following the filing of this waiver.

6. The understand and acknowledge that pursuant to 43 U.S.C. 1212 and 18 U.S.C. 1001; the filing or recording of a false, fictitious, or fraudulent document with the Bureau of Land Management may result in a fine of up to \$250,000, a prison term not to exceed five years, or both.

	CLAIM OR SIT	BLM RECORDATION SERIAL NUMBER			
1. THE TWINS			~	AMC 356826	
2.					
3.			2		
4.				201	
5.					-
6.					SE
7.				2011 AUG 16 A 7 5 PHOENIX, ARIZONA	ZSAT
8.					TTI TTI
9.				,	<u>- 00</u>
10.	240			р С	0
The owner(s) (claimants) of the	he above mining claims	and sites are:	Ban		
B. TIMM (Owner	's Name - Please Print)		- 1 sign	(Owner's Signature)	****
	and the second sec			(e thick b biginitial e)	
BOX 11468(St	treet or P.O. Box)				
PRESCOTT	ARIZONA	86304			
(City)	(State)	(Zip Code)			
J. L. TIMM			Jachi	- L. Timm	_
(Owner	's Name - Please Print)		1	(Owner's Signature)	
P.O. BOX 11468	treet or P.O. Box)		V		
	ARIZONA	86304			
(City)	(State)	(Zip Code)			
mm				are an energy of the balance of the Research of the second	
(Owner	's Name - Please Print)			(Owner's Signature)	
	treet or P.O. Box)				
(C:+-)	(0)		2-1	a man a man and the line of the way was a with the	
(City)	(State)	(Zip Code)		RZ 8-19-1	
(Continued on page 2)				•	

(Owner's Name - Please Print)	(Owner	r's Signature)	State and the second
(Street or P.O. Box)	(City)	(State)	(Zip Code)
(Owner's Name - Please Print)	(Owner	r's Signature)	
(Street or P.O. Box)	(City)	(State)	(Zip Code)
(Owner's Name - Please Print)	(Owner	r's Signature)	
(Street or P.O. Box)	(City)	(State)	(Zip Code)
(Owner's Name - Please Print)	(Owner	r's Signature)	
(Street or P.O. Box)	(City)	(State)	(Zip Code)
INSTRU	JCTIONS		
 This certification is made under the provisions of § 1744 of Title 43 and § 28-28k of Title 30 of the United States Code; and the regulations thereunder (43 CFR Part 3830). The claimant(s) must fill in the dates in paragraph 1 for the beginning and ending of the assessment year for which this waiver is sought. The claimant(s) must fill in the date in paragraph 2 for the beginning of the assessment year for which this waiver is sought. All claim and site names and Bureau of Land Management (BLM) serial numbers must be listed for the mining claims, mill sites, and tunnel sites for which the waiver is sought. All owners of the mining claims, mill sites, and tunnel sites and their addresses must be given. This waiver form must be signed by all the claimants or their designated agent, signed by all of the claimants with proper address given, must be submitted with this waiver. 	 This form must be filed no 1 assessment year in the BLM Star recorded, or the waiver cannot be waiver for the assessment year 1999, you must qualify for and 1999, in the proper BLM State Of For all mining claims which re affidavit of labor on or before th filing of this waiver. For all ot record a notice of intent to hold following the filing of this waive Mill and tunnel sites may also b payment of the maintenance fee required to be filed by the Decen 	e granted by the BLM. (E 2000, which begins at no file for a waiver no late fice). equire assessment work, y he December 30th immec her mining claims or site on or before the Decemb r. e listed upon this waiver by A notice of intent to h	example: to obtain a oon on September 1, r than September 1, you must record an liately following the s waived, you must er 30th immediately and be waived from old for these sites is
NOTICE/BURDEN	HOURS STATEMENT The Paperwork Reduction Act of 199		
 The Privacy Act of 1974, as amended, and the regulation in 43 CFR 2.48(d) provide that you be furnished the following information in connection with the information required by this certification of waiver from rental fees. AUTHORITY: 30 U.S.C. 28-28k; 43 U.S.C. 1201, 1457, 1740, and 1744; and 43 CFR 3830. PRINCIPLE PURPOSE: This information is to be used to verify that the owner(s) (claimants) of a mining claim has complied with 30 U.S.C. 28f and is entitled to perform assessment work in lieu of paying the maintenance fee for the mining claims listed on this form. ROUTINE USE: (1)Adjudication of the claimant(s) certification of waiver from paying the maintenance fee otherwise required by 30 U.S.C. 28f. (2) Disclosure may be made to appropriate Federal agencies when location is made within the agency's geographic area of responsibility. (3) Information from the record and/or the record will be transferred to the appropriate Federal, State, or local agency, or a member of the public in response to a specific request for pertinent information. (4) Information may also be provided to the Department of Justice or in a proceeding before a court or adjudicative body; or to Federal, State, local or foreign agencies when needed for enforcement of civil or criminal codes or applicable regulations concerning title rights upon the public land. EFFECT OF NOT PROVIDING INFORMATION: Disclosure of this information is required by 30 U.S.C. 28f and 43 CFR Part 3830 for those qualified claimants wishing to take the small miner waiver allowed. Failure to supply the information required in this form to support the claimants certification of waiver from payment of the otherwise required maintenance fees will result in the waiver form payment of the otherwise required maintenance fees will result in the waiver form payment of the otherwise required maintenance fee to remain the claimants certification of waiver form payment of the otherwise required maintenance fees will result i	 This information is being collected t for a waiver from the payment of \$1 established in 30 U.S.C. 28f and the response to this request is required benefit. BLM would like you to know that you Federal agency-sponsored information OMB control number. Public reporting burden for this for hours) per response, including timaintaining data, and completing regarding this burden estimate, or Department of the Interior, Bureau Information Collection Clearance Of St, N.W., Washington, D.C. 20240. 	100 per mining claim or implementing regulations in accordance with the su- but do not have to respond in collection unless it disp rm is estimated to avera- ime to review inseruction and reviewing the form any other aspect of thi i of Land Management	site maintenance fee at 43 CFR 3830. A tatute to obtain your to this, or any other, lays a currently valid geseminutes (0.133 one, gathering and . Direct comments s form, to the U.S. (1094) CH 4) Bureau
from payment of the otherwise required maintenance fees will result in the waiver being disallowed and the mining claims subject to forfeiture by BLM under 30 U.S.C. 28i.			

UNITED STATES DEPARTMENT OF THE INTERIOR **BUREAU OF LAND MANAGEMENT**

MAINTENANCE FEE WAIVER CERTIFICATION

FORM APPROVED OMB NO. 1004-0114 Expires: December 31, 2006

SEE INSTRUCTIONS ON REVERSE

1. This small miner waiver is filed for the assessment year beginning at noon on September 1, 2011 and ending at noon on September 1, 2012 .

- 2. The undersigned and all related parties owned ten or fewer mining claims, mill, or tunnel sites located and maintained on Federal lands in the United States of America on September 1, 2011 .
- 3. The undersigned have performed the assessment work required by law for each mining claim listed prior to filing this waiver and understand that by filing this form; an affidavit of assessment work must be recorded by the December 30th following the filing of this waiver.
- 4. The undersigned understand that if the assessment work obligation has not yet come due under 30 U.S.C. 28 (for those claims in their first assessment year only); a notice of intent to hold reciting this condition must be recorded by the December 30th following the filing of this waiver.
- 5. The undersigned understand that mill and tunnel sites may also be listed upon this waiver and be waived from payment of the maintenance fee; and that a notice of intent to hold for these sites is required to be recorded by the December 30th immediately following the filing of this waiver.
- 6. The understand and acknowledge that pursuant to 43 U.S.C. 1212 and 18 U.S.C. 1001; the filing or recording of a false, fictitious, or fraudulent document with the Bureau of Land Management may result in a fine of up to \$250,000, a prison term not to exceed five years, or both.

	CLAIM OR SITE NAME			BLM RECORDATION SERIAL NUMBER	
1. LUCKY KATHY			J	AMC 356827	
2.				<u></u>	
3.				H 201 M	
4.	a na transferia				
5.					
6.					
7.				ATE OFFIC	
8.				PFFI PFFI	
9.				A 9 E	
10.				19-19-	
The owner(s) (claimants) of t B. TIMM	he above mining claims a	and sites are:	k		
(Owner	's Name - Please Print)		- prys	(Owner's Signature)	
P.O. BOX 11468				(omer borghande)	
(S)	treet or P.O. Box)				
PRESCOTT	ARIZONA	86304			
(City)	(State)	(Zip Code)			
J. L. TIMM	's Name - Please Print)		Jachi	J. Tram	
BOX 11468	s rune rieuse r rint)		0	(Owner's Signature)	
(S 	treet or P.O. Box) <u>ARIZONA</u> (State)	86304 (Zip Code)			
5	's Name - Please Print)			(Owner's Signature)	
(Si	treet or P.O. Box)				
(City)	(State)	(Zip Code)	Jun	NITERED IN COMPUTER	
(Continued on page 2)		and the second	Lass	a will a sease a minimum of the contract of th	
				RE 8-19.11	

(Owner's Name - Please Print)	(Owne	er's Signature)	*****
(Street or P.O. Box)	(City)	(State)	(Zip Code)
(Owner's Name - Please Print)	(Owne	er's Signature)	
(Street or P.O. Box)	(City)	(State)	(Zip Code)
(Owner's Name - Please Print)	(Owned	er's Signature)	
(Street or P.O. Box)	(City)	(State)	(Zip Code)
(Owner's Name - Please Print)	(Owne	er's Signature)	ana ana ana amin'ny farana amin'ny farana amin'ny farana amin'ny farana amin'ny farana amin'ny farana amin'ny f
(Street or P.O. Box)	(City)	(State)	(Zip Code)
INSTRU	CTIONS		
 This certification is made under the provisions of § 1744 of Title 43 and § 28-28k of Title 30 of the United States Code; and the regulations thereunder (43 CFR Part 3830). The claimant(s) must fill in the dates in paragraph 1 for the beginning and ending of the assessment year for which this waiver is sought. The claimant(s) must fill in the date in paragraph 2 for the beginning of the assessment year for which this waiver is sought. All claim and site names and Bureau of Land Management (BLM) serial numbers must be listed for the mining claims, mill sites, and tunnel sites for which the waiver is sought. All owners of the mining claims, mill sites, and tunnel sites and their addresses must be given. This waiver form must be signed by all the claimants or their designated agent, in original form. If an agent is designated, a notarized designation of agent, signed by all of the claimants with proper address given, must be submitted with this waiver. 	 This form must be filed no assessment year in the BLM Sta recorded, or the waiver cannot l waiver for the assessment year 1999, you must qualify for an 1999, in the proper BLM State C For all mining claims which r affidavit of labor on or before filing of this waiver. For all o record a notice of intent to hold following the filing of this waiv Mill and tunnel sites may also payment of the maintenance fe required to be filed by the Dece 	equire assessment work, the December 30th immed ther mining claims or site d on or before the Decemb er. be listed upon this waiver e. A notice of intent to h	you must record an diately following the swaived, you must ber 30th immediately and be waived from old for these sites is
NOTICE/BURDEN H	IOURS STATEMENT		
The Privacy Act of 1974, <i>as amended</i> , and the regulation in 43 CFR 2.48(d) provide that you be furnished the following information in connection with the information required by this certification of waiver from rental fees. AUTHORITY: 30 U.S.C. 28-28k; 43 U.S.C. 1201, 1457, 1740, and 1744; and 43 CFR 3830.	The Paperwork Reduction Act of 19 This information is being collected for a waiver from the payment of \$ established in 30 U.S.C. 28f and the response to this request is required benefit.	to allow the BLM to dete 100 per mining claim or implementing regulations	ermine if you qualify site maintenance fee s at 43 CFR 3830. A
PRINCIPLE PURPOSE: This information is to be used to verify that the owner(s) (claimants) of a mining claim has complied with 30 U.S.C. 28f and is entitled to perform assessment work in lieu of paying the maintenance fee for the mining claims listed on this form.	BLM would like you to know that y Federal agency-sponsored informati OMB control number.	ou do not have to respond on collection unless it disp	to this, or any other, lays a currently valid
 ROUTINE USE: (1)Adjudication of the claimant(s) certification of waiver from paying the maintenance fee otherwise required by 30 U.S.C. 28f. (2) Disclosure may be made to appropriate Federal agencies when location is made within the agency's geographic area of responsibility. (3) Information from the record and/or the record will be transferred to the appropriate Federal, State, or local agency, or a member of the public in response to a specific request for pertinent information. (4) Information may also be provided to the Department of Justice or in a proceeding before a court or adjudicative body; or to Federal, State, local or 	Public reporting burden for this for hours) per response, including maintaining data, and completing regarding this burden estimate, o Department of the Interior, Burea Information Collection Clearance O St, N.W., Washington, D.C. 20240.	time to review instruct and reviewing the form r any other aspect of th au of Land Management, fficer (WO630), Mail St	ions, gathering and Direct comments is form, to the U.S. (1004-0114) Bureau of 401 LS, 1849 C
foreign agencies when needed for enforcement of civil or criminal codes or applicable regulations concerning title rights upon the public land. EFFECT OF NOT PROVIDING INFORMATION: Disclosure of this information is required by 30 U.S.C. 28f and 43 CFR Part 3830 for those qualified claimants wishing to take the small miner waiver allowed. Failure to supply the information required in this form to support the claimants certification of waiver from payment of the otherwise required maintenance fees will result in the waiver being disallowed and the mining claims subject to forfeiture by BLM under 30 U.S.C. 28i.	FOR OFF	ICIAL USE ONB 16 A 7:59	ECEIVED STATE OFFICE

~

(Form 3830-2, page 2)

When Recorded Return Document to:

B. Timm	
P.O. Box 11468	
Prescott, AZ 86304	
	······································

Check here is this is a change of address.

Telephone: 928-445-1917

E-mail address:

AFFIDAVIT OF PERFORMANCE OF ANNUAL WORK 3 201 3 1. State of Arizona, County of <u>Yavapai</u> SS: BLM ENIX, ARIZON **UUG** Date 2. I (Name) Bryan Timm Stamp σ 3. Reside at (Address) P.O. Box 11468 City Prescott County Yavapai сп

A second s

State AZ Zip 86304 being duly sworn, depose and say that I am a citizen of the United States, more than eighteen years of age, and that all of the facts set forth in this affidavit, subject to the provisions and penalties of 18 U.S.C. 1001 pertaining to the filing of false, fictitious, or fraudulent statements with the United States, are true and correct according to the best of my knowledge, information and belief. 4. Owner's name and address (If not shown in Items 1-3 above).

5. That I am personally acquainted with the mining claim(s). The work and improvements were made by and at the expense of the owner(s) of said claim(s). Said contiguous group of claims, listed on this document, are situated in the

Hassavampa

_ (optional) Mining District; Yavapai / Walker County, Arizona.

		T		 T	<u> </u>	T.
Line No.	AMC NUMBER	CLAIM/SITE NAME	COUNTY RECORDER DATA (If available)	TWP	RNG	SEC
1	356822	Stons Hidde Hole	Book 3550 - Page 479	13 N	2 W	20/21 29/28
2	356823	Stons Roost # 1 & 2	Book 3429 - Page 362	13 N	2 W	20/29
3	356824	Golden Venture # 1	Book 3096 - Page 774	12.5 N	2 W	26
4	356825	Crazy 8 # 1 - 2 - 3 - 4	Book 3304 - Page 9 & 10	13 N	2 W	32/33
5	356826	The Twins	Book 2890 - Page 051	12.5 N	2 W	25/26
6	356827	Lucky Kathy	Book 2890 - Page 053	13 N	2 W	32

Form: MCF108 Revised Jan. 2006 LINERED IN CONFUTER Page 1 of 2

8-19-11

AFFIDAVIT OF PERFORMANCE OF ANNUAL WORK - page 2

				BLM Date Stamp	 2011 AUG I 6 A 7 5 Phoenix, Arizona	BLMAZSTATE OFFICE	54 L
		· · · · ·		<u>,</u>	 <u>> 3</u>	<u></u>	
7	• • .			· ·			
8							
9				. <u></u>			
10							

6. That between the dates starting at 12 o'clock noon on September 1, $20 \ 10$ and ending at 12 o'clock noon on September 1, $20 \ 11$ at least $\frac{125.00}{10}$ dollars worth of work and improvements were done and performed upon said claim(s) or upon one or more of a contiguous group of claims for the benefit of all, wholly or partly outside of a contiguous group of claims for the benefit of all, not including the location work.

7. That the following persons were employed to perform the work and improvements described herein:

B. Timm, and P. L. Heck

8. That the work and improvements performed were: Road repair & improvements, mineral exploration and

reclamation of disturbed areas.

9. Dated: 8/12/2011_Signature:	
SUBSCRIBED AND SWORN TO before me, a Notary F	Public, this 12th day of August 20 11
By: Bry AN, T. TIMM Notary Public M Roles My Commission Expires April 26, 201	Michael W. Robinson Notary Public Yavapai County, Arizona My Comm. Expires 04-26-2014
Bureau of Land Management Arizona State Office www.az.blm.gov	No. of Claims: $6 \times \$10 = 60^{\circ0}$ Check No.: 1511 Init. 52 Receipt No.: 3406206 For BLM Use Only

Form: MCF108 Revised Jan. 2006 Page 2 of 2

This form is available from the Arizona Department of Mines & Mineral Resources and may be reproduced.

United States Department of the Interior Bureau of Land Management LANDS/RECREATION & PLANNING ONE N CENTRAL AVE PHOENIX, AZ 85004 -2203

Phone: 602-417-9200

No:

2406206

Transaction #: 2481469 **Date of Transaction:** 08/16/2011

CUSTOMER:

BRYAN TIMM 711 W DELANO AVE PRESCOTT,AZ 86301-1103 US

LINE #	QTY	DESCRIPTION	REMARKS	UNIT PRICE	TOTAL
1	1.00	LOCATABLE MINERALS / MINING CLAIMS-NOT NEW-UNADJUD,ONE AUTH NO. ONLY / MINING CLAIM MONEY RECEIVED CASES: AMC335414/\$70.00	WAIVER & POL (7)	- n/a -	70.00
			ΤΟΤΑ	L:	\$70.00

	PAYMENT INFORMATION						
1	AMOUNT:	70.00	POSTMARKED:	N/A			
	TYPE:	CHECK	RECEIVED:	08/16/2011			
	CHECK NO:	1511					
		TIMM, BRYAN T 711 W DELANO AVE PRESCOTT AZ 86301-1103 US					

REMARKS

This receipt was generated by the automated BLM Collections and Billing System and is a paper representation of a portion of the official electronic record contained therein.

Receipt used to earn:

AMC 335414 - POL AMC 356822-827-POLS

Receipt

UNITED STATES DEPARTMENT OF THE INTERIOR BUREAU OF LAND MANAGEMENT

MAINTENANCE FEE WAIVER CERTIFICATION

SEE INSTRUCTIONS ON REVERSE

1. This small miner waiver is filed for the assessment year beginning at noon on September 1, 2010 and ending at noon on September 1, 2011

The undersigned and all related parties owned ten or fewer mining claims, mill, or tunnel sites located and maintained on Federal lands in the United 2 States of America on September 1, 2010.

406

- 3. The undersigned have performed the assessment work required by law for each mining claim listed prior to filing this waiver and understand that by filing this form; an affidavit of assessment work must be recorded by the December 30th following the filing of this waiver.
- 4. The undersigned understand that if the assessment work obligation has not yet come due under 30 U.S.C. 28 (for those claims in their first assessment year only); a notice of intent to hold reciting this condition must be recorded by the December 30th following the filing of this waiver.
- 5. The undersigned understand that mill and tunnel sites may also be listed upon this waiver and be waived from payment of the maintenance fee: and that a notice of intent to hold for these sites is required to be recorded by the December 30th immediately following the filing of this waiver.
- 6. The undersigned understand and acknowledge that pursuant to 43 U.S.C. 1212 and 18 U.S.C. 1001; the filing or recording of a false, fictitious, or fraudulent document with the Bureau of Land Management may result in a fine of up to \$250,000, a prison term not to exceed five years, or both.

7. The mining claims, mill or tunnel sites for which this waiver from payment of the maintenance fees is requested are:

CLAIM OR SITE NAME			BLM RECORDATION SERIAL NUMBER
1. STONS HIDDE HOLE		AMC 356822	
2.			P 2
3.			
4.	Tu tu		
5.			× 25 7 E
6.			ARIZ A
7.			
8.			
9.		4,94,997,979,979,979,979,979,979,979,979	
10.	- () - ()		
P.O. BOX 11468 (S PRESCOTT (City) B.ALBRIGHT (Owne P.O. BOX 11468	the above mining claims i r's Name - Please Print) Greet or P.O. Box) ARIZONA (State) r's Name - Please Print) Greet or P.O. Box) ARIZONA (State)	and sites are: <u>86304</u> (Zip Code) <u>86304</u> (Zip Code)	BAlbingty (Owner's Signature)
(S	treet or P.O. Box)		(Owner's Signature)
(City) (Continued on page 2)	(State)	(Zip Code)	ENTERED INTO COMPUTER
			ENTERED INTO COMPUTER

356822 AMC ANC

> FORM APPROVED OMB NO. 1004-0114 Expires: December 31, 2006

335414

(Owner's Name - Please Print)	(Own	er's Signature)	
(Street or P.O. Box)	(City)	(State)	(Zip Code)
(Owner's Name - Please Print)	(Own	er's Signature)	
(Street or P.O. Box)	(City)	(State)	(Zip Code)
(Owner's Name - Please Print)	(Own	er's Signature)	
(Street or P.O. Box)	(City)	(State)	(Zip Code)
(Owner's Name - Please Print)	(Own	er's Signature)	
(Street or P.O. Box)	(City)	(State)	(Zip Code)
INCTO	UCTIONS		
 This certification is made under the provisions of § 1744 of Title 43 and § 28-28k of Title 30 of the United States Code; and the regulations thereunder (43 CFR Part 3830). The claimant(s) must fill in the dates in paragraph 1 for the beginning and ending of the assessment year for which this waiver is sought. The claimant(s) must fill in the date in paragraph 2 for the beginning of the assessment year for which this waiver is sought. All claim and site names and Bureau of Land Management (BLM) serial numbers must be listed for the mining claims, mill sites, and tunnel sites for which the waiver is sought. All owners of the mining claims, mill sites, and tunnel sites and their addresses must be given. This waiver form must be signed by all the claimants or their designated agent, in original form. If an agent is designated, a notarized designation of agent, signed by all of the claimants with proper address given, must be submitted with this waiver. 	 This form must be filed no assessment year in the BLM Si recorded, or the waiver cannot waiver for the assessment year 1999, you must qualify for ar 1999, in the proper BLM State 0 For all mining claims which affidavit of labor on or before filing of this waiver. For all crecord a notice of intent to hold following the filing of this waiv Mill and tunnel sites may also payment of the maintenance for required to be filed by the Decord 	be granted by the BLM. (fr r 2000, which begins at no d file for a waiver no late Office). require assessment work, y the December 30th immed other mining claims or site d on or before the Decemb yer. be listed upon this waiver ee. A notice of intent to h	ixample: to obtain a oon on September 1, r than September 1, you must record an liately following the s waived, you must er 30th immediately and be waived from old for these sites is
NOTICE/BURDEN	HOURS STATEMENT		
The Privacy Act of 1974, <i>as amended</i> , and the regulation in 43 CFR 2.48(d) provide that you be furnished the following information in connection with the information required by this certification of waiver from rental fees. AUTHORITY: 30 U.S.C. 28-28k; 43 U.S.C. 1201, 1457, 1740, and 1744; and 43 CFR 3830.	The Paperwork Reduction Act of 19 This information is being collected for a waiver from the payment of established in 30 U.S.C. 28f and th response to this request is required benefit.	to allow the BLM to dete \$100 per mining claim or e implementing regulations	ermine if you qualify site maintenance fee at 43 CFR 3830. A
PRINCIPLE PURPOSE: This information is to be used to verify that the owner(s) (claimants) of a mining claim has complied with 30 U.S.C. 28f and is entitled to perform assessment work in lieu of paying the maintenance fee for the mining claims listed on this form.	BLM would like you to know that Federal agency–sponsored informat OMB control number.	you do not have to respond ion collection unless it disp	to this, or any other, lays a currently valid
ROUTINE USE: (1)Adjudication of the claimant(s) certification of waiver from paying the maintenance fee otherwise required by 30 U.S.C. 28f. (2) Disclosure may be made to appropriate Federal agencies when location is made within the agency's geographic area of responsibility. (3) Information from the record and/or the record will be transferred to the appropriate Federal, State, or local agency, or a member of the public in response to a specific request for pertinent information. (4) Information may also be provided to the Department of Justice or in a proceeding before a court or adjudicative body; or to Federal, State, local or	Public reporting burden for this form is estimated to average 8 minutes (0. hours) per response, including time to review instructions, gathering a maintaining data, and completing and reviewing the former. Direct comme regarding this burden estimate, or any other aspect of this form, to the U Department of the Interior, Bureau of Land Management, (1004-0114) Bur Information Collection Clearance Officer (WO-630), Mail Stop 401 LS, 1849 St, N.W., Washington, D.C. 20240.		
foreign agencies when needed for enforcement of civil or criminal codes or applicable regulations concerning title rights upon the public land. EFFECT OF NOT PROVIDING INFORMATION: Disclosure of this information is required by 30 U.S.C. 28f and 43 CFR Part 3830 for those qualified claimants wishing to take the small miner waiver allowed. Failure to supply the information required in this form to support the claimants certification of waiver from payment of the otherwise required maintenance fees will result in the waiver being disallowed and the mining claims subject to forfeiture by BLM under 30 U.S.C. 28i.	FOR OFF	FICIAL USE OF LLY A RILE OF FICE	

UNITED STATES DEPARTMENT OF THE INTERIOR BUREAU OF LAND MANAGEMENT

MAINTENANCE FEE WAIVER CERTIFICATION

FORM OMB N

FORM APPROVED OMB NO. 1004-0114 Expires: December 31, 2006

SEE INSTRUCTIONS ON REVERSE

1. This small miner waiver is filed for the assessment year beginning at noon on September 1, 2010 and ending at noon on September 1, 2011 .

- 2. The undersigned and all related parties owned ten or fewer mining claims, mill, or tunnel sites located and maintained on Federal lands in the United States of America on September 1, <u>2010</u>.
- 3. The undersigned have performed the assessment work **required by law** for each mining claim listed **prior to filing this waiver** and understand that by filing this form; an affidavit of assessment work **must** be recorded by the December 30th following the filing of this waiver.
- 4. The undersigned understand that if the assessment work obligation has not yet come due under 30 U.S.C. 28 (for those claims in their first assessment year only); a notice of intent to hold reciting this condition **must** be recorded by the December 30th following the filing of this waiver.
- 5. The undersigned understand that mill and tunnel sites may also be listed upon this waiver and be waived from payment of the maintenance fee; and that a notice of intent to hold for these sites is required to be recorded by the December 30th immediately following the filing of this waiver.
- 6. The undersigned understand and acknowledge that pursuant to 43 U.S.C. 1212 and 18 U.S.C. 1001; the filing or recording of a false, fictitious, or fraudulent document with the Bureau of Land Management may result in a fine of up to \$250,000, a prison term not to exceed five years, or both.

7. The mining claims, mill or tunnel sites for which this waiver from payment of the maintenance fees is requested are:

CLAIM OR SITE NAME			BLM RECORDATION SERIAL NUMBER	
1. STONS ROOST #1 & 2			AMC 356823	
2.				
3.			1	BLI 20
4.				L.М Д 2010 -
5.				AUG RE
6.				CEI STA 25
7.				R
8.				
9.				FIC
10.	-11	0.0		
P.O. BOX 11468	's Name - Please Print)	and sites are:	9 ABA	(Owner's Signature)
(S	treet or P.O. Box) ARIZONA	86304		
(City)	(State)	(Zip Code)		
P.O. BOX 11468	r's Name - Please Print) treet or P.O. Box) ARIZONA (State)		<u>SA</u>	(Owner's Signature)
	's Name - Please Print)	((Owner's Signature)
(S	treet or P.O. Box)			
(City)	(State)	(Zip Code)		
(Continued on page 2)			ENTERED INT 9/14/20	O COMPUTER

			,	
(Owner's Name - Please Print)	(Owner's Signature)			
(Street or P.O. Box)	(City)	(State)	(Zip Code)	
(Owner's Name - Please Print)	(Owne	er's Signature)	μ	
(Street or P.O. Box)	(City)	(State)	(Zip Code)	
(Owner's Name - Please Print)	(Owne	er's Signature)		
(Street or P.O. Box)	(City)	(State)	(Zip Code)	
(Owner's Name - Please Print)	(Owne	er's Signature)		
(Street or P.O. Box)	(City)	(State)	(Zip Code)	
INSTRU	JCTIONS			
 This certification is made under the provisions of § 1744 of Title 43 and § 28-28k of Title 30 of the United States Code; and the regulations thereunder (43 CFR Part 3830). The claimant(s) must fill in the dates in paragraph 1 for the beginning and ending of the assessment year for which this waiver is sought. The claimant(s) must fill in the date in paragraph 2 for the beginning of the assessment year for which this waiver is sought. All claim and site names and Bureau of Land Management (BLM) serial numbers must be listed for the mining claims, mill sites, and tunnel sites for which the waiver is sought. All owners of the mining claims, mill sites, and tunnel sites and their addresses must be given. This waiver form must be signed by all the claimants or their designated agent, in original form. If an agent is designated, a notarized designation of agent, signed by all of the claimants with proper address given, must be submitted with this waiver. 	 This form must be filed no assessment year in the BLM Starecorded, or the waiver cannot be waiver for the assessment year 1999, you must qualify for and 1999, in the proper BLM State O For all mining claims which reaffidavit of labor on or before the filing of this waiver. For all of record a notice of intent to hold following the filing of this waived Mill and tunnel sites may also be payment of the maintenance feer required to be filed by the Decertified by the Decertified and the file of the maintenance for the mainten	be granted by the BLM. (E 2000, which begins at no d file for a waiver no late office). equire assessment work, y the December 30th immec ther mining claims or site 1 on or before the Decemb er. be listed upon this waiver e. A notice of intent to h	ixample: to obtain a oon on September 1, er than September 1, you must record an liately following the swaived, you must er 30th immediately and be waived from old for these sites is	
NOTICE/BURDEN	HOURS STATEMENT			
The Privacy Act of 1974, <i>as amended</i> , and the regulation in 43 CFR 2.48(d) provide that you be furnished the following information in connection with the information required by this certification of waiver from rental fees. AUTHORITY: 30 U.S.C. 28-28k; 43 U.S.C. 1201, 1457, 1740, and 1744; and 43 CFR 3830. PRINCIPLE PURPOSE: This information is to be used to verify that the owner(s) (claimants) of a mining claim has complied with 30 U.S.C. 28f and is	 The Paperwork Reduction Act of 199 This information is being collected for a waiver from the payment of \$ established in 30 U.S.C. 28f and the response to this request is required benefit. BLM would like you to know that ye Federal agency-sponsored informatic 	to allow the BLM to dete 100 per mining claim or implementing regulations in accordance with the st ou do not have to respond	rmine if you qualify site maintenance fee at 43 CFR 3830. A tatute to obtain your to this, or any other,	
 Senter(a) (contained by the main goal matrix complete with both and by the maintenance fee for the mining claims listed on this form. ROUTINE USE: (1)Adjudication of the claimant(s) certification of waiver from paying the maintenance fee otherwise required by 30 U.S.C. 28f. (2) Disclosure may be made to appropriate Federal agencies when location is made within the agency's geographic area of responsibility. (3) Information from the record and/or the record will be transferred to the appropriate Federal, State, or local agency, or a member of the public in response to a specific request for pertinent information. (4) Information may also be provided to the Department of Justice or in a proceeding before a court or adjudicative body; or to Federal, State, local or foreign agencies when needed for enforcement of civil or criminal codes or applicable regulations concerning title rights upon the public land. EFFECT OF NOT PROVIDING INFORMATION: Disclosure of this information is required by 30 U.S.C. 28f and 43 CFR Part 3830 for those qualified claimants wishing to take the small miner waiver allowed. Failure to supply the information required in this form to support the claimants certification of waiver from payment of the otherwise required maintenance fees will result in the waiver being disallowed and the mining claims subject to forfeiture by BLM under 30 U.S.C. 28i. 	OMB control number. Public reporting burden for this fo hours) per response, including t maintaining data, and completing regarding this burden estimate, or Department of the Interior, Burea Information Collection Clearance Of St, N.W., Washington, D.C. 20240.	orm is estimated to average time to review instruction r any other aspect of this un of Land-Management, fficer (WO 630), ME Sto CICIAL USE ONLY ARIZONA	ge 8 minutes (0.133 ions, gathering and Direct comments is form, to the U.S. (100+0114) Bureau op 40t LS, 1849 C AZSTATE OFFICE OFFICE OFFICE	
			L.J.	

UNITED STATES DEPARTMENT OF THE INTERIOR BUREAU OF LAND MANAGEMENT

MAINTENANCE FEE WAIVER CERTIFICATION



AMA 356 82 2-FORM APPROVED OMB NO. 1004-0114 Expires: December 31, 2006

SEE INSTRUCTIONS ON REVERSE

1. This small miner waiver is filed for the assessment year beginning at noon on September 1, 2010 and ending at noon on September 1, 2011 .

- 2. The undersigned and all related parties owned ten or fewer mining claims, mill, or tunnel sites located and maintained on Federal lands in the United States of America on September 1, 2010.
- 3. The undersigned have performed the assessment work **required by law** for each mining claim listed **prior to filing this waiver** and understand that by filing this form; an affidavit of assessment work **must** be recorded by the December 30th following the filing of this waiver.
- 4. The undersigned understand that if the assessment work obligation has not yet come due under 30 U.S.C. 28 (for those claims in their first assessment year only); a notice of intent to hold reciting this condition **must** be recorded by the December 30th following the filing of this waiver.
- 5. The undersigned understand that mill and tunnel sites may also be listed upon this waiver and be waived from payment of the maintenance fee; and that a notice of intent to hold for these sites is required to be recorded by the December 30th immediately following the filing of this waiver.
- 6. The undersigned understand and acknowledge that pursuant to 43 U.S.C. 1212 and 18 U.S.C. 1001; the filing or recording of a false, fictitious, or fraudulent document with the Bureau of Land Management may result in a fine of up to \$250,000, a prison term not to exceed five years, or both.

7. The mining claims, mill or tunnel sites for which this waiver from payment of the maintenance fees is requested are:

1. GOLDEN VENTURE #1			
			AMC 356824
2.			
3.			BE
4.			H B M
5.			AN
6.	1		×. 2
7.			AR THE
8.			
9.			
10.			E E E E E E E E E E E E E E E E E E E
The owner(s) (claimants) of the J.F.BURKE (Owner's	above mining claims a Name - Please Print)	and sites are:	AFBUERAR (Owner's Signature)
P.O. BOX 11468	eet or P.O. Box)		ſ
PRESCOTT	ARIZONA	86304	
(City)	(State)	(Zip Code)	
			Eh la MA
S.A. MUELLER	Name - Please Print)		SA Muellu (Owner's Signature)
	Name - Please Print)		(Owner's Signature)
P.O. BOX 11468 (Stre	et or P.O. Box)		
PRESCOTT	ARIZONA	86304	
(City)	(State)	(Zip Code)	
D THE ARA			k T
B. TIMM (Owner's]	Name - Please Print)	·	Bryn . ((Owner's Signature)
P.O. BOX 11468	,		
(Stre	et or P.O. Box)		
PRESCOTT	ARIZONA	86304	
(City)	(State)	(Zip Code)	
(City)	()		

(Owner's Name - Please Print)	(Own	er's Signature)	
(Street or P.O. Box)	(City)	(State)	(Zip Code)
(Owner's Name - Please Print)	(Own	er's Signature)	
(Street or P.O. Box)	(City)	(State)	(Zip Code)
(Owner's Name - Please Print)	(Own	er's Signature)	
(Street or P.O. Box)	(City)	(State)	(Zip Code)
(Owner's Name - Please Print)	(Own	er's Signature)	
(Street or P.O. Box)	(City)	(State)	(Zip Code)
INSTRU	UCTIONS		
 This certification is made under the provisions of § 1744 of Title 43 and § 28-28k of Title 30 of the United States Code; and the regulations thereunder (43 CFR Part 3830). The claimant(s) must fill in the dates in paragraph 1 for the beginning and ending of the assessment year for which this waiver is sought. The claimant(s) must fill in the date in paragraph 2 for the beginning of the assessment year for which this waiver is sought. All claim and site names and Bureau of Land Management (BLM) serial numbers must be listed for the mining claims, mill sites, and tunnel sites for which the waiver is sought. All owners of the mining claims, mill sites, and tunnel sites and their addresses must be given. This waiver form must be signed by all the claimants or their designated agent, in original form. If an agent is designated, a notarized designation of agent, signed by all of the claimants with proper address given, must be submitted with this waiver. 	 This form must be filed no assessment year in the BLM S recorded, or the waiver cannot waiver for the assessment yea 1999, you must qualify for at 1999, in the proper BLM State (For all mining claims which affidavit of labor on or before filing of this waiver. For all or record a notice of intent to hol following the filing of this waiv Mill and tunnel sites may also payment of the maintenance for required to be filed by the Decord 	tate Office where the minin be granted by the BLM. (F r 2000, which begins at no ad file for a waiver no late Office). require assessment work, y the December 30th immec other mining claims or site Id on or before the Decemb yer. be listed upon this waiver ee. A notice of intent to h	g claims or sites are example: to obtain a soon on September 1, r than September 1, you must record an liately following the s waived, you must ber 30th immediately and be waived from old for these sites is
NOTICE/BURDEN	HOURS STATEMENT		
The Privacy Act of 1974, <i>as amended</i> , and the regulation in 43 CFR 2.48(d) provide that you be furnished the following information in connection with the information required by this certification of waiver from rental fees. AUTHORITY: 30 U.S.C. 28-28k; 43 U.S.C. 1201, 1457, 1740, and 1744; and 43 CFR 3830.	The Paperwork Reduction Act of 19 This information is being collected for a waiver from the payment of established in 30 U.S.C. 28f and th response to this request is required benefit.	to allow the BLM to dete \$100 per mining claim or e implementing regulations	rmine if you qualify site maintenance fee at 43 CFR 3830. A
PRINCIPLE PURPOSE: This information is to be used to verify that the owner(s) (claimants) of a mining claim has complied with 30 U.S.C. 28f and is entitled to perform assessment work in lieu of paying the maintenance fee for the mining claims listed on this form.	BLM would like you to know that Federal agency-sponsored informat OMB control number.	ion collection unless if disp	lays a currently valid
ROUTINE USE: (1)Adjudication of the claimant(s) certification of waiver from paying the maintenance fee otherwise required by 30 U.S.C. 28f. (2) Disclosure may be made to appropriate Federal agencies when location is made within the agency's geographic area of responsibility. (3) Information from the record and/or the record will be transferred to the appropriate Federal, State, or local agency, or a member of the public in response to a specific request for pertinent information. (4) Information may also be provided to the Department of Justice or in a proceeding before a court or adjudicative body; or to Federal, State, local or foreign agencies when needed for enforcement of civil or criminal codes or applicable regulations concerning title rights upon the public land.	Public reporting burden for this f hours) per response, including maintaining data, and completing regarding this burden estimate, of Department of the Interior, Bure Information Collection Clearance O St, N.W., Washington, D.C. 20240. FOR OFF	time to review instruct g and reviewing the form or any other aspect of thi au of Land Management, Officer (WO-630) Mail St FICIAL USE ONLY	s, gathering and Direct comments form, to the U.S. (004-0114) Bureau p 401 LS, 1849 C
EFFECT OF NOT PROVIDING INFORMATION: Disclosure of this information is required by 30 U.S.C. 28f and 43 CFR Part 3830 for those qualified claimants wishing to take the small miner waiver allowed. Failure to supply the information required in this form to support the claimants certification of waiver from payment of the otherwise required maintenance fees will result in the waiver being disallowed and the mining claims subject to forfeiture by BLM under 30 U.S.C. 28i.		A 8: 4	

۰.

FORM APPROVED OMB NO. 1004-0114

Expires: December 31, 2006

Form 3830-2 (January 2004)

UNITED STATES DEPARTMENT OF THE INTERIOR BUREAU OF LAND MANAGEMENT

MAINTENANCE FEE WAIVER CERTIFICATION

SEE INSTRUCTIONS ON REVERSE

1. This small miner waiver is filed for the assessment year beginning at noon on September 1, 2010 and ending at noon on September 1, 2011 .

- 2. The undersigned and all related parties owned ten or fewer mining claims, mill, or tunnel sites located and maintained on Federal lands in the United States of America on September 1, 2010.
- 3. The undersigned have performed the assessment work **required by law** for each mining claim listed **prior to filing this waiver** and understand that by filing this form; an affidavit of assessment work **must** be recorded by the December 30th following the filing of this waiver.
- 4. The undersigned understand that if the assessment work obligation has not yet come due under 30 U.S.C. 28 (for those claims in their first assessment year only); a notice of intent to hold reciting this condition **must** be recorded by the December 30th following the filing of this waiver.
- 5. The undersigned understand that mill and tunnel sites may also be listed upon this waiver and be waived from payment of the maintenance fee; and that a notice of intent to hold for these sites is required to be recorded by the December 30th immediately following the filing of this waiver.
- 6. The understand and acknowledge that pursuant to 43 U.S.C. 1212 and 18 U.S.C. 1001; the filing or recording of a false, fictitious, or fraudulent document with the Bureau of Land Management may result in a fine of up to \$250,000, a prison term not to exceed five years, or both.

7. The mining claims, mill or tunnel sites for which this waiver from payment of the maintenance fees is requested are:

CLAIM OR SITE NAME 1. CRAZY 8 # 1 - 2 - 3 - 4			BLM RECORDATION SERIAL NUMBER
			AMC 356825
2.			
3.		3	2010 M
4.			AND ARE
5.			STECH
6.			A S AT
7.			AZON/
8.			
9.			
10.			
The owner(s) (claimants) of t	he above mining claims	and sites are:	DEP. 101/20
J.F.BURKE (Owner	's Name - Please Print)		(Owner's Signature)
P.O. BOX 11468			
(S	treet or P.O. Box)		
PRESCOTT	ARIZONA	86304	
(City)	(State)	(Zip Code)	
S.A. MUELLER			SA Muelles (Owner's Signature)
(Owner	's Name - Please Print)		(Owner's Signature)
P.O. BOX 11468			
	treet or P.O. Box)		
PRESCOTT (City)	ARIZONA (State)	<u>86304</u> (Zip Code)	
B. HECK			1106 Abert
(Owner	's Name - Please Print)		(Owner's Signature)
P.O. BOX 11468			
(S	treet or P.O. Box)		[1] 20 26일 · 20 26일
PRESCOTT	ARIZONA	86304	
(City)	(State)	(Zip Code)	1 1 -
(Continued on page 2)			ENTERED INTO COMPUTER

		h	
	(Owner's Signature)	- penn.	B. TIMM (Owner's Name - Please Print)
96204		BDESCOTT	
86304 (Zip Code)	DTTARIZONA(City)(State)	PRESCOTT (City)	P.O. BOX 11468 (Street or P.O. Box)
nena as a sa Tangan da sa sa Tangan da sa sa	(Owner's Signature)		(Owner's Name - Please Print)
(Zip Code)	(City) (State)	(City)	(Street or P.O. Box)
n nga sa karang Nga pangangan sa karang Nga pangangan sa karang	(Owner's Signature)		(Owner's Name - Please Print)
(Zip Code)	(City) (State)	(City)	(Street or P.O. Box)
	(Owner's Signature)		(Owner's Name - Please Print)
(Zip Code)	(City) (State)	(City)	(Street or P.O. Box)
		UCTIONS	INSTRI
M. (Example: to obtain a at noon on September I, o later than September I, ork, you must record an mmediately following the r sites waived, you must cember 30th immediately aiver and be waived from t to hold for these sites is	form must be filed no later than September 1s ment year in the BLM State Office where the minin led, or the waiver cannot be granted by the BLM. (If r for the assessment year 2000, which begins at no you must qualify for and file for a waiver no late in the proper BLM State Office). I mining claims which require assessment work, y vit of labor on or before the December 30th immed of this waiver. For all other mining claims or site l a notice of intent to hold on or before the Decemb ring the filing of this waiver. and tunnel sites may also be listed upon this waiver ent of the maintenance fee. A notice of intent to h ed to be filed by the December 30th following the fil	 recorded, or the wai waiver for the asse 1999, you must qu 1999, in the proper I 8. For all mining clai affidavit of labor o filing of this waive record a notice of i following the filing 9. Mill and tunnel site payment of the ma 	 This certification is made under the provisions of § 1744 of Title 43 and § 28-28k of Title 30 of the United States Code; and the regulations thereunder (43 CFR Part 3830). The claimant(s) must fill in the dates in paragraph 1 for the beginning and ending of the assessment year for which this waiver is sought. The claimant(s) must fill in the date in paragraph 2 for the beginning of the assessment year for which this waiver is sought. All claim and site names and Bureau of Land Management (BLM) serial numbers must be listed for the mining claims, mill sites, and tunnel sites for which the waiver is sought. All owners of the mining claims, mill sites, and tunnel sites and their addresses must be given. This waiver form must be signed by all the claimants or their designated agent, in original form. If an agent is designated, a notarized designation of agent, signed by all of the claimants with proper address given, must be submitted with this waiver.
	EMENT	HOURS STATEMENT	NOTICE/BURDEN
o determine if you qualify n or site maintenance fee titions at 43 CFR 3830. A the statute to obtain your pond to this, or any other, displays a currently valid average minutes (0.133 form. Direct comments	orting burden for this form is estimated to avera r response, including time to review matructions and reviewing theorem	This information is bein for a waiver from the p established in 30 U.S.C. response to this request benefit. BLM would like you to Federal agency-sponsor OMB control number. Public reporting burdet hours) per response, maintaining data, and	 The Privacy Act of 1974, as amended, and the regulation in 43 CFR 2.48(d) provide that you be furnished the following information in connection with the information required by this certification of waiver from rental fees. AUTHORITY: 30 U.S.C. 28-28k; 43 U.S.C. 1201, 1457, 1740, and 1744; and 43 CFR 3830. PRINCIPLE PURPOSE: This information is to be used to verify that the owner(s) (claimants) of a mining claim has complied with 30 U.S.C. 28f and is entitled to perform assessment work in lieu of paying the maintenance fee for the mining claims listed on this form. ROUTINE USE: (1)Adjudication of the claimant(s) certification of waiver from paying the maintenance fee otherwise required by 30 U.S.C. 28f. (2) Disclosure from paying the maintenance fee otherwise required by 30 U.S.C. 28f. (2) Disclosure
rent, (1004 an 14) Bureau al Stop 49 LS, 1849 C	nt of the Interior, Bureau of Land Management, on Collection Clearance Officer (WO-630), Mail Stu	Department of the Inte Information Collection St., N.W., Washington, D.C	 may be made to appropriate Federal agencies when location is made within the agency's geographic area of responsibility. (3) Information from the record and/or the record will be transferred to the appropriate Federal, State, or local agency, or a member of the public in response to a specific request for pertinent information. (4) Information may also be provided to the Department of Justice or in a proceeding before a court or adjudicative body; or to Federal, State, local or foreign agencies when needed for enforcement of civil or criminal codes or applicable regulations concerning title rights upon the public land. EFFECT OF NOT PROVIDING INFORMATION: Disclosure of this information is required by 30 U.S.C. 28f and 43 CFR Part 3830 for those qualified claimants wishing to take the small miner waiver allowed. Failure to supply the information required in this form to support the claimants certification of waiver from payment of the otherwise required maintenance fees will result in the waiver being disallowed and the mining claims subject to forfeiture by BLM under 30 U.S.C. 28i.
ork, ; mmeer site cemb aiver t to h he fil o deta to h to n or ations the s pond t disp avera fruct for m for m to 1 to 1 he fil disp	 1 mining claims which require assessment work, vit of labor on or before the December 30th immered of this waiver. For all other mining claims or site a notice of intent to hold on or before the Decembring the filing of this waiver. and tunnel sites may also be listed upon this waiver ent of the maintenance fee. A notice of intent to he do be filed by the December 30th following the file to be filed by the December 30th following the file to be filed by the December 30th following the file series and the maintenance fee. A notice of intent to he do be filed by the December 30th following the file to be filed by the December 30th following the file series and the implementing regulations of an 30 U.S.C. 28f and the implementing regulations of this request is required in accordance with the series of this request is required in accordance with the series of the formation collection unless it disprolumber. borting burden for this form is estimated to avera for number. borting burden for this form is estimated to avera for the Interior, Bureau of Land Management, an Collection Clearance Officer (WO-630), Mail St ashington, D.C. 20240. FOR OFFICIAL USE ONLY 	 8. For all mining clai affidavit of labor o filing of this waive record a notice of i following the filing 9. Mill and tunnel site payment of the ma required to be filed HOURS STATEMENT The Paperwork Reduction for a waiver from the p established in 30 U.S.C. response to this request benefit. BLM would like you to Federal agency-sponsor OMB control number. Public reporting burder hours) per response, maintaining data, and regarding this burden Department of the Inte Information Collection St., N.W., Washington, D.C 	 The claimant(s) must fill in the date in paragraph 2 for the beginning of the assessment year for which this waiver is sought. All claim and site names and Bureau of Land Management (BLM) serial numbers must be listed for the mining claims, mill sites, and tunnel sites for which the waiver is sought. All owners of the mining claims, mill sites, and tunnel sites and their addresses must be given. This waiver form must be signed by all the claimants or their designated agent, in original form. If an agent is designated, a notarized designation of agent, signed by all of the claimants with proper address given, must be submitted with this waiver. The Privacy Act of 1974, as amended, and the regulation in 43 CFR 2.48(d) provide that you be furnished the following information in connection with the information required by this certification of waiver from rental fees. AUTHORITY: 30 U.S.C. 28-28k; 43 U.S.C. 1201, 1457, 1740, and 1744; and 43 CFR 3830. PRINCIPLE PURPOSE: This information is to be used to verify that the owner(s) (claimants) of a mining claim has complied with 30 U.S.C. 28f and is entitled to perform assessment work in lieu of paying the maintenance fee of the mining claims listed on this form. ROUTINE USE: (1)Adjudication of the claimant(s) certification of waiver from paying the maintenance fee otherwise required by 30 U.S.C. 28f. (2) Disclosure may be made to appropriate Federal agencies when location is made within the agency's geographic area of responsibility. (3) Information from the record and/or the record will be transferred to the appropriate Federal State, or local agency, or a member of the public in response to a specific request for pertinent information. (4) Information may also be provided to the Department of Justice or in a proceeding before a court or adjudicative body; or to Federal, State, local or foreign agencies when needed for enforcement of civil or criminal co

UNITED STATES DEPARTMENT OF THE INTERIOR BUREAU OF LAND MANAGEMENT

MAINTENANCE FEE WAIVER CERTIFICATION

Ame 3560 FORM APPRO OMB NO. 1004-0114 Expires: December 31, 2006

SEE INSTRUCTIONS ON REVERSE

1. This small miner waiver is filed for the assessment year beginning at noon on September 1, 2010 and ending at noon on September 1, 2011 .

- 2. The undersigned and all related parties owned ten or fewer mining claims, mill, or tunnel sites located and maintained on Federal lands in the United States of America on September 1, 2010.
- 3. The undersigned have performed the assessment work required by law for each mining claim listed prior to filing this waiver and understand that by filing this form; an affidavit of assessment work **must** be recorded by the December 30th following the filing of this waiver.
- 4. The undersigned understand that if the assessment work obligation has not yet come due under 30 U.S.C. 28 (for those claims in their first assessment year only); a notice of intent to hold reciting this condition must be recorded by the December 30th following the filing of this waiver.
- 5. The undersigned understand that mill and tunnel sites may also be listed upon this waiver and be waived from payment of the maintenance fee; and that a notice of intent to hold for these sites is required to be recorded by the December 30th immediately following the filing of this waiver.
- 6. The undersigned understand and acknowledge that pursuant to 43 U.S.C. 1212 and 18 U.S.C. 1001; the filing or recording of a false, fictitious, or fraudulent document with the Bureau of Land Management may result in a fine of up to \$250,000, a prison term not to exceed five years, or both.
- 7. The mining claims, mill or tunnel sites for which this waiver from payment of the maintenance fees is requested are:

CLAIM OR SITE NAME			BLM RECORDATION SERIAL NUMBER	
1. THE TWINS			AMC 356826	
2.				
3.		27.1		
4.				2010 HC
5.				AZ
6.			h le statio (mercel in - 1	ECO ST
7.				A 5 AT
8.				A FO
9.				N 1 1
10.	G.	Server 1		L R
P.O. BOX 11468	he above mining claims a 's Name - Please Print) treet or P.O. Box)	and sites are:	J.F.B.	(Owner's Signature)
PRESCOTT (City)	(State)	<u>86304</u> (Zip Code)		
B. TIMM (Owner	's Name - Please Print)		Byria	(Owner's Signature)
BOX 11468(St	treet or P.O. Box)			
PRESCOTT(City)	ARIZONA (State)	86304 (Zip Code)		
(Owner	's Name - Please Print)	Anna ann an Ann	namen de ferre de ser propie de la ferre de la ser antigen de la desta de la ser antigen de la desta de la des	(Owner's Signature)
(Si	treet or P.O. Box)	Albert besen and the second		
(City)	(State)	(Zip Code)		
(Continued on page 2)			ENTERED I 9	NTO COMPUTER

(Owner's Name - Please Print)	(Own	er's Signature)	
(Street or P.O. Box)	(City)	(State)	(Zip Code)
(Owner's Name - Please Print)	(Own	er's Signature)	
(Street or P.O. Box)	(City)	(State)	(Zip Code)
(Owner's Name - Please Print)	(Own	er's Signature)	acherer Corre
(Street or P.O. Box)	(City)	(State)	(Zip Code)
(Owner's Name - Please Print)	(Own	er's Signature)	
(Street or P.O. Box)	(City)	(State)	(Zip Code)
INSTRU	JCTIONS		
 This certification is made under the provisions of § 1744 of Title 43 and § 28-28k of Title 30 of the United States Code; and the regulations thereunder (43 CFR Part 3830). The claimant(s) must fill in the dates in paragraph 1 for the beginning and ending of the assessment year for which this waiver is sought. The claimant(s) must fill in the date in paragraph 2 for the beginning of the assessment year for which this waiver is sought. All claim and site names and Bureau of Land Management (BLM) serial numbers must be listed for the mining claims, mill sites, and tunnel sites for which the waiver is sought. All owners of the mining claims, mill sites, and tunnel sites and their addresses must be given. This waiver form must be signed by all the claimants or their designated agent, in original form. If an agent is designated, a notarized designation of agent, signed by all of the claimants with proper address given, must be submitted with this waiver. 	 This form must be filed no assessment year in the BLM S recorded, or the waiver cannot waiver for the assessment yea 1999, you must qualify for ar 1999, in the proper BLM State 0 For all mining claims which affidavit of labor on or before filing of this waiver. For all o record a notice of intent to hol following the filing of this waive Mill and tunnel sites may also payment of the maintenance for required to be filed by the Decord 	be granted by the BLM. (E r 2000, which begins at no ad file for a waiver no later Office). require assessment work, y the December 30th immed other mining claims or site: d on or before the December yer. be listed upon this waiver ee. A notice of intent to he	xample: to obtain a on on September 1, r than September 1, rou must record an iately following the s waived, you must er 30th immediately and be waived from old for these sites is
NOTICE/BURDEN	HOURS STATEMENT		
The Privacy Act of 1974, <i>as amended</i> , and the regulation in 43 CFR 2.48(d) provide that you be furnished the following information in connection with the information required by this certification of waiver from rental fees. AUTHORITY: 30 U.S.C. 28-28k; 43 U.S.C. 1201, 1457, 1740, and 1744; and 43 CFR 3830.	The Paperwork Reduction Act of 19 This information is being collected for a waiver from the payment of established in 30 U.S.C. 28f and th response to this request is required benefit.	to allow the BLM to deter \$100 per mining claim or s e implementing regulations	rmine if you qualify site maintenance fee at 43 CFR 3830. A
PRINCIPLE PURPOSE: This information is to be used to verify that the owner(s) (claimants) of a mining claim has complied with 30 U.S.C. 28f and is entitled to perform assessment work in lieu of paying the maintenance fee for the mining claims listed on this form.	BLM would like you to know that Federal agency-sponsored informat OMB control number.	you do not have to respond ion collection unless it displ	to this, or any other, ays a currently valid
ROUTINE USE: (1)Adjudication of the claimant(s) certification of waiver from paying the maintenance fee otherwise required by 30 U.S.C. 28f. (2) Disclosure may be made to appropriate Federal agencies when location is made within the agency's geographic area of responsibility. (3) Information from the record and/or the record will be transferred to the appropriate Federal, State, or local agency, or a member of the public in response to a specific request for pertinent information. (4) Information may also be provided to the Department of Justice or in a proceeding before a court or adjudicative body; or to Federal, State, local or foreign agencies when needed for enforcement of civil or criminal codes or applicable regulations concerning title rights upon the public land.	Public reporting burden for this f hours) per response, including maintaining data, and completing regarding this burden estimate, o Department of the Interior, Bure Information Collection Clearance O St., N.W., Washington, D.C. 20240.	time to review instruction g and reviewing the form. or any other aspected this au of Land Management, (Officer (WO-630), Mail Sto FICIAL USE ONLY	on gathering and Direct comments
EFFECT OF NOT PROVIDING INFORMATION: Disclosure of this information is required by 30 U.S.C. 28f and 43 CFR Part 3830 for those qualified claimants wishing to take the small miner waiver allowed. Failure to supply the information required in this form to support the claimants certification of waiver from payment of the otherwise required maintenance fees will result in the waiver being disallowed and the mining claims subject to forfeiture by BLM under 30 U.S.C. 28i.		A 8: 47 RIZONA	E OFFICE

V

UNITED STATES DEPARTMENT OF THE INTERIOR BUREAU OF LAND MANAGEMENT

MAINTENANCE FEE WAIVER CERTIFICATION

411

AMC 356822

FORM APPROVED OMB NO. 1004-0114 Expires: December 31, 2006

SEE INSTRUCTIONS ON REVERSE

1. This small miner waiver is filed for the assessment year beginning at noon on September 1, 2010 and ending at noon on September 1, 2011

2. The undersigned and all related parties owned ten or fewer mining claims, mill, or tunnel sites located and maintained on Federal lands in the United States of America on September 1, <u>2010</u>.

3. The undersigned have performed the assessment work required by law for each mining claim listed prior to filing this waiver and understand that by filing this form; an affidavit of assessment work must be recorded by the December 30th following the filing of this waiver.

4. The undersigned understand that if the assessment work obligation has not yet come due under 30 U.S.C. 28 (for those claims in their first assessment year only); a notice of intent to hold reciting this condition **must** be recorded by the December 30th following the filing of this waiver.

5. The undersigned understand that mill and tunnel sites may also be listed upon this waiver and be waived from payment of the maintenance fee; and that a notice of intent to hold for these sites is required to be recorded by the December 30th immediately following the filing of this waiver.

6. The understand and acknowledge that pursuant to 43 U.S.C. 1212 and 18 U.S.C. 1001; the filing or recording of a false, fictitious, or fraudulent document with the Bureau of Land Management may result in a fine of up to \$250,000, a prison term not to exceed five years, or both.

7. The mining claims, mill or tunnel sites for which this waiver from payment of the maintenance fees is requested are:

CLAIM OR SITE NAME			BLM RECORDATION SERIAL NUMBER	
1. LUCKY KATHY			AMC 356827	
2.				
3.				
4.	1 I	15		HO 10
5.				AU
6.				× N SIC
7.				A G AT
8.	•			ZC
9.				
10.				- E
The owner(s) (claimants) of t	he above mining claims a	and sites are:	JFB.	into.
(Owner P.O. BOX 11468	's Name - Please Print) treet or P.O. Box)		T	(Owner's Signature)
PRESCOTT	ARIZONA	_86304		
(City)	(State)	(Zip Code)		
	's Name - Please Print)		Brynie	(Owner's Signature)
P.O. BOX 11468 (S	treet or P.O. Box)			
PRESCOTT (City)	ARIZONA (State)	86304 (Zip Code)		
(Owner	's Name - Please Print)	.,		(Owner's Signature)
(S	treet or P.O. Box)			
(City)	(State)	(Zip Code)		
(Continued on page 2)			ENTERED	14 ZOIO TS INTO COMPUTER

(Owner's Signature)			
(City)	(State)	(Zip Code)	
(Owner	's Signature)		
(City)	(State)	(Zip Code)	
(Owner	's Signature)	<u>a la ra</u>	
(City)	(State)	(Zip Code)	
(Owner	's Signature)		
(City)	(State)	(Zip Code)	
UCTIONS			
 recorded, or the waiver cannot be waiver for the assessment year 2 1999, you must qualify for and 1999, in the proper BLM State Of 8. For all mining claims which re affidavit of labor on or before th filing of this waiver. For all out record a notice of intent to hold following the filing of this waiver 9. Mill and tunnel sites may also b payment of the maintenance fee 	2 granted by the BLM. (E 2000, which begins at no file for a waiver no late fice). quire assessment work, y ne December 30th immed her mining claims or site: on or before the Decemb r. e listed upon this waiver . A notice of intent to h	xample: to obtain a on on September 1, r than September 1, you must record an liately following the s waived, you must er 30th immediately and be waived from old for these sites is	
HOURS STATEMENT			
 This information is being collected t for a waiver from the payment of \$1 established in 30 U.S.C. 28f and the response to this request is required benefit. BLM would like you to know that yo Federal agency-sponsored information OMB control number. Public reporting burden for this for hours) per response, including ti maintaining data, and completing a regarding this burden estimate, or Department of the Interior, Bureau Information Collection Clearance Offi St, N.W., Washington, D.C. 20240. 	o allow the BLM to dete 00 per mining claim or s implementing regulations in accordance with the st u do not have to respond n collection unless it displ m is estimated to average me to, review instructs and reviewing the form any other aspect of this to Land Management, the ficer (WO-630) Mail Ste	rmine if you qualify site maintenance fee at 43 CFR 3830. A atute to obtain your to this, or any other, ays a currently valid es 8 minutes (0.133 ons, gathering and Direct comments from, to the U.S. 1004-0114) Bureau p 701 LS, 1849 C	
	(City) (Owner (City) (Owner (City) (Owner (City) (Owner (City) (City) (Owner (City) (Owner (City) UCTIONS 7. This form must be filed no fi assessment year in the BLM Stat recorded, or the waiver cannot be waiver for the assessment year 1999, you must qualify for and 1999, in the proper BLM State Of 8. For all mining claims which re affidavit of labor on or before th filing of this waiver. For all ot record a notice of intent to hold following the filing of this waive 9. Mill and tunnel sites may also b payment of the maintenance fee required to be filed by the Decen HOURS STATEMENT The Paperwork Reduction Act of 199 This information is being collected t for a waiver from the payment of \$1 established in 30 U.S.C. 28f and the response to this request is required benefit. BLM would like you to know that yo Federal agency-sponsored informatio OMB control number. Public reporting burden for this for hours) per response, including ti maintaining data, and completing regarding this burden estimate, or Department of the Interior, Bureau Information Collection Clearance Of St, NW, Washington, D.C. 20240.	(City) (State) (Owner's Signature) (Owner's Signature) (City) (State) (City) (State) (Owner's Signature) (Owner's Signature) (City) (State) (City) (State) (City) (State) (City) (State) (City) (State) UCTIONS (State) of the mainter ance and by the BLM. (State) Vertice (State) UCTIONS	

UNITED STATES DEPARTMENT OF THE INTERIOR BUREAU OF LAND MANAGEMENT

MAINTENANCE FEE WAIVER CERTIFICATION

Amc. 335414

FORM APPROVED OMB NO. 1004-0114 Expires: December 31, 2006

SEE INSTRUCTIONS ON REVERSE

1. This small miner waiver is filed for the assessment year beginning at noon on September 1, 2010 and ending at noon on September 1, 2011 .

- The undersigned and all related parties owned ten or fewer mining claims, mill, or tunnel sites located and maintained on Federal lands in the United 2. States of America on September 1, 2010.
- 3. The undersigned have performed the assessment work required by law for each mining claim listed prior to filing this waiver and understand that by filing this form; an affidavit of assessment work must be recorded by the December 30th following the filing of this waiver.
- 4. The undersigned understand that if the assessment work obligation has not vet come due under 30 U.S.C. 28 (for those claims in their first assessment year only); a notice of intent to hold reciting this condition must be recorded by the December 30th following the filing of this waiver.
- 5. The undersigned understand that mill and tunnel sites may also be listed upon this waiver and be waived from payment of the maintenance fee; and that a notice of intent to hold for these sites is required to be recorded by the December 30th immediately following the filing of this waiver.
- 6. The undersigned understand and acknowledge that pursuant to 43 U.S.C. 1212 and 18 U.S.C. 1001; the filing or recording of a false, fictitious, or fraudulent document with the Bureau of Land Management may result in a fine of up to \$250,000, a prison term not to exceed five years, or both.

7. The mining claims, mill or tunnel sites for which this waiver from payment of the maintenance fees is requested are:

at the ob annual state

	BLM RECORDATION SERIAL NUMBER					
1. J & B MINING CLAIM				AMC 335414		-
2.						0
3.					2010	Z
4.						NRE
5.					2 2 N	SIG SIG
6.						1<
7.					ARIZON	
8.					<u> </u>	
9.			1			Ĥ
10.	n e				,	$M^{(n)}$
_P.O. BOX 11468 (S 	r's Name - Please Print) treet or P.O. Box) <u>Arizona</u> (State) r's Name - Please Print) treet or P.O. Box) <u>Arizona</u> (State)		Jen 1	(Owner's Sign Markee (Owner's Sign	*	
	r's Name - Please Print) treet or P.O. Box)			(Owner's Sign	ature)	
(City) (Continued on page 2)	(State)	(Zip Code)				a 129)
			ENTERI 9/12	D INTO CO	SWPUII S	

(Owner's Name - Please Print)	(Owne	er's Signature)	0.00	
(Street or P.O. Box)	(City)	(State)	(Zip Code)	
(Owner's Name - Please Print)	(Owne	er's Signature)		
(Street or P.O. Box)	(City)	(State)	(Zip Code)	
(Owner's Name - Please Print)	(Owne	er's Signature)	ştə	
(Street or P.O. Box)	(City)	(State)	(Zip Code)	
ente d'a set transmission de la companya de la comp	ersal in a state		a and th	
(Owner's Name - Please Print)	(Owne	r's Signature)		
(Street or P.O. Box)	(City)	(State)	(Zip Code)	
INSTRU	CTIONS			
 28k of Title 30 of the United States Code; and the regulations thereunder (43 CFR Part 3830). The claimant(s) must fill in the dates in paragraph 1 for the beginning and ending of the assessment year for which this waiver is sought. The claimant(s) must fill in the date in paragraph 2 for the beginning of the assessment year for which this waiver is sought. All claim and site names and Bureau of Land Management (BLM) serial numbers must be listed for the mining claims, mill sites, and tunnel sites for which the waiver is sought. All owners of the mining claims, mill sites, and tunnel sites and their addresses must be given. This waiver form must be signed by all the claimants or their designated agent, in original form. If an agent is designated, a notarized designation of agent, signed by all of the claimants with proper address given, must be submitted with this waiver. 	 This form must be filed no later than September 1st for the assessment year in the BLM State Office where the mining claims or recorded, or the waiver cannot be granted by the BLM. (Example: twaiver for the assessment year 2000, which begins at noon on Sep 1999, you must qualify for and file for a waiver no later than Sep 1999, in the proper BLM State Office). For all mining claims which require assessment work, you must affidavit of labor on or before the December 30th immediately foll filing of this waiver. For all other mining claims or sites waived, record a notice of intent to hold on or before the December 30th im following the filing of this waiver. Mill and tunnel sites may also be listed upon this waiver and be wa payment of the maintenance fee. A notice of intent to hold for the required to be filed by the December 30th following the filing of this 			
NOTICE/BURDEN H	OURS STATEMENT			
 The Privacy Act of 1974, as amended, and the regulation in 43 CFR 2.48(d) provide that you be furnished the following information in connection with the information required by this certification of waiver from rental fees. AUTHORITY: 30 U.S.C. 28-28k; 43 U.S.C. 1201, 1457, 1740, and 1744; and 43 CFR 3830. PRINCIPLE PURPOSE: This information is to be used to verify that the owner(s) (claimants) of a mining claim has complied with 30 U.S.C. 28f and is entitled to perform assessment work in lieu of paying the maintenance fee for the mining claims listed on this form. ROUTINE USE: (1)Adjudication of the claimant(s) certification of waiver from paying the maintenance fee otherwise required by 30 U.S.C. 28f. (2) Disclosure may be made to appropriate Federal agencies when location is made within the agency's geographic area of responsibility. (3) Information from the record and/or the record will be transferred to the appropriate Federal, State, or local agency, or a proceeding before a court or adjudicative body; or to Federal, State, local or foreign agencies when needed for enforcement of civil or criminal codes or applicable regulations concerning title rights upon the public land. EFFECT OF NOT PROVIDING INFORMATION: Disclosure of this information is required by 30 U.S.C. 28f and 43 CFR Part 3830 for those qualified claimants wishing to take the small miner waiver allowed. Failure to supply the information required in this form to support the claimants certification of waiver from payment of the otherwise required maintenance fees will result in the waiver being disallowed and the mining claims subject to forfeir the bulk under 30 	 The Paperwork Reduction Act of 19 This information is being collected for a waiver from the payment of \$ established in 30 U.S.C. 28f and the response to this request is required benefit. BLM would like you to know that y Federal agency-sponsored information OMB control number. Public reporting burden for this for hours) per response, including to maintaining data, and completing regarding this burden estimate, of Department of the Interior, Burea Information Collection Clearance O St, N.W., Washington, D.C. 20240. 	to allow the BLM to dete 100 per mining claim or implementing regulations in accordance with the s ou do not have to respond on collection unless it disp orm is estimated to avera time to review instruction and reviewing the form r any other aspect of this u of Land Management. ICIAL USE ONLY	ermine if you qualify site maintenance fee s at 43 CFR 3830. A tatute to obtain your to this, or any other, lays a currently valid ge 8 minutes (0.133 ons, gathering and 5 Direct comments to form, to the U.S. 1004-0114) Bureau	

1

×...

J & B Mining Claim AMC 335414

Lucky Kathy AMC 356827

Stons Hidde Hole AMC 356822

Crazy 8 # 1-2-3-4 AMC 356825

Golden Venture # 1 AMC 356824

The Twins AMC 356826

Stons Roost # 1 & 2 AMC 356823

Please send copies of the J & B Mining Claim, Luck Kathy, Stons Hidde Hole, Crazy 8 # 1-2-3-4, Golden Venture # 1, The Twins and Stons Roost # 1&2 Affidavit of Performance of annual Work with their new 2010 BLM stamps on them.

Thank you!

B. TimmP.O. Box 11468Prescott, AZ. 86304928 445-1917

8/22/2010

BLM AZ STATE OFFICE 2010 AUG 25 A 8: 46 PHOENIX, ARIZONA When Recorded Return Document to: B. Timm

P.O. Box 11468 Prescott, AZ 86304

Check here is this is a change of address. Telephone: 928-445-1917

E-mail address:

AFFIDAVIT OF PERFORMANCE OF ANNUAL WORK PHOENIX, ARIZO 2010 1. State of Arizona, County of Yavapai SS: BLM Date 2. I (Name) Bryan Timm Stamp S 3. Reside at (Address) P.O. Box 11468 D çç -City Prescott County Yavapai

State AZ Zip 86304 being duly sworn, depose and say that I am a citizen of the United States, more than eighteen years of age, and that all of the facts set forth in this affidavit, subject to the provisions and penalties of 18 U.S.C. 1001 pertaining to the filing of false, fictitious, or fraudulent statements with the United States, are true and correct according to the best of my knowledge, information and belief.

4. Owner's name and address (If not shown in Items 1-3 above).

5. That I am personally acquainted with the mining claim(s). The work and improvements were made by and at the expense of the owner(s) of said claim(s). Said contiguous group of claims, listed on this document, are situated in the

San Domingo (optional) Mining District; Maricopa County, Arizona.

Line No.	AMC NUMBER	CLAIM/SITE NAME	COUNTY RECORDER DATA (If available)	TWP	RNG	SEC
1	335414	J & B Mining Claim	96-0223106	7N	4 W	24
2						
3						
4						
5						
6						

Form: MCF108 Revised Jan. 2006 Page 1 of 2

9/14/2010 TS ENTERED INTO COMPUTER

Ance 335414

		BLM Date Stamp	PHOETYX, ARIZONA	
	· · · · · · · · · · · · · · · · · · ·	·		Ē

6. That between the dates starting at 12 o'clock noon on September 1, 20 <u>09</u> and ending at 12 o'clock noon on September 1, 20 <u>10</u> at least \$ <u>125.00</u> dollars worth of work and improvements were done and performed upon said claim(s) or upon one or more of a contiguous group of claims for the benefit of all, wholly or partly outside of a contiguous group of claims for the benefit of all, not including the location work.

7. That the following persons were employed to perform the work and improvements described herein:

B. Timm and B. Heck

7

8

9

10

8. That the work and improvements performed were: Road repair & improvements, mineral exploration and

reclamation of disturbed areas.

9. Dated: 8 20 10 Signature: Bry	· Cimina	
SUBSCRIBED AND SWORN TO before me, a Notary	Public, this 20 th	day of <u>AUQ</u> 20 <u>10</u>
By:		OFFICIAL SEAL NICOLE ILL NOTARY PIBLIC - State of Arizona YAVAPAI COUNTY My Comm. Expires Sept. 22, 2013
Bureau of Land Management Arizona State Office www.az.bim.gov	No. of Claims: Check No.: Receipt No.: ??? For BLM Use Only	$\frac{x \$10 = 0.00}{\text{Init. Show }}$

Form: MCF108 Revised Jan. 2006 Page 2 of 2

This form is available from the Arizona Department of Mines & Mineral Resources and may be reproduced.

When Recorded Return Document to:

B. Timm

. .

P.O. Box 11468 Prescott, AZ 86304

M Check here is this is a change of address. Telephone: 928-445-1917 E-mail address:

AFFIDAVIT OF PERFORMANCE OF ANNUAL WORK

1. State of Arizona, County of <u>Yavapai</u> 2. I (Name) <u>Bryan Timm</u>	SS:	BLM Date	OENIX,	0 AUG 2	ARECE
3. Reside at (Address) <u>P.O. Box 11468</u>		Stamp	ARIZO	5 A 8	ATEOF
City <u>Prescott</u> County <u>Yavapai</u>			5	, <u> </u>	R

State AZ_Zip 86304 _____ being duly sworn, depose and say that I am a citizen of the United States, more than eighteen years of age, and that all of the facts set forth in this affidavit, subject to the provisions and penalties of 18 U.S.C. 1001 pertaining to the filing of false, fictitious, or fraudulent statements with the United States, are true and correct according to the best of my knowledge, information and belief.

4. Owner's name and address (If not shown in Items 1-3 above).

5. That I am personally acquainted with the mining claim(s). The work and improvements were made by and at the expense of the owner(s) of said claim(s). Said contiguous group of claims, listed on this document, are situated in the

assayampa		(optional) Mining District; <u>Yavapai / Walker</u>		County, Arizona.		
Line No.	AMC NUMBER	CLAIM/SITE NAME	COUNTY RECORDER DATA (If available)	TWP	RNG	SEC
1	356822	Stons Hidde Hole	Book 3550 - Page 479	13 N	2 W	20/21 29/28
2	356823	Stons Roost # 1 & 2	Book 3429 - Page 362	13 N	2 W	20/29
3	356824	Golden Venture # 1	Book 3096 - Page 774	12.5 N	2 W	26
4	356825	Crazy 8 # 1 - 2 - 3 - 4	Book 3304 - Page 9 & 10	13 N	2 W	32/33
5	356826	The Twins	Book 2890 - Page 051	12.5 N	2 W	25/26
6	356827	Lucky Kathy	Book 2890 - Page 053	13 N	2 W	32

Form: MCF108 Revised Jan. 2006 Page 1 of 2

2010 - TS ED INTO COMPUTER

AMC 356822

0

20

BLM Date Stamp	 PHOEPUX, ARIZONA	2010 NUG 25 A 8: 1	BLM AZ STALE OFFIC	
			111	

6. That between the dates starting at 12 o'clock noon on September 1, 20 <u>09</u> and ending at 12 o'clock noon on September 1, 20 <u>10</u> at least \$ <u>125.00</u> dollars worth of work and improvements were done and performed upon said claim(s) or upon one or more of a contiguous group of claims for the benefit of all, wholly or partly outside of a contiguous group of claims for the benefit of all, not including the location work.

7. That the following persons were employed to perform the work and improvements described herein:

B. Timm, J. F. Burke and B. Heck

7

8

9

10

8. That the work and improvements performed were: Road repair & improvements, mineral exploration and

reclamation of disturbed areas.

9. Dated: 8/20/20/08ignature: By	[
SUBSCRIBED AND SWORN TO before me, a Notary I	Public, this 20^{+h} day of Auq 20_10
By: NICOR III	OFFICIAL SEAL
Notary Public <u><i>IIIIIIIIIIIIIIIIIIIIIIIIIIIIIIIIIIII</i></u>	NICOLE ILL NOTARY PUBLIC - State of Arizona YAVAPAI COUNTY My Comm. Expires Sept. 22, 2013.
Bureau of Land Management Arizona State Office www.az.blm.gov	No. of Claims: $(x \ 10 = (C \ D))$ Check No.: Init. $(x \ 10 = C \ D)$ Receipt No.: $(x \ 10 = C \ D)$ For BLM Use Only

This form is available from the Arizona Department of Mines & Mineral Resources and may be reproduced.

Form: MCF108 Revised Jan. 2006 Page 2 of 2

United States Department of the Interior **Bureau of Land Management** LANDS/RECREATION & PLANNING ONE N CENTRAL AVE PHOENIX, AZ 85004 -2203

Phone:

2204250

Receipt

Transaction #: 2274206 Date of Transaction: 08/30/2010

- -

CUSTOMER:	BRYAN T TIMM
	PO BOX 11468
	PRESCOTT,AZ 86304-1468 US

LINE #	QTY	DESCRIPTION	REMARKS	UNIT PRICE	TOTAL
1	1.00	LOCATABLE MINERALS / MINING CLAIMS-NOT NEW-UNADJUD,ONE AUTH NO. ONLY / MINING CLAIM MONEY RECEIVED CASES: AMC335414/\$70.00	POL/WAIVER- 7	- n/a -	70.00
	TOTAL:				

	PAYMENT INFORMATION									
1	AMOUNT:	70.00	POSTMARKED:	N/A						
	TYPE:	CHECK	RECEIVED:	08/30/2010						
	CHECK NO:	1501	•••••••••••••••••••••••••••••••••••••••							
		TIMM, BRYAN T PO BOX 11468 PRESCOTT AZ 86304-1468 US								

REMARKS	
· · ·	

This receipt was generated by the automated BLM Collections and Billing System and is a paper representation of a portion of the official electronic record contained therein.

No:

Form 3830-2 (March 2007)

UNITED STATES DEPARTMENT OF THE INTERIOR BUREAU OF LAND MANAGEMENT

MAINTENANCE FEE WAIVER CERTIFICATION

SEE INSTRUCTIONS ON REVERSE

- 1. This small miner waiver is filed for the assessment year beginning at noon on September 1, 2009 and ending at noon on September 1, 2010 .
- 2. The undersigned and all related parties owned ten or fewer mining claims, mill, or tunnel sites located and maintained on Federal lands in the United States of America on September 1, _2009.
- 3. The undersigned have performed the assessment work **required by law** for each mining claim listed **prior to filing this waiver** and understand that by filing this form; an affidavit of assessment work **must** be recorded by the December 30th following the filing of this waiver.
- 4. The undersigned understand that if the assessment work obligation has not yet come due under 30 U.S.C. 28 (for those claims in their first assessment year only); a notice of intent to hold reciting this condition **must** be recorded by the December 30th following the filing of this waiver.
- 5. The undersigned understand that mill and tunnel sites may also be listed upon this waiver and be waived from payment of the maintenance fee; and that a notice of intent to hold for these sites is required to be recorded by the December 30th immediately following the filing of this waiver.
- 6. The undersigned understand and acknowledge that pursuant to 43 U.S.C. 1212 and 18 U.S.C. 1001; the filing or recording of a false, fictitious, or fraudulent document with the Bureau of Land Management may result in a fine of up to \$250,000, a prison term not to exceed five years, or both.

7. The mining claims, mill or tunnel sites for which this waiver from payment of the maintenance fees is requested are:

3. 4. 4. 5. 5. 6. 7. 7. 8. 9.		CLAIM OR SITE NAME	BLM RECORDATION SERIAL NUMBER
3. 4. 5. 6. 7. 8. 9. 10. The owner(s) (claimants) of the above mining claims and sites are: J.F. BURKE (Owner's Name - Please Print) P.O. BOX 4197 (Street or P.O. Box) CHINO VALLEY ARIZONA 86323 (City) (State) Zip Code) B. ALBRIGHT (Owner's Name - Please Print) P.O. BOX 4197 (Street or P.O. Box) CHINO VALLEY (Owner's Name - Please Print) P.O. BOX 4197 (Owner's Name - Please Print) (Owner's Signature) P.O. BOX 4197 (Owner's Name - Please Print) (Owner's Signature) P.O. BOX 4197 (Owner's Name - Please Print) (Owner's Signature) (Owner's Name - Please Print) (Owner's Signature) (Owner's Signature) (Owner's Name - Please Print) (Owner's Signature) (Owner's Signature) (Owner's Name - Please Print) (Owner's Signature) (Owner's Name - Please Print) (Owner's Name -	1. STONS HIDDE HOLE		AMC 356822
4. 5. 6. 7. 8. 9. 10. The owner(s) (claimants) of the above mining claims and sites are: J.F. BURKE (Owner's Name - Please Print) P.O. BOX 4197 (City) (State) 86323 (City) (State) 7 (Owner's Name - Please Print) P.O. BOX 4197 (Owner's Name - Please Print) P.O. BOX 4197 (Owner's Name - Please Print) P.O. BOX 4197 (Owner's Name - Please Print) (Owner's Signature) P.O. BOX 4197 (Owner's Name - Please Print) (Owner's Signature) (Owner's Signature) (Owner's Signature) (Owner's Signature) (Owner's Signature) (Owner's Signature) (Owner's Name - Please Print) (Owner's Name - Please Print)	2.		
5. 6. 7. 8. 9. 10. The owner(s) (claimants) of the above mining claims and sites are: J.F. BURKE (Owner's Name - Please Print) P.O. BOX 4197 (City) (State) (Zip Code) B. ALBRIGHT (Owner's Name - Please Print) P.O. BOX 4197 (City) (State) (Zip Code) B. ALBRIGHT (Owner's Name - Please Print) P.O. BOX 4197 (Owner's Name - Please Print) (Owner's Signature) P.O. BOX 4197 (City) (State) (Zip Code) (Owner's Signature) (Owner's Sig	3.		
6. 7. 8. 9. 10. The owner(s) (claimants) of the above mining claims and sites are: J.F. BURKE (Owner's Name - Please Print) P.O. BOX 4197 (Street or P.O. Box) CHINO VALLEY ARIZONA B. ALBRIGHT (Owner's Name - Please Print) P.O. BOX 4197 (Street or P.O. Box) CHINO VALLEY ARIZONA 86323 (City) (State) (Zip Code) (Owner's Signature) (Owner's Signature) (Owner's Signature) (Owner's Name - Please Print) (Owner's Signature) (Owner's Signature) (Owner's Signature) (Owner's Signature) (Owner's Signature) (Owner's Signature) (Owner's Name - Please Print) (Owner's Signature) (Owner's Name - Please Print) (Owner's Signature) (Owner's Name - Please Print) (Owner's Signature) (Owner's Signatu	4.		
7. 8. 9. 10. The owner(s) (claimants) of the above mining claims and sites are: J.F. BURKE J.F. BURKE (Owner's Name - Please Print) P.O. BOX 4197 (Street or P.O. Box) CHINO VALLEY ARIZONA B. ALBRIGHT (Owner's Signature) (Owner's Name - Please Print) (Owner's Signature) P.O. BOX 4197 (Street or P.O. Box) ChiNO VALLEY ARIZONA (City) (State) (City) (State) (City) (State) (City) (State) (City) (State) (Owner's Name - Please Print) (Owner's Signature)	5.		
8. 9. 10. The owner(s) (claimants) of the above mining claims and sites are: JF. BURKE (Owner's Name - Please Print) P.O. BOX 4197 (Street or P.O. Box) CHINO VALLEY (Owner's Name - Please Print) P.O. BOX 4197 (Owner's Name - Please Print) (Owner's Signature) P.O. BOX 4197 (Owner's Name - Please Print) (Owner's Signature) P.O. BOX 4197 (Owner's Name - Please Print) (Owner's Signature) (Owner's Signature) (O	6.		
9. 10. The owner(s) (claimants) of the above mining claims and sites are: J.F. BURKE (Owner's Name - Please Print) P.O. BOX 4197 (Street or P.O. Box) CHINO VALLEY (City) (City) (State) (City) (Owner's Name - Please Print) (Owner's Signature) P.O. BOX 4197 (Owner's Name - Please Print) (Owner's Signature) P.O. BOX 4197 (Street or P.O. Box) CHINO VALLEY (City) (Street or P.O. Box) (City) (Street or P.O. Box) (Owner's Name - Please Print) (Owner's Signature) (Owner's Signature)	7.		
10. The owner(s) (claimants) of the above mining claims and sites are: J.F. BURKE (Owner's Name - Please Print) P.O. BOX 4197 (Street or P.O. Box) CHINO VALLEY (City) (State) (City) (State) (City) (Street or P.O. Box) CHINO VALLEY (Owner's Name - Please Print) (Owner's Signature) (Owner's Signature) (Owner	8.		
The owner(s) (claimants) of the above mining claims and sites are: J.F. BURKE (Owner's Name - Please Print) P.O. BOX 4197 (Street or P.O. Box) CHINO VALLEY ARIZONA 86323 (City) (State) (Zip Code) B. ALBRIGHT (Owner's Name - Please Print) (Owner's Signature) P.O. BOX 4197 (Street or P.O. Box) CHINO VALLEY ARIZONA 86323 (City) (State) (Zip Code) (Owner's Signature) (Owner's Signature)	9.		
J.F. BURKE (Owner's Name - Please Print) P.O. BOX 4197 (Street or P.O. Box) CHINO VALLEY ARIZONA 86323 (City) (State) (Zip Code) B. ALBRIGHT (Owner's Signature) (Owner's Name - Please Print) (Owner's Signature) P.O. BOX 4197 (Owner's Signature) P.O. BOX 4197 (Street or P.O. Box) CHINO VALLEY ARIZONA 86323 (City) (State) (Zip Code) (Owner's Signature) (Owner's Signature) (Owner's Name - Please Print) (Owner's Signature)	10.		0
(Owner's Name - Please Print) (Owner's Signature) P.O. BOX 4197 (Street or P.O. Box) CHINO VALLEY ARIZONA 86323 (City) (State) (Zip Code) B. ALBRIGHT (Owner's Name - Please Print) (Owner's Signature) P.O. BOX 4197 (Street or P.O. Box) (Owner's Signature) P.O. BOX 4197 (Street or P.O. Box) (Owner's Signature) (City) (State) (Zip Code) (Owner's Signature) (City) (State) (Zip Code) (Owner's Signature) (Owner's Name - Please Print) (Owner's Signature) (Owner's Signature) (Owner's Name - Please Print) (Owner's Signature) (Owner's Signature) (Owner's Name - Please Print) (Owner's Signature) (Owner's Signature)		e above mining claims and sites are:	
P.O. BOX 4197 (Street or P.O. Box) CHINO VALLEY ARIZONA 86323 (City) (State) (Zip Code) B. ALBRIGHT (Owner's Name - Please Print) (Owner's Signature) P.O. BOX 4197 (Street or P.O. Box) (Owner's Signature) P.O. BOX 4197 (Street or P.O. Box) (City) (City) (State) (Zip Code) (City) (State) (Zip Code) (City) (State) (Zip Code) (Owner's Name - Please Print) (Owner's Signature) (Owner's Name - Please Print) (Owner's Signature) (Street or P.O. Box) (Owner's Signature) (Street or P.O. Box) (Owner's Signature)	J.F. BURKE	Nome Diago Drint)	- Ac
(Street or P.O. Box) <u>CHINO VALLEY</u> <u>ARIZONA</u> <u>86323</u> (City) (State) (Zip Code) <u>B. ALBRIGHT</u> (Owner's Name - Please Print) (Owner's Signature) <u>P.O. BOX 4197</u> (Street or P.O. Box) <u>CHINO VALLEY</u> <u>ARIZONA</u> <u>86323</u> (City) (State) (Zip Code)		s Name - Flease Filit)	(Owner's Signature)
CHINO VALLEY ARIZONA 86323 (City) (State) (Zip Code) B. ALBRIGHT (Owner's Name - Please Print) (Owner's Signature) P.O. BOX 4197 (Street or P.O. Box) (Owner's Signature) (City) (Street or P.O. Box) (Cip Code) (City) (State) (Zip Code) (Owner's Name - Please Print) (Owner's Signature)	P.O. BOX 4197	reat or B O B ox)	
(City) (State) (Zip Code) B. ALBRIGHT (Owner's Name - Please Print) (Owner's Signature) P.O. BOX 4197 (Street or P.O. Box) (Owner's Signature) (City) ARIZONA 86323 (City) (State) (Zip Code) (Owner's Name - Please Print) (Owner's Signature) (Owner's Name - Please Print) (Owner's Signature) (Owner's Name - Please Print) (Owner's Signature) (Street or P.O. Box) (Owner's Signature)			
B. ALBRIGHT (Owner's Name - Please Print) (Owner's Signature) P.O. BOX 4197 (Street or P.O. Box) (Owner's Signature) CHINO VALLEY ARIZONA 86323 (City) (State) (Zip Code) (Owner's Name - Please Print) (Owner's Signature) (Owner's Name - Please Print) (Owner's Signature) (Street or P.O. Box) Owner's Signature)			
(Owner's Name - Please Print) (Owner's Signature) P.O. BOX 4197 (Street or P.O. Box) (CHINO VALLEY ARIZONA 86323 (City) (State) (Zip Code) (Owner's Name - Please Print) (Owner's Signature) (Owner's Name - Please Print) (Owner's Signature) (Street or P.O. Box) Image: Comparison of the second secon	(0.17)		
(Owner's Name - Please Print) (Owner's Signature) P.O. BOX 4197 (Street or P.O. Box) (CHINO VALLEY ARIZONA 86323 (City) (State) (Zip Code) (Owner's Name - Please Print) (Owner's Signature) (Owner's Name - Please Print) (Owner's Signature) (Street or P.O. Box) Image: Comparison of the second secon	D. I.T. D.D. Comm		13 Fulle
P.O. BOX 4197 (Street or P.O. Box) CHINO VALLEY ARIZONA 86323 (City) (State) (Zip Code) (Owner's Name - Please Print) (Owner's Signature) (Street or P.O. Box) 0	B. ALBRIGHT	s Name - Please Print)	(Oursels Simetry)
(Street or P.O. Box) CHINO VALLEY ARIZONA 86323 (City) (State) (Zip Code) (Owner's Name - Please Print) (Owner's Signature) (Street or P.O. Box) 0		reality reaser (mit)	(Owner's Signature)
CHINO VALLEY ARIZONA 86323 (City) (State) (Zip Code) (Owner's Name - Please Print) (Owner's Signature) (Street or P.O. Box) 0		reet or P.O. Box)	
(City) (State) (Zip Code) (Owner's Name - Please Print) (Owner's Signature) (Street or P.O. Box) 0		,	
(Owner's Name - Please Print) (Street or P.O. Box)			
(Owner's Name - Please Print) (Street or P.O. Box)			<u> </u>
(Street or P.O. Box)			× × 38
(Street or P.O. Box)	(Owner's	Name - Please Print)	(Owner's Signature)
	(Str	reet or P.O. Box)	
	(City)	(State) (Zip Code)	E m

(Continued on page 2)

SEP 2 4 200A

FORM APPROVED OMB NO. 1004-0114

Expires: February 28, 2010

(Owner's Name - Please Print)	(Owne	er's Signature)			
(Street or P.O. Box)	(City)	(State)	(Zip Code)		
(Owner's Name - Please Print)	(Owne	er's Signature)			
(Street or P.O. Box)	(City)	(State)	(Zip Code)		
(Owner's Name - Please Print)	(Owne	r's Signature)			
(Street or P.O. Box)	(City)	(State)	(Zip Code)		
(Owner's Name - Please Print)	(Owne	r's Signature)			
(Street or P.O. Box)	(City)	(State)	(Zip Code)		
INSTRU	ICTIONS				
 This certification is made under the provisions of § 1744 of Title 43 and § 28-28k of Title 30 of the United States Code; and the regulations thereunder (43 CFR Part 3830). The claimant(s) must fill in the dates in paragraph 1 for the beginning and ending of the assessment year for which this waiver is sought. The claimant(s) must fill in the date in paragraph 2 for the beginning of the assessment year for which this waiver is sought. The claimant(s) must fill in the date in paragraph 2 for the beginning of the assessment year for which this waiver is sought. All claim and site names and Bureau of Land Management (BLM) serial numbers must be listed for the mining claims, mill sites, and tunnel sites for which the waiver is sought. All owners of the mining claims, mill sites, and tunnel sites and their addresses must be given. This waiver form must be signed by all the claimants or their designated agent, in original form. If an agent is designated, a notarized designation of agent, signed by all of the claimants with proper address given, must be submitted with this waiver. 	 This form must be filed no later than September 1st for the upcomin assessment year in the BLM State Office where the mining claims or sites a recorded, or the waiver cannot be granted by the BLM. (Example: to obtain waiver for the assessment year 2000, which begins at noon on September 1999, you must qualify for and file for a waiver no later than September 1999, in the proper BLM State Office). For all mining claims which require assessment work, you must record a affidavit of labor on or before the December 30th immediately following th filing of this waiver. For all other mining claims or sites waived, you mu record a notice of intent to hold on or before the December 30th immediate following the filing of this waiver. Mill and tunnel sites may also be listed upon this waiver and be waived fro payment of the maintenance fee. A notice of intent to hold for these sites required to be filed by the December 30th following the filing of this waiver. 				
NOTICE/BURDEN F	IOURS STATEMENT				
The Privacy Act of 1974, <i>as amended</i> , and the regulation in 43 CFR 2.48(d) provide that you be furnished the following information in connection with the information required by this certification of waiver from rental fees. AUTHORITY: 30 U.S.C. 28-28k; 43 U.S.C. 1201, 1457, 1740, and 1744; and 43 CFR 3830. PRINCIPLE PURPOSE: This information is to be used to verify that the owner(s) (claimants) of a mining claim has complied with 30 U.S.C. 28f and is	The Paperwork Reduction Act of 199 This information is being collected t for a waiver from the payment of \$ established in 30 U.S.C. 28f and the response to this request is required benefit. BLM would like you to know that you Federal agency-sponsored information	to allow the BLM to dete 100 per mining claim or implementing regulations in accordance with the st ou do not have to respond	rmine if you qualify site maintenance fee at 43 CFR 3830. A latute to obtain your to this, or any other,		
 entitled to perform assessment work in lieu of paying the maintenance fee for the mining claims listed on this form. ROUTINE USE: (1)Adjudication of the claimant(s) certification of waiver from paying the maintenance fee otherwise required by 30 U.S.C. 28f. (2) Disclosure may be made to appropriate Federal agencies when location is made within the agency's geographic area of responsibility. (3) Information from the record and/or the record will be transferred to the appropriate Federal, State, or local agency, or a member of the public in response to a specific request for pertinent information. (4) Information may also be provided to the Department of Justice or in a proceeding before a court or adjudicative body; or to Federal, State, local or foreign agencies when needed for enforcement of civil or criminal codes or applicable regulations concerning title rights upon the public land. EFFECT OF NOT PROVIDING INFORMATION: Disclosure of this information is required by 30 U.S.C. 28f and 43 CFR Part 3830 for those qualified 	OMB control number. Public reporting burden for this form is estimated to average 20 minutes (hours) per response, including time to review instructions, gathering and maintaining data, and completing and reviewing the form. Direct commer regarding this burden estimate, or any other aspect of this form, to the U. Department of the Interior, Bureau of Land Management, (1004-0114) Bure Information Collection Clearance Officer (WO-630), Mail Stop 401 LS, 1849 of St, N.W., Washington DC, 20240 MOZINIA *XINEOHd FOR OFFICIAL USE ONLY 10 :8 V LZ 9NV 5002				
claimants wishing to take the small miner waiver allowed. Failure to supply the information required in this form to support the claimants certification of waiver from payment of the otherwise required maintenance fees will result in the waiver being disallowed and the mining claims subject to forfeiture by BLM under 30 U.S.C. 28i.	EIVED EIVED	BLM AZ ST	engligerin Leighte		

ALL UN DO

.

· •

,

Form 3830-2 (November 2007)	DUDEALLOF LAND MANACEMENT			FORM APPROVED OMB NO. 1004-0114		
, N	AINTENANCE FEE	WAIVER CERTIFICAT		Expires: February 28, 2010		
	SEE INSTRUC	TIONS ON PAGE 2				
 The undersigned and a United States of Amer The undersigned have filing this form; an aff The undersigned under assessment year only); The undersigned under that a notice of intent to The undersigned under that a notice of intent to 	all related parties owned a rica on September 1, 2005 performed the assessmen idavit of assessment work rstand that if the assessment ; a notice of intent to hold rstand that mill and tunne to hold for these sites is re- rstand and acknowledge to with the Bureau of Land N	t work required by law for a must be recorded by the I ent work obligation has not reciting this condition mu el sites may also be listed u equired to be recorded by that hat pursuant to 43 U.S.C. I Management may result in a	e, mill, or tunnel sites located and each mining claim listed prior to December 30th following the fili t yet come due under 30 U.S.C. 2 ist be recorded by the December pon this waiver and be waived fi he December 30th immediately f 1212 and 18 U.S.C. 1001; the fili	28 (for those claims in their first 30th following the filing of this waiver. rom payment of the maintenance fee; and following the filing of this waiver. ing or recording of a false, fictitious, or n term not to exceed five years, or both.		
. The mining claims, mi	CLAIM OR SIT			CORDATION SERIAL NUMBER		
. STONS ROOST 1 & 2			AMC 356823			
·						
	*					
0. Star	1					
he owner(s) (claimants) o	of the above mining claims	and sites are:		D		
J. F. Burke	0			E_		
(Own	ner's Name - Please Print)		(Own	ner's Signature)		
P.O. BOX 4197						
	(Street or P.O. Box)					
CHINO VALLEY	AZ	86323				
(City)	(State)	(Zip Code)				
S. A. MUELLER			_ S. A. 72	Trielli,)		
	er's Name - Please Print)		(Owr	ner's Signature)		
P.O. BOX 4197	(Streat on D.O. D.					
	(Street or P.O. Box)			2009 2009		
CHINO VALLEY (City)	AZ (State)	86323 (Zip Code)		AZ RE		
((),)	(State)			N SE		
(Owne	er's Name - Please Print)	1995 p		ner's Signature)		
(C MA	rouse rint)		(Uwi			
	(Street or P.O. Box)			SI OLI		
(City)	(State)	(Zip Code)		FERLE		
continued on page 2)	(Suite)			(\$B'm		

(nga)

a and a second second

UT D STATES

(Owner's Name - Please Print)	(Owr	ner's Signature)	
(Street or P.O. Box)	(City)	(State)	(Zip Code
(Owner's Name - Please Print)	(Own	er's Signature)	
(Street or P.O. Box)	(City)	(State)	(Zip Code
(Owner's Name - Please Print)	(Own	er's Signature)	
(Street or P.O. Box)	(City)	(State)	(Zip Code
(Owner's Name - Please Print)	(Own	er's Signature)	
(Street or P.O. Box)	(City)	(State)	(Zip Code)

INSTRUCTIONS

- 1. This certification is made under the provisions of §1744 of Title 43 and § 28-28k of Title 30 of the United States Code; and the regulations thereunder (43 CFR Part 3830).
- 2. The claimant(s) must fill in the dates in paragraph 1 for the beginning and ending of the assessment year for which this waiver is sought.
- 3. The claimant(s) must fill in the date in paragraph 2 for the beginning of the assessment year for which this waiver is sought.
- 4. All claim and site names and Bureau of Land Management (BLM) serial numbers must be listed for the mining claims, mill sites, and tunnel sites for which the waiver is sought.
- 5. All owners of the mining claims, mill sites, and tunnel sites and their addresses must be given.
- 6. This waiver form must be signed by all the claimants or their designated agent, in original form. If an agent is designated, a notarized designation of agent, signed by all of the claimants with proper address given, must be submitted with this waiver.
- 7. This form must be filed no later than September 1st for the upcoming assessment year in the BLM State Office where the mining claims or sites are recorded, or the waiver cannot be granted by the BLM. (Example: to obtain a waiver for the assessment year 2000, which begins at noon on September 1, 1999, you must qualify for and file for a waiver no later than September 1, 1999, in the proper BLM State Office).
- 8. For all mining claims which require assessment work, you must record an affidavit of labor on or before the December 30th immediately following the filing of this waiver. For all other mining claims or sites waived, you must record a notice of intent to hold on or before the December 30th immediately following the filing of this waiver.
- 9. Mill and tunnel sites may also be listed upon this waiver and be waived from payment of the maintenance fee. A notice of intent to hold for these sites is required to be filed by the December 30th following the filing of this waiver.

PHOENIX, ARIZONA

TU FOR OFFICIAL USE ONLY

BLM AZ STATE OFFICE

Form 3830-2 (November 2007)	DEPARTM BUREAU OF LAI AINTENANCE FEE V	D STATES OF THE INTERIOR ND MANAGEMENT VAIVER CERTIFICATIO	N	FORM APPROVED OMB NO. 1004-0114 Expires: February 28, 2010
 The undersigned and al United States of Americ The undersigned have p filing this form; an affic The undersigned unders assessment year only); a The undersigned unders that a notice of intent to The undersigned unders fraudulent document with 	Il related parties owned to ca on September 1, 2009 performed the assessment davit of assessment work stand that if the assessme a notice of intent to hold stand that mill and tunnel b hold for these sites is re- stand and acknowledge th ith the Bureau of Land M	work required by law for e must be recorded by the De nt work obligation has not y reciting this condition must sites may also be listed upo quired to be recorded by the lat pursuant to 43 U.S.C. 12 anagement may result in a	mill, or tunnel sites located an ach mining claim listed prior ecember 30th following the five recorded by the December on this waiver and be waived December 30th immediately 12 and 18 U.S.C. 1001; the fi	. 28 (for those claims in their first er 30th following the filing of this waiver. from payment of the maintenance fee; and y following the filing of this waiver. iling or recording of a false, fictitious, or on term not to exceed five years, or both.
	CLAIM OR SIT	E NAME	BLM F	RECORDATION SERIAL NUMBER
1. GOLDEN VENTURE # 1			AMC 356824	C3
2.				PH ZOO
3.				OF AL AR
4.				NIX 26 2
5.				
6.				RIT A CO
7.				0 0 7
8.				
9.				
10.				
The owner(s) (claimants) of J. F. Burke (Own P.O. BOX 4197	the above mining claims er's Name - Please Print)	and sites are:	Dello 10	wner's Signature)
(Street or P.O. Box)			
CHINO VALLEY	AZ	86323		
(City)	(State)	(Zip Code)		
S. A. MUELLER			S.A. WI	uelles)
(Owner	r's Name - Please Print)		S.A. M.	wner's Signature)
P.O. BOX 4197				
(Street or P.O. Box)			
CHINO VALLEY	AZ	86323		
(City)	(State)	(Zip Code)	0 -	
B. TIMM	ne care e la fina de la		Brynn 1	
	's Name - Please Print)		(O) V	wner's Signature)
P.O. BOX 4197	Streat or D.O. D)			
	Street or P.O. Box)			FERED
CHINO VALLEY (City)	Az (State)	86323 (Zip Code)		(CEP24 (2013)
(City)	(State)	(Enp Couc)		2

(Continued on page 2)

(Owner's Name - Please Print)	(Owr	ner's Signature)	,
(Street or P.O. Box)	(City)	(State)	(Zip Code
(Owner's Name - Please Print)	(Owner's Signature)		
(Street or P.O. Box)	(City)	(State)	(Zip Code
(Owner's Name - Please Print)	(Owner's Signature)		
(Street or P.O. Box)	(City)	(State)	(Zip Code
(Owner's Name - Please Print)	(Own	er's Signature)	
(Street or P.O. Box)	(City)	(State)	(Zip Code)

Title 18 U.S.C. Section 1001 and Title 43 U.S.C. Section 1212 makes it a crime for any person knowingly and willfully to make to any department or agency of the United States any false, fictitious or fraudulent statements or representations as to any matter within its jurisdiction.

INSTRUCTIONS

- 1. This certification is made under the provisions of §1744 of Title 43 and § 28-28k of Title 30 of the United States Code; and the regulations thereunder (43 CFR Part 3830).
- 2. The claimant(s) must fill in the dates in paragraph 1 for the beginning and ending of the assessment year for which this waiver is sought.
- 3. The claimant(s) must fill in the date in paragraph 2 for the beginning of the assessment year for which this waiver is sought.
- 4. All claim and site names and Bureau of Land Management (BLM) serial numbers must be listed for the mining claims, mill sites, and tunnel sites for which the waiver is sought.
- 5. All owners of the mining claims, mill sites, and tunnel sites and their addresses must be given.
- 6. This waiver form must be signed by all the claimants or their designated agent, in original form. If an agent is designated, a notarized designation of agent, signed by all of the claimants with proper address given, must be submitted with this waiver.
- 7. This form must be filed no later than September 1st for the upcoming assessment year in the BLM State Office where the mining claims or sites are recorded, or the waiver cannot be granted by the BLM. (Example: to obtain a waiver for the assessment year 2000, which begins at noon on September 1, 1999, you must qualify for and file for a waiver no later than September 1, 1999, in the proper BLM State Office).
- 8. For all mining claims which require assessment work, you must record an affidavit of labor on or before the December 30th immediately following the filing of this waiver. For all other mining claims or sites waived, you must record a notice of intent to hold on or before the December 30th immediately following the filing of this waiver.
- 9. Mill and tunnel sites may also be listed upon this waiver and be waived from payment of the maintenance fee. A notice of intent to hold for these sites is required to be filed by the December 30th following the filing of this waiver.

PHOENIX, ARIZONA

-

FOR OFFICIAL USE ONLY

SZYW78

Form 3830-2	DEPARTM	D STATES OF THE INTERIOR		(300)
(November 2007)		ND MANAGEMENT NAIVER CERTIFIC		FORM APPROVED OMB NO. 1004-0114
		TIONS ON PAGE 2		Expires: February 28, 2010
United States of America 3. The undersigned have per- filing this form; an affidax 4. The undersigned understan assessment year only); a n 5. The undersigned understan that a notice of intent to he 6. The undersigned understan fraudulent document with	elated parties owned t on September 1, 2009 formed the assessmen vit of assessment work nd that if the assessme totice of intent to hold nd that mill and tunne old for these sites is re nd and acknowledge th the Bureau of Land M r tunnel sites for which	en or fewer mining cla t work required by law must be recorded by t ent work obligation has reciting this condition l sites may also be liste equired to be recorded b hat pursuant to 43 U.S. fanagement may result h this waiver from payr	ims, mill, or tunnel sites located at for each mining claim listed prior he December 30th following the fi not yet come due under 30 U.S.C must be recorded by the December d upon this waiver and be waived by the December 30th immediately C. 1212 and 18 U.S.C. 1001; the fi in a fine of up to \$250,000, a priss ment of the maintenance fees is reasonable.	. 28 (for those claims in their first er 30th following the filing of this waiver. from payment of the maintenance fee; an y following the filing of this waiver. iling or recording of a false, fictitious, or on term not to exceed five years, or both. quested are:
	CLAIM OR SIT	E NAME		RECORDATION SERIAL NUMBER
1. CRAZY 8 # 1 - 2 - 3 - 4			AMC 356825	
2.				
3.				
4.				
j.				INI NUG
5.				
7.				
3.				
9.				
10.				
The owner(s) (claimants) of th J. F. Burke (Owner's	e above mining claims s Name - Please Print)	and sites are:		wner's Signature)
P.O. BOX 4197				
· · · ·	reet or P.O. Box)			
CHINO VALLEY	AZ (Stata)	86323		
(City)	(State)	(Zip Code)		
S. A. MUELLER	Name - Please Print)		SA. W	nelles
P.O. BOX 4197	Name - Trease Film)		(O	wner's Signature)
	reet or P.O. Box)			
CHINO VALLEY	AZ	86323		
(City)	(State)	(Zip Code)		
B. HECK	enner son to provide state of the state to be	Alang	Teh A	S
(Owner's]	Name - Please Print)			wner's Signature)
P.O. BOX 4197				CRED
(Str	eet or P.O. Box)			Ste Mark
CHINO VALLEY	Az	86323		SH22 AN
(City)	(State)	(Zip Code)		Dr

(Continued on page 2)

and the second second

B. TIMM	Burn		, , ,
(Owner's Name - Please Print)	(Own	er's Signature)	
P.0. BOX 4197	CHINO VALLEY	Az	86323
(Street or P.O. Box)	(City)	(State)	(Zip Code)
(Owner's Name - Please Print)	(Own	er's Signature)	
(Street or P.O. Box)	(City)	(State)	(Zip Code)
(Owner's Name - Please Print)	(Own	er's Signature)	
(Street or P.O. Box)	(City)	(State)	(Zip Code)
(Owner's Name - Please Print)	(Own	er's Signature)	
(Street or P.O. Box)	(City)	(State)	(Zip Code)

agency of the United States any false, fictitious or fraudulent statements or representations as to any matter within its jurisdiction.

INSTRUCTIONS

- 1. This certification is made under the provisions of §1744 of Title 43 and § 28-28k of Title 30 of the United States Code; and the regulations thereunder (43 CFR Part 3830).
- 2. The claimant(s) must fill in the dates in paragraph 1 for the beginning and ending of the assessment year for which this waiver is sought.
- 3. The claimant(s) must fill in the date in paragraph 2 for the beginning of the assessment year for which this waiver is sought.
- 4. All claim and site names and Bureau of Land Management (BLM) serial numbers must be listed for the mining claims, mill sites, and tunnel sites for which the waiver is sought.
- 5. All owners of the mining claims, mill sites, and tunnel sites and their addresses must be given.
- 6. This waiver form must be signed by all the claimants or their designated agent, in original form. If an agent is designated, a notarized designation of agent, signed by all of the claimants with proper address given, must be submitted with this waiver.
- 7. This form must be filed no later than September 1st for the upcoming assessment year in the BLM State Office where the mining claims or sites are recorded, or the waiver cannot be granted by the BLM. (Example: to obtain a waiver for the assessment year 2000, which begins at noon on September 1, 1999, you must qualify for and file for a waiver no later than September 1, 1999, in the proper BLM State Office).
- 8. For all mining claims which require assessment work, you must record an affidavit of labor on or before the December 30th immediately following the filing of this waiver. For all other mining claims or sites waived, you must record a notice of intent to hold on or before the December 30th immediately following the filing of this waiver.
- 9. Mill and tunnel sites may also be listed upon this waiver and be waived from payment of the maintenance fee. A notice of intent to hold for these sites is required to be filed by the December 30th following the filing of this waiver.

PHOENIX, ARIZONA



4		D STATES			(301
Form 3830-2		OF THE INTERIOR	*	FORMA	PPROVER
BUREAU OF LAND MANAGEMENT MAINTENANCE FEE WAIVER CERTIFICATION		FORM APPROVED OMB NO. 1004-0114 Expires: February 28, 2010			
	SEE INSTRUC	TIONS ON PAGE 2			
 The undersigned and a United States of Amer The undersigned have filing this form; an affi The undersigned under assessment year only); The undersigned under that a notice of intent t The undersigned under fraudulent document w 	all related parties owned to ica on September 1, 2009 performed the assessmen idavit of assessment work rstand that if the assessment a notice of intent to hold rstand that mill and tunner o hold for these sites is re- rstand and acknowledge to with the Bureau of Land N	t work required by law for must be recorded by the l ent work obligation has not reciting this condition mu l sites may also be listed u quired to be recorded by t hat pursuant to 43 U.S.C. fanagement may result in	n on September 1, 2009 an a, mill, or tunnel sites located a reach mining claim listed prior December 30th following the f t yet come due under 30 U.S.C ist be recorded by the Decemb pon this waiver and be waived he December 30th immediatel 1212 and 18 U.S.C. 1001; the a fine of up to \$250,000, a prise t of the maintenance fees is re	r to filing this waver iling of this waiver. 2. 28 (for those claim er 30th following the from payment of th y following the filing filing or recording of son term not to exceed	deral lands in the and understand that by s in their first e filing of this waiver. e maintenance fee; and g of this waiver. a false, fictitious, or
7. The mining claims, mi	CLAIM OR SIT			Equested are: RECORDATION SEI	RIAL NUMBER
1. THE TWINS			AMC 356826		
2.					
3.	· · · · · · · · · · · · · · · · · · ·				
4.					
5.					
6.					
7.	the second second				
8.					
9.					
10.					
The owner(s) (claimants) o	of the above mining claims	and sites are:		2	
J. F. Burke		and sites are.	Xa		
	ner's Name - Please Print)			wner's Signature)	
P.O. BOX 4197				<i>c</i> ,	
	(Street or P.O. Box)				
CHINO VALLEY	AZ	86323			
(City)	(State)	(Zip Code)			
B. TIMM			Bar	1	
(Owne	er's Name - Please Print)		(0	wner's Signature)	
P.O. BOX 4197					00
	(Street or P.O. Box)			2009 AI	
CHINO VALLEY (City)	AZ (State)	86323 (Zip Code)		EN AUG	AR
(City)	(State)			~~~~~~~~~~~~~~~~~~~~~~~~~~~~~~~~~~~~~~~	
(Owne	er's Name - Please Print)				<u> </u>
(Owne	s s rame - i lease rimt)		(0	wner's Signature)>	
	(Street or P.O. Box)			7.MC 3.8	THE CERED
				04	FTT (SEP2ADON
(City)	(State)	(Zip Code)			Dall

1

(Continued on page 2)

State of the state

		SV file open Area and Area area		
(Owner's Name - Please Print)	(Own	er's Signature)		
(Street or P.O. Box)	(City)	(State)	(Zip Code	
	((,,,,,,,,,,,,,,,,,,,,,,,,,,,,,,,,,,,,,			
(Owner's Name - Please Print)	(Own	er's Signature)		
(Street or P.O. Box)	(City)	(State)	(Zip Code	
(Owner's Name - Please Print)	(Owner's Signature)			
(Street or P.O. Box)	(City)	(State)	(Zip Code	
(Owner's Name - Please Print)	(Own	er's Signature)		
(Street or P.O. Box)	(City)	(State)	(Zip Code)	

Title 18 U.S.C. Section 1001 and Title 43 U.S.C. Section 1212 makes it a crime for any person knowingly and willfully to make to any department or agency of the United States any false, fictitious or fraudulent statements or representations as to any matter within its jurisdiction.

INSTRUCTIONS

- 1. This certification is made under the provisions of §1744 of Title 43 and § 28-28k of Title 30 of the United States Code; and the regulations thereunder (43 CFR Part 3830).
- 2. The claimant(s) must fill in the dates in paragraph 1 for the beginning and ending of the assessment year for which this waiver is sought.
- 3. The claimant(s) must fill in the date in paragraph 2 for the beginning of the assessment year for which this waiver is sought.
- 4. All claim and site names and Bureau of Land Management (BLM) serial numbers must be listed for the mining claims, mill sites, and tunnel sites for which the waiver is sought.
- 5. All owners of the mining claims, mill sites, and tunnel sites and their addresses must be given.
- 6. This waiver form must be signed by all the claimants or their designated agent, in original form. If an agent is designated, a notarized designation of agent, signed by all of the claimants with proper address given, must be submitted with this waiver.
- 7. This form must be filed no later than September 1st for the upcoming assessment year in the BLM State Office where the mining claims or sites are recorded, or the waiver cannot be granted by the BLM. (Example: to obtain a waiver for the assessment year 2000, which begins at noon on September 1, 1999, you must qualify for and file for a waiver no later than September 1, 1999, in the proper BLM State Office).
- 8. For all mining claims which require assessment work, you must record an affidavit of labor on or before the December 30th immediately following the filing of this waiver. For all other mining claims or sites waived, you must record a notice of intent to hold on or before the December 30th immediately following the filing of this waiver.
- 9. Mill and tunnel sites may also be listed upon this waiver and be waived from payment of the maintenance fee. A notice of intent to hold for these sites is required to be filed by the December 30th following the filing of this waiver.



AZ STATE OFFICE RECEIVED

Form 3830-2 (November 2007)	DEPARTMUII BUREAU OF LA	D STATES OF THE INTERIOR ND MANAGEMENT VAIVER CERTIFICATION	v V	FORM APPROVED OMB NO. 1004-0114 Expires: February 28, 2010
	SEE INSTRUC	TIONS ON PAGE 2		
 The undersigned and all re United States of America of The undersigned have perf filing this form; an affidav The undersigned understam assessment year only); a ne The undersigned understam that a notice of intent to ho The undersigned understam fraudulent document with 	elated parties owned t on September 1, 2009 formed the assessment it of assessment work d that if the assessme otice of intent to hold d that mill and tunnel old for these sites is re and acknowledge th the Bureau of Land M tunnel sites for which	t work required by law for each must be recorded by the Deco nt work obligation has not yet reciting this condition must b sites may also be listed upon quired to be recorded by the I nat pursuant to 43 U.S.C. 1212 fanagement may result in a fir n this waiver from payment of	ill, or tunnel sites located ar ch mining claim listed prior ember 30th following the fi t come due under 30 U.S.C. e recorded by the Decembe this waiver and be waived December 30th immediately 2 and 18 U.S.C. 1001; the fi ne of up to \$250,000, a prise	. 28 (for those claims in their first er 30th following the filing of this waiver. from payment of the maintenance fee; and / following the filing of this waiver. iling or recording of a false, fictitious, or on term not to exceed five years, or both.
	CLAIM OR SIT	E NAME	BLM R	ECORDATION SERIAL NUMBER
I. LUCKY KATHY			AMC 356827	
2.				
3.			1. K 1.	
4.				OE AN AF
5.				THE SEC
				A A
				R > DE
8.				
).				
10.				
The owner(s) (claimants) of the J. F. Burke (Owner's P.O. BOX 4197	e above mining claims Name - Please Print)	and sites are:		wner's Signature)
(Stre	eet or P.O. Box)			
CHINO VALLEY	AZ	86323		
(City)	(State)	(Zip Code)		
B. TIMM			13 -	
(Owner's N	Name - Please Print)		(Ov	wner's Signature)
P.O. BOX 4197				
(Stre	et or P.O. Box)			
CHINO VALLEY	AZ	86323		
(City)	(State)	(Zip Code)		
		ē.•		
(Owner's N	Name - Please Print)		(Ov	wner's Signature)
(Stre	eet or P.O. Box)			5822470B
(City)	(State)	(Zip Code)		

(Continued on page 2)

-(Owner's Name - Please Print)	(Owner's Signature)			
(Street or P.O. Box)	(City)	(State)	(Zip Code)	
(Owner's Name - Please Print)	(Owr	er's Signature)		
(Street or P.O. Box)	(City)	(State)	(Zip Code)	
(Owner's Name - Please Print)	(Owr	er's Signature)		
(Street or P.O. Box)	(City)	(State)	(Zip Code)	
(Owner's Name - Please Print)	(Owr	er's Signature)		
(Street or P.O. Box)	(City)	(State)	(Zip Code)	

Title 18 U.S.C. Section 1001 and Title 43 U.S.C. Section 1212 makes it a crime for any person knowingly and willfully to make to any department or agency of the United States any false, fictitious or fraudulent statements or representations as to any matter within its jurisdiction.

INSTRUCTIONS


- 1. This certification is made under the provisions of §1744 of Title 43 and § 28-28k of Title 30 of the United States Code; and the regulations thereunder (43 CFR Part 3830).
- 2. The claimant(s) must fill in the dates in paragraph 1 for the beginning and ending of the assessment year for which this waiver is sought.
- 3. The claimant(s) must fill in the date in paragraph 2 for the beginning of the assessment year for which this waiver is sought.
- All claim and site names and Bureau of Land Management (BLM) serial numbers must be listed for the mining claims, mill sites, and tunnel sites for which the waiver is sought.
- 5. All owners of the mining claims, mill sites, and tunnel sites and their addresses must be given.
- 6. This waiver form must be signed by all the claimants or their designated agent, in original form. If an agent is designated, a notarized designation of agent, signed by all of the claimants with proper address given, must be submitted with this waiver.
- 7. This form must be filed no later than September 1st for the upcoming assessment year in the BLM State Office where the mining claims or sites are recorded, or the waiver cannot be granted by the BLM. (Example: to obtain a waiver for the assessment year 2000, which begins at noon on September 1, 1999, you must qualify for and file for a waiver no later than September 1, 1999, in the proper BLM State Office).
- 8. For all mining claims which require assessment work, you must record an affidavit of labor on or before the December 30th immediately following the filing of this waiver. For all other mining claims or sites waived, you must record a notice of intent to hold on or before the December 30th immediately following the filing of this waiver.
- 9. Mill and tunnel sites may also be listed upon this waiver and be waived from payment of the maintenance fee. A notice of intent to hold for these sites is required to be filed by the December 30th following the filing of this waiver.

PHOENIX, ARIZONA

DO:8 7 1 7 904 L007

FOR OFFICIAL USE ONLY BEW VS SIVLE OFFICE BEN VS SIVLE BECEIVED

AFFIDAVIT OF PERFORMANCE OF ANNUAL WORK - page 2



7			
8			
9			
10			

6. That between the dates starting at 12 o'clock noon on September 1, 20 <u>08</u> and ending at 12 o'clock noon on September 1, 20 <u>09</u> at least <u>\$ 125.00</u> dollars worth of work and improvements were done and performed upon said claim(s) or upon one or more of a contiguous group of claims for the benefit of all, wholly or partly outside of a contiguous group of claims for the benefit of all, not including the location work.

7. That the following persons were employed to perform the work and improvements described herein:

B. Timm, J. F. Burke and B. Heck

8. That the work and improvements performed were: <u>Road repair & improvements, mineral exploration and</u>

reclamation of disturbed areas.

9. Dated: _____ Signature:

SUBSCRIBED AND SWORN TO before me, a Notary Public, this _____ day of _____ 20____

Ву: ____

• • •

Notary Public _____

My Commission Expires _____

Bureau of Land Management Arizona State Office www.az.blm.gov

No. of Claims:	\mathcal{Q}_x \$10 = $\mathcal{Q}_i \mathcal{O}_i \mathcal{O}_i$
Check No.: 1497	2 Init
Receipt No.:	932
For BLM Use Only	

Form: MCF108 Revised Jan. 2006 Page 2 of 2

This form is available from the Arizona Department of Mines & Mineral Resources and may be reproduced.

When Recorded Return Document to:

J. F. Burke

P.O. Box 4197 Chino Valley, AZ 86323

Check here is this is a change of address.

Telephone: 928-636-4435

E-mail address:

			2	[
AFFIDAVIT OF PERFORMANCE OF ANNUAL WORK			UN POOL	
1. State of Arizona, County of <u>Yavapai</u> ss: 2. I (Name) <u>Bryan Timm</u>	BLM Date Stamp	ی بی ایسی م بر ایسی م بر ایسی میر ایسی میر	16 2 T	
3. Reside at (Address) <u>P.O. Box 4197</u>			A 8: 0	
City <u>Chino Valley</u> County <u>Yavapai</u>			ີ ເມ	2007)

State <u>AZ_Zip_86323</u> being duly sworn, depose and say that I am a citizen of the United States, more than eighteen years of age, and that all of the facts set forth in this affidavit, subject to the provisions and penalties of 18 U.S.C. 1001 pertaining to the filing of false, fictitious, or fraudulent statements with the United States, are true and correct according to the best of my knowledge, information and belief.

4. Owner's name and address (If not shown in Items 1-3 above).

5. That I am personally acquainted with the mining claim(s). The work and improvements were made by and at the expense of the owner(s) of said claim(s). Said contiguous group of claims, listed on this document, are situated in the

Hassavampa (optional) Mining District; Yavapai/Walker County, Arizona.

Line No.	AMC NUMBER	CLAIM/SITE NAME	COUNTY RECORDER DATA (If available)	TWP	RNG	SEC
1	356822	Stons Hidde Hole	Book 3550 - Page 479	13 N	2 W	20/21 29/28
2	356823	Stons Roost # 1 & 2	Book 3429 - Page 362	13 N	_ 2 W	20/29
3	356824	Golden Venture # 1	Book 3096 - Page 774	12.5 N	2 W	26
4	356825	Crazy 8 # 1 - 2 - 3 - 4	Book 3304 - Page 9 & 10	13 N	2 W	32/33
5	356826	The Twins	Book 2890 - Page 051	12.5 N	2 W	25/26
6	356827	Lucky Kathy	Book 2890 - Page 053	13 N	2 W	32

Form: MCF108 Revised Jan. 2006 Page 1 of 2



8/24/2009

Lucky Kathy AMC 356827

Stons Hidde Hole AMC 356822

Crazy 8 # 1-2-3-4 AMC 356825

Golden Venture # 1 AMC 356824

The Twins AMC 356826

Stons Roost # 1 & 2 AMC 356823

Please send a copy of the Luck Kathy, Stons Hidde Hole, Crazy 8 # 1-2-3-4, Golde Venture # 1, The Twins and Stons Roost # 1&2 Affidavit of Performance of annual Work with its new 2009 BLM stamp on it.

Thank you!

J. F. Burke P.O. Box 4197 Chino Valley, AZ. 86323 928 636 4435

	2009	0
	AUG	AZE
	2	
1	\triangleright	
	$\dot{\mathbf{c}}$	
	\odot	20

United States Department of the Interior **Bureau of Land Management BUSINESS & SUPPORT SVCS DIV** ONE N CENTRAL AVE SUITE 800 PHOENIX, AZ 85004 -4427 Phone: (602) 417-9200

Receipt

No:

1989932

Transaction #: 2054138 Date of Transaction: 08/28/2009

> CUSTOMER: JAMES F BURKE PO BOX 4197 CHINO VALLEY, AZ 86323-2725 US

LINE #	QTY	DESCRIPTION	REMARKS	UNIT PRICE	TOTAL
1	1.00	LOCATABLE MINERALS / MINING CLAIMS-NOT NEW-UNADJUD,ONE AUTH NO. ONLY / MINING CLAIM MONEY RECEIVED CASES: AMC356822/\$60.00	POL/WAIVER	- n/a -	60.00
			ΤΟΤΑ	L:	\$60.00

	PAYMENT INFORMATION					
1	AMOUNT:	60.00	POSTMARKED:	N/A		
	TYPE:	CHECK	RECEIVED:	08/28/2009		
	CHECK NO:	1493				
	NAME:	TIMM, BRYAN T 711 DELANO AVE PRESCOTT AZ 86301 US				

REMARKS	


This receipt was generated by the automated BLM Collections and Billing System and is a paper representation of a portion of the official electronic record contained therein.

		STATES F THE INTERIOR	\	
Form 3830-2 (November 2007)		D MANAGEMENT		FORM APPROVED
	MAINTENANCE FEE W	AIVER CERTIFICA	TION	OMB NO. 1004-0114 Expires: February 28, 2010
	SEE INSTRUCT	IONS ON PAGE 2	X	AMC 356822 (534
 The undersigned and United States of Ame The undersigned have filing this form; an af The undersigned under assessment year only The undersigned under that a notice of intent The undersigned under that a descent of the undersigned under fraudulent document 	erica on September 1, 2008 e performed the assessment work r erstand that if the assessmen); a notice of intent to hold r erstand that mill and tunnel s t to hold for these sites is req erstand and acknowledge tha	n or fewer mining claim work required by law for must be recorded by the t work obligation has n eciting this condition m sites may also be listed uired to be recorded by at pursuant to 43 U.S.C. anagement may result in	ns, mill, or tunnel sites locate or each mining claim listed p e December 30th following t not yet come due under 30 U nust be recorded by the Dece upon this waiver and be wai the December 30th immedi 1212 and 18 U.S.C. 1001; n a fine of up to \$250,000, a	S.C. 28 (for those claims in their first ember 30th following the filing of this waiver ived from payment of the maintenance fee; an ately following the filing of this waiver. the filing or recording of a false, fictitious, or prison term not to exceed five years, or both
7. The mining claims, in	CLAIM OR SITE	and the second		IN RECORDATION SERIAL NUMBER
1. Stons Roost 1 & 2			AMC 356	
2.			7440 000	
3.				
5.				
	na an Anna an A			
7.				
8.				
9.				
10.				
The owner(a) (alaimenta)	af the channel in the state		- 01	2
J. F. Burke	of the above mining claims and	ad sites are:	ST	
	wner's Name - Please Print)		AL	(Owner's Signature)
P. O. Box 4197	inter s realite a rease ranky			(Owner's Signature)
	(Street or P.O. Box)			
Chino Valley	(Street or P.O. Box) Az	86323		
Chino Valley (City)	The state of the state of the	86323 (Zip Code)		
	Az		S. A. M.	a la
(City) S. A Muller	Az		5: A. Mus	Owner's Signature)
(City) S. A Muller	Az (State)		5 A. Mus	(Owner's Signature)
(City) S. A Muller (Own	Az (State)		S. A. Mus	Owner's Signature)
(City) S. A Muller (Own P. O. Box 4197 Chino Valley	Az (State) ner's Name - Please Print)		S. A. Mus	(Owner's Signature)
(City) S. A Muller (Own P. O. Box 4197	Az (State) ner's Name - Please Print) (Street or P.O. Box)	(Zip Code)	5: A. Mus	Owner's Signature)
(City) S. A Muller (Own P. O. Box 4197 Chino Valley (City)	Az (State) ner's Name - Please Print) (Street or P.O. Box) Az (State)	(Zip Code) 	<u>5: A. Mus</u>	(Owner's Signature)
(City) S. A Muller (Own P. O. Box 4197 Chino Valley (City)	Az (State) ner's Name - Please Print) (Street or P.O. Box) Az	(Zip Code) 	_5: A. Mus	(Owner's Signature)
(City) S. A Muller (Own P. O. Box 4197 Chino Valley (City)	Az (State) ner's Name - Please Print) (Street or P.O. Box) Az (State) ner's Name - Please Print)	(Zip Code) 	<u>5: A. Mus</u>	(Owner's Signature)
(City) S. A Muller (Own P. O. Box 4197 Chino Valley (City)	Az (State) ner's Name - Please Print) (Street or P.O. Box) Az (State)	(Zip Code) 	<u>5: A. Mus</u>	(Owner's Signature)
(City) S. A Muller (Own P. O. Box 4197 Chino Valley (City)	Az (State) ner's Name - Please Print) (Street or P.O. Box) Az (State) ner's Name - Please Print)	(Zip Code) 	S. A. Mus ENTEDES	(Owner's Signature)

(Owner's Name - Please Print)	C.B. C.	(Owner's Signature)	
(Street or P.O. Box)	(City)	(State)	(Zip Code
(Owner's Name - Please Print)	a 1990 - State Market Market States - 1990 1990 - States	(Owner's Signature)	
tradina de energia construcción de la construcción de la construcción de la construcción de la construcción de			r han joint ta mi
(Street or P.O. Box)	(City)	(State)	
steward ble concernant l'annuarie au sei eile		A 5505 - 580 A - 46 - 64 - 64 - 6	
an mai ada na prima a mai da sa ma basi	onfinisti on oraș de partin do Anna. Cales <u>Verestă a conservanța a s</u>	n 2012 - Constant de la constante Confederatoria de la Arresta (2010)	his transmission Chief transmission
	onfinisti on oraș de partin do Anna. Cales <u>Verestă a conservanța a s</u>	A 5505 - 580 A - 46 - 64 - 64 - 6	his transmission Chief transmission
and the state of the second and the second	onfinisti on oraș de partin do Anna. Cales <u>Verestă a conservanța a s</u>	n 2012 - Constant de la constante Confederatoria de la Arresta (2010)	his transformation
(Owner's Name - Please Print)	unit of university of the constant Full - <u>Align 11 - Charmon Align -</u> Chart - Chart - Chart - Align - Chart - Chart - Chart - Chart - Align - Chart - Chart - Chart - Chart - Chart - Chart -	(Owner's Signature)	

Title 18 U.S.C. Section 1001 and Title 43 U.S.C. Section 1212 makes it a crime for any person knowingly and willfully to make to any department or agency of the United States any false, fictitious or fraudulent statements or representations as to any matter within its jurisdiction.

- 1. This certification is made under the provisions of §1744 of Title 43 and § 28-28k of Title 30 of the United States Code; and the regulations thereunder (43 CFR Part 3830).
- 2. The claimant(s) must fill in the dates in paragraph 1 for the beginning and ending of the assessment year for which this waiver is sought.
- 3. The claimant(s) must fill in the date in paragraph 2 for the beginning of the assessment year for which this waiver is sought.
- 4. All claim and site names and Bureau of Land Management (BLM) serial numbers must be listed for the mining claims, mill sites, and tunnel sites for which the waiver is sought.
- 5. All owners of the mining claims, mill sites, and tunnel sites and their addresses must be given.
- 6. This waiver form must be signed by all the claimants or their designated agent, in original form. If an agent is designated, a notarized designation of agent, signed by all of the claimants with proper address given, must be submitted with this waiver.
- 7. This form must be filed no later than September 1st for the upcoming assessment year in the BLM State Office where the mining claims or sites are recorded, or the waiver cannot be granted by the BLM. (Example: to obtain a waiver for the assessment year 2000, which begins at noon on September 1, 1999, you must qualify for and file for a waiver no later than September 1, 1999, in the proper BLM State Office).
- 8. For all mining claims which require assessment work, you must record an affidavit of labor on or before the December 30th immediately following the filing of this waiver. For all other mining claims or sites waived, you must record a notice of intent to hold on or before the December 30th immediately following the filing of this waiver.
- 9. Mill and tunnel sites may also be listed upon this waiver and be waived from payment of the maintenance fee. A notice of intent to hold for these sites is required to be filed by the December 30th following the filing of this waiver.




Form 3830-2		F THE INTERIOR		
(November 2007)	BUREAU OF LA	ND MANAGEMENT		FORM APPROVED
MA	INTENANCE FEE	WAIVER CERTIFICATI	ON \ / /	OMB NO. 1004-0114 Expires: February 28, 2010
	SEE INSTRUC	TIONS ON PAGE 2	iff	(535)
 United States of America 3. The undersigned have per filing this form; an affida 4. The undersigned understa assessment year only); and 5. The undersigned understa that a notice of intent to h 6. The undersigned understa fraudulent document with 	is filed for the assessm related parties owned to on September 1, 2008 formed the assessmen wit of assessment work and that if the assessmen notice of intent to hold and that mill and tunne hold for these sites is re- and and acknowledge to the Bureau of Land N	tent year beginning at noon en or fewer mining claims, twork required by law for of must be recorded by the D ent work obligation has not reciting this condition must l sites may also be listed up equired to be recorded by th hat pursuant to 43 U.S.C. 12 fanagement may result in a h this waiver from payment	mill, or tunnel sites located each mining claim listed price becember 30th following the yet come due under 30 U.S. to be recorded by the December on this waiver and be waive the December 30th immediate 212 and 18 U.S.C. 1001; the fine of up to \$250,000, a pri- t of the maintenance fees is r	C. 28 (for those claims in their first ber 30th following the filing of this waiver. d from payment of the maintenance fee; and ly following the filing of this waiver. filing or recording of a false, fictitious, or ison term not to exceed five years, or both. equested are: RECORDATION SERIAL NUMBER
			AIVIC 330020	
2.				
<u>3.</u> <u>4.</u>				
5.				1)
6.				
7.				
8.				
9.		······································		
10.	an a		A	
The owner(s) (claimants) of th J. F. Burke JF (Owner P. O. Box 4197	-			Dwner's Signature)
(St	reet or P.O. Box)			
Chino Valley	Az	86323		
(City)	(State)	(Zip Code)	1	
B. Timm	Nome Disess Drint)		B.I.	
P. O. Box 4197	Name - Please Print)			Owner's Signature)
	reet or P.O. Box)			P 2 L
Chino Valley	Az	86323		
(City)	(State)	(Zip Code)		E ZZ
(Owner's	Name - Please Print)		((Dwner's Signature)
(Sti	reet or P.O. Box)			DFFICE
(City)	(State)	(Zip Code)		

			8	
(Owner's Name - Please Print)			(Owner's Signature)	
(Street or P.O. Box)	1.008.95.00 D	(City)	(State)	(Zip Code)
- 6 - 7 - 7 - 7 - 7 - 7 - 7 - 7 - 7 - 7			The state of the second se	TO TRADE T. Chr. 2 Jan C. 200
(Owner's Name - Please Print)		n a sin et concer a ser i Generalistico a dituent	(Owner's Signature)	n i segura seun 18 jan el sugar el
(Street or P.O. Box)	an di becci kacimita kacimita di di marta di mana di m	(City)	(State)	
(Owner's Name - Please Print)	and <u>Barlson</u> Constant of ph Gran	in de la companya de La companya de la comp La companya de la comp	(Owner's Signature)	in son broad da Alisa katalahati Alisa
(Street or P.O. Box)		(City)	(State)	(Zip Code)
(Owner's Name - Please Print)			(Owner's Signature)	
(Street or P.O. Box)		(City)	(State)	(Zip Code)

Title 18 U.S.C. Section 1001 and Title 43 U.S.C. Section 1212 makes it a crime for any person knowingly and willfully to make to any department or agency of the United States any false, fictitious or fraudulent statements or representations as to any matter within its jurisdiction.

- This certification is made under the provisions of §1744 of Title 43 and § 28-28k of Title 30 of the United States Code; and the regulations thereunder (43 CFR Part 3830).
- 2. The claimant(s) must fill in the dates in paragraph 1 for the beginning and ending of the assessment year for which this waiver is sought.
- 3. The claimant(s) must fill in the date in paragraph 2 for the beginning of the assessment year for which this waiver is sought.
- 4. All claim and site names and Bureau of Land Management (BLM) serial numbers must be listed for the mining claims, mill sites, and tunnel sites for which the waiver is sought.
- 5. All owners of the mining claims, mill sites, and tunnel sites and their addresses must be given.
- 6. This waiver form must be signed by all the claimants or their designated agent, in original form. If an agent is designated, a notarized designation of agent, signed by all of the claimants with proper address given, must be submitted with this waiver.
- 7. This form must be filed no later than September 1st for the upcoming assessment year in the BLM State Office where the mining claims or sites are recorded, or the waiver cannot be granted by the BLM. (Example: to obtain a waiver for the assessment year 2000, which begins at noon on September 1, 1999, you must qualify for and file for a waiver no later than September 1, 1999, in the proper BLM State Office).
- 8. For all mining claims which require assessment work, you must record an affidavit of labor on or before the December 30th immediately following the filing of this waiver. For all other mining claims or sites waived, you must record a notice of intent to hold on or before the December 30th immediately following the filing of this waiver.
- 9. Mill and tunnel sites may also be listed upon this waiver and be waived from payment of the maintenance fee. A notice of intent to hold for these sites is required to be filed by the December 30th following the filing of this waiver.




. `		STATES		
Form 3830-2 (November 2007)	BUREAU OF LAN	F THE INTERIOR D MANAGEMENT	1	FORM APPROVED
(November 2007)				OMB NO. 1004-0114
· · · · · · · · · · · · · · · · · · ·	MAINTENANCE FEE W	AIVER CERTIFICATION	1/d	Expires: February 28, 2010
	SEE INSTRUCT	ONS ON PAGE 2	tl/	(530
 The undersigned a United States of Ar 	nd all related parties owned ter merica on September 1, 2008	·	tunnel sites located an	a ending at noon on September 1, 2009 and maintained on Federal lands in the to filing this waver and understand that by
filing this form; an 4. The undersigned un assessment year on 5. The undersigned un that a notice of inte 6. The undersigned un fraudulent docume	affidavit of assessment work m nderstand that if the assessment ly); a notice of intent to hold re- nderstand that mill and tunnel s ent to hold for these sites is requ- nderstand and acknowledge that nt with the Bureau of Land Ma	nust be recorded by the December t work obligation has not yet con eciting this condition must be rec ites may also be listed upon this uired to be recorded by the Decen t pursuant to 43 U.S.C. 1212 and	er 30th following the fi ne due under 30 U.S.C. corded by the Decembe waiver and be waived mber 30th immediately 1 18 U.S.C. 1001; the fi up to \$250,000, a prise	ling of this waiver. 28 (for those claims in their first or 30th following the filing of this waiver. from payment of the maintenance fee; and following the filing of this waiver. iling or recording of a false, fictitious, or on term not to exceed five years, or both.
the manage damage	CLAIM OR SITE		and the second	ECORDATION SERIAL NUMBER
I. Lucky Kathy			AMC 356827	
2.				
3.				s 1 - chailte choise
4.				
5.				én désetépen papainent a la construction de la construction de la construction de la construction de la constru
6.	outer sharen bir bessen		netricitation maintaine at 1	The first have the second second second
7.				
8.				
9.				
10.	nol ocean a china anna a Bruca a taoinn ann an c	na na serie de la companya de la com En companya de la comp		
The owner(s) (claimant	ts) of the above mining claims ar	nd sites are:)
	FRANK	1	TR V	
	Owner's Name - Please Print)		(0)	wners Signature)
P. O. Box 4197	a gun, alber, faite Confrid Example alber and Concerning		a set at la set a	
	(Street or P.O. Box)			
Chino Valley	Az	86323		
(City)	(State)	(Zip Code)		
B. Timm		iti ang	Bm-	The second second solds the second second
	wner's Name - Please Print)		(Ov	vner's Signature)
P. O. Box 4197	(Streat on D.O. Day)			
Chino Valley	(Street or P.O. Box)	00000		
(City)	Az (State) *	86323 (Zip Code)		AUG ZZE
(0.13)	(Suite)			
(0	wner's Name - Please Print)	2 1		
(0			(Ov	vner's Signature)
	(Street or P.O. Box)			TH UNA
(City)	(State)	(Zip Code)		

(Continued on page 2)

(Owner's Name - Please Print)	MOT ADDITION DESTINATION	(Owner's Signature)	
(Street or P.O. Box)	(City)	(State)	(Zip Code)
	o da or con antento con cara danse o o Al	an or wanted the second of the	
(Owner's Name - Please Print)		and a sprease base when the m	
(Street or P.O. Box)	scor se real notification of (City) i la	(State)	(Zip Code)
 - อุบมีสำรัก และชีวิตารณ์ สุดราช พร้านี้ แต่ ประเทศสารประเทศ 		היעלמו הבהיל וימט ברגבתי היטירה	Saul adapte
(Owner's Name - Please Print)	to a CrC: NR 101-64 managed and	(Owner's Signature)	ton a state of the
(Owner's Name - Please Print)	<u>than Chfor (1970) F Choalman para 1858</u> Choal Rainn Chaol Canolo an Para 1977	(Owner's Signature)	ton a state of the
(Owner's Name - Please Print)	<u>Son Citte (12, 17) na ean ann an Rú</u> Chogadhan Cite (12, 17) Chogadhan Cite (12, 17) Cite (12, 17)	(Owner's Signature)	<u>ion i se dontes</u> ne todo hitel ana gener

- This certification is made under the provisions of §1744 of Title 43 and § 28-28k of Title 30 of the United States Code; and the regulations thereunder (43 CFR Part 3830).
- 2. The claimant(s) must fill in the dates in paragraph 1 for the beginning and ending of the assessment year for which this waiver is sought.
- 3. The claimant(s) must fill in the date in paragraph 2 for the beginning of the assessment year for which this waiver is sought.
- All claim and site names and Bureau of Land Management (BLM) serial numbers must be listed for the mining claims, mill sites, and tunnel sites for which the waiver is sought.
- 5. All owners of the mining claims, mill sites, and tunnel sites and their addresses must be given.
- 6. This waiver form must be signed by all the claimants or their designated agent, in original form. If an agent is designated, a notarized designation of agent, signed by all of the claimants with proper address given, must be submitted with this waiver.
- 7. This form must be filed no later than September 1st for the upcoming assessment year in the BLM State Office where the mining claims or sites are recorded, or the waiver cannot be granted by the BLM. (Example: to obtain a waiver for the assessment year 2000, which begins at noon on September 1, 1999, you must qualify for and file for a waiver no later than September 1, 1999, in the proper BLM State Office).
- 8. For all mining claims which require assessment work, you must record an affidavit of labor on or before the December 30th immediately following the filing of this waiver. For all other mining claims or sites waived, you must record a notice of intent to hold on or before the December 30th immediately following the filing of this waiver.
- 9. Mill and tunnel sites may also be listed upon this waiver and be waived from payment of the maintenance fee. A notice of intent to hold for these sites is required to be filed by the December 30th following the filing of this waiver.




Form 3830-2 (November 2007)	DEPARTME BUREAU OF LA	STATES OF THE INTERIOR ND MANAGEMENT NAIVER CERTIFICATION		FORM APPROVED OMB NO. 1004-0114
prophetic de la construction de la	SEE INSTRUC	TIONS ON PAGE 2	A	Expires: February 28, 2010
1 ml.:	والمحافظ وال		C	Lasting of Sector has 1, 2000
 The undersigned and all r United States of America The undersigned have per filing this form; an affidat The undersigned understan assessment year only); a n The undersigned understan that a notice of intent to be The undersigned understan 	elated parties owned t on September 1, 2008 formed the assessment vit of assessment work and that if the assessme otice of intent to hold and that mill and tunned old for these sites is re- and and acknowledge th	t work required by law for each must be recorded by the Decont work obligation has not ye reciting this condition must be sites may also be listed upon quired to be recorded by the list pursuant to 43 U.S.C. 121	ill, or tunnel sites located a ch mining claim listed prior ember 30th following the f t come due under 30 U.S.C be recorded by the Decemb this waiver and be waived December 30th immediatel 2 and 18 U.S.C. 1001; the	ad ending at noon on September 1, 2009 and maintained on Federal lands in the r to filing this waver and understand that by filing of this waiver. C. 28 (for those claims in their first er 30th following the filing of this waiver. I from payment of the maintenance fee; and y following the filing of this waiver. filing or recording of a false, fictitious, or son term not to exceed five years, or both.
	r tunnel sites for which	n this waiver from payment of	f the maintenance fees is re	equested are:
1. Golden Venture # 1	CLAIM OR SIT	E NAME	AMC 356824	RECORDATION SERIAL NUMBER
2.			AIVIC 300824	r
3.				63
4.				<u> </u>
5.				STERE
6.				
7.				RIZOF
8.				<u> </u>
9.				
10.				<u></u>
	e above mining claims	and sites are:	J.L.	Owner's Signature)
P. O. Box 4197				
(Str	eet or P.O. Box)	00000		
(City)	Az (State)	86323 (Zip Code)		
S. A. Muller	()	((n in A	~
(Owner's) P. O. Box 4197	Name - Please Print)		S.A. Mull	wner's Signature)
(Str	eet or P.O. Box)			
Chino Valley	Az	86323		
(City)	(State)	(Zip Code)	······	<u> </u>
B. Timm	Jama Dias D' ()		Bry	1
(Owner's 1 P. O. Box 4197	Name - Please Print)		a a (O	wner's Signature)
description of the second s	eet or P.O. Box)			
Chino Valley	Az	86323		
(City)	(State)	(Zip Code)		

(Continued on page 2)	
-----------------------	--

(Orangele Manage Prince)		le Olemeticae)	
(Owner's Name - Please Print)	(Owne	er's Signature)	
(Street or P.O. Box)	(City)	(State)	(Zip Code
(Owner's Name - Please Print)	(Owne	 and the training of the set 	
	(City)	(State)	5.000 d
(Owner's Name - Please Print)	(Owne	er's Signature)	is dramatek . el s dramatek . marto
(Street or P.O. Box)	(City)	(State)	(Zip Code
(Owner's Name - Please Print)	(Owne	er's Signature)	

- This certification is made under the provisions of §1744 of Title 43 and § 28-28k of Title 30 of the United States Code; and the regulations thereunder (43 CFR Part 3830).
- 2. The claimant(s) must fill in the dates in paragraph 1 for the beginning and ending of the assessment year for which this waiver is sought.
- 3. The claimant(s) must fill in the date in paragraph 2 for the beginning of the assessment year for which this waiver is sought.
- 4. All claim and site names and Bureau of Land Management (BLM) serial numbers must be listed for the mining claims, mill sites, and tunnel sites for which the waiver is sought.
- 5. All owners of the mining claims, mill sites, and tunnel sites and their addresses must be given.
- 6. This waiver form must be signed by all the claimants or their designated agent, in original form. If an agent is designated, a notarized designation of agent, signed by all of the claimants with proper address given, must be submitted with this waiver.
- 7. This form must be filed no later than September 1st for the upcoming assessment year in the BLM State Office where the mining claims or sites are recorded, or the waiver cannot be granted by the BLM. (Example: to obtain a waiver for the assessment year 2000, which begins at noon on September 1, 1999, you must qualify for and file for a waiver no later than September 1, 1999, in the proper BLM State Office).
- 8. For all mining claims which require assessment work, you must record an affidavit of labor on or before the December 30th immediately following the filing of this waiver. For all other mining claims or sites waived, you must record a notice of intent to hold on or before the December 30th immediately following the filing of this waiver.
- 9. Mill and tunnel sites may also be listed upon this waiver and be waived from payment of the maintenance fee. A notice of intent to hold for these sites is required to be filed by the December 30th following the filing of this waiver.




	UNI	STATES	
Form 3830-2	DEPARTMENT	OF THE INTERIOR	
(November 2007)	BUREAU OF LA	ND MANAGEMENT	FORM APPROVED
MA	INTENANCE FEE	WAIVER CERTIFICATION	OMB NO. 1004-0114 Expires: February 28, 2010
	SEE INSTRUC	TIONS ON PAGE 2	Expires. 1 contaily 20, 2010 (5
1 This small miner waive	r is filed for the assessn	nent year beginning at noon on S	eptember 1, 2008 and ending at noon on September 1, 200
2. The undersigned and all United States of America	related parties owned a on September 1, 2008	ten or fewer mining claims, mill,	or tunnel sites located and maintained on Federal lands in the mining claim listed prior to filing this waver and understand th
			ber 30th following the filing of this waiver.
			ome due under 30 U.S.C. 28 (for those claims in their first
			recorded by the December 30th following the filing of this wai is waiver and be waived from payment of the maintenance fee
			cember 30th immediately following the filing of this waiver.
6. The undersigned underst	and and acknowledge t	hat pursuant to 43 U.S.C. 1212 a	nd 18 U.S.C. 1001; the filing or recording of a false, fictitious
			of up to \$250,000, a prison term not to exceed five years, or be ne maintenance fees is requested are:
7. The mining clamits, min	CLAIM OR SIT	the second se	BLM RECORDATION SERIAL NUMBER
1. Crazy 8 # 1 - 2 - 3 - 4		· · · · · · · · · · · · · · · · · · ·	AMC 356825
2.			
3.	P. and Sec.		
4.			
5.		·····	AUG
6.	$1 \text{and} C_{ij} = C_{ij} \text{and} C_{ij} = 1$	Manager Manager	
7.			AR A EE
8.		e en fizie e	
9.			A 4 C
10.			
The owner(s) (claimants) of	the above mining claims	and sites are:	
J. F. Burke		und Sites urs.	$\times 1$
	r's Name - Please Print)		(Owner's Signature)
P. O. Box 4197	a non frætterion solfra		(owner's signature)
(S	treet or P.O. Box)	$(\theta_{2k}) = \theta_{2k}$	
Chino Valley	Az	86323	
(City)	(State)	(Zip Code)	
B. Heck			E. Heck
(Owner's	s Name - Please Print)	an a	(Owner's Signature)
P. O. Box 4197			
(S	treet or P.O. Box)		
Chino Valley	Az	86323	
(City)	(State)	(Zip Code)	1
B. Timm			Bom i min
	s Name - Please Print)		(Owner's Signature)
P. O. Box 4197			
(S	treet or P.O. Box)		RE 9/22/08
Chino Valley	Az	86323	ENTERED IN COMPUTER
(City)	(State)	(Zip Code)	The second

(Continued of	on	page	2)
---------------	----	------	----

B. Albright		13,1	9/13		
(Owner's Name - Please Print)	(Owner's Signature)				
P. O. Box 4197	Chino Valley			Az	86323
(Street or P.O. Box)	on the set of the	(City)	and the second	(State)	(Zip Code)
	דים היה דיהיה				1977777
(Owner's Name - Please Print)	, TRE ALLAN 24 - Châtan		(Owner's Signatu	ıre)	racente and me l'alastation
(Street or P.O. Box)	d'i domi e cen	(City)	n still station na station at station	(State)	
		<u>los primer</u>	nen 20 <mark>18 i</mark> nternanden der Gescherensen der T	n standurit od oʻr Juoʻti	
	<u></u>	nda oʻrdhu	(0 1 6:	ancenolan -	<u>ann spann</u> a
(Owner's Name - Please Print)	an dhean ann a' Dhuga th	na cura A calcola	(Owner's Signati	ire)	
(Street or P.O. Box)		(City)		(State)	(Zip Code)
(Owner's Name - Please Print)			(Owner's Signatu	ire)	
(Street or P.O. Box)		(City)		(State)	(Zip Code)

Title 18 U.S.C. Section 1001 and Title 43 U.S.C. Section 1212 makes it a crime for any person knowingly and willfully to make to any department or agency of the United States any false, fictitious or fraudulent statements or representations as to any matter within its jurisdiction.

- 1. This certification is made under the provisions of §1744 of Title 43 and § 28-28k of Title 30 of the United States Code; and the regulations thereunder (43 CFR Part 3830).
- 2. The claimant(s) must fill in the dates in paragraph 1 for the beginning and ending of the assessment year for which this waiver is sought.
- 3. The claimant(s) must fill in the date in paragraph 2 for the beginning of the assessment year for which this waiver is sought.
- 4. All claim and site names and Bureau of Land Management (BLM) serial numbers must be listed for the mining claims, mill sites, and tunnel sites for which the waiver is sought.
- 5. All owners of the mining claims, mill sites, and tunnel sites and their addresses must be given.
- 6. This waiver form must be signed by all the claimants or their designated agent, in original form. If an agent is designated, a notarized designation of agent, signed by all of the claimants with proper address given, must be submitted with this waiver.
- 7. This form must be filed no later than September 1st for the upcoming assessment year in the BLM State Office where the mining claims or sites are recorded, or the waiver cannot be granted by the BLM. (Example: to obtain a waiver for the assessment year 2000, which begins at noon on September 1, 1999, you must qualify for and file for a waiver no later than September 1, 1999, in the proper BLM State Office).
- 8. For all mining claims which require assessment work, you must record an affidavit of labor on or before the December 30th immediately following the filing of this waiver. For all other mining claims or sites waived, you must record a notice of intent to hold on or before the December 30th immediately following the filing of this waiver.
- 9. Mill and tunnel sites may also be listed upon this waiver and be waived from payment of the maintenance fee. A notice of intent to hold for these sites is required to be filed by the December 30th following the filing of this waiver.



Form 3830-2 (January 2004)

UNITED STATES DEPARTMENT OF THE INTERIOR BUREAU OF LAND MANAGEMENT

MAINTENANCE FEE WAIVER CERTIFICATION

SEE INSTRUCTIONS ON REVERSE

1. This small miner waiver is filed for the assessment year beginning at noon on September 1, 2008. and ending at noon on September 1, 2009.

- 2. The undersigned and all related parties owned ten or fewer mining claims, mill, or tunnel sites located and maintained on Federal lands in the United
 - States of America on September 1, 2008.

The undersigned have performed the assessment work required by law for each mining claim listed prior to filing this waiver and understand that by 3. filing this form; an affidavit of assessment work must be recorded by the December 30th following the filing of this waiver.

FORM APPROVED OMB NO. 1004-0114

Expires: December 31, 2006

- 4. The undersigned understand that if the assessment work obligation has not yet come due under 30 U.S.C. 28 (for those claims in their first assessment year only); a notice of intent to hold reciting this condition **must** be recorded by the December 30th following the filing of this waiver.
- 5. The undersigned understand that mill and tunnel sites may also be listed upon this waiver and be waived from payment of the maintenance fee; and that a notice of intent to hold for these sites is required to be recorded by the December 30th immediately following the filing of this waiver.
- The undersigned understand and acknowledge that pursuant to 43 U.S.C. 1212 and 18 U.S.C. 1001; the filing or recording of a false, fictitious, or 6. fraudulent document with the Bureau of Land Management may result in a fine of up to \$250,000, a prison term not to exceed five years, or both.

7. The mining claims, mill or tunnel sites for which this waiver from payment of the maintenance fees is requested are:

CLAIM OR SITE NAME				BLM RECORDATION SERIAL NUMBER		
1. CRAZY 8-1-2-3-4				AMC 356825	(Transmin)	
2.	ende and the second			0	28	
3.		- 1 - 5- 1		0	~ >	
4.				2	NOV ARE	
5.				, D	2 PT	
6.	3			20		
7.				ZON	N T	
8.				A	N 10	
9.					10 1 11	
10.		an a			d fatter and	
The owner(s) (claimants) of th	e above mining claims a	nd sites are:	0	A.	A	
JAMES F. BURKE (Owner's	s Name - Please Print)		CRE	(Owner's Signatur		
P. O. Box 4197			((Owner's Signatur	()	
(Sti	reet or P.O. Box)					
Chino Valley	Airizona	86323				
(City)	(State)	(Zip Code)				
POP HECK Refer	- Henry			Wint.		
BOB HECK / DEFT (Owner's	s Name - Please Print)		100	(Owner's Signatur	e)	
P. O. Box 4197			CU	(Owner 5 Dignatur	()	
(Str	reet or P.O. Box)	anna a dharang mara kanta katan sa haga a ta da ang ag				
Chino Valley	Airizona	86323				
(City)	(State)	(Zip Code)				
	and the part sector of the sector		b			
BRYAN TIMM (Owner's	Name - Please Print)	an tanan karing sala sa sala karan sala ya kara karanga		ryn 1. 1 m	\sim	
	(rease i rint)			Owner's Signatur	e)	
_P. O. Box 4197 (Str	reet or P.O. Box)					
Chino Valley	Airizona	86323				
(City)	(State)	(Zip Code)	Provident States	Section and the	S. S. Margara Pathie	
(Continued on page 2)	(2 2)	(
			Construction for	STAN IN AN AN ANT	li rether line line li	
		. 10-	ALIVIET	CL IN UUNFU		
This wain	- :110	Ala sia	ighter)	11/24/08		
I NUS GALLE	Include	Sign	ance		sy Mise North V	
21nto for	Sharon Ma	eller. It	was			
file anor	do a decis	sion Itr 1	ochna issue	ED IN COMPU 11/24/08	/	
Therefore, "	the waiver	ACA86 W	as changed) to Accepted	(AC 483)	

	C 0	100 00	1
SHARON MULLER MUELLET	J.H.	muelli	e
(Owner's Name - Please Print)	(0%	vner's Signature)	
P. O. Box 4197	Chino Valley	Airizona	86323
(Street or P.O. Box)	(City)	(State)	(Zip Code)
(Owner's Name - Please Print)	(Ow	vner's Signature)	a llancaile geoderica
(Street or P.O. Box)	(City)	(State)	(Zip Code)
(Owner's Name - Please Print)	(Ow	mer's Signature)	e el acello 19-50 Jento
(Street or P.O. Box)	(City)	(State)	(Zip Code)
(Owner's Name - Please Print)	(Ow	mer's Signature)	
(Street or P.O. Box)	(City)	(State)	(Zip Code)
		(State)	(Zip Code)
 This certification is made under the provisions of § 1744 of Title 43 and § 28-28k of Title 30 of the United States Code; and the regulations thereunder (43 CFR Part 3830). The claimant(s) must fill in the dates in paragraph 1 for the beginning and ending of the assessment year for which this waiver is sought. The claimant(s) must fill in the date in paragraph 2 for the beginning of the assessment year for which this waiver is sought. All claim and site names and Bureau of Land Management (BLM) serial numbers must be listed for the mining claims, mill sites, and tunnel sites for which the waiver is sought. All owners of the mining claims, mill sites, and tunnel sites and their addresses must be given. This waiver form must be signed by all the claimants or their designated agent, in original form. If an agent is designated, a notarized designation of agent, signed by all of the claimants with proper address given, must be submitted with this waiver. 	 UCTIONS 7. This form must be filed n assessment year in the BLM recorded, or the waiver canno waiver for the assessment ye 1999, you must qualify for 1999, in the proper BLM State 8. For all mining claims which affidavit of labor on or befor filing of this waiver. For all record a notice of intent to h following the filing of this wai 9. Mill and tunnel sites may als payment of the maintenance required to be filed by the De HOURS STATEMENT 	State Office where the mini of the granted by the BLM. (ar 2000, which begins at n and file for a waiver no lat office). In require assessment work, we the December 30th immed other mining claims or sit old on or before the Decem iver.	ng claims or sites are Example: to obtain a soon on September 1, er than September 1, you must record an ediately following the es waived, you must ber 30th immediately r and be waived from hold for these sites is
The Privacy Act of 1974, as amended, and the regulation in 43 CFR 2.48(d) provide that you be furnished the following information in connection with the information required by this certification of waiver from rental fees. AUTHORITY: 30 U.S.C. 28-28k; 43 U.S.C. 1201, 1457, 1740, and 1744; and 43 CFR 3830. PRINCIPLE PURPOSE: This information is to be used to verify that the owner(s) (claimants) of a mining claim has complied with 30 U.S.C. 28f and is entitled to perform assessment work in lieu of paying the maintenance fee for the mining claims listed on this form. ROUTINE USE: (1)Adjudication of the claimant(s) certification of waiver from paying the maintenance fee otherwise required by 30 U.S.C. 28f. (2) Disclosure may be made to appropriate Federal agencies when location is made within the agency's geographic area of responsibility. (3) Information from the record and/or the record will be transferred to the appropriate Federal, State, or local agency, or a member of the public in response to a specific request for pertinent information. (4) Information may also be provided to the Department of Justice or in a proceeding before a court or adjudicative body; or to Federal, State, local or foreign agencies when needed for enforcement of civil or criminal codes or applicable regulations concerning title rights upon the public land.	The Paperwork Reduction Act of This information is being collected for a waiver from the payment of established in 30 U.S.C. 28f and t response to this request is requir benefit. BLM would like you to know that Federal agency-sponsored informat OMB control number. Public reporting burden for this hours) per response, including maintaining data, and completin regarding this burden estimate, Department of the Interior, Bur Information Collection Clearance St, N.W., Washington, D.C. 20240.	ed to allow the BLM to det f \$100 per mining claim or he implementing regulation ed in accordance with the s tyou do not have to respond ation collection unless it disp form is estimated to avera g time to review instruct ng and reviewing the form or any other aspect of th	ermine if you qualify site maintenance fee s at 43 CFR 3830. A statute to obtain your I to this, or any other, plays a currently valid age 8 minutes (0.133 ions, gathering and Direct comments is form to the US
EFFECT OF NOT PROVIDING INFORMATION: Disclosure of this information is required by 30 U.S.C. 28f and 43 CFR Part 3830 for those qualified claimants wishing to take the small miner waiver allowed. Failure to supply the information required in this form to support the claimants certification of waiver from payment of the otherwise required maintenance fees will result in the waiver being disallowed and the mining claims subject to forfeiture by BLM under 30 U.S.C. 28i.	jfi −f + f = - g = − + f = - g = − 3* +	HOENIX, ARIZ	MAZSTATE state rm 3830-2, page 2)
		0NA 22	FCE

11/20/08

Bryan Timm CRAZY 8-1-2-3-4 AMC 356825 Kod, Here is our Maintenance Fee Waiver Certification with all the correct owners signatures. Thank you for all your help! Please contact me if there are any further questions or information needed.

Thank you!

Bryan Timm P.O. Box 4197 Chino Valley, Az. 86323 928-899-6527

HOENIX, ARIZONA 008 NOV 21 P Ņ


		> STATES			
Form 3830-2		DF THE INTERIOR ND MANAGEMENT			OVED
(November 2007)			1/2	FORM APPR OMB NO. 100	
MAI	NTENANCE FEE	WAIVER CERTIFICATIO	NS	Expires: February	
	SEE INSTRUC	TIONS ON PAGE 2	P		(539
 The undersigned and all r United States of America The undersigned have perfiling this form; an affidax The undersigned understant assessment year only); a n The undersigned understant that a notice of intent to he The undersigned understant that a notice of intent to he The undersigned understant fraudulent document with 	elated parties owned to on September 1, 2006 formed the assessment work and that if the assessment otice of intent to hold and that mill and tunne old for these sites is re and and acknowledge to the Bureau of Land N	t work required by law for each target work required by the Decision target to be recorded by the Decision that be recorded by the Decision that the target that the target to be recorded by the Decision to the target to be recorded by the Decision that the target to the target that the target that the target target to the target	till, or tunnel sites located a ch mining claim listed priot cember 30th following the et come due under 30 U.S.6 be recorded by the December a this waiver and be waiver December 30th immediate 2 and 18 U.S.C. 1001; the ne of up to \$250,000, a pri f the maintenance fees is r	or to filing this waver and filing of this waiver. C. 28 (for those claims in the or 30th following the filing d from payment of the ma sly following the filing of the filing or recording of a faction ison term not to exceed five	I lands in the understand that by their first ng of this waiver. intenance fee; and this waiver. Ilse, fictitious, or ve years, or both.
. STO	ONS HIDDE I	HOIE	AMC 356822	2	
2.		- WF MARYA			
3.					
).					
3.					
).					
0.				^	
The owner(s) (claimants) of th J. F. Burke (Owner's P. O. Box 4197	e above mining claims LARKE Name - Please Print)	and sites are:	A	Dwner's Signature)	
(Str	eet or P.O. Box)				
Chino Valley	Az	86323			
(City)	(State)	(Zip Code)			
B. Albright			12 A11 0	2	••••••
(Owner's]	Name - Please Print)	and a second	((Owner's Signature)	
P. O. Box 4197					
(Str	eet or P.O. Box)				
Chino Valley	Az	86323			00
(City)	(State)	(Zip Code)		ž 2	Z
and the second second					NR NR
(Owner's]	Name - Please Print)		(0	Owner's Signature)	20 ZM
					T
(Stro	eet or P.O. Box)			A 7: A 7:	
(City)	(State)	(Zip Code)		D F 7	

(Continued	on	page	2)	

(Owner's Name - Please Print)	100		(Owner's Signa	ature)	
(Street or P.O. Box)		(City)	al factor	(State)	(Zip Code)
(Owner's Name - Please Print)	en con el	y sa nga taon a	(Owner's Signa	uture)	100 at 1211 1020 - 11
en al serie de la serie de Reference de la serie de la		the states in the			
(Street or P.O. Box)		(City)		(State)	(Zip Code)
(Owner's Name - Please Print)	<u>1120</u> - 17 20 - 1		(Owner's Signa	iture)	
(Street or P.O. Box)		(City)		(State)	(Zip Code)
(Owner's Name - Please Print)			(Owner's Signa	ture)	
(Street or P.O. Box)		(City)		(State)	(Zip Code)

Title 18 U.S.C. Section 1001 and Title 43 U.S.C. Section 1212 makes it a crime for any person knowingly and willfully to make to any department or agency of the United States any false, fictitious or fraudulent statements or representations as to any matter within its jurisdiction.

- This certification is made under the provisions of §1744 of Title 43 and § 28-28k of Title 30 of the United States Code; and the regulations thereunder (43 CFR Part 3830).
- 2. The claimant(s) must fill in the dates in paragraph 1 for the beginning and ending of the assessment year for which this waiver is sought.
- 3. The claimant(s) must fill in the date in paragraph 2 for the beginning of the assessment year for which this waiver is sought.
- 4. All claim and site names and Bureau of Land Management (BLM) serial numbers must be listed for the mining claims, mill sites, and tunnel sites for which the waiver is sought.
- 5. All owners of the mining claims, mill sites, and tunnel sites and their addresses must be given.
- 6. This waiver form must be signed by all the claimants or their designated agent, in original form. If an agent is designated, a notarized designation of agent, signed by all of the claimants with proper address given, must be submitted with this waiver.
- 7. This form must be filed no later than September 1st for the upcoming assessment year in the BLM State Office where the mining claims or sites are recorded, or the waiver cannot be granted by the BLM. (Example: to obtain a waiver for the assessment year 2000, which begins at noon on September 1, 1999, you must qualify for and file for a waiver no later than September 1, 1999, in the proper BLM State Office).
- 8. For all mining claims which require assessment work, you must record an affidavit of labor on or before the December 30th immediately following the filing of this waiver. For all other mining claims or sites waived, you must record a notice of intent to hold on or before the December 30th immediately following the filing of this waiver.
- 9. Mill and tunnel sites may also be listed upon this waiver and be waived from payment of the maintenance fee. A notice of intent to hold for these sites is required to be filed by the December 30th following the filing of this waiver.



When Recorded Return Document to:
P.O. Box 4197
Chino Valley 86323
Check here is this is a change of address.
Telephone: <u>928 636 4435</u>
E-mail address:

. .

AFFIDAVIT OF PERFORMANCE OF ANNUAL WORK			· ~)	
1. State of Arizona, County of <u>Yavapai</u> ss: 2. I (Name) <u>F. F. Burke</u> Bryan Timm 3. Reside at (Address) <u>P.O. Box 4197</u>	BLM Date Stamp		N F2 800 80	
City <u>Chino</u> <u>Valley</u> County <u>Yavapai</u> State <u>AZ</u> zip <u>86323</u> being duly sworn, depose and say that I am eighteen years of age, and that all of the facts set forth in this affidavit, sub U.S.C. 1001 pertaining to the filing of false, fictitious, or fraudulent stateme	ject to the	e provisior	is and pe	nalties of 18
correct according to the best of my knowledge, information and belief. 4. Owner's name and address (If not shown in Items 1-3 above).	· · ·			

5. That I am personally acquainted with the mining claim(s). The work and improvements were made by and at the expense of the owner(s) of said claim(s). Said contiguous group of claims, listed on this document, are situated in the

County, Arizona.							
Line No.	AMC NUMBER	CLAIM/SITE NAME	COUNTY RECORDER DATA (If available)	TWP	RNG	SEC	
1	356827	Lucky Kathy	BK2890 PG 053	13 N	2 W	32	
2	356822	Stons Hippe Hole	BK 3550 17 479	13N	2W	20/21 29/28	
3	356825	Crazy 8#1-2-3-4	BK3304 PG9410	13 N	zW	32/33	
4	356824	Golden Venture#1	BK3096 RG 774	125N	2W	26	
5	356826	The Twins	BK2890 RE051	12.5 N	2W	25/26	
6	356823	Stons Roost #182	BK 3429 PG 362	13 N	2W	20/29	

Hassayampa (optional) Mining District; Yavapai/Walker County, Arizona

Form: MCF108 Revised Jan. 2006 Page 1 of 2

3568

7

8

9

10

BLM Date Stamp		tion success of the device of the
 <u></u>		

6. That between the dates starting at 12 o'clock noon on September 1, 2002 and ending at 12 o'clock noon on September 1, 2002 at least 120 dollars worth of work and improvements were done and performed upon said claim(s) or upon one or more of a contiguous group of claims for the benefit of all, wholly or partly outside of a contiguous group of claims for the benefit of all, not including the location work.

7. That the following persons were employed to perform the work and improvements described herein:

Bucke Timm 8. That the work and improvements performed were: repair mprovements amation mineral C recl DV OL ON aim 9. Dated: Signature: SUBSCRIBED AND SWORN TO before me, a Notary Public, this day of angust 20 By: OFFICIAL SEAL JUDY A. CATHEY **Notary Public** Notary Public - State of Arizona YAVAPAI COUNTY My Commission Expires My Comm. Expires May 23, 2010 No. of Claims: x \$5 **Bureau of Land Management** Check No. Init **Arizona State Office** www.az.blm.gov Receipt No.: For BLM Use Only

Form: MCF108 Revised June 2005 Page 2 of 2

This form is available from the Arizona Department of Mines & Mineral Resources and may be reproduced.

8/25/2008

Lucky Kathy AMC 356827

_ **•**`

Stons Hidde Hole AMC 356822

Crazy 8 # 1-2-3-4 AMC 356825

Golden Venture # 1 AMC 356824

The Twins AMC 356826

Stons Roost # 1 & 2 AMC 356823

Please send a copy of the Luck Kathy, Stons Hidde Hole, Crazy 8 # 1-2-3-4, Golde Venture # 1, The Twins and Stons Roost # 1&2 Affidavit of Performance of annual Work with its new 2008 BLM stamp on it.

Thank you!

J. F. Burke P.O. Box 4197 Chino Valley, AZ. 86323 928 636 4435

		1.17
	~	
	11.	•
	د. ۲	-
. :	÷.	
	ć, j	1.4
-	S-3	2
	J	
:	~	
1.1.1		
	,	1 . t
		·
	-,	11

United States Department of the Interior
Bureau of Land Management
BUSINESS & SUPPORT SVCS DIV
ONE N CENTRAL AVE SUITE 800
PHOENIX, AZ 85004 -4427
Phone: (602) 417-9200

Receipt

No:

1774834

Transaction #: 1832592 Date of Transaction: 08/29/2008

· · · · ·

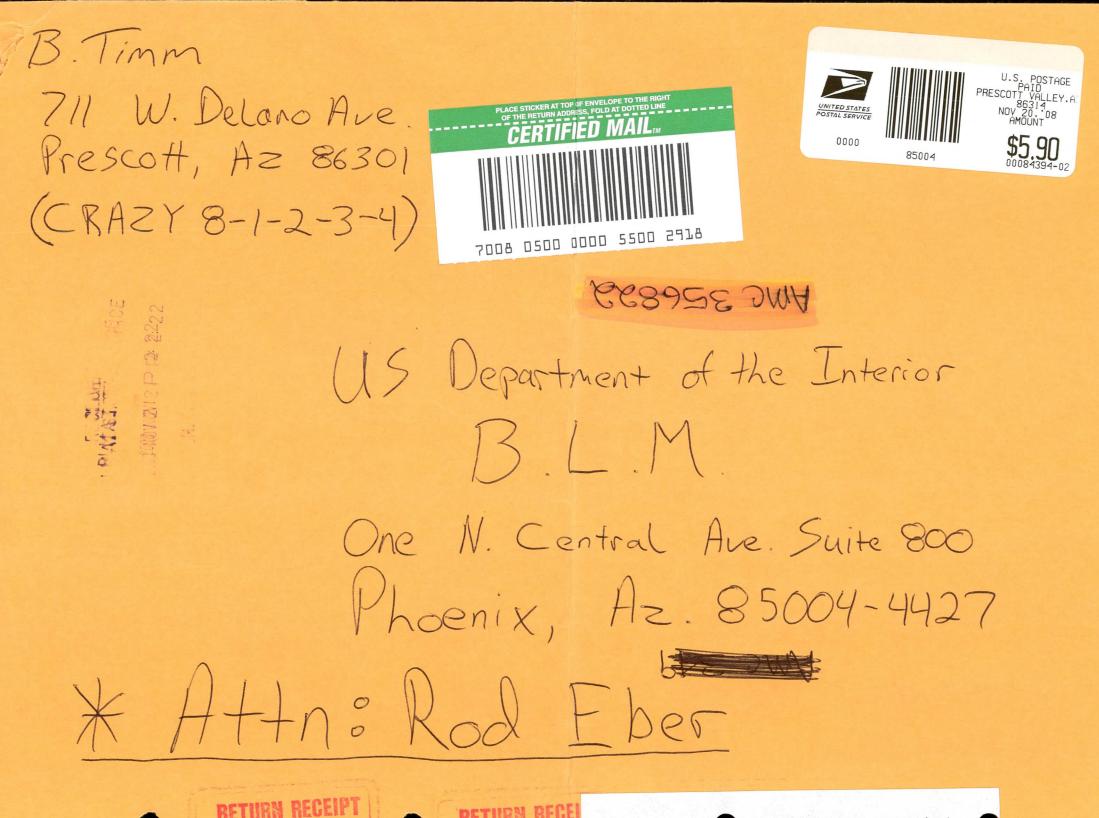
CUSTOMER: J.F BURKE PO BOX 4197 CHINO VALLEY,AZ 86323


LINE #	QTY	DESCRIPTION	REMARKS	UNIT PRICE	TOTAL
1	1.00	LOCATABLE MINERALS / MINING CLAIMS-NOT NEW-UNADJUD,ONE AUTH NO. ONLY / MINING CLAIM MONEY RECEIVED (455) CASES: AMC356827/\$60.00	MAINT 2009	- n/a -	60.00
			ТОТА	L:	\$60.00

		PAYMENT INFORMAT	TION	
1	AMOUNT:	\$60.00	POSTMARKED:	8/25/08 0:00
	TYPE:	CHECK	RECEIVED:	08/27/2008
	CHECK NO:	1479		
		TIMM, BRYAN T 711 DELANO AVE PRESCOTT AZ 86301		

REMARKS	

This receipt was generated by the automated BLM Collections and Billing System and is a paper representation of a portion of the official electronic record contained therein.





When Recorded Return Document to:

J. F. BURKE

P.O. 97 CHINO VALLEY AZ. 86323

Check here is this is a change of address. Telephone: <u>928-636-4435</u>

E-mail address:

00 AFFIDAVIT OF PERFORMANCE OF ANNUAL WORK PHOENIX, ARIZONA K AUG 1. State of Arizona, County of YAVAPAI SS: BLM Date 2. I (Name) J.F. BURKE N Stamp P.O. 97 3. Reside at (Address) D OFF ç City CHINO VALLEY County YAVAPAI E State AZXZin86323

State <u>AZXZip86323</u> being duly sworn, depose and say that I am a citizen of the United States, more than eighteen years of age, and that all of the facts set forth in this affidavit, subject to the provisions and penalties of 18 U.S.C. 1001 pertaining to the filing of false, fictitious, or fraudulent statements with the United States, are true and correct according to the best of my knowledge, information and belief. 4. Owner's name and address (If not shown in Items 1-3 above).

5. That I am personally acquainted with the mining claim(s). The work and improvements were made by and at the expense of the owner(s) of said claim(s). Said contiguous group of claims, listed on this document, are situated in the

HASSAYAMPA (optional) Mining District; YAVAPAI /* WALKER County, Arizona.


Line No.	AMC NUMBER	CLAIM/SITE NAME	COUNTY RECORDER DATA (If available)	TWP	RNG	SEC
1	356827	LUCKY KATHY	BK2890 PG 053	13N	2W	32
2	356822	STONS HIDDE HOLE	BK 3550 PG 479	13N	2W	20/21 29/28
3	356825	Crazy8#1-2-3-4	BK 3304 PG 9&10	13N	2W	32/33
4	356824	GOLDEN VENTURE#1	BK 3096 PG 774	12.5N	2W	26
5 *	356826	THE TWINS	BK2890 PG 051	12.5	2W	25/26
6	356823	STONS ROOST #1& 2	BK 3429 PG 362	13N	2W	20/29

Form: MCF108 Revised Jan. 2006 Page 1 of 2

RE 9/7/07

AMC, 35682.2

Acknowledged before nue on 8-15-07 By James F. Burke Males and loc Lonald



AFFIDAVIT OF PERFORMANCE OF ANNUAL WORK - page 2

f of Peri	FORMANCE OF ANNUAL W	DRK – page 2		RE BUF LAND M	CEIVED REAU OF ANAGEMENT
				2007 SEP	11 P 12: 5L
			BLM Date Stamp	ARI STATE PHOENIX	IZONA OFFICE , ARIZONA

6. That between the dates starting at 12 o'clock noon on September 1, $20 \le 4$ and ending at 12 o'clock noon on September 1, $20 \le 4$ at least $22 \le 4$ and ending at 12 o'clock noon on upon said claim(s) or upon one or more of a contiguous group of claims for the benefit of all, wholly or partly outside of a contiguous group of claims for the benefit of all, not including the location work.

7. That the following persons were employed to perform the work and improvements described herein:

J. F. Burke & B. Timm

8. That the work and improvements performed were: Road improvements, mineral exploration,

claim reclamation

7

8

9

10

V Public this 15	1 1 -
v Public this 15	1 1 -
	_ day of Higust 20 07
thatel	OFFICIAL SEAL ANDREA MacDONALD NOTARY PUBLIC - State of Arizona YAVAPAI COUNTY
/	My Comm. Expires May 7, 2011
No. of Claims: Check No.: Receipt No.:	x \$10 = Init
For BLM Use Only	Form: MCF108
	Check No.: Receipt No.:

Revised Jan. 2006 Page 2 of 2

This form is available from the Arizona Department of Mines & Mineral Resources and may be reproduced.

9.1= Banke P.O. Box 97 PHOEMIX \$7 850 IN SEP OF FR SIL Chino Vally AZ, RECEIVED 863 200 BUREAU OF 863 200 BANAGEMENT 2007 SEP 1 1 P 12: 54 MARIZON I AZ State office ONE month Central aux. Suite 800 Phoenix #2. 85004-4427

United States Department of the Interior Bureau of Land Management BUSINESS & SUPPORT SVCS DIV ONE N CENTRAL AVE SUITE 800 PHOENIX, AZ 85004 -4427 Phone: (602) 417-9200

Receipt

No:

1555084

Transaction #: 1606673 **Date of Transaction:** 08/28/2007

CUSTOMER:	J.F. BURKE
	P.O. BOX 97
	CHINO VALLEY, AZ 86323

LINE #	QTY	DESCRIPTION	REMARKS	UNIT PRICE	TOTAL
1	1.00		POL/WAIVER (6)	- n/a -	60.00
			ТОТА	L:	\$60.00

	PAYMENT INFORMATION						
1	AMOUNT:	\$60.00	POSTMARKED:	8/23/07 0:00			
	TYPE:	CHECK	RECEIVED:	08/27/2007			
	CHECK NO:	8774					
		BURKE, JAMES P.O. BOX 97 CHINO VALLEY AZ 86323					

REMARKS	

This receipt was generated by the automated BLM Collections and Billing System and is a paper representation of a portion of the official electronic record contained therein.

FORM APPROVED OMB NO. 1004-0114

My Comm. Expires May 7, 2011

Expires: November 30, 2003

MAINTENANCE FEE WAIVER CERTIFICATION SEE INSTRUCTIONS ON REVERSE

UNITED STATES DEPARTMENT OF THE INTERIOR BUREAU OF LAND MANAGEMENT

s a located and the second second

Form 3830-2 (February 2003)

1. This small miner waiver is filed for the assessment year beginning at noon on September 1, 2007 and ending at noon on September 1, 2008

2. The undersigned and all related parties owned ten or fewer mining claims, mill, or tunnel sites located and maintained on Federal lands in the United States of America on September 1, 2007

3. The undersigned have performed the assessment work required by law for each mining claim listed prior to filing this waiver and understand that by filing this form; an affidavit of assessment work must be recorded by the December 30th following the filing of this waiver.

4. The undersigned understand that if the assessment work obligation has not yet come due under 30 U.S.C. 28 (for those claims in their first assessment year only); a notice of intent to hold reciting this condition must be recorded by the December 30th following the filing of this waiver.

5. The undersigned understand that mill and tunnel sites may also be listed upon this waiver and be waived from payment of the maintenance fee; and that a notice of intent to hold for these sites is required to be recorded by the December 30th immediately following the filing of this waiver.

6. The undersigned understand and acknowledge that pursuant to 43 U.S.C. 1212 and 18 U.S.C. 1001; the filing or recording of a false, fictitious, or fraudulent document with the Bureau of Land Management may result in a fine of up to \$250,000, a prison term not to exceed five years, or both.

7. The mining claims, mill or tunnel sites for which this waiver from payment of the maintenance fees is requested are:

	CLAIM OR SITE NAME			BLM RECORDATION	N SERIAL NU	MBER
1. Stons Hidde Hole				AMC# 356822	· · · ·	
2.	a an an infrastructura an					
3.						
4.						8
5.	in a second s			2		
6.	a distance and a sum any solid state a sum of the second second second second second second second second second					DI
7.					< 2	S
8.				1		AI
9.				T T		-
10.					2 Q Q	- T
The owner(s) (claimants) of th	e above mining claims	and sites are:	C			CE
J.F. BURKE						
(Owner	s Name - Please Print)	anan ina ina manana ana ana ana ana ana ana ana an	-1	(Owner's Signature)		
P.O. 97			4			
(St	reet or P.O. Box)					
Chino Valley	Az.	86323				
(City)	(State)	(Zip Code)		\wedge		
				21110		
B. Albright				(Owner's Signature)		
	s Name - Please Print)			(Owner's Signature)		
P.O. 97						
(St	reet or P.O. Box)					
Chino Valley	Az.	86323			-	
(City)	(State)	(Zip Code)				
- 3						
(Owner's	Name - Please Print)		21	(Owner's Signature)		~
			Helend	alected bet	Dre ne	0
(Sti	reet or P.O. Box)		8-15-0	Fby V.F.	Burke	2
(City)	(State)	(Zip Code)	1	A D	11.	
(Continued on reverse)			(Malin	allact ma	10	
			Cher a	and the wind		
	F	RE 817/07	Г	OFFICIAL SE ANDREA MacD	AL	
	CATEDER		UTTED /	ANDREA MacD	ONALD	
	المسية الرسية الأالا لالمسلة			NOTARY PUBLIC - Stat YAVAPAI COU	NTY	

(Owner's Name - Please Print)	(0)	wner's Signature)	00000
	(0:+-)	(64-4-)	86323
(Street or P.O. Box)	(City)	(State)	(Zip Co
(Owner's Name - Please Print)	(0)	wner's Signature)	
(Street or P.O. Box)	(City)	(State)	(Zip Co
	(0.5)		
(Owner's Name - Please Print)	(0)	wner's Signature)	
(Street or P.O. Box)	(City)	(State)	(Zip Co
(Owner's Name - Please Print)	(0)	wner's Signature)	
(Owner's Name - Y lease I link)	(0		
(Street or P.O. Box)	(City)	(State)	(Zip Co
 The claimant(s) must fill in the dates in paragraph 1 for the beginning and ending of the assessment year for which this waiver is sought. The claimant(s) must fill in the date in paragraph 2 for the beginning of the assessment year for which this waiver is sought. All claim and site names and Bureau of Land Management (BLM) serial numbers must be listed for the mining claims, mill sites, and tunnel sites for which the waiver is sought. 	waiver for the assessment y 1999, you must qualify for 1999 in the proper BLM Stat 8. For all mining claims whice affidavit of labor on or befor filing of this waiver. For al record a notice of intent to h following the filing of this w.	and file for a waiver no l e Office). h require assessment work re the December 30th ima II other mining claims or a sold on or before the Dece	ater than Septer k, you must re- nediately follow sites waived, yo
The Privacy Act of 1974 and the regulations in 43 CFR 2.48(d) provide that you be furnished the following information in connection with the information required by	 Mill and tunnel sites may all payment of the maintenance required to be filed by the De HOURS STATEMENT The Paperwork Reduction Act of This information is being collect 	so be listed upon this waiv fee. A notice of intent to comber 30th following the 1995 requires us to inform ted to allow the BLM to d	o hold for these filing of this wa you that: etermine if you
addresses must be given. 6. This waiver form must be signed by all the claimants or their designated agent, in original form. If an agent is designated, a notarized designation of agent, signed by all of the claimants with proper address given, must be submitted with this waiver. NOTICE/BURDEN I The Privacy Act of 1974 and the regulations in 43 CFR 2.48(d) provide that you be	 9. Mill and tunnel sites may all payment of the maintenance required to be filed by the De HOURS STATEMENT The Paperwork Reduction Act of 	so be listed upon this waiv fee. A notice of intent to eccmber 30th following the 1995 requires us to inform ted to allow the BLM to d of \$100 per mining claim d the implementing resultation	o hold for these filing of this wa you that: etermine if you or site maintena ma at 43 CFR 3
addresses must be given. 6. This waiver form must be signed by all the claimants or their designated agent, in original form. If an agent is designated, a notarized designation of agent, signed by all of the claimants with proper address given, must be submitted with this waiver. NOTICE/BURDEN The Privacy Act of 1974 and the regulations in 43 CFR 2.48(d) provide that you be furnished the following information in connection with the information required by this certification of waiver from rental fees. AUTHORITY: 30 U.S.C. 28-28k; 43 U.S.C. 1201, 1457, 1740, and 1744; and 43	 Mill and tunnel sites may all payment of the maintenance required to be filed by the De HOURS STATEMENT The Paperwork Reduction Act of This information is being collect for a waiver from the payment of established in 30 U.S.C. 28f and response to this request is requir benefit. BLM would like you to know that Federal agency-sponsored inform OMB control number. 	so be listed upon this waiv fee. A notice of intent to comber 30th following the 1995 requires us to inform ted to allow the BLM to d of \$100 per mining claim the implementing regulation red in accordance with the at you do not have to respon ation collection unless it di	o hold for this wa filing of this wa you that: etermine if you or site maintens ons at 43 CFR 3 e statute to obta and to this, or an isplays a current
addresses must be given. 6. This waiver form must be signed by all the claimants or their designated agent, in original form. If an agent is designated, a notarized designation of agent, signed by all of the claimants with proper address given, must be submitted with this waiver. NOTICE/BURDENI The Privacy Act of 1974 and the regulations in 43 CFR 2.48(d) provide that you be furnished the following information in connection with the information required by this certification of waiver from rental fees. AUTHORITY: 30 U.S.C. 28-28k; 43 U.S.C. 1201, 1457, 1740, and 1744; and 43 CFR 3830. PRINCIPLE PURPOSE: This information is to be used to verify that the owner(s) (claimants) of a mining claim has complied with 30 U.S.C. 28f and is entitled to perform assessment work in lieu of paying the maintenance fee for the mining claims listed on this form. ROUTINE USE: (1) Adjudication of the claimant(s) certification of waiver from paying the maintenance fee otherwise required by 30 U.S.C. 28f. (2) Disclosure may be made to appropriate Federal agencies when location is made within the agency's geographic area of responsibility. (3) Information from the record and/or the record will be transferred to the appropriate Federal, State, or local agency, or a member of the public in response to a specific request for pertinent information. (4) Information may also be provided to the Department of Justice or in a supreceding before a court or adjudicative body: or to Federal, State, local or in a supressite federal, State, or local agency, or a member of the public in response to a specific request for pertinent information.	 Mill and tunnel sites may all payment of the maintenance required to be filed by the De HOURS STATEMENT The Paperwork Reduction Act of This information is being collect for a waiver from the payment of established in 30 U.S.C. 28f and response to this request is require benefit. BLM would like you to know that Federal agency-sponsored inform 	so be listed upon this waive fee. A notice of intent to comber 30th following the 1995 requires us to inform ted to allow the BLM to d of \$100 per mining claim d of \$100 per mining claim d the implementing regulation read in accordance with the at you do not have to respo- ation collection unless it di form is estimated to aver g time to review instru- ng and reviewing the for or any other aspect of 1	you that: etermine if you or site maintena ons at 43 CFR 3 o statute to obta and to this, or an isplays a current erage 8 minutes actions, gatheri rm. Direct co this form, to t t. (1004-0114)
addresses must be given. 6. This waiver form must be signed by all the claimants or their designated agent, in original form. If an agent is designated, a notarized designation of agent, signed by all of the claimants with proper address given, must be submitted with this waiver. NOTICE/BURDEN The Privacy Act of 1974 and the regulations in 43 CFR 2.48(d) provide that you be furnished the following information in connection with the information required by this certification of waiver from rental fees. AUTHORITY: 30 U.S.C. 28-28k; 43 U.S.C. 1201, 1457, 1740, and 1744; and 43 CFR 3830. PRINCIPLE PURPOSE: This information is to be used to verify that the owner(s) (claimants) of a mining claim has complied with 30 U.S.C. 28f and is entitled to perform assessment work in lieu of paying the maintenance fee for the mining claims listed on this form. ROUTINE USE: (1) Adjudication of the claimant(s) certification of waiver from paying the maintenance fee otherwise required by 30 U.S.C. 28f. (2) Disclosure may be made to appropriate Federal agencies when location is made within the agency's prographics area of responsibility. (3) Information from the record and/or the record will be transferred to the appropriate Federal, State, or local agency, or a member of the public in response to a specific request for pertinent information.	 Mill and tunnel sites may all payment of the maintenance required to be filed by the Detection HOURS STATEMENT The Paperwork Reduction Act of This information is being collect for a waiver from the payment of established in 30 U.S.C. 287 and response to this request is require benefit. BLM would like you to know that Federal agency-sponsored inform OMB control number. Public reporting burden for this hours) per response, including maintaining data, and complete regarding this burden estimate, Department of the Interior, Bu Information Collection Clearance N.W., Washington, D.C. 20240. 	so be listed upon this waive fee. A notice of intent to comber 30th following the 1995 requires us to inform ted to allow the BLM to d of \$100 per mining claim d of \$100 per mining claim d the implementing regulation read in accordance with the at you do not have to respo- ation collection unless it di form is estimated to aver g time to review instru- ng and reviewing the for or any other aspect of 1	you that: etermine if you or site maintena ons at 43 CFR 3 o statute to obta and to this, or an isplays a current erage 8 minutes actions, gatheri rm. Direct co this form, to t t. (1004-0114)
addresses must be given. 6. This waiver form must be signed by all the claimants or their designated agent, in original form. If an agent is designated, a notarized designation of agent, signed by all of the claimants with proper address given, must be submitted with this waiver. NOTICE/BURDEN 1 The Privacy Act of 1974 and the regulations in 43 CFR 2.48(d) provide that you be furnished the following information in connection with the information required by this certification of waiver from rental fees. AUTHORITY: 30 U.S.C. 28-28k; 43 U.S.C. 1201, 1457, 1740, and 1744; and 43 CFR 3830. PRINCIPLE PURPOSE: This information is to be used to verify that the owner(a) (claimants) of a mining claim has complied with 30 U.S.C. 28f and is entitled to perform assessment work in lieu of paying the maintenance fee for the mining claims listed on this form. ROUTINE USE: (1) Adjudication of the claimant(a) certification of waiver from paying the maintenance fee otherwise required by 30 U.S.C. 28f. (2) Disclosure may be masheramed redown by 30 U.S.C. 28f. (2) Disclosure may be maintenance fee otherwise required by 30 U.S.C. 28f. (2) Disclosure fragency's geographic area of responsibility. (3) Information from the record and/or the record will be transferred to the appropriate Federal, State, or local agency, or a member of the public in response to a specific request for pertinent information. (4) Information may also be provided to the Department of Justice or in a proceeding before a court or adjudicative body; or to Federal, State, local or foreign agencies when needed for enforcement of civil or criminal codes or	 Mill and tunnel sites may all payment of the maintenance required to be filed by the Detection HOURS STATEMENT The Paperwork Reduction Act of This information is being collect for a waiver from the payment of established in 30 U.S.C. 287 and response to this request is require benefit. BLM would like you to know that Federal agency-sponsored inform OMB control number. Public reporting burden for this hours) per response, including maintaining data, and completive regarding this burden estimate, Department of the Interior, Bu Information Collection Clearance N.W., Washington, D.C. 20240. 	so be listed upon this waiv fee. A notice of intent to scember 30th following the 1995 requires us to inform ted to allow the BLM to d of \$100 per mining claim the implementing regulation red in accordance with the at you do not have to respon ation collection unless it di form is estimated to aver g time to review instru- ng and reviewing the for or any other aspect of treau of Land Management Officer (WO-630), Mail S	you that: etermine if you or site maintena ons at 43 CFR 3 o statute to obta and to this, or an isplays a current erage 8 minutes actions, gatheri rm. Direct co this form, to t t. (1004-0114)

is the

.

Form 3830-2 (February 2003) UNITED STATES DEPARTMENT OF THE INTERIOR BUREAU OF LAND MANAGEMENT FORM APPROVED OMB NO. 1004-0114 MAINTENANCE FEE WAIVER CERTIFICATION Expires: November 30, 2003 SEE INSTRUCTIONS ON REVERSE tmc 6822

1. This small miner waiver is filed for the assessment year beginning at noon on September 1, 07 and ending at noon on September 1, 08.

2. The undersigned and all related parties owned ten or fewer mining claims, mill, or tunnel sites located and maintained on Federal lands in the United States of America on September 1, 07.

3. The undersigned have performed the assessment work required by law for each mining claim listed prior to filing this waiver and understand that by filing this form; an affidavit of assessment work must be recorded by the December 30th following the filing of this waiver.

4. The undersigned understand that if the assessment work obligation has not yet come due under 30 U.S.C. 28 (for those claims in their first assessment year only); a notice of intent to hold reciting this condition must be recorded by the December 30th following the filing of this waiver.

5. The undersigned understand that mill and tunnel sites may also be listed upon this waiver and be waived from payment of the maintenance fee; and that a notice of intent to hold for these sites is required to be recorded by the December 30th immediately following the filing of this waiver.

6. The undersigned understand and acknowledge that pursuant to 43 U.S.C. 1212 and 18 U.S.C. 1001; the filing or recording of a false, fictitious, or fraudulent document with the Bureau of Land Management may result in a fine of up to \$250,000, a prison term not to exceed five years, or both.

7. The mining claims, mill or tunnel sites for which this waiver from payment of the maintenance fees is requested are:

Liveon sectors a second second second

	CLAIM OR SITE NAME			BLM RECORDATION SERIAL NUMBE		
1. THE TWINS				AMC# 3568	26	
2.	an a sha an					
3.	an a					
4.					21	B.L
5.		and a second			PH PH	X
6.					AUG	AZ
7.					XN	SE
8.	e ang dan sek mang ang ang ang ang ang ang ang ang ang				AR	ATE
9.					ARIZONA	0
10.			/	DO	N CO	- H
The owner(s) (claimants) of the	above mining claims	and sites are:	$\overline{\bigcirc}$	*	5	Ē
J. F. BURKE				the		
(Owner's	Name - Please Print)	and a second second second second second		(Owner's Signatu	urc)	
P.O.97	et or P.O. Box)		12			
CHINO VALLEY	AZ.	86323				
(City)	(State)	(Zip Code)				
		*****************	2		•	
B. TIMM			Bryc	~ · / · / -	~	
	Name - Please Print)		1-0	(Owner's Signate	ire)	
P.O.97						
	et or P.O. Box) AZ.	00000				
CHINO VALLEY (City)	(State)	86323 (Zip Code)				
(0.13)	(5440)					
(Owner's	Name - Please Print)		1	(Owner's Signate	ure)	
(Stre	et or P.O. Box)					
			Ani	1 1 0	1 -	
(City)	(State)	(Zip Code)	HCKNei	stedged b	Leterer	re Or
(Continued on reverse)			915-0	of br s	Lefere I	erlio
			n'	111	00	1 me
			1 Marthan	all lood to	nalel	
			alle	enteren	and the	
		hay by march				SEAL
	RE	9/7/07		AN AN	OFFICIAL S	DONALD
		', '		I NOT	ARY PUBLIC - St	ate of Arizona

YAVAPAI COUNTY My Comm. Expires May 7, 2011

				1
	(Owner's Name - Please Print)	((Owner's Signature)	
	(Street or P.O. Box)	(City)	(State)	86323 (Zip Co
<u>- 11-</u> 	(Owner's Name - Please Print)	((Owner's Signature)	
ننجر	(Street or P.O. Box)	(City)	(State)	(Zip Co
<u></u>	(Owner's Name - Please Print)	(0	Owner's Signature)	
	(Street or P.O. Box)	(City)	(State)	(Zip C
	(Owner's Name - Please Print)	(1	Owner's Signature)	
		(614-x)	(04-4-)	(7:= 0
	(Street or P.O. Box)	(City)	(State)	(Zip C
	INSTR	UCTIONS		
2	This certification is made under the provisions of § 1744 of Title 43 and § 28- 28k of Title 30 of the United States Code; and the regulations thereunder (43 CFR Part 3830).	recorded, or the waiver can	A State Office where the min not be granted by the BLM. year 2000, which begins at	ning claims or (Example: to noon on Septe
	The claimant(s) must fill in the dates in paragraph 1 for the beginning and ending of the assessment year for which this waiver is sought.	1999, you must qualify fo 1999 in the proper BLM St	r and file for a waiver no late Office).	ater than Septe
3. 7		1999, you must qualify fo 1999 in the proper BLM St	ate Office). ich require assessment work	. vou must re
3. 7 4. /	ending of the assessment year for which this waiver is sought. The claimant(a) must fill in the date in paragraph 2 for the beginning of the	1999, you must qualify fo 1999 in the proper BLM St 8. For all mining claims whi affidavit of labor on or bed filing of this waiver. For record a notice of intent to	ate Office). ich require assessment work fore the December 30th inn all other mining claims or a hold on or before the Dece	k, you must re nediately followites warved, you
3. 7 4. 4 5. 4	ending of the assessment year for which this waiver is sought. The claimant(s) must fill in the date in paragraph 2 for the beginning of the assessment year for which this waiver is sought. All claim and site names and Bureau of Land Management (BLM) scrial numbers must be listed for the mining claims, mill sites, and tunnel sites for which the vaiver is sought. All owners of the mining claims, mill sites, and tunnel sites and their addresses must be given.	1999, you must qualify fo 1999 in the proper BLM St 8. For all mining claims whi affidavit of labor on or bei filing of this waiver. For record a notice of intent to following the filing of this y	ate Office). ich require assessment work fore the December 30th imn all other mining claims or a hold on or before the Dece waiver.	k, you must re nediately follow intes warved, yo mber 30th imm
3. 7 4. 4 5. 4 6. 1	ending of the assessment year for which this waiver is sought. The claimant(s) must fill in the date in paragraph 2 for the beginning of the assessment year for which this waiver is sought. All claim and site names and Bureau of Land Management (BLM) serial numbers must be listed for the mining claims, mill sites, and tunnel sites for which the waiver is sought. All owners of the mining claims, mill sites, and tunnel sites and their	 1999, you must qualify for 1999 in the proper BLM Statistical States of the proper BLM States of the second states of the	ate Office). ich require assessment work fore the December 30th imn all other mining claims or a hold on or before the Dece waiver.	k, you must re nediately follov nites waived, y mber 30th imm ver and be waiv hold for these
3. 7 4. 4 5. 4 6. 1	ending of the assessment year for which this waiver is sought. The claimant(s) must fill in the date in paragraph 2 for the beginning of the assessment year for which this waiver is sought. All claim and site names and Bureau of Land Management (BLM) serial numbers must be listed for the mining claims, mill sites, and tunnel sites for which the waiver is sought. All owners of the mining claims, mill sites, and tunnel sites and their addresses must be given. This waiver form must be signed by all the claimants or their designated agent, in original form. If an agent is designated, a notarized designation of agent, signed by all of the claimants with proper address given, must be submitted with this waiver.	 1999, you must qualify for 1999 in the proper BLM Statistical States of the proper BLM States of the second states of the	ate Office). ich require assessment work fore the December 30th imn all other mining claims or a hold on or before the Dece wäiver. also be listed upon this waiv ce fee. A notice of intent to	k, you must re nediately follov nites waived, y mber 30th imm ver and be waiv hold for these
3. 7 4. 2 5. 4 6. 7 4 8 7 7 8 7 7 8 7 7 8 7 8 7 8 7 8 7 8	ending of the assessment year for which this waiver is sought. The claimant(s) must fill in the date in paragraph 2 for the beginning of the assessment year for which this waiver is sought. All claim and site names and Bureau of Land Management (BLM) serial numbers must be listed for the mining claims, mill sites, and tunnel sites for which the waiver is sought. All owners of the mining claims, mill sites, and tunnel sites and their addresses must be given. This waiver form must be signed by all the claimants or their designated agent, in original form. If an agent is designated, a notarized designation of agent, signed by all of the claimants with proper address given, must be submitted with this waiver.	1999, you must qualify fo 1999 in the proper BLM St 8. For all mining claims whi affidavit of labor on or bee filing of this waiver. For record a notice of intent to following the filing of this y 9. Mill and tunnel sites may payment of the maintenane required to be filed by the I HOURS STATEMENT The Paperwork Reduction Act of This information is being colle for a waiver from the payment established in 30 U.S.C. 286 an	ate Office). ich require assessment work fore the December 30th imm all other mining claims or a hold on or before the Decen waiver. also be listed upon this waiv ce fee. A notice of intent to December 30th following the of 1995 requires us to inform cted to allow the BLM to di of \$100 per mining claim of the immenting resultation	k, you must re nediately follow sites waived, yy mber 30th imm ver and be waive hold for these filing of this waive you that: etermine if you or site mainten sa at 43 CFR 3
3. 1 4. 4 5. 4 6. 1 4 7 7 The I forming this c AUT CFR	ending of the assessment year for which this waiver is sought. The claimant(a) must fill in the date in paragraph 2 for the beginning of the assessment year for which this waiver is sought. All claim and site names and Bureau of Land Management (BLM) scrial numbers must be listed for the mining claims, mill sites, and tunnel sites for which the waiver is sought. All owners of the mining claims, mill sites, and tunnel sites and their addresses must be given. This waiver form must be signed by all the claimants or their designated agent, in original form. If an agent is designated, a notarized designation of agent, signed by all of the claimants with proper address given, must be submitted with this waiver. NOTICE/BURDEN I Privacy Act of 1974 and the regulations in 43 CFR 2.48(d) provide that you be shed the following information in connection with the information required by sertification of waiver from rental fees. HORITY: 30 U.S.C. 28-28k; 43 U.S.C. 1201, 1457, 1740, and 1744; and 43 3830.	1999, you must qualify fo 1999 in the proper BLM St 8. For all mining claims whi affidavit of labor on or bee filing of this waiver. For record a notice of intent to following the filing of this v 9. Mill and tunnel sites may a payment of the maintename required to be filed by the I HOURS STATEMENT The Paperwork Reduction Act of This information is being colle for a waiver from the payment established in 30 U.S.C. 28f am response to this request is required benefit.	ate Office). ich require assessment work fore the December 30th imm all other mining claims or a hold on or before the Decen waiver. also be listed upon this waiv ce fee. A notice of intent to December 30th following the of 1995 requires us to inform cted to allow the BLM to di of \$100 per mining claim d the implementing regulatio aired in accordance with the	k, you must re nediately folloo nites waived, you mber 30th imm yer and be waive hold for thase filing of this way you that: etermine if you or site mainten must at 3 CFR 2 o statute to obta
3. 7 4. 4 5. 4 6. 7 7 7 7 7 7 7 7 7 7 7 7 7 7 7 7 7 7 7	ending of the assessment year for which this waiver is sought. The claimant(s) must fill in the date in paragraph 2 for the beginning of the assessment year for which this waiver is sought. All claim and site names and Bureau of Land Management (BLM) scrial numbers must be listed for the mining claims, mill sites, and tunnel sites for which the waiver is sought. All owners of the mining claims, mill sites, and tunnel sites and their addresses must be given. This waiver form must be signed by all the claimants or their designated agent, in original form. If an agent is designated, a notarized designation of agent, signed by all of the claimants with proper address given, must be submitted with this waiver. NOTICE/BURDEN 1 Privacy Act of 1974 and the regulations in 43 CFR 2.48(d) provide that you be shed the following information in connection with the information required by sertification of waiver from rental fees. HORITY: 30 U.S.C. 28-28K; 43 U.S.C. 1201, 1457, 1740, and 1744; and 43	 1999, you must qualify for 1999 in the proper BLM St. 8. For all mining claims whi affidavit of labor on or beer filing of this waiver. For record a notice of intent to following the filing of this you have a set of the maintenance of the maintenance of the maintenance of the maintenance of the set o	ate Office). ich require assessment work fore the December 30th imm all other mining claims or a hold on or before the Decen waiver. also be listed upon this waive ce fee. A notice of intent to December 30th following the of 1995 requires us to inform cted to allow the BLM to di of \$100 per mining claim of d the implementing regulation intend in accordance with the hat you do not have to respon- mation collection unless it di	k, you must re nediately follow intes waived, yy mber 30th imm ver and be waive hold for these filing of this way you that: etermine if you or aite mainten- ms at 43 CFR 2 e statute to obtain nd to this, or an aplays a current
3. 7 4. 4 5. 4 5. 4 5. 4 5. 4 6. 7 4 6. 7 4 4 8 7 7 7 7 8 7 8 7 8 7 8 7 8 7 8 7	ending of the assessment year for which this waiver is sought. The claimant(s) must fill in the date in paragraph 2 for the beginning of the assessment year for which this waiver is sought. All claim and site names and Bureau of Land Management (BLM) scrial numbers must be listed for the mining claims, mill sites, and tunnel sites for which the waiver is sought. All owners of the mining claims, mill sites, and tunnel sites and their addresses must be given. This waiver form must be signed by all the claimants or their designated sgent, signed by all of the claimants with proper address given, must be submitted with this waiver. NOTICE/BURDEN 1 Privacy Act of 1974 and the regulations in 43 CFR 2.48(d) provide that you be shed the following information in connection with the information required by sertification of warver from rental fees. HORITY: 30 U.S.C. 28-28k; 43 U.S.C. 1201, 1457, 1740, and 1744; and 43 3830. NCIPLE PURPOSE: This information is to be used to verify that the r(s) (claimants) of a mining claim has complied with 30 U.S.C. 26f and is ad to perform assessment work in lieu of paying the maintenance for for the ng claims listed on this form. TTINE USE: (1) Adjudication of the claimant(s) certification of waiver from ng claims listed on this form. TTINE USE: (2) Adjudication of the claimant(s) certification of waiver from ng claims listed on this form. TTINE USE: (2) Adjudication of the claimant(s) certification of waiver from ng claims listed on this form. TINE uses in the transferred to the appropriate Federal agencies when location is made within the cy's goographic area of responsibility. (3) Information from the record agency, or a ber of the public in response to a specific request for pertinent information. Information may also be provided to the Department of Justice or in a adding before a court or adjudicative boy, or to Federal Justice or in a adding before a court or adjudicative boy, or to Federal Justice or in a	1999, you must qualify fo 1999 in the proper BLM St 8. For all mining claims whi affidavit of labor on or bei- filing of this waiver. For record a notice of intent to following the filing of this y 9. Mill and tunnel sites may : payment of the maintenance required to be filed by the I HOURS STATEMENT The Paperwork Reduction Act on This information is being colle for a waiver from the payment established in 30 U.S.C. 28f am response to this request is required benefit. BLM would like you to know th Federal agency-sponsored inform	ate Office). ich require assessment work fore the December 30th imm all other mining claims or a hold on or before the Decen- waiver. also be listed upon this waiv- per fee. A notice of intent to December 30th following the of 1995 requires us to inform cted to allow the BLM to di of \$100 per mining claim of the implementing regulation inted in accordance with the hat you do not have to respon- mation collection unless it di is form is estimated to ave mation and review instru- ting and reviewing the for p, or any other aspect of ti- bureau of Land Management to Office? (WO-630), Mail Si	k, you must re nediately folloo intes waived, yo mber 30th imm yer and be waive hold for thase filing of this way you that: etermine if you or site mainten: ms at 43 CFR 3 e statute to obta md to this, or an isplays a current trage 8 minute tections, gather rm. Direct co this form, to 1 ti, (1004-0114)
3. 7 4. 4 5. 4 5. 4 6. 7 4 4 4 4 4 4 4 4 4 4 4 4 4 4 4 4 4 4 4	ending of the assessment year for which this waiver is sought. The claimant(s) must fill in the date in paragraph 2 for the beginning of the assessment year for which this waiver is sought. All claim and site names and Bureau of Land Management (BLM) serial numbers must be listed for the mining claims, mill sites, and tunnel sites for which the waiver is sought. All owners of the mining claims, mill sites, and tunnel sites and their addresses must be given. This waiver form must be signed by all the claimants or their designated agent, in original form. If an agent is designated, a notarized designation of agent, signed by all of the claimants with proper address given, must be submitted with this waiver. NOTICE/BURDEN 1 Privacy Act of 1974 and the regulations in 43 CFR 2.48(d) provide that you be shed the following information in connection with the information required by sertification of waiver from rental fees. "HORITY: 30 U.S.C. 28-28k; 43 U.S.C. 1201, 1457, 1740, and 1744; and 43 3830. NCIPLE PURPOSE: This information is to be used to verify that the r(s) (claimants) of a mining claim has complied with 30 U.S.C. 28f and is do to perform assessment work in hieu of paying the maintenance for for the ng claims listed on this form. FTINE USE: (1) Adjudication of the claimant(s) certification of waiver from g the maintenance free otherwise required by 30 U.S.C. 28f. (2) Discloare be made to appropriate Federal agencies when location is made within the rec's goographic area of responsibility. (3) Information from the record and/or scord will be transferred to the appropriate Federal, State, or local agency, or a ber of the public in response to a specific request for pertiment information a so be provided to the Department of Justice or in a	 1999, you must qualify foin 1999 in the proper BLM Statistics of labor on or being filing of this waiver. For record a notice of intent to following the filing of this waiver. For record a notice of intent to following the filing of this waiver. For record a notice of intent to following the filing of this waiver. For record a notice of intent to following the filing of this waiver required to be filed by the I state of the maintenance of the Interior. Fuel Information Collection Clearance N.W., Washington, D.C. 20240. 	ate Office). ich require assessment work fore the December 30th imm all other mining claims or a hold on or before the Decen- waiver. also be listed upon this waiv- per fee. A notice of intent to December 30th following the of 1995 requires us to inform cted to allow the BLM to di of \$100 per mining claim of the implementing regulation inted in accordance with the hat you do not have to respon- mation collection unless it di is form is estimated to ave mation and review instru- ting and reviewing the for p, or any other aspect of ti- bureau of Land Management to Office? (WO-630), Mail Si	k, you must re nediately follou lites waived, you mber 30th imm ver and be waive b hold for these filing of this wai you that: etermine if you or site mainten: ms at 43 CFR 3 b statute to obta md to this, or an isplays a current rage 8 minute rections, gatheri rm. Direct co this form, to t it, (1004-0114)
3. 7 4. 4 5. 4 6. 7 4 6. 7 4 7 7 7 7 8 7 7 8 7 7 8 7 7 8 7 8 7 7 8 7 8 7 8 7 8 7 8 9 8 9	ending of the assessment year for which this waiver is sought. The claimant(s) must fill in the date in paragraph 2 for the beginning of the assessment year for which this waiver is sought. All claim and site names and Bureau of Land Management (BLM) scrial numbers must be listed for the mining claims, mill sites, and tunnel sites for which the waiver is sought. All owners of the mining claims, mill sites, and tunnel sites and their addresses must be given. This waiver form must be signed by all the claimants or their designated agent, in original form. If an agent is designated, a notarized designation of agent, signed by all of the claimants with proper address given, must be submitted with this waiver. NOTICE/BURDEN 1 Privacy Act of 1974 and the regulations in 43 CFR 2.48(d) provide that you be shed the following information in connection with the information required by sertification of waiver from rental fees. HORITY: 30 U.S.C. 28-28k; 43 U.S.C. 1201, 1457, 1740, and 1744; and 43 3830. NCIPLE PURPOSE: This information is to be used to verify that the refs (claimants) of a mining claim has complied with 30 U.S.C. 26f and is ed to perform assessment work in lieu of paying the maintenance for for the ng claims listed on this form. TINE USE: (1) Adjudication of the claimant(s) certification of waiver from the transferred to the appropriate Federal agencies when location is made within the cy's goographic area of responsibility. (3) Information from the record and/or peord will be transferred to the appropriate Federal agencies when location is made within the cy's goographic area of responsibility. (3) Information from the record and/or peord will be transferred to the appropriate Federal gencies when location is made within the cy's goographic area of response boility. (3) Information from the record and/or peord will be transferred to the appropriate Federal gence, or in a seding before a court or adjudicative body; or to Federal, State, local or in a gencies when needed for en	 1999, you must qualify foin 1999 in the proper BLM Statistic of labor on or being filing of this waiver. For record a notice of intent to following the filing of this waiver. For record a notice of intent to following the filing of this waiver from the payment of the maintenance required to be filed by the Interpret of the maintenance required to be filed by the Interpret of the maintenance required to be filed by the Interpret of the maintenance required to be filed by the Interpret of the maintenance required to be filed by the Interpret of the maintenance required to be filed by the Interpret of the maintenance required to be filed by the Interpret of the maintenance required to be filed by the Interpret of the maintenance of the Interior. Public reporting burden for the hours) per response, including maintening data, and comple regarding this burden estimate N.W., Washington, D.C. 20240. 	ate Office). ich require assessment work fore the December 30th imm all other mining claims or a hold on or before the Decen waiver. also be listed upon this waive ce fee. A notice of intent to December 30th following the of 1995 requires us to inform cted to allow the BLM to di of \$100 per mining claim of d the implementing regulation inted in accordance with the hat you do not have to respon- mation collection unless it di is form is estimated to ave- ng time to review instru- ting and reviewing the for a, or any other aspect of to bureau of Land Managemen- pe Officer (WO-630), Mail St	k, you must re nediately folloo intes waived, yo mber 30th imm yer and be waive hold for thase filing of this way you that: etermine if you or site mainten: ms at 43 CFR 3 e statute to obta md to this, or an isplays a current trage 8 minute tections, gather rm. Direct co this form, to 1 ti, (1004-0114)

an id on the random site straighter could also

and the second

14.2

FORM APPROVED OMB NO. 1004-0114

M

OMB NO. 1004-0114 Expires: November 30, 2003

My Comm. Expires May 7, 2011

MAINTENANCE FEE WAIVER CERTIFICATION SEE INSTRUCTIONS ON REVERSE

UNITED STATES

DEPARTMENT OF THE INTERIOR

BUREAU OF LAND MANAGEMENT

ADDRESS AND ADDRESS AND ADDRESS ADDRESS

TH. I.S. as fil

Form 3830-2

(February 2003)

1. This small miner waiver is filed for the assessment year beginning at noon on September 1, 2007 and ending at noon on September 1, 2008

2. The undersigned and all related parties owned ten or fewer mining claims, mill, or tunnel sites located and maintained on Federal lands in the United States of America on September 1, 2007

3. The undersigned have performed the assessment work required by law for each mining claim listed prior to filing this waiver and understand that by filing this form; an affidavit of assessment work must be recorded by the December 30th following the filing of this waiver.

4. The undersigned understand that if the assessment work obligation has not yet come due under 30 U.S.C. 28 (for those claims in their first assessment year only); a notice of intent to hold reciting this condition must be recorded by the December 30th following the filing of this waiver.

5. The undersigned understand that mill and tunnel sites may also be listed upon this waiver and be waived from payment of the maintenance fee; and that a notice of intent to hold for these sites is required to be recorded by the December 30th immediately following the filing of this waiver.

6. The undersigned understand and acknowledge that pursuant to 43 U.S.C. 1212 and 18 U.S.C. 1001; the filing or recording of a false, fictitious, or fraudulent document with the Bureau of Land Management may result in a fine of up to \$250,000, a prison term not to exceed five years, or both.

7. The mining claims, mill or tunnel sites for which this waiver from payment of the maintenance fees is requested are:

	CLAIM OR SIT	E NAME		BLM RECORDATION SEE	LIAL NUMBER
1. LUCKY KATHY				AMC# 35682	7
2.	and the first second				
3.					œ
4.				0	M. LUU
5.				OE CE	AR AR
б.					S S S S S S S S S S S S S S S S S S S
7.		× .		P	TAT
8.				RIZON	A ED
9.	and an exception of the second s			ON	ö L
10.			A.	0	CE CE
The owner(s) (claimants) of th	e above mining claims	and sites are:			
J.F. BURKE			h.t		
(Owner's	s Name - Please Print)			(Owner's Signature)	с.
P.O. 97					
·	reet or P.O. Box)				
CHINO VALLEY	AZ.	86323			
(City)	(State)	(Zip Code)	A		
B. TIMM			Bu	ma il · (mi	
	s Name - Please Print)		- 1 ((Owner's Signature)	
P.O. 97					
(St	reet or P.O. Box)				
CHINO VALLEY (City)	AZ. (State)	86323 (Zip Code)			
		,			
(Owner's	s Name - Please Print)		Mala	Owner's Signature) Lectoped beto Bill r Mo	- 2012 014
and the second	50.5		Hennou	leager gero	Theor
(Sta	reet or P.O. Box)		by J.F.	surver /	ill al
(City)	(State)	(Zip Code)		Allelion	Mals
(Continued on reverse)	denne frankrige for ander frankrige frankrige				
				(THE DOWN	OFFICIAL SEAL
	÷	RS	9/7/07	AND	REA MacDO
			_ '/ '/ ~ /	NOTARY	PUBLIC - State of YAVAPAI COUNTY

(Owner's Name - Please Print)	(Owner's	Signature)	
(Street or P.O. Box)	(City)	(State)	86323 (Zip Code)
			а. С. 2
(Owner's Name - Please Print)	(Owner's	Signature)	
(Street or P.O. Box)	(City)	(State)	(Zip Code)
(Owner's Name - Please Print)	(Owner's	Signature)	
(Street or P.O. Box)	(City)	(State)	(Zip Code)
(Owner's Name - Please Print)	(Owner's	Signature)	
(Street or P.O. Box)	(City)	(State)	(Zip Code)
INSTR	UCTIONS		personial principal and a solar
 28k of Title 30 of the United States Code; and the regulations thereunder (43 CFR Part 3830). The claimant(s) must fill in the dates in paragraph 1 for the beginning and ending of the assessment year for which this waiver is sought. The claimant(s) must fill in the date in paragraph 2 for the beginning of the assessment year for which this waiver is sought. All claim and site names and Burcau of Land Management (BLM) scrial 	assessment year in the BLM State O recorded, or the waiver cannot be gr waiver for the assessment year 2000 1999, you must qualify for and file 1999 in the proper BLM State Office 8. For all mining claims which requir affidavit of labor on or before the I	anted by the BLM. (0, which begins at n b for a waiver no lat). re assessment work, December 30th immediate	(Example: to obta noon on Septembe ter than Septembe , you must record
 numbers must be listed for the mining claims, mill sites, and tunnel sites for which the waiver is sought. 5. All owners of the mining claims, mill sites, and tunnel sites and their addresses must be given. 6. This waiver form must be signed by all the claimants or their designated agent, in original form. If an agent is designated, a notarized designation of agent, signed by all of the claimants with proper address given, must be submitted with this waiver. 	filing of this waiver. For all other record a notice of intent to hold on following the filing of this waiver. 9. Mill and tunnel sites may also be lis payment of the maintenance fee. A required to be filed by the December	or before the Decem sted upon this waive notice of intent to 1	tes waived, you m aber 30th immedia r and be waived fi hold for these site
 which the waiver is sought. 5. All owners of the mining claims, mill sites, and tunnel sites and their addresses must be given. 6. This waiver form must be signed by all the claimants or their designated agent, in original form. If an agent is designated, a notarized designation of agent, signed by all of the claimants with proper address given, must be submitted with this waiver. 	filing of this waiver. For all other record a notice of intent to hold on following the filing of this waiver. 9. Mill and tunnel sites may also be lis payment of the maintenance fee. A required to be filed by the December HOURS STATEMENT	or before the Decem sted upon this waive notice of intent to 30th following the fi	tes waived, you m aber 30th immedia ar and be waived fi hold for these site iling of this waiver
 which the waiver is sought. 5. All owners of the mining claims, mill sites, and tunnel sites and their addresses must be given. 6. This waiver form must be signed by all the claimants or their designated agent, in original form. If an agent is designated, a notarized designation of agent, signed by all of the claimants with proper address given, must be submitted with this waiver. 7. NOTICE/BURDENT 7. The Privacy Act of 1974 and the regulations in 43 CFR 2.48(d) provide that you be furnished the following information in connection with the information required by this certification of waiver from rental fees. AUTHORITY: 30 U.S.C. 28-28k; 43 U.S.C. 1201, 1457, 1740, and 1744; and 43 	filing of this waiver. For all other record a notice of intent to hold on following the filing of this waiver. 9. Mill and tunnel sites may also be is payment of the maintenance fee. A required to be filed by the December HOURS STATEMENT The Paperwork Reduction Act of 1995 rea This information is being collected to all for a waiver from the payment of \$100 established in 30 U.S.C. 28f and the impi response to this request is required in a	or before the Decem notice of intent to 30th following the fi quires us to inform y low the BLM to det per mining regulation	tes waived, you m aber 30th immedia or and be waived fi hold for fhise site iling of this waiver ou that: termine if you qua r site maintenance is at 43 CFR 3830.
 which the waiver is sought. All owners of the mining claims, mill sites, and tunnel sites and their addresses must be given. This waiver form must be signed by all the claimants or their designated agent, is original form. If an agent is designated, a notarized designation of agent, signed by all of the claimants with proper address given, must be submitted with this waiver. MOTICE/BURDEN 1 The Privacy Act of 1974 and the regulations in 43 CFR 2.48(d) provide that you be furnished the following information in connection with the information required by this certification of waiver from rental fees. AUTHORITY: 30 U.S.C. 28-28k; 43 U.S.C. 1201, 1457, 1740, and 1744; and 43 CFR 3830. PRINCIPLE PURPOSE: This information is to be used to verify that the owner(s) (claimants) of a mining claim has complied with 30 U.S.C. 28f and is entitled to perform assessment work in lieu of paying the maintenance fee for the 	filing of this waiver. For all other record a notice of intent to hold on following the filing of this waiver. 9. Mill and tunnel sites may also be lis payment of the maintenance fee. A required to be filed by the December HOURS STATEMENT The Paperwork Reduction Act of 1995 rea This information is being collected to al for a waiver from the payment of \$100 established in 30 U.S.C. 28f and the imp	or before the Decem ted upon this waive notice of intent to 30th following the fi quires us to inform y low the BLM to det per mining claim or lementing regulation ccordance with the i	tes waived, you m aber 30th immediat or and be waived fi hold for these site illing of this waiver ou that: termine if you qua r site maintenance as at 43 CFR 3830. statute to obtain y d to this, or any oth
 which the waiver is sought. 5. All owners of the mining claims, mill sites, and tunnel sites and their addresses must be given. 6. This waiver form must be signed by all the claimants or their designated agent, in original form. If an agent is designated, a notarized designation of agent, signed by all of the claimants with proper address given, must be submitted with this waiver. 7. NOTICE/BURDEN I 7. The Privacy Act of 1974 and the regulations in 43 CFR 2.48(d) provide that you be furnished the following information in connection with the information required by this certification of waiver from rental fees. AUTHORITY: 30 U.S.C. 28-28k; 43 U.S.C. 1201, 1457, 1740, and 1744; and 43 CFR 3830. PRINCIPLE PURPOSE: This information is to be used to verify that the owner(s) (claimants) of a mining claim has complied with 30 U.S.C. 28f and is entitled to perform assessment work in lieu of paying the maintenance fee for the mining claims listed on this form. ROUTINE USE: (1) Adjudication of the claimant(s) certification of waiver from paying the maintenance fee otherwise required by 30 U.S.C. 28f. (2) Disclosure may be made to appropriate Federal agencies when location is made within the agency's geographic area of responsibility. (3) Information from the record and/or the record will be transferred to the appropriate Federal, State, or local agency, or a member of the public in response to a specific request for partiment information. (4) Information may also be provided to the Department of Justice or in a proceeding before a court or adjudicative body; or to Federal, State, local or foreign agencies when needed for enforcement of civil or criminal codes or 	filing of this waiver. For all other record a notice of intent to hold on following the filing of this waiver. 9. Mill and tunnel sites may also be in payment of the maintenance fee. A required to be filed by the December HOURS STATEMENT The Paperwork Reduction Act of 1995 rea This information is being collected to all for a waiver from the payment of \$100 established in 30 U.S.C. 28f and the impi response to this request is required in a benefit. BLM would like you to know that you do Federal agency-sponsored information co OMB control number. Public reporting burden for this form in hours) per response, including time maintaining data, and completing and regarding this burden estimate, or any Department of the Interior, Bureau of Information Collection Clearance Officer N.W., Washington, D.C. 20240.	or before the Decem ated upon this waives notice of intent to 30th following the fi quires us to inform y low the BLM to det per mining claim or fementing regulation accordance with the p not have to respond llection unless it disg a estimated to avera- to review instruct reviewing the form other aspect of th Land Management, (WO-630), Mail Sto	tes waived, you m aber 30th immedia or and be waived fi hold for these site iling of this waiver tou that: termine if you qua r site maintenance is at 43 CFR 3830. statute to obtain y d to this, or any oth plays a currently vi- age 8 minutes (0. tions, gathering n. Direct comme is form, to the J. (1004-0114) Bat
 which the waiver is sought. 5. All owners of the mining claims, mill sites, and tunnel sites and their addresses must be given. 6. This waiver form must be signed by all the claimants or their designated agent, in original form. If an agent is designated, a notarized designation of agent, signed by all of the claimants with proper address given, must be submitted with this waiver. 7. NOTICE/BURDEN 1 7. The Privacy Act of 1974 and the regulations in 43 CFR 2.48(d) provide that you be furnished the following information in connection with the information required by this certification of waiver from rental fees. AUTHORITY: 30 U.S.C. 28-28k; 43 U.S.C. 1201, 1457, 1740, and 1744; and 43 CFR 3830. PRINCIPLE PURPOSE: This information is to be used to verify that the owner(s) (claimants) of a mining claim has complied with 30 U.S.C. 28f and is entitled to perform assessment work in lieu of paying the maintenance fee for the mining claims listed on this form. ROUTINE USE: (1) Adjudication of the claimant(s) certification of waiver from paying the maintenance fee otherwise required by 30 U.S.C. 28f. (2) Disclosure may be made to appropriate Federal signated agencia, State, or local agency, or a member of the public in response to a specific request for partiment information. (4) Information may also be provided to the Department of Justice or in a proceeding before a court or adirdicative body: or to Federal, State, local or 	filing of this waiver. For all other record a notice of intent to hold on following the filing of this waiver. 9. Mill and tunnel sites may also be in payment of the maintenance fee. A required to be filed by the December HOURS STATEMENT The Paperwork Reduction Act of 1995 rea This information is being collected to all for a waiver from the payment of \$100 established in 30 U.S.C. 28f and the impi response to this request is required in a benefit. BLM would like you to know that you do Federal agency-sponsored information co OMB control number. Public reporting burden for this form in hours) per response, including time maintaining data, and completing and regarding this burden estimate, or any Department of the Interior, Bureau of Information Collection Clearance Officer N.W., Washington, D.C. 20240.	or before the Decem ated upon this waive notice of intent to 1 30th following the fi quires us to inform y low the BLM to det per mining regulation coordance with the a onot have to respond llection unless it disp s estimated to averat to review instruct reviewing the form other aspect of th Land Management.	tes waived, you m aber 30th immediat of and be waived fi hold for these site iling of this waiver tou that: termine if you qua r site maintenance is at 43 CFR 3830. statute to obtain y d to this, or any oth plays a currently vi age 8 minutes (0. tions, gathering a. Direct comme is form, to the J. (1004-0114) Bat

alt secondaries

.

.

AMC 356822

PLEASE SEND COPIES BACK TO US BY RETURN MAIL

J.F. BURKE THANK YOU

B.L.M. AZ STATE OFFICE 2001 AUG 27 A 8: 16

PHOENIX, ARIZONA

UNITED STATES DEPARTMENT OF THE INTERIOR BUREAU OF LAND MANAGEMENT

Form 3830-2

(February 2003)

MAINTENANCE FEE WAIVER CERTIFICATION

FORM APPROVED OMB NO. 1004-0114 Expires: November 30, 2003

SEE INSTRUCTIONS ON REVERSE

1. This small miner waiver is filed for the assessment year beginning at noon on September 1, 2007 and ending at noon on September 1, 2008

2. The undersigned and all related parties owned ten or fewer mining claims, mill, or tunnel sites located and maintained on Federal lands in the United States of America on September 1, 2007

3. The undersigned have performed the assessment work required by law for each mining claim listed prior to filing this waiver and understand that by filing this form; an affidavit of assessment work must be recorded by the December 30th following the filing of this waiver.

4. The undersigned understand that if the assessment work obligation has not yet come due under 30 U.S.C. 28 (for those claims in their first assessment year only); a notice of intent to hold reciting this condition must be recorded by the December 30th following the filing of this waiver.

5. The undersigned understand that mill and tunnel sites may also be listed upon this waiver and be waived from payment of the maintenance fee; and that a notice of intent to hold for these sites is required to be recorded by the December 30th immediately following the filing of this waiver.

6. The undersigned understand and acknowledge that pursuant to 43 U.S.C. 1212 and 18 U.S.C. 1001; the filing or recording of a false, fictitious, or fraudulent document with the Bureau of Land Management may result in a fine of up to \$250,000, a prison term not to exceed five years, or both.

7. The mining claims, mill or tunnel sites for which this waiver from payment of the maintenance fees is requested are:

CLAIM OR SITE NAME			BLM RECORD	ATION	SERIAL	NUMBER	
1. Crazy 8# 1-2-3-4-				AMO	; # 356	6825	
2.					•		
3.			-				
4.						2	B
5.					P	2007	
6.					HOE	AUG	DR
7.					X	62	NEC
8.	and a second				., A	1	TAT
9.					RIZON		ED
10.					NO	ç	F
The owner(s) (claimants) of Bob Heck	the above mining claims	and sites are:	. [3	3 /tech		J	ICE
(Owne	r's Name - Please Print)			(Owner's Signa	ture)		
P.O. 97	Street or P.O. Box)	and the second					
Chino Valley	Az.	86323					
(City)	(State)	(Zip Code)					
B. Albright			R	1-11	A		
	r's Name - Please Print)		<u>v</u>	(Owner's Sign	iture)		
	Street or P.O. Box)						
Chino Valley (City)	Az. (State)	86323 (Zip Code)	Δ		/		
B, Timm			Bu		(-		
P.O. 97	's Name - Please Print)		Acknoa	(Owner's Signa	pe.	fore	mel
Chino Valley	Az.	86323	by J.F.E	Bartle /		all	1/n l
(City)	(State)	(Zip Code)		(111	1150	114	ante

RE 9/7/07



J.F. Burke	AL		
(Owner's Name - Please Print)	Alex	(Owner's Signature)	
	Chino Valley	Az.	86323
P.O. 97 (Street or P.O. Box)	(City)	(State)	(Zip Code)
	(0.67)		(
		(O	
(Owner's Name - Please Print)		(Owner's Signature)	
(Street or P.O. Box)	(City)	(State)	(Zip Code)
(Owner's Name - Please Print)		(Owner's Signature)	
(Charles on D.O. Paur)	(City)	(State)	(Zip Code)
(Street or P.O. Box)	(City)	(State)	(24) Code)
(Owner's Name - Please Print)		(Owner's Signature)	
(Street or P.O. Box)	(City)	(State)	(Zip Code)
	TRUCTIONS		e je terre infection to the large of
 28k of Title 30 of the United States Code; and the regulations thereunder (43 CFR Part 3830). The claimant(a) must fill in the dates in paragraph 1 for the beginning and ending of the assessment year for which this waiver is sought. The claimant(a) must fill in the date in paragraph 2 for the beginning of the assessment year for which this waiver is sought. All claim and site names and Bureau of Land Management (BLM) serial 	recorded, or the waiver co waiver for the assessmen 1999, you must qualify 1999 in the proper BLM S 6 8. For all mining claims w affidavit of labor on or b	hich require assessment wor	k, you must record mediately following
 CFR Part 3830). 2. The claimant(a) must fill in the dates in paragraph 1 for the beginning and ending of the assessment year for which this waiver is sought. 3. The claimant(a) must fill in the date in paragraph 2 for the beginning of the assessment year for which this waiver is sought. 	 recorded, or the waiver ci waiver for the assessmen 1999, you must qualify 1999 in the proper BLM S 8. For all mining claims w affidavit of labor on or b filing of this waiver. Fo record a notice of intent following the filing of this 9. Mill and tunnel sites may 	annot be granted by the BLM. It year 2000, which begins at for and file for a waiver no State Office). hich require assessment wor before the December 30th im r all other mining claims or to hold on or before the Dece	(Example: to obtain t noon on September later than September k, you must record mediately following sites waived, you mismber 30th immediative context of the second second second water and be waived for the bold for these site
 CFR Part 3830). 2. The claimant(a) must fill in the dates in paragraph 1 for the beginning and ending of the assessment year for which this waiver is sought. 3. The claimant(a) must fill in the date in paragraph 2 for the beginning of the assessment year for which this waiver is sought. 4. All claim and site names and Bureau of Land Management (BLM) serial numbers must be listed for the mining claims, mill sites, and tunnel sites for which the waiver is sought. 5. All owners of the mining claims, mill sites, and tunnel sites and their addresses must be given. 6. This waiver form must be signed by all the claimants or their designated agent, in original form. If an agent is designated, a notarized designation of agent, signed by all of the claimants with proper address given, must be submitted with this waiver. 	 recorded, or the waiver ci waiver for the assessmen 1999, you must qualify 1999 in the proper BLM S 8. For all mining claims w affidavit of labor on or b filing of this waiver. Fo record a notice of intent following the filing of this 9. Mill and tunnel sites may 	annot be granted by the BLM at year 2000, which begins at for and file for a waiver no State Office). Thich require assessment wor- before the December 30th im a all other mining claims or to hold on or before the Dece s waiver.	(Example: to obtain t noon on September later than September k, you must record mediately following sites waived, you mismber 30th immediative context of the second second second water and be waived for the bold for these site
 CFR Part 3830). 2. The claimant(s) must fill in the dates in paragraph 1 for the beginning and ending of the assessment year for which this waiver is sought. 3. The claimant(s) must fill in the date in paragraph 2 for the beginning of the assessment year for which this waiver is sought. 4. All claim and site names and Bureau of Land Management (BLM) seria numbers must be listed for the mining claims, mill sites, and tunnel sites for which the waiver is sought. 5. All owners of the mining claims, mill sites, and tunnel sites and their addresses must be given. 6. This waiver form must be signed by all the claimants or their designated agent, in original form. If an agent is designated, a notarized designation of agent, signed by all of the claimants with proper address given, must be submitted with this waiver. 7. MOTICE/BURDEE The Privacy Act of 1974 and the regulations in 43 CFR 2.48(d) provide that you be furnished the following information in connection with the information required by this certification of waiver from rental fees. 	 recorded, or the waiver (a waiver for the assessmen 1999, you must qualify 1999 in the proper BLM \$ For all mining claims w affidavit of labor on or b filing of this waiver. For cord a notice of intent following the filing of this Mill and tunnel sites may payment of the maintena required to be filed by the EN HOURS STATEMENT EN HOURS STATEMENT The Paperwork Reduction Act This information is being col for a waiver from the payme of the payment of the payme of the payment of the payment of the payment of the maintena required to be filed by the the the payment of the payment o	annot be granted by the BLM at year 2000, which begins at for and file for a waiver no State Office). Thich require assessment wor before the December 30th im r all other mining claims or to hold on or before the Dece s waiver. y also be listed upon this wai nee fee. A notice of intent to December 30th following the tof 1995 requires us to inform lected to allow the BLM to on no of \$100 per mining claim of the implementing regulation	(Example: to obtain a non-on-september later than September later than September later than September with a september 30th immediately following sites waived, you mismoer 30th immediate the filling of this waiver and be waived for these site of filling of this waiver a set that: letermine if you qua or a ite maintenance on a t 43 CFR 3830.
 CFR Part 3830). 2. The claimant(s) must fill in the dates in paragraph 1 for the beginning and ending of the assessment year for which this waiver is sought. 3. The claimant(s) must fill in the date in paragraph 2 for the beginning of the assessment year for which this waiver is sought. 4. All claim and site names and Bureau of Land Management (BLM) serial numbers must be listed for the mining claims, mill sites, and tunnel sites for which the waiver is sought. 5. All owners of the mining claims, mill sites, and tunnel sites and their addresses must be given. 6. This waiver form must be signed by all the claimants or their designated agent, in original form. If an agent is designated, a notarized designation of agent, signed by all of the claimants with proper address given, must be submitted with this waiver. WOTICE/BURDE The Privacy Act of 1974 and the regulations in 43 CFR 2.48(d) provide that you bi furnished the following information in connection with the information required by this certification of waiver from rental fees. AUTHORITY: 30 U.S.C. 28-28k; 43 U.S.C. 1201, 1457, 1740, and 1744; and 42 CFR 3830. 	a recorded, or the waiver (a waiver for the assessmen 1999, you must qualify 1999 in the proper BLM S b 8. For all mining claims w affidavit of labor on or b filing of this waiver. For cord a notice of intent following the filing of this c 9. Mill and tunnel sites may payment of the maintena required to be filed by the set of the maintena required to be filed by the set of the maintena required to be filed by the set of the	annot be granted by the BLM at year 2000, which begins at for and file for a waiver no State Office). Thich require assessment wor before the December 30th im or all other mining claims or to hold on or before the Dece s waiver. y also be listed upon this wai nee fee. A notice of intent to December 30th following the tof 1995 requires us to inform lected to allow the BLM to on no d the implementing regulation quired in accordance with the	(Example: to obtain t noon on September later than September k, you must record mediately following sites waived, you mismoer 30th immediat wer and be waived for hold for these site of filing of this waiver hyou that: letermine if you qua or site maintenance ons at 43 CFR 3830.
 CFR Part 3830). 2. The claimant(s) must fill in the dates in paragraph 1 for the beginning and ending of the assessment year for which this waiver is sought. 3. The claimant(s) must fill in the date in paragraph 2 for the beginning of the assessment year for which this waiver is sought. 4. All claim and site names and Bureau of Land Management (BLM) serial numbers must be listed for the mining claims, mill sites, and tunnel sites for which the waiver is sought. 5. All owners of the mining claims, mill sites, and tunnel sites and their addresses must be given. 6. This waiver form must be signed by all the claimants or their designated agent, in original form. If an agent is designated, a notarized designation of agent, signed by all of the claimants with proper address given, must be submitted with this waiver. Y NOTICE/BURDET The Privacy Act of 1974 and the regulations in 43 CFR 2.48(d) provide that you be furnished the following information in connection with the information required by this certification of waiver from rental fees. AUTHORITY: 30 U.S.C. 28-28k; 43 U.S.C. 1201, 1457, 1740, and 1744; and 43 	a recorded, or the waiver (a a recorded, or the waiver (a 1999, you must qualify 1999 in the proper BLM (a) 6 8. For all mining claims waith affidavit of labor on or b 6 8. For all mining claims waith affidavit of labor on or b 7 6 8 For all mining claims waith affidavit of labor on or b 9 Mill and tunnel affidavit of this waiver. Fo 1 record a notice of intent 1 following the filing of this 1 9. Mill and tunnel sites may 1 required to be filed by the 1 1 1 The Paperwork Reduction Act 1 The Paperwork Reduction Act 1 3 1 reaponse to this request is re 1 10 2 BLM would like you to know 1 0MB control number.	annot be granted by the BLM at year 2000, which begins at for and file for a waiver no State Office). Thich require assessment wor before the December 30th im r all other mining claims or to hold on or before the Dece s waiver. y also be listed upon this wai nee fee. A notice of intent t December 30th following the tof 1995 requires us to inform lected to allow the BLM to on no of \$100 per mining claim and the implementing regulati quired in accordance with the that you do not have to respon to a state of the state of the state of the state ormation collection unless it d	(Example: to obtain t noon on September later than September later than September we have a september in the september is a september is a september of the
 CFR Part 3830). 2. The claimant(s) must fill in the dates in paragraph 1 for the beginning and ending of the assessment year for which this waiver is sought. 3. The claimant(s) must fill in the date in paragraph 2 for the beginning of the assessment year for which this waiver is sought. 4. All claim and site names and Bureau of Land Management (BLM) serial numbers must be listed for the mining claims, mill sites, and tunnel sites for which the waiver is sought. 5. All owners of the mining claims, mill sites, and tunnel sites and their addresses must be given. 6. This waiver form must be signed by all the claimants or their designated agent, in original form. If an agent is designated, a notarized designation of agent, signed by all of the claimants with proper address given, must be submitted with this waiver. 7. MOTICE/BURDER 7. The following information in connection with the information required by this certification of waiver from rental fees. AUTHORITY: 30 U.S.C. 28-28k; 43 U.S.C. 1201, 1457, 1740, and 1744; and 43 CFR 3830. PRINCIPLE PURPOSE: This information is to be used to verify that the owner(a) (claimants) of a mining claim has complied with 30 U.S.C. 28f and i entitled to perform assessment work in lieu of paying the maintenance fee for the mining claim has complied with 30 U.S.C. 28f and i entitled to perform assessment work in lieu of paying the maintenance fee for the mining claim be transferred to the appropriate Federal, State, or local agency, or a member of the public in response to a specific request for pertinent information in the formation from the record and/or the record will be transferred to the appropriate Federal, State, or local agency, or a member of the public in response to a specific request for pertinent information in the member of the public in the be provided to the Department of Justice or in a member of the public in response to a specific request for pertinent information in the me	recorded, or the waiver (a waiver for the assessmen 1999, you must qualify 1999 in the proper BLMS 8. For all mining claims w affidavit of labor on or b filing of this waiver. For record a notice of intent i following the filing of this vaiver. For green of the mainten of the mainten of the file of the second of t	annot be granted by the BLM it year 2000, which begins at for and file for a waiver no State Office). thich require assessment wor- before the December 30th im- r all other mining claims or to hold on or before the Dece s waiver. y also be listed upon this wai nce fee. A notice of intent to December 30th following the tof 1995 requires us to inform lected to allow the BLM to on- nt of \$100 per mining claim and the implementing regulating quired in accordance with th that you do not have to respon- rmation collection unless it d this form is estimated to av- ding time to review instru- leting and reviewing the fo- tie, or any other aspect of Burcau of Land Manageme	(Example: to obtain a non-on-September later than September later than September later than September september 30th immediately following sites waived, you mismber 30th immediate were and be waived for these sites filling of this waiver a non-set 43 CFR 3830. It is that the set of
 CFR Part 3830). 2. The claimant(s) must fill in the dates in paragraph 1 for the beginning and ending of the assessment year for which this waiver is sought. 3. The claimant(s) must fill in the date in paragraph 2 for the beginning of the assessment year for which this waiver is sought. 4. All claim and site names and Bureau of Land Management (BLM) serial numbers must be listed for the mining claims, mill sites, and tunnel sites for which the waiver is sought. 5. All owners of the mining claims, mill sites, and tunnel sites and their addresses must be given. 6. This waiver form must be signed by all the claimants or their designated agent, in original form. If an agent is designated, a notarized designation of agent, signed by all of the claimants with proper address given, must be submitted with this waiver. 7. MOTICE/BURDET The Privacy Act of 1974 and the regulations in 43 CFR 2.48(d) provide that you be furnished the following information in connection with the information required by this certification of waiver from rental fees. AUTHORITY: 30 U.S.C. 28-28k; 43 U.S.C. 1201, 1457, 1740, and 1744; and 43 CFR 3830. PRINCIPLE PURPOSE: This information is to be used to verify that the owner(a) (claimants) of a mining claim has complied with 30 U.S.C. 28f and i entitled to perform assessment work in lieu of paying the maintenance fee for the mining claims listed on this form. ROUTINE USE: (1) Adjudication of the claimant(a) certification of waiver from paying the maintenance fee otherwise required by 30 U.S.C. 28f and i nemining claims listed on this form. ROUTINE USE: (1) Adjudication of the claimant(a) certification of waiver from paying the maintenance fee otherwise required by 30 U.S.C. 28f and i nemining claims listed on this form. ROUTINE USE: (1) Adjudication of the claimant(a) certification of waiver from paying the maintenance fee otherwise required by 30 U.S.C. 28f and i nemining claims	a recorded, or the waiver (a a 1999, you must qualify 1999 in the proper BLM S a 8. For all mining claims w a affidavit of labor on or b filing of this waiver. For record a notice of intent following the filing of this record a notice of intent following the filing of this 9. Mill and tunnel sites may f 10. S.C. 287 a reaponse to this request is re beaefit. e BLM would like you to know f Public reporting burden for in hours) per response, inclum maintaining data, and comp regarting this burden estima:	annot be granted by the BLM it year 2000, which begins at for and file for a waiver no State Office). thich require assessment wor- before the December 30th im- r all other mining claims or to hold on or before the Dece s waiver. y also be listed upon this wai nce fee. A notice of intent to December 30th following the tof 1995 requires us to inform lected to allow the BLM to on- nt of \$100 per mining claim and the implementing regulating quired in accordance with th that you do not have to respon- rmation collection unless it d this form is estimated to av- ding time to review instru- leting and reviewing the fo- tie, or any other aspect of Burcau of Land Manageme	(Example: to obtain a non-on-September later than September later than September later than September september source of the september source source source source source source source source sou
 CFR Part 3830). 2. The claimant(s) must fill in the dates in paragraph 1 for the beginning and ending of the assessment year for which this waiver is sought. 3. The claimant(s) must fill in the date in paragraph 2 for the beginning of the assessment year for which this waiver is sought. 4. All claim and site names and Bureau of Land Management (BLM) serial numbers must be listed for the mining claims, mill sites, and tunnel sites for which the waiver is sought. 5. All owners of the mining claims, mill sites, and tunnel sites and their addresses must be given. 6. This waiver form must be signed by all the claimants or their designated agent, in original form. If an agent is designated, a notarized designation of agent, signed by all of the claimants with proper address given, must be submitted with this waiver. 7. MOTICE/BURDET The Privacy Act of 1974 and the regulations in 43 CFR 2.48(d) provide that you be furnished the following information in connection with the information required by this certification of waiver from rental fees. AUTHORITY: 30 U.S.C. 28-28k; 43 U.S.C. 1201, 1457, 1740, and 1744; and 43 CFR 3830. PRINCIPLE PURPOSE: This information is to be used to verify that the owner(s) (claimants) of a mining claim has complied with 30 U.S.C. 28f and i entitled to perform assessment work in lieu of paying the maintenance fee for the mining claims listed on this form. ROUTINE USE: (1) Adjudication of the claimant(s) certification of waiver from paying the maintenance fee otherwise required by 30 U.S.C. 28f. (2) Disclosum may be made to appropriate Federal agencies when location is made within th agency's geographic area of responsibility. (3) Information from the record addres the record addres the appropriate Federal. State, or local agency, or a member of the public in response to a specific request for pertinent information for the record addres the record and not the speroprise Federal. State, local of	recorded, or the waiver or waiver for the assessmen 1999, you must qualify 1999 in the proper BLMS 8. For all mining claims w affidavit of labor on or b filing of this waiver. For record a notice of intent i following the filing of this 9. Mill and tunnel sites may payment of the maintena required to be filed by the EN HOURS STATEMENT C The Paperwork Reduction Act This information is being col for a waiver from the paymen established in 30 U.S.C. 287 a response to this request is re benefit. BLM would like you to know Federal agency-sponsored infor OMB control number. Public reporting burden for i hours) per response, inclus maintaining data, and comp regarding this burden estimat Department of the Interior, a Information Collection Cleara N.W., Washington, D.C. 20240	annot be granted by the BLM at year 2000, which begins at for and file for a waiver no State Office). Thich require assessment wor- before the December 30th im r all other mining claims or to hold on or before the Dece s waiver. y also be listed upon this wai nee fee. A notice of intent to December 30th following the concerned to allow the BLM to on the f 1995 requires us to inform lected to allow the BLM to on the f \$100 per mining claim and the implementing regulati quired in accordance with the that you do not have to respon formation collection unless it d this form is estimated to av- ding time to review instri- leting and reviewing the for the, or any other aspect of Bureau of Land Manageme ace Officer (WO-630), Mail S D.	(Example: to obtain t noon on September later than September later than September is, you must record mediately following sites waived, you mismber 30th immediat wer and be waived fit to hold for these site of filing of this waiver hold for the filing hold hold hold for the filing hold

.

	\bigcirc	<u></u>				
J.F. Burke	(Owner's Signature)					
(Owner's Name - Please Print)			86323			
.O. 97 (Street or P.O. Box)	Chino Valley (City)	Az. (State)	(Zip Code)			
			(LLP 0000)			
S.A. MUEller	S.H.	mueller)			
(Owner's Name - Please Print)	(C	Jwner's Signature)	CU 22-			
1.0.130 × 9.1	CAINO VAI	IRY HZ	X632			
(0400 01 1.0. 200)	(0,1)	(5000)	(2.1) (0.00)			
(Owner's Name - Please Print)		Winer's Signature)				
(Owners realize - ricase rink)		When a Signature)				
(Street or P.O. Box)	(City)	(State)	(Zip Code)			
(Owner's Name - Please Print)	(0	Wner's Signature)	· ·			
(Street or P.O. Box)	(City)	(State)	(Zip Code)			
INSTRU This certification is made under the provisions of § 1744 of Title 43 and § 28-	UCTIONS					
The claiment(s) must fill in the date in paragraph 2 for the beginning of the assessment year for which this waiver is sought.						
All claim and site names and Bureau of Land Management (BLM) serial numbers must be listed for the mining claims, mill sites, and tunnel sites for which the waiver is sought. All owners of the mining claims, mill sites, and tunnel sites and their addresses must be given. This waiver form must be signed by all the claimants or their designated agent, in original form. If an agent is designated, a notarized designation of agent, signed by all of the claimants with proper address given, must be submitted with this waiver.	 For all mining claims white affidavit of labor on or befi filing of this waiver. For a record a notice of intent to following the filing of this w Mill and tunnel sites may a payment of the maintenance required to be filed by the D HOURS STATEMENT 	ore the December 30th imm all other mining claims or a hold on or before the Dece vaiver. lao be listed upon this waive s fee. A notice of intent to	acdiately following th ites waived, yes min mber 30th immediatel or and be waived from hold for these sizes i			
All claim and site memors and Bureau of Land Management (BLM) serial numbers must be listed for the mining claims, mill sites, and tunnel sites for which the waiver is sought. All owners of the mining claims, mill sites, and tunnel sites and their addresses must be given. This waiver form must be signed by all the claimants or their designated agent, is original form. If an agent is designated, a notarized designation of agent, signed by all of the claimants with proper address given, must be submitted with this waiver. NOTICE/BURDEN H e Privacy Act of 1974 and the regulations in 43 CFR 2.48(d) provide that you be	affidavit of labor on or boff filing of this waiver. For a record a notice of intent to following the filing of this w 9. Mill and tunnel sites may a payment of the maintenance required to be filed by the D HOURS STATEMENT The Paperwork Reduction Act of	ore the December 30th imm all other mining claims or a hold on or before the Decen raiver. Iso be listed upon this waive e fee. A notice of intent to ecomber 30th following the f1995 requires us to inform a	acdiately following th ites warved, you min mber 30th immediated or and be waived first hold for these sides filling of this waiver.			
All claim and site names and Bureau of Land Management (BLM) serial numbers must be listed for the mining claims, mill sites, and tunnel sites for which the waiver is sought. All owners of the mining claims, mill sites, and tunnel sites and their addresses must be given. This waiver form must be signed by all the claimants or their designated agent, no regimal form. If an agent is designated, a notarized designation of agent, signed by all of the claimants with proper address given, must be submitted with this waiver. NOTICE/BURDEN H e Privacy Act of 1974 and the regulations in 43 CFR 2.48(d) provide that you be mished the following information in connection with the information required by	affidavit of labor on or befi filing of this waiver. For a record a notice of intent to following the filing of this w 9. Mill and tunnel sites may a payment of the maintenance required to be filed by the D HOURS STATEMENT The Paperwork Reduction Act of This information is being collect	ore the December 30th imm all other mining claims or a hold on or before the Decen vaiver. Iso be listed upon this waive o fee. A notice of intent to eccember 30th following the '1995 requires us to inform y ted to allow the BLM to de	acdiately following th ites waived, you min mber 30th immediated or and be waived fires hold for these sites filling of this waiver.			
All claim and site memors and Bureau of Land Management (BLM) serial numbers must be listed for the mining claims, mill sites, and tunnel sites for which the waiver is sought. All owners of the mining claims, mill sites, and tunnel sites and their addresses must be given. This waiver form must be signed by all the claimants or their designated agent, is original form. If an agent is designated, a notarized designation of agent, signed by all of the claimants with proper address given, must be submitted with this waiver.	affidavit of labor on or befi filing of this waiver. For a record a notice of intent to following the filing of this w 9. Mill and tunnel sites may al payment of the maintenance required to be filed by the D HOURS STATEMENT The Paperwork Reduction Act of This information is being colloci for a waiver from the payment of established in 30 U.S.C. 28f and response to this request is requi	ore the December 30th imm all other mining claims or a hold on or before the Decen raiver. Iso be listed upon this waive e fee. A notice of intent to ecomber 30th following the reamber 30th following the reamber 30th following the to to allow the BLM to do of \$100 per mining claim o the implementing regulation	acdistely following th ites warved, you min mbor 30th immodistel or and be waived fire hold for these sides i filling of this waiver. you that: termine if you qualify or site maintenance for ms at 43 CFR 3830. J			
All claim and site memors and Bureau of Land Management (BLM) serial numbers must be listed for the mining claims, mill sites, and tunnel sites for which the waiver is sought. All owners of the mining claims, mill sites, and tunnel sites and their addresses must be given. This waiver form must be signed by all the claimants or their designated agent, is original form. If an agent is designated, a notarized designation of agent, signed by all of the claimants with proper address given, must be submitted with this waiver. NOTICE/BURDEN H e Privacy Act of 1974 and the regulations in 43 CFR 2.48(d) provide that you be mished the following information in connection with the information required by a certification of waiver from rental fees. JTHORITY: 30 U.S.C. 28-28k; 43 U.S.C. 1201, 1457, 1740, and 1744; and 43	affidavit of labor on or bofi filing of this waiver. For a record a notice of intent to following the filing of this w 9. Mill and tunnel sites may al payment of the maintenance required to be filed by the D HOURS STATEMENT The Paperwork Reduction Act of This information is being collec- for a waiver from the payment of catabilished in 30 U.S.C. 208 and	ore the December 30th imm ill other mining claims or a hold on or before the Decen raiver. Iso be listed upon this waive e fee. A notice of intent to eccember 30th following the recember 30th following the recember 30th following the following the BLM to de of \$100 per mining regulation red in accordance with the int you do not have to respon	acdiately following th ites waived, you min mber 30th immediatel or and be waived from hold for these aites hold for these aites filling of this waiver. you that: stormine if you qualify r site maintenance fo as at 43 CFR 3830. / statute to obtain you ud to this, or any other			
All claim and site names and Bureau of Land Management (BLM) serial numbers must be listed for the mining claims, mill sites, and tunnel sites for which the waiver is sought. All owners of the mining claims, mill sites, and tunnel sites and their addresses must be given. This waiver form must be signed by all the claimants or their designated agent, is original form. If an agent is designated, a notarized designation of agent, signed by all of the claimants with proper address given, must be submitted with this waiver. NOTICE/BURDEN H e Privacy Act of 1974 and the regulations in 43 CFR 2.48(d) provide that you be mished the following information in connection with the information required by a certification of waiver from rontal fees. THORITY: 30 U.S.C. 28-28k; 43 U.S.C. 1201, 1457, 1740, and 1744; and 43 R 3830. UNCIPLE PURPOSE: This information is to be used to verify that the mer(s) (claimants) of a mining claim has complied with 30 U.S.C. 28f and is fitted to this form. DUTINE USE: (1) Adjudication of the claimant(s) certification of waiver from rontal fees of paying the maintenance fee often with a form. DUTINE USE: (1) Adjudication of the claimant(s) certification of waiver from required by a U.S.C. 28f. (2) Dinclosure yo be made to appropriate Federal agencies when location is made within the may also be provided to the Department of Justice or in a more specific request for patient information.	affidavit of labor on or befi filing of this waiver. For a record a notice of intent to following the filing of this w 9. Mill and tunnel sites may a payment of the maintenance required to be filed by the D HOURS STATEMENT The Paperwork Reduction Act of This information is being collect for a waiver from the payment of established in 30 U.S.C. 28f and response to this request is requi beacfit. BLM would like you to know this Federal agency-sponsored inform	ore the December 30th imm ill other mining claims or a hold on or before the Decer raiver. Iso be listed upon this waive e fee. A notice of intent to occumber 30th following the formation of the second second following the second second second for a second second second second for a second second second second second second second second second second second second second for a second second second second for any other second second second formation collection unless if dis the second second second second for any other second second second second for any other second second second for any other second second second second for any other second second second second second for any other second second second second second for any other second second second second second second for any other second se	acdiately following th ites warved, you min mber 30th immediatel or and be waived from hold for these sites i filling of this waiver. you that: termines if you qualify r site maintenance for ns at 43 CFR 3330. J statute to obtain you ad to this, or any other uplays a currently vali- rage 8 minutes (0.13) tions, gathering an m. Direct comment his form, to the U.S. t. (1004-0114) Bárcas			
All claim and site names and Bureau of Land Management (BLM) serial numbers must be listed for the mining claims, mill sites, and tunnel sites for which the waiver is sought. All owners of the mining claims, mill sites, and tunnel sites and their addresses must be given. This waiver form must be signed by all the claimants or their designated agent, is original form. If an agent is designated, a notarized designation of agent, signed by all of the claimants with proper address given, must be submitted with this waiver. NOTICE/BURDEN H e Privacy Act of 1974 and the regulations in 43 CFR 2.48(d) provide that you be mished the following information in connection with the information required by a certification of waiver from rontal fees. THORITY: 30 U.S.C. 28-28k; 43 U.S.C. 1201, 1457, 1740, and 1744; and 43 R 3830. UNCIPLE PURPOSE: This information is to be used to verify that the mer(s) (claimants) of a mining claim has complied with 30 U.S.C. 28f and is fitted to main listed on this form. DUTINE USE: (1) Adjudication of the claimant(s) certification of waiver from ronting claims listed on this form. DUTINE USE: (1) Adjudication of the claimant(s) certification of waiver from ry be made to appropriate Federal, State, or local agency, or a more the mer(s) formation for the supersonite Federal agencies when location is made within the may be made to appropriate Federal, State, or local agency, or a more to a supersonite Federal, State, or local agency, or a more of the agency in a meter of the maniferent information for an agency or the agency of the supersonite for the supersonite Federal species when location is made within the mark of the mation is a supersonite Federal species when location is made within the matery agency or a more of responsibility. (3) Information from the record and/or proceed will be transforred to the appropriate Federal, state, or local agency, or a more of the meter in agency and the meter information in agency of a meter of the meter information in agency of a meter of the mete	affidavit of labor on or bofi filing of this waiver. For a record a notice of intent to following the filing of this w 9. Mill and tunnel sites may a payment of the maintenance required to be filed by the D HOURS STATEMENT The Paperwork Reduction Act of This information is being collect for a waiver from the payment d catablished in 30 U.S.C. 28f and response to this request is requi benefit. BLM would like you to know the Federal agency-sponsored inform OME control number. Public reporting burdon for this hours) per response, including maintaining data, and completi regarding this burdon cetimate, Department of the Interior, Bu Information Collection Clearance N.W., Washington, D.C. 20240.	ore the December 30th imm ill other mining claims or a hold on or before the Decer raiver. Iso be listed upon this waive e fee. A notice of intent to occumber 30th following the formation of the second second following the second second second for a second second second second for a second second second second second second second second second second second second second for a second second second second for any other second second second formation collection unless if dis the second second second second for any other second second second second for any other second second second for any other second second second second for any other second second second second second for any other second second second second second for any other second second second second second second for any other second se	acdiately following th ites warved, you min mber 30th immediatel or and be waived from hold for these sites i filling of this waiver. you that: termines if you qualify r site maintenance for ns at 43 CFR 3330. J statute to obtain you ad to this, or any other uplays a currently vali- rage 8 minutes (0.13) tions, gathering an m. Direct comment his form, to the U.S. t. (1004-0114) Bárcas			
All claim and site names and Bureau of Land Management (BLM) serial numbura must be listed for the mining claima, mill sites, and tunnel sites for which the waiver is sought. All owners of the mining claims, mill sites, and tunnel sites and their addresses must be given. This waiver form must be signed by all the claimants or their designated agent, signed by all of the claimants with proper address given, must be submitted with this waiver. NOTICE/BURDEN H a Privacy Act of 1974 and the regulations in 43 CFR 2.48(d) provide that you be maked the following information in connection with the information required by a certification of waiver from rental fees. THORITY: 30 U.S.C. 28-28k; 43 U.S.C. 1201, 1457, 1740, and 1744; and 43 R 3330. INCIPLE PURPOSE: This information is to be used to verify that the the following information of paying the maintenance fee for the intext to perform assessment work in lies of paying the maintenance fee for the ing claimant both a mining claim has complied with 30 U.S.C. 28f and is third to perform assessment work in lies of paying the maintenance fee for the ing claimant beto on this form. MUTINE USE: (1) Adjudication of the claimant(s) certification of waiver from record will be transferred to the superoprise Federal spenoies when location is made within the may go graphic area of responsibility. (3) Information from the record and/or record will be transferred to the superoprise Federal. State, or local agency, or a mber of the public in response to a specific request for partiment information. Information may also be provided to the Department of Justice or in a coeding before a court or adjudicative body, or to Federal, State, local or righ agencies when needed for enforcement of civil or criminal codes or ticable regulations concerning title rights upon the public land. FECT OF NOT PROVIDING INFORMATION: Disclosure of this	affidavit of labor on or bofi filing of this waiver. For a record a notice of intent to following the filing of this w 9. Mill and tunnel sites may a payment of the maintenance required to be filed by the D HOURS STATEMENT The Paperwork Reduction Act of This information is being collect for a waiver from the payment d catablished in 30 U.S.C. 28f and response to this request is requi benefit. BLM would like you to know the Federal agency-sponsored inform OME control number. Public reporting burdon for this hours) per response, including maintaining data, and completi regarding this burdon cetimate, Department of the Interior, Bu Information Collection Clearance N.W., Washington, D.C. 20240.	ore the December 30th imm all other mining claims or a hold on or before the Decen vaiver. Iso be listed upon this waive e fee. A notice of intent to eccember 30th following the comber 30th following the second to allow the BLM to de of \$100 per mining claim o the implementing regulation red in accordance with the at you do not have to respon ation collection unless it dis a form is estimated to aver g time to review instruc- ing and reviewing the for or any other aspect of the reas of Land Management cofficer (WO-630), Mail St	acdiately following th ites warved, you min mber 30th immediatel or and be waived from hold for these sites i filling of this waiver. you that: termines if you qualify r site maintenance for ns at 43 CFR 3330. J statute to obtain you ad to this, or any other uplays a currently vali- rage 8 minutes (0.13) tions, gathering an m. Direct comment his form, to the U.S. t. (1004-0114) Bárcas			
All claim and site names and Bureau of Land Management (BLM) serial numbers must be listed for the mining claims, mill sites, and tunnel sites for which the waiver is sought. All owners of the mining claims, mill sites, and tunnel sites and their addresses must be given. This waiver form must be signed by all the claimants or their designated agent, in original form. If an agent is designated, a notarized designation of agent, signed by all of the claimants with proper address given, must be submitted with this waiver. NOTICE/BURDEN H Privacy Act of 1974 and the regulations in 43 CFR 2.48(d) provide that you be inhed the following information in connection with the information required by certification of waiver from rental fees. THORITY: 30 U.S.C. 28-28k; 43 U.S.C. 1201, 1457, 1740, and 1744; and 43 & 330. INCIPLE PURPOSE: This information is to be used to verify that the ter(s) (claimants) of a mining claim has complied with 30 U.S.C. 287 and is indic to perform assessments work in lists of paying the misintenance fee for the ing the maintenance fee otherwise required by 30 U.S.C. 287 and is ing the maintenance fee otherwise required by 30 U.S.C. 287 (2) Disclosure yo made to appropriate Federal agencies when location is made within the news go grapping area of rusponsibility. (3) Information from the record and/or record will be transferred to the appropriate Federal, State, or local agency, or a aber of the public in response to a specific request for patiment information. Information may also be provided to the Depatiment of Justice or in a coeding before a court or adjudicative body; or to Federal, State, local or ign agencies when needed for enforcement of civil or criminal codes or itable regulations concerning title rights upon the public land. FECT OF NOT PROVIDING INFORMATION: Disclosure of this manton is also be provided to the claimants certification of waiver in agencies when needed for enforcement of civil or criminal codes or itable regulations concerning title rights upon the public land.	affidavit of labor on or bofi filing of this waiver. For a record a notice of intent to following the filing of this w 9. Mill and tunnel sites may a payment of the maintenance required to be filed by the D HOURS STATEMENT The Paperwork Reduction Act of This information is being collect for a waiver from the payment d catablished in 30 U.S.C. 28f and response to this request is requi benefit. BLM would like you to know the Federal agency-sponsored inform OME control number. Public reporting burdon for this hours) per response, including maintaining data, and completi regarding this burdon cetimate, Department of the Interior, Bu Information Collection Clearance N.W., Washington, D.C. 20240.	ore the December 30th imm all other mining claims or a hold on or before the Decen vaiver. Iso be listed upon this waive e fee. A notice of intent to eccember 30th following the comber 30th following the second to allow the BLM to de of \$100 per mining claim o the implementing regulation red in accordance with the at you do not have to respon ation collection unless it dis a form is estimated to aver g time to review instruc- ing and reviewing the for or any other aspect of the reas of Land Management cofficer (WO-630), Mail St	acdistely following th ites waived, you miss mber 30th immediated or and be waived from bold for these sites i filling of this waiver. you that: stormine if you qualif r site meintenance for as at 43 CFR 3830. / statute to obtain you ad to this, or any other splays a currently valif rage 8 minutes (0.13 chiena, gathering an m. Direct comment his form, to the U.S. t, (1004-0114) Barea op 401 LS, 1849 C St			
All claim and site names and Bureau of Land Management (BLM) serial numbers must be listed for the mining claims, mill sites, and tunnel sites for which the waiver is sought. All owners of the mining claims, mill sites, and tunnel sites and their addresses must be given. This waiver form must be signed by all the claimants or their designated agent, in original form. If an agent is designated, a notarized designation of agent, signed by all of the claimants with proper address given, must be submitted with this waiver. NOTICE/BURDEN H Privacy Act of 1974 and the regulations in 43 CFR 2.48(d) provide that you be inhed the following information in connection with the information required by certification of warver from rental fees. THORITY: 30 U.S.C. 28-28k; 43 U.S.C. 1201, 1457, 1740, and 1744; and 43 & 330. INCIPLE PURPOSE: This information is to be used to verify that the ter(s) (claimants) of a mining claim has complied with 30 U.S.C. 28f and is indic to perform assessments work in lists of paying the misintematece fee for the ing claims listed on this form. UTINE USE: (1) Adjudication of the claimant(s) certification of waiver from ing the maintenance fee otherwise required by 30 U.S.C. 28f. (2) Disclosure / be made to appropriate Federal agencies when location is made within the news persprise area of rusponsibility. (3) Information from the record and/or record will be transferred to the appropriate Federal, State, or local agency, or a aber of the public in response to a specific request for patiment information. Information may also be provided to the Department of Justice or in a coeding before a court or adjudicative body; or to Federal, State, local or is agencies when needed for enforcement of civil or criminal codes or itable regulations concerning title rights upon the public land. FECT OF NOT PROVIDING INFORMATION: Disclosure of this rmation is required by 30 U.S.C. 28f and 43 CFR Part 3830 for those qualified mant wishing to take the small minor waiver allowed. Failure to supply the rmation is re	affidavit of labor on or bofi filing of this waiver. For a record a notice of intent to following the filing of this w 9. Mill and tunnel sites may al payment of the maintenance required to be filed by the D HOURS STATEMENT The Paperwork Reduction Act of This information is being collect for a waiver from the payment of catablished in 30 U.S.C. 28f and response to this request is requi- benefit. BLM would like you to know tha Federal agency-sponsored inform OME control number. Public reporting burdon for this hours) per response, including maintaining data, and completi regarding this burdon cetimate, Department of the Interior, Bu Information Collection Clearance N.W., Washington, D.C. 20240.	ore the December 30th imm all other mining claims or a hold on or before the Decer raiver. Iso be listed upon this waive e fee. A notice of intent to occumber 30th following the f1995 requires us to inform y ted to allow the BLM to de of \$100 per mining claim o the implementing regulation red in accordance with the at you do not have to respon ation collection unless it dis a form is estimated to aver g time to review instruc- ing and reviewing the for or any other aspect of the reass of Land Management of Officer (WO-630), Mail Sto DEFICIAL USE ONLY	acdistely following the international series of the series			
All claim and site names and Bureau of Land Management (BLM) serial numbers must be listed for the mining claims, mill sites, and tunnel sites for which the weiver is sought. All owners of the mining claims, mill sites, and tunnel sites and their addresses must be given. This waiver form must be signed by all the claimants or their designated agent, in original form. If an agent is designated, a notarized designation of agent, signed by all of the claimants with proper address given, must be submitted with this waiver. NOTICE/BURDEN H e Privacy Act of 1974 and the regulations in 43 CFR 2.48(d) provide that you be nished the following information in connection with the information required by certification of waiver from restal fees. THORITY: 30 U.S.C. 28-28k; 43 U.S.C. 1201, 1457, 1740, and 1744; and 43 R 330. INCIPLE PURPOSE: This information is to be used to verify that the mer(s) (claimante) of a mining claim has complied with 30 U.S.C. 287 and is time to perform assessment write is less of paying the manimum from the regonance from from regulations of waiver from the second paying the manimum from the regonal address in the terms of the second states of paying the manimum from the regonal address in a mining claim has complied with 30 U.S.C. 287 and is time to perform assessment work is liss of paying the manimum from the record and/or record will be transforred to the appropriate Federal agencies when location is made within the mays peopriphic area of responsibility. (3) Information from the record and/or record will be transforred to the appropriate Federal, State, or local agency, or a more of the public in response to a specific request for periment information. Information may also be provided to the Department of Justice or in a coeding before a court or adjudicative body, or to Federal, State, local or sign agencies when needed for enforcement of civil or criminal codes or liable regulations concerning title rights upon the public land.	affidavit of labor on or bofi filing of this waiver. For a record a notice of intent to following the filing of this w 9. Mill and tunnel sites may al payment of the maintenance required to be filed by the D HOURS STATEMENT The Paperwork Reduction Act of This information is being collect for a waiver from the payment of catablished in 30 U.S.C. 28f and response to this request is requi- benefit. BLM would like you to know tha Federal agency-sponsored inform OME control number. Public reporting burdon for this hours) per response, including maintaining data, and completi regarding this burdon cetimate, Department of the Interior, Bu Information Collection Clearance N.W., Washington, D.C. 20240.	ore the December 30th imm all other mining claims or a hold on or before the Decen raiver. Iso be listed upon this waive e fee. A notice of intent to occumber 30th following the fore the second second second second following the second second second ted to allow the BLM to de of \$100 per mining claim o the implementing regulation red in accordance with the at you do not have to respon ation collection unless it dis a form is estimated to aven g time to review instruc- ing and reviewing the for or any other aspect of ti- treas of Land Management e Officer (WO-630), Mail St	acdistely following the international series of the series			

1.200

UNITED STATES DEPARTMENT OF THE INTERIOR BUREAU OF LAND MANAGEMENT FORM APPROVED OMB NO. 1004-0114 MAINTENANCE FEE WAIVER CERTIFICATION Expires: November 30, 2003

SEE INSTRUCTIONS ON REVERSE

e se la companya de la companya de la companya de

Form 3830-2 (February 2003)

AMO 251

1. This small miner waiver is filed for the assessment year beginning at noon on September 1, 2007 and ending at noon on September 1, 2008

2. The undersigned and all related parties owned ten or fewer mining claims, mill, or tunnel sites located and maintained on Federal lands in the United States of America on September 1, 2007

3. The undersigned have performed the assessment work required by law for each mining claim listed prior to filing this waiver and understand that by filing this form; an affidavit of assessment work must be recorded by the December 30th following the filing of this waiver.

4. The undersigned understand that if the assessment work obligation has not yet come due under 30 U.S.C. 28 (for those claims in their first assessment year only); a notice of intent to hold reciting this condition must be recorded by the December 30th following the filing of this waiver.

5. The undersigned understand that mill and tunnel sites may also be listed upon this waiver and be waived from payment of the maintenance fee; and that a notice of intent to hold for these sites is required to be recorded by the December 30th immediately following the filing of this waiver.

6. The undersigned understand and acknowledge that pursuant to 43 U.S.C. 1212 and 18 U.S.C. 1001; the filing or recording of a false, fictitious, or fraudulent document with the Bureau of Land Management may result in a fine of up to \$250,000, a prison term not to exceed five years, or both.

7. The mining claims, mill or tunnel sites for which this waiver from payment of the maintenance fees is requested are:

AZ 9/7/0

$\begin{array}{c ccccccccccccccccccccccccccccccccccc$		CLAIM OR SITE	NAME		BLM RECORDATION S	ERIAL NUMBER
2. 3. 4. 5. 6. 7. 8. 9. 10. The owner(s) (claimants) of the above mining claims and sites are: J.F.BURKE (Owner's Name - Please Print) P.O.97 (Street or P.O. Box) CHINO VALLEY AZ. SA. MUELLER (Owner's Name - Please Print) P.O. 97 (Street or P.O. Box) CHINO VALLEY AZ. B. 86323 (City) Chino VALLEY P.O. 97 (Street or P.O. Box) CHINO VALLEY (Owner's Signature) P.O. 97 (Street or P.O. Box) (Owner's Signature) (Owner's Sign	1. GOLDEN VENTUR	RE #1			356824	
4. 5. 6. 7. 8. 9. 10. The owner(s) (claimants) of the above mining claims and sites are: J.F.BURKE (Owner's Name - Please Print) P.O.97 (Street or P.O. Box) CHINO VALLEY AZ. 86323 (City) (State) (Zip Code) S.A. MUELLER (Owner's Signature) P.O. 97 (Street or P.O. Box) CHINO VALLEY P.O.97 (Street or P.O. Box) (Owner's Signature) P.O.97 (Street or P.O. Box) CHINO VALLEY P.O.97 (Street or P.O. Box) (Street or P.O. Box)						
4. 5. 6. 7. 8. 9. 10. The owner(s) (claimants) of the above mining claims and sites are: J.F.BURKE (Owner's Name - Please Print) P.O.97 (Street or P.O. Box) CHINO VALLEY AZ. 86323 (City) ChiNO VALLEY P.O. 97 (Street or P.O. Box) CHINO VALLEY (Owner's Signature) P.O. 97 (Street or P.O. Box) CHINO VALLEY (Owner's Signature) P.O. 97 (Street or P.O. Box) CHINO VALLEY P.O. 97 (Street or P.O. Box) CHINO VALLEY (Street or P.O. Box) CHINO VALLEY (Street or P.O. Box) CHINO VALLEY (Street or P.O. Box) (Street or P.O. Box)	3.					
5. 6. 7. 7. 7. 7. 7. 7. 7. 7. 7. 7. 7. 7. 7.	4.					
6. 7. 8. 9. 10. The owner's Name - Please Print) P.O.97 (Street or P.O. Box) CHINO VALLEY P.O. 97 (Street or P.O. Box) CHINO VALLER (Owner's Name - Please Print) P.O. 97 (Street or P.O. Box) CHINO VALLEY AZ. (State) (Owner's Signature) P.O. 97 (Street or P.O. Box) CHINO VALLEY P.O. 97 (Street or P.O. Box) CHINO VALLEY P.O. 97 (Street or P.O. Box) CHINO VALLEY P.O. 97 (Street or P.O. Box) CHINO VALLEY AZ. (City) (Street or P.O. Box) CHINO VALLEY (Owner's Signature) P.O.97 (Street or P.O. Box) CHINO VALLEY (Owner's Signature) (Owner's Signature) (Owner	5.				HO	
7. X N 0 8. 9. 10. 10. 10. 10. D 0 0 11. F.BURKE 0 0 (Owner's Name - Please Print) 0 0 P.O. 97 (Street or P.O. Box) 0 (City) AZ. 86323 (City)	6.	a ta bhanna an channa an bhann an an tha an tha an ta an	2		E E	UG AZE
8. 9. 10. The owner(s) (claimants) of the above mining claims and sites are: J.F.BURKE (Owner's Name - Please Print) P.O.97 (Street or P.O. Box) CHINO VALLEY AZ. 86323 (City) S.A. MUELLER (Owner's Name - Please Print) P.O. 97 (Street or P.O. Box) CHINO VALLEY AZ. 86323 (City) Chino VALLEY AZ. 86323 (City) Chino VALLEY P.O. 97 (Street or P.O. Box) CHINO VALLEY (Owner's Signature) P.O. 97 (Street or P.O. Box) CHINO VALLEY (Owner's Signature) P.O. 97 (Street or P.O. Box) (Owner's Signature) (Owner's Signature) P.O.97 (Street or P.O. Box) (Owner's Signature) (Owner's Name - Please Print) (Owner's Name - Please Print)	7.				X	2-ST
10. Image: constraints of the above mining claims and sites are: Image: constraints of the above mining claims and sites are: I.F. BURKE (Owner's Name - Please Print) (Owner's Signature) P.O.97 (Street or P.O. Box) CHINO VALLEY AZ. 86323 (City) (State) (Zip Code) S.A. MUELLER (Owner's Name - Please Print) (Owner's Signature) P.O. 97 (Street or P.O. Box) (Owner's Signature) P.O. 97 (Street or P.O. Box) (Owner's Signature) P.O. 97 (Street or P.O. Box) (Owner's Signature) B.T. TIIMMS (Owner's Name - Please Print) (Owner's Signature) P.O.97 (Street or P.O. Box) (Owner's Signature) B.T. TIIMMS (Owner's Name - Please Print) (Owner's Signature) P.O.97 (Street or P.O. Box) (Owner's Signature) (Owner's Name - Please Print) (Owner's Signature) (Owner's Signature)	8.					VE
10. The owner(s) (claimants) of the above mining claims and sites are: J.F.BURKE (Owner's Name - Please Print) P.O.97 (Street or P.O. Box) CHINO VALLEY AZ. 86323 (City) S.A. MUELLER (Owner's Name - Please Print) P.O. 97 (Street or P.O. Box) CHINO VALLEY AZ. 86323 (City) Chino VALLEY P.O. 97 (Street or P.O. Box) CHINO VALLEY AZ. 86323 (City) Chino VALLEY P.O. 97 (Street or P.O. Box) CHINO VALLEY P.O.97 (Street or P.O. Box) (Owner's Signature) P.O.97 (Street or P.O. Box) (Owner's Signature) (Owner's	9.				ZO	
The owner(s) (claimants) of the above mining claims and sites are: 0 IT J.F.BURKE (Owner's Name - Please Print) (Owner's Signature) P.O.97 (Street or P.O. Box) CHINO VALLEY AZ. 86323 (City) (State) (Zip Code) S.A. MUELLER (Owner's Name - Please Print) (Owner's Signature) P.O. 97 (Street or P.O. Box) (Owner's Signature) P.O. 97 (Street or P.O. Box) (Owner's Signature) P.O. 97 (Street or P.O. Box) (Owner's Signature) B.T. TIMMS (State) (Covner's Signature) (Owner's Name - Please Print) (Owner's Signature) (Owner's Signature) P.O.97 (Street or P.O. Box) (Owner's Name - Please Print) (Owner's Name - Please Print) (Owner's Signature) (Owner's Signature) B.T. TIMMS (Owner's Name - Please Print) (Owner's Signature) (Street or P.O. Box) (Owner's Signature) (Owner's Signature) (Street or P.O. Box) (Owner's Name - Please Print) (Owner's Name - Please Print) (Street or P.O. Box) (Owner's Name - Please Print) (Owner's Name - Please Print)	10.	· · · · · · · · · · · · · · · · · · ·			A	
J.F.BURKE (Owner's Name - Please Print) P.O.97 (Street or P.O. Box) CHINO VALLEY AZ. 86323 (City) (State) (Zip Code) S.A. MUELLER (Owner's Name - Please Print) (Owner's Signature) P.O. 97 (Street or P.O. Box) (Owner's Signature) P.O. 97 (Street or P.O. Box) (Owner's Signature) P.O. 97 (Street or P.O. Box) (Owner's Signature) B.T. TIMMS (Street or P.O. Box) (Owner's Signature) P.O.97 (Street or P.O. Box) (Owner's Signature) (Street or P.O. Box) (Owner's Signature) (Owner's Signature) B.T. TIMMS (Owner's Name - Please Print) (Owner's Signature) P.O.97 (Street or P.O. Box) (Owner's Signature) (Street or P.O. Box) (Owner's Signature) (Owner's Signature)	The owner(s) (claimants) of th	e above mining claims a	nd sites are:			
P.O.97 (Street or P.O. Box) CHINO VALLEY AZ. 86323 (City) (State) (Zip Code) S.A. MUELLER (Owner's Name - Please Print) (Owner's Signature) P.O. 97 (Street or P.O. Box) (Owner's Signature) CHINO VALLEY AZ. 86323 CHINO VALLEY AZ. 86323 CHINO VALLEY AZ. 86323 CHINO VALLEY AZ. 86323 (City) (State) (Zip Code) B.T. TIMMS (Owner's Name - Please Print) Manual and the print of	J.F.BURKE				A	
(Street or P.O. Box) CHINO VALLEY AZ. 86323 (City) (State) (Zip Code) S.A. MUELLER (Owner's Name - Please Print) (Owner's Signature) P.O. 97 (Street or P.O. Box) (Owner's Signature) CHINO VALLEY AZ. 86323 (City) (Street or P.O. Box) (Owner's Signature) B.T. TIMMS (Owner's Name - Please Print) (Owner's Signature) P.O.97 (Street or P.O. Box) (Owner's Signature) (Street or P.O. Box) (Owner's Signature) (Owner's Signature) (Street or P.O. Box) (Owner's Signature) (Owner's Signature)	(Owner's	s Name - Please Print)			(Owner's Signature)	
CHINO VALLEY AZ. 86323 (City) (State) (Zip Code) S.A. MUELLER Mane - Please Print) Mane - Please Print) P.O. 97 (Owner's Name - Please Print) (Owner's Signature) P.O. 97 AZ. 86323 CHINO VALLEY AZ. 86323 (City) AZ. 86323 (City) AZ. 86323 (City) (State) (Zip Code) B.T. TIMMS (Owner's Name - Please Print) (Owner's Signature) P.O.97 (Owner's Name - Please Print) Mane - Please Print) P.O.97 (Street or P.O. Box) Output Code) Mathematical Code Mathematical Code Mathematical Code (Street or P.O. Box) Openational Code Mathematical Code Output Code Mathematical Code Mathematical Code (Street or P.O. Box) Openational Code Mathematical Code Obstance Openational Code Mathematical Code Output Code Mathematical Code Mathematical Code (Street or P.O. Box) Openational Code Mathematical Code (Street or P.O	P.O.97			_		
(City) (State) (Zip Code) S.A. MUELLER State) State (Owner's Name - Please Print) (Owner's Signature) P.O. 97 (Owner's Signature) (Street or P.O. Box) (Owner's Signature) CHINO VALLEY AZ. 86323 (City) (State) (Zip Code) B.T. TIMMS (Owner's Name - Please Print) (Owner's Signature) P.O.97 (Street or P.O. Box) (Owner's Signature) (Street or P.O. Box) 00000 (Owner's Signature)	(St	· ·		15		
S.A. MUELLER (Owner's Name - Please Print) P.O. 97 (Street or P.O. Box) CHINO VALLEY AZ. 86323 (City) AZ. 86323 (City) (State) (Zip Code) B.T. TIMMS (Owner's Name - Please Print) P.O.97 (Street or P.O. Box) (Street or P.O. Box) (Street or P.O. Box) (Street or P.O. Box) (Street or P.O. Box) (Owner's Signature) (Owner's Name - Please Print) (Owner's Name - Please Pleas	CHINO VALLEY					
(Owner's Name - Please Print) P.O. 97 (Street or P.O. Box) CHINO VALLEY AZ. 86323 (City) AZ. 86323 (City) (State) (Zip Code) B.T. TIMMS (Owner's Name - Please Print) P.O.97 (Street or P.O. Box) (Street or P.O. Box) (Street or P.O. Box) (Street or P.O. Box) (Street or P.O. Box)	(City)	(State)	(Zip Code)	-		
(Owner's Name - Please Print) P.O. 97 (Owner's Signature) (Street or P.O. Box) CHINO VALLEY AZ. 86323 (City) AZ. 86323 (Owner's Name - Please Print) Mathematical Street Mathematical Street P.O.97 (Owner's Name - Please Print) Mathematical Street Mathematical Street (Street or P.O. Box) Occord Mathematical Street Mathematical Street O.97 (Street or P.O. Box) Occord Mathematical Street Mathematical Street OUCCO OUCCO OUCCO OUCCO Mathematical Street Mathematical Street				CR	Beest	
P.O. 97 (Street or P.O. Box) <u>CHINO VALLEY</u> <u>AZ.</u> <u>86323</u> (City) <u>AZ.</u> <u>86323</u> (City) <u>AZ.</u> <u>86323</u> (Zip Code) B.T. TIMMS (Owner's Name - Please Print) P.O.97 (Street or P.O. Box) (Street or P.O. Box) (Street or P.O. Box) (Street or P.O. Box)				T	sawat	2
(Street or P.O. Box) <u>CHINO VALLEY</u> <u>AZ.</u> <u>86323</u> (City) <u>AZ.</u> <u>86323</u> (Zip Code) <u>B.T. TIMMS</u> (Owner's Name - Please Print) <u>P.O.97</u> (Street or P.O. Box) <u>COvner's Signature</u> <u>AZ.</u> <u>86323</u> (Zip Code) <u>AZ.</u> <u>86323</u> (Zip Code) <u>AZ.</u> <u>86323</u> (Zip Code) <u>AZ.</u> <u>86323</u> (Zip Code) <u>AZ.</u> <u>86323</u> (Zip Code) <u>AZ.</u> <u>86323</u> (Zip Code) <u>AZ.</u> <u>86323</u> <u>(Zip Code)</u> <u>AZ.</u> <u>86323</u> <u>(Zip Code)</u> <u>AZ.</u> <u>86323</u> <u>(Zip Code)</u> <u>AZ.</u> <u>86323</u> <u>(Zip Code)</u> <u>AZ.</u> <u>86323</u> <u>(Zip Code)</u> <u>AZ.</u> <u>86323</u> <u>(Zip Code)</u> <u>AZ.</u> <u>86323</u> <u>(Zip Code)</u> <u>(D. Code)</u> <u></u>		s Name - Please Print)		0	(Owner's Signature)	
CHINO VALLEY AZ. 86323 (City) (State) (Zip Code) B.T. TIMMS Manual of the code (Owner's Name - Please Print) P.O.97 (Street or P.O. Box) ACK month of the code (Street or P.O. Box) BCODO				_		
(City) (State) (Zip Code) B.T. TIMMS (Owner's Name - Please Print) B.T. TIMMS (Owner's Name - Please Print) (Owner's Signature) P.O.97 (Owner's Signature) (Street or P.O. Box) (Owner's Signature)	(St	reet or P.O. Box)				
B.T. TIMMS (Owner's Name - Please Print) P.O.97 (Street or P.O. Box) (Street or P.O. Box) (Street or P.O. Box) (Owner's Signature) (Owner's Signature) (Owner's Signature) (Owner's Signature) (Owner's Name - Please Print) (Owner's Name - Please P			86323	_		
(Owner's Name - Please Print) P.O.97 (Street or P.O. Box) (Street or P.O. Box) (Stre	(City)	(State)	(Zip Code)	A		
(Owner's Name - Please Print) P.O.97 (Street or P.O. Box) (Street or P.O. Box) (Street or P.O. Box) (Street or P.O. Box) (Street or P.O. Box)	BT TIMMS			Burn	6.1 .1	
P.O.97 (Street or P.O. Box) ACK nouladged Deterement		Name - Please Print)		- finge	(Owner's Signature)	2
(Street or P.O. Box) 640 J.F. Barken MA	•	,,,,,,,,,,,,,,,,,,,,,,,,,,,,,,,,,,,,,,,		Hornon	1 magal Deta	reme on
		reet or P.O. Box)		Lint		1
			86323	DY J.F.	survey for the	~ 111/2 ×
(City) (State) (Zip Code) (City)	CHINO VALLEY				Could	alloal
(Continued on reverse)		(5446)	(~~~~~~~~~~~~~~~~~~~~~~~~~~~~~~~~~~~~~~~
					ANDREA M	CONALD
OFFICIAL SEAL ANDREA MACDONALD				An other R. Householder and Providence of the second second second second second second second second second se	NOTARY PUBLIC -	State of Arizona
ANDREA MacDONALD					YAVAPALO	COUNTY
ANDREA MacDONALD NOTARY PUBLIC - State of Arizona YAVAPAI COLINITY		and the second s	al la		My Comm. Expire	s May 7, 2011

		1.0.	
(Owner's Name - Please Print)	(Own	er's Signature)	86323
(Street or P.O. Box)	(City)	(State)	(Zip Code)
(Owner's Name - Please Print)	(Own	er's Signature)	
(Street or P.O. Box)	(City)	(State)	(Zip Code)
(Owner's Name - Please Print)	(Own	er's Signature)	
(Street or P.O. Box)	(City)	(State)	(Zip Code)
(Owner's Name - Please Print)	(Own	er's Signature)	
(Street or P.O. Box)	(City)	(State)	(Zip Code)
INSTR	UCTIONS	en an	
 This certification is made under the provisions of § 1744 of Title 43 and § 28-28k of Title 30 of the United States Code; and the regulations thereunder (43 CFR Part 3830). The claimant(s) must fill in the dates in paragraph 1 for the beginning and ending of the assessment year for which this waiver is sought. The claimant(s) must fill in the date in paragraph 2 for the beginning of the assessment year for which this waiver is sought. All claim and site names and Bureau of Land Management (BLM) serial numbers must be listed for the mining claims, mill sites, and tunnel sites for which the waiver is sought. All owners of the mining claims, mill sites, and tunnel sites for which the waiver is sought. All owners of the mining claims, mill sites, and tunnel sites and their addresses must be given. This waiver form must be signed by all the claimants or their designated agent, in original form. If an agent is designated, a notarized designated agent, signed by all of the claimants with proper address given, must be submitted with this waiver. 	 assessment year in the BLM Starccorded, or the waiver cannot b waiver for the assessment year 1999, you must qualify for and 1999 in the proper BLM State O 8. For all mining claims which raffidavit of labor on or before the filing of this waiver. For all or record a notice of intent to hold following the filing of this waived 9. Mill and tunnel sites may also be payment of the maintenance for required to be filed by the Decempton of the state of the state	e granted by the BLM. 2000, which begins at 1 file for a waiver no la ffice). equire assessment work the December 30th imm ther mining claims or at on or before the Deces ar.	(Example: to obtain noon on September ter than September , you must record ediately following (ites waived, you min aber 30th immediat er and be waived for hold for fisse sites
Y NOTICE/BURDEN I	HOURS STATEMENT		
	The Paperwork Reduction Act of 199 This information is being collected	to allow the BLM to de	termine if you qual r site maintenance i ns at 43 CFR 3830.
The Privacy Act of 1974 and the regulations in 43 CFR 2.48(d) provide that you be furnished the following information in connection with the information required by this certification of waiver from rental fees.	for a waiver from the payment of \$ established in 30 U.S.C. 28f and the	implementing regulation	
furnished the following information in connection with the information required by this certification of waiver from rental fees. AUTHORITY: 30 U.S.C. 28-28k; 43 U.S.C. 1201, 1457, 1740, and 1744; and 43 CFR 3830. PRINCIPLE PURPOSE: This information is to be used to verify that the	response to this request is required benefit. BLM would like you to know that yo	in accordance with the	d to this, or any oth
furnished the following information in connection with the information required by this certification of waiver from rental fees. AUTHORITY: 30 U.S.C. 28-28k; 43 U.S.C. 1201, 1457, 1740, and 1744; and 43 CFR 3830. PRINCIPLE PURPOSE: This information is to be used to verify that the owner(a) (claimants) of a mining claim has complied with 30 U.S.C. 28f and is entitled to perform assessment work in lieu of paying the maintenance fee for the mining claims listed on this form. ROUTINE USE: (1) Adjudication of the claimant(s) certification of waiver from paying the maintenance fee otherwise required by 30 U.S.C. 28f. (2) Disclosure may be made to appropriate Federal agencies when location is made within the agency's geographic area of responsibility. (3) Information from the record and/or the record will be transferred to the appropriate Federal, State, or local agency, or a member of the public in response to a specific request for pertinent information. (4) Information may also be provided to the Department of Justice or in a proceeding before a court or adjudicative body: or to Federal, State, local or	response to this request is required benefit.	in accordance with the ou do not have to respon a collection unless it dis rm is estimated to aver ime to review instru- and reviewing the for any other aspect of the of Land Management	d to this, or any oth plays a currently va rage 8 minutes (0.1 ctions, gathering a m. Direct comme his form, to the UL (1004-0114) Bár
furnished the following information in connection with the information required by this certification of waiver from rental fees. AUTHORITY: 30 U.S.C. 28-28k; 43 U.S.C. 1201, 1457, 1740, and 1744; and 43 CFR 3830. PRINCIPLE PURPOSE: This information is to be used to verify that the owner(s) (claimants) of a mining claim has complied with 30 U.S.C. 28f and is entitled to perform assessment work in lieu of paying the maintenance fee for the mining claims listed on this form. ROUTINE USE: (1) Adjudication of the claimant(s) certification of waiver from paying the maintenance fee otherwise required by 30 U.S.C. 28f. (2) Disclosure may be made to appropriate Federal agencies when location is made within the agency's geographic area of responsibility. (3) Information from the record and/or the record will be transferred to the appropriate Federal, State, or local agency, or a member of the public in response to a specific request for pertinent information.	response to this request is required benefit. BLM would like you to know that yy Federal agency-sponsored informatio OMB control number. Public reporting burden for this fo hours) per response, including to maintaining data, and completing regarding this burden estimate, or Department of the Interior, Burea Information Collection Clearance Of N.W., Washington, D.C. 20240.	in accordance with the ou do not have to respon a collection unless it dis rm is estimated to aver ime to review instru- and reviewing the for any other aspect of the of Land Management	d to this, or any oth plays a currently va rage 8 minutes (0.1 ctions, gathering a m. Direct comme his form, to the UL (1004-0114) Bár
furnished the following information in connection with the information required by this certification of waiver from rental fees. AUTHORITY: 30 U.S.C. 28-28k; 43 U.S.C. 1201, 1457, 1740, and 1744; and 43 CFR 3830. PRINCIPLE PURPOSE: This information is to be used to verify that the owner(a) (claimants) of a mining claim has complied with 30 U.S.C. 28f and is entitled to perform assessment work in lieu of paying the maintenance fee for the mining claims listed on this form. ROUTINE USE: (1) Adjudication of the claimant(s) certification of waiver from paying the maintenance fee otherwise required by 30 U.S.C. 28f. (2) Disclosure may be made to appropriate Federal agencies when location is made within the agency's geographic area of responsibility. (3) Information from the record and/or the record will be transferred to the appropriate Federal, State, or local agency, or a member of the public in response to a specific request for pertinent information. (4) Information may also be provided to the Department of Justice or in a proceeding before a court or adjudicative body; or to Federal, State, local or foreign agencies when needed for enforcement of civil or criminal codes or	response to this request is required benefit. BLM would like you to know that yo Federal agency-sponsored informatio OMB control numbor. Public reporting burden for this for hours) per response, including to maintaining data, and completing regarding this burden estimate, or Department of the Interior, Bureas Information Collection Clearance Of N.W., Washington, D.C. 20240. FOR OFF	in accordance with the ou do not have to respon in collection unless it dis rm is estimated to aver ime to review instruc- and reviewing the fon any other aspect of the of Land Management ficer (WO-630), Mail St	d to this, or any oth plays a currently va rage 8 minutes (0.1 stions, gathering a m. Direct comme his form, to the U t, (1004-0114) Burr op 401 LS, 1849 CS

ald wante .

-

.

.

Form 3830-2 UNITED STATES (February 2003) DEPARTMENT OF THE INTERIOR BUREAU OF LAND MANAGEMENT FORM APPROVED OMB NO. 1004-0114 MAINTENANCE FEE WAIVER CERTIFICATION Expires: November 30, 2003 SEE INSTRUCTIONS ON REVERSE 1. This small miner waiver is filed for the assessment year beginning at noon on September 1, 2007 and ending at noon on September 1, 2009 2. The undersigned and all related parties owned ten or fewer mining claims, mill, or tunnel sites located and maintained on Federal lands in the United States of America on September 1, 2007

3. The undersigned have performed the assessment work required by law for each mining claim listed prior to filing this waiver and understand that by filing this form; an affidavit of assessment work must be recorded by the December 30th following the filing of this waiver.

4. The undersigned understand that if the assessment work obligation has not yet come due under 30 U.S.C. 28 (for those claims in their first assessment year only); a notice of intent to hold reciting this condition must be recorded by the December 30th following the filing of this waiver.

5. The undersigned understand that mill and tunnel sites may also be listed upon this waiver and be waived from payment of the maintenance fee; and that a notice of intent to hold for these sites is required to be recorded by the December 30th immediately following the filing of this waiver.

6. The undersigned understand and acknowledge that pursuant to 43 U.S.C. 1212 and 18 U.S.C. 1001; the filing or recording of a false, fictitious, or fraudulent document with the Bureau of Land Management may result in a fine of up to \$250,000, a prison term not to exceed five years, or both.

7. The mining claims, mill or tunnel sites for which this waiver from payment of the maintenance fees is requested are:

es a l'estate de la construcción de

	CLAIM OR SITE NAME		BLM RECORDATION SERIAL NUMBER		
1. STONS ROOST #	1& 2			356823	
2.					
3.					
4.	teriti di nan de la constante di la constante d				8.L
5.				H	E E
6.	ang ini ang			EN EN	ALC ARE
7.				×.	N. SE
8.				AR	ATI
9.		an a na an		ZONA	· • • • •
10.				MA	8F
The owner(s) (claimants) of th J.F. BURKE	e above mining claims	and sites are:	·		un m
(Owner's	s Name - Please Print)		2	(Owner's Signature)	
P.O.97					
	reet or P.O. Box)	86323	-8		
CHINO VALLEY (City)	AZ. (State)	(Zip Code)	5.00 State	1 1	
S.A. MUELLER			SH	MEss S	har
	s Name - Please Print)	,	Jest.	(Owner's Signature)	
P.O.97	reet or P.O. Box)				
CHINO VALLEY (City)	$\frac{AZ}{(\text{State})}$	86323 (Zip Code)			
(Owner's	Name - Please Print)		Antennelle	(Owner's Signature)	mine on
(Str	eet or P.O. Box)		by J.F.K	(Owner's Signature) adged Dlfor barke f	10/
(City)	(State)	(Zip Code)	ł	Allfle	21 Cleand
(Continued on reverse)					
				ANDRE NOTARY F	FFICIAL SEAL EA MacDONALD PUBLIC - State of Arizona AVAPAI COUNTY

DIE

My Comm. Expires May 7, 2011

(Owned Name Blace Dist)		(Owner's Signature)	
(Owner's Name - Please Print)		(Owner's Signature)	86323
(Street or P.O. Box)	(City)	(State)	(Zip Co
		(Owner's Signature)	tenter en
(Owner's Name - Please Print)		(Owner's Signature)	
(Street or P.O. Box)	(City)	(State)	(Zip Co
(Owner's Name - Please Print)		(Owner's Signature)	
(Street or P.O. Box)	(City)	(State)	(Zip Co
(Owner's Name - Please Print)		(Owner's Signature)	
(Owner's Name - Flease Flint)		(Owner's Digitatio)	
(Street or P.O. Box)	(City)	(State)	(Zip Co
INSTR	UCTIONS		
1. This certification is made under the provisions of § 1744 of Title 43 and § 28- 28k of Title 30 of the United States Code; and the regulations thereunder (43	assessment year in the	iled no later than September BLM State Office where the m	nining claims or s
CFR Part 3830). 2. The claimant(s) must fill in the dates in paragraph 1 for the beginning and	waiver for the assessm	cannot be granted by the BLM ent year 2000, which begins a	t noon on Senter
ending of the assessment year for which this waiver is sought	1999, you must qualify	y for and file for a waiver no	later than Septer
ending of the assessment year for which this waiver is sought. 3. The claimant(s) must fill in the date in paragraph 2 for the beginning of the	1999, you must qualify 1999 in the proper BLN	y for and file for a waiver no A State Office).	later than Septer
ending of the assessment year for which this waiver is sought.	1999, you must qualify 1999 in the proper BLN 8. For all mining claims affidavit of labor on or	y for and file for a waiver no A State Office). which require assessment wor before the December 30th im	later than Septer rk, you must re- umediately follow
 ending of the assessment year for which this waiver is sought. 3. The claimant(s) must fill in the date in paragraph 2 for the beginning of the assessment year for which this waiver is sought. 4. All claim and site names and Bureau of Land Management (BLM) scrial numbers must be listed for the mining claims, mill sites, and tunnel sites for which the waiver is sought. 	1999, you must qualify 1999 in the proper BLN 8. For all mining claims affidavit of labor on or filing of this waiver.	y for and file for a waiver no A State Office). which require assessment wor r before the December 30th im For all other mining claims or to hold on or before the Dec	later than Septer rk, you must rec mediately follow aites waived, yo
 ending of the assessment year for which this waiver is sought. 3. The claimant(s) must fill in the date in paragraph 2 for the beginning of the assessment year for which this waiver is sought. 4. All claim and site names and Bureau of Land Management (BLM) serial numbers must be listed for the mining claims, mill sites, and tunnel sites for which the waiver is sought. 5. All owners of the mining claims, mill sites, and tunnel sites and their addresses must be given. 	1999, you must qualify 1999 in the proper BLN 8. For all mining claims affidavit of labor on or filing of this waiver. I record a notice of inten following the filing of t	y for and file for a waiver no 4 State Office). which require assessment wor before the December 30th im For all other mining claims or at to hold on or before the Dece his waiver.	later than Septer rk, you must re- mediately follow sites waived, yo cember 30th imme
 ending of the assessment year for which this waiver is sought. 3. The claimant(s) must fill in the date in paragraph 2 for the beginning of the assessment year for which this waiver is sought. 4. All claim and site names and Bureau of Land Management (BLM) serial numbers must be listed for the mining claims, mill sites, and tunnel sites for which the waiver is sought. 5. All owners of the mining claims, mill sites, and tunnel sites and their 	 1999, you must qualify 1999 in the proper BLN 8. For all mining claims affidavit of labor on or filing of this waiver. I record a notice of inten following the filing of the following the filing of the second second	y for and file for a waiver no A State Office). which require assessment wor r before the December 30th im For all other mining claims or to hold on or before the Dec	later than Septer rk, you must re- mediately follow aites waived, yo cember 30th imme iver and be waive to hold for these
 ending of the assessment year for which this waiver is sought. 3. The claimant(s) must fill in the date in paragraph 2 for the beginning of the assessment year for which this waiver is sought. 4. All claim and site names and Bureau of Land Management (BLM) serial numbers must be listed for the mining claims, mill sites, and tunnel sites for which the waiver is sought. 5. All owners of the mining claims, mill sites, and tunnel sites and their addresses must be given. 6. This waiver form must be signed by all the claimants or their designated agent, in original form. If an agent is designated, a notarized designation of agent, signed by all of the claimants with proper address given, must be submitted with this waiver. 	 1999, you must qualify 1999 in the proper BLN 8. For all mining claims affidavit of labor on or filing of this waiver. I record a notice of inten following the filing of the following the filing of the second second	y for and file for a waiver no I State Office). which require assessment wor before the December 30th im For all other mining claims or it to hold on or before the Dec his waiver. ay also be listed upon this wai nance fee. A notice of intent	later than Septer rk, you must re- mediately follow aites waived, yo cember 30th imme iver and be waive to hold for these
 ending of the assessment year for which this waiver is sought. 3. The claimant(s) must fill in the date in paragraph 2 for the beginning of the assessment year for which this waiver is sought. 4. All claim and site names and Bureau of Land Management (BLM) serial numbers must be listed for the mining claims, mill sites, and tunnel sites for which the waiver is sought. 5. All owners of the mining claims, mill sites, and tunnel sites and their addresses must be given. 6. This waiver form must be signed by all the claimants or their designated agent, in original form. If an agent is designated, a notarized designation of agent, signed by all of the claimants with proper address given, must be submitted with this waiver. 7. MOTICE/BURDEN The Privacy Act of 1974 and the regulations in 43 CFR 2.48(d) provide that you be furnished the following information in connection with the information required by this certification of waiver from rental fees. 	1999, you must qualify 1999 in the proper BLN 8. For all mining claims affidavit of labor on or filing of this waiver. I record a notice of inten- following the filing of the 9. Mill and tunnel sites m payment of the mainten- required to be filed by the HOURS STATEMENT The Paperwork Reduction A This information is being c for a waiver from the paym established in 30 US C 2018	y for and file for a waiver no 4 State Office). which require assessment wor before the December 30th im For all other mining claims or it to hold on or before the Dece his waiver. ay also be listed upon this wai nance fee. A notice of intent the he December 30th following the lock of 1995 requires us to inform ollected to allow the BLM to of nent of \$100 per mining claims F and the implementmer resultation	later than Septer rk, you must rec mediately follow sites waived, yo eember 30th imme iver and be waive to hold for these is filing of this wa n you that: determine if you or site maintena ions at 43 CFR 3:
 ending of the assessment year for which this waiver is sought. 3. The claimant(s) must fill in the date in paragraph 2 for the beginning of the assessment year for which this waiver is sought. 4. All claim and site names and Bureau of Land Management (BLM) serial numbers must be listed for the mining claims, mill sites, and tunnel sites for which the waiver is sought. 5. All owners of the mining claims, mill sites, and tunnel sites and their addresses must be given. 6. This waiver form must be signed by all the claimants or their designated agent, in original form. If an agent is designated, a notarized designation of agent, signed by all of the claimants with proper address given, must be submitted with this waiver. 7. MOTICE/BURDEN The Privacy Act of 1974 and the regulations in 43 CFR 2.48(d) provide that you be furnished the following information in connection with the information required by this certification of waiver from rental fees. AUTHORITY: 30 U.S.C. 28-28k; 43 U.S.C. 1201, 1457, 1740, and 1744; and 43 CFR 3830. 	1999, you must qualify 1999 in the proper BLN 8. For all mining claims affidavit of labor on or filing of this waiver. I record a notice of inten following the filing of the 9. Mill and tunnel sites m payment of the mainten required to be filed by the HOURS STATEMENT The Paperwork Reduction A This information is being c for a waiver from the paym established in 30 U.S.C. 280 response to this request is in benefit.	y for and file for a waiver no 4 State Office). which require assessment wor before the December 30th im For all other mining claims or it to hold on or before the Dece- his waiver. ay also be listed upon this wai- nance fee. A notice of intent the he December 30th following the location of 1995 requires us to inform ollected to allow the BLM to or- nent of \$100 per mining regular required in accordance with the	later than Septer rk, you must re- mediately follow sites waived, yo exmber 30th imme iver and be waive to hold for these e filing of this wa a you that: determine if you or site maintena ions at 43 CFR 3: he statute to obta
 ending of the assessment year for which this waiver is sought. 3. The claimant(s) must fill in the date in paragraph 2 for the beginning of the assessment year for which this waiver is sought. 4. All claim and site names and Bureau of Land Management (BLM) serial numbers must be listed for the mining claims, mill sites, and tunnel sites for which the waiver is sought. 5. All owners of the mining claims, mill sites, and tunnel sites and their addresses must be given. 6. This waiver form must be signed by all the claimants or their designated agent, in original form. If an agent is designated, a notarized designation of agent, signed by all of the claimants with proper address given, must be submitted with this waiver. 7. The Privacy Act of 1974 and the regulations in 43 CFR 2.48(d) provide that you be furnished the following information in connection with the information required by this certification of waiver from rental fees. AUTHORITY: 30 U.S.C. 28-28k; 43 U.S.C. 1201, 1457, 1740, and 1744; and 43 CFR 3830. PRINCIPLE PURPOSE: This information is to be used to verify that the owner(s) (claimants) of a mining claim has complied with 30 U.S.C. 28f and is entitled to perform assessment work in lieu of paying the maintenance fee for the 	 1999, you must qualify 1999 in the proper BLN 8. For all mining claims affidavit of labor on or filing of this waiver. I record a notice of inten following the filing of the second seco	y for and file for a waiver no A State Office). which require assessment wor before the December 30th im For all other mining claims or it to hold on or before the Dece his waiver. ay also be listed upon this wai nance fee. A notice of intent the he December 30th following the loct of 1995 requires us to inform ollected to allow the BLM to of nent of \$100 per mining regulative required in accordance with the w that you do not have to respon formation collection unless it do	later than Septer rk, you must rec mediately follow sites waived, you ember 30th imme iver and be waive to hold for these to filing of this wa in you that: determine if you or site maintena ions at 43 CFR 33 ac statute to obta ond to this, or any displays a current
 ending of the assessment year for which this waiver is sought. 3. The claimant(s) must fill in the date in paragraph 2 for the beginning of the assessment year for which this waiver is sought. 4. All claim and site names and Bureau of Land Management (BLM) scrial numbers must be listed for the mining claims, mill sites, and tunnel sites for which the waiver is sought. 5. All owners of the mining claims, mill sites, and tunnel sites and their addresses must be given. 6. This waiver form must be signed by all the claimants or their designated agent, in original form. If an agent is designated, a notarized designation of agent, signed by all of the claimants with proper address given, must be submitted with this waiver. 7. The Privacy Act of 1974 and the regulations in 43 CFR 2.48(d) provide that you be furnished the following information in connection with the information required by this certification of waiver from rental fees. AUTHORITY: 30 U.S.C. 28-28k; 43 U.S.C. 1201, 1457, 1740, and 1744; and 43 CFR 3830. PRINCIPLE PURPOSE: This information is to be used to verify that the owner(s) (claimants) of a mining claim has complied with 30 U.S.C. 28f and is entitled to perform assessment work in lieu of paying the maintenance fee for the mining claim has complied with 30 U.S.C. 20 is closure may be made to appropriate Federal geneties when location is made within the agency's geographic area of responsibility. (3) Information from the record and/or the record will be transferred to the appropriate Federal, State, or local agency, or a member of the public in response to a specific request for pertinent information. 	1999, you must qualify 1999 in the proper BLN 8. For all mining claims affidavit of labor on or filing of this waiver. I record a notice of inten- following the filing of the 9. Mill and tunnel sites m payment of the mainten- required to be filed by the HOURS STATEMENT The Paperwork Reduction A This information is being c for a waiver from the paym established in 30 U.S.C. 281 response to this request is the benefit. BLM would like you to kno Federal agency-sponsored in OMB control number. Public reporting burden for hours) per response, incl- maintaining data, and com- regarding this burden estin	y for and file for a waiver no 4 State Office). which require assessment wor- before the December 30th im For all other mining claims or it to hold on or before the Dec- his waiver. ay also be listed upon this wai- nance fee. A notice of intent the he December 30th following the Act of 1995 requires us to inform ollected to allow the BLM to or- nent of \$100 per mining regularit required in accordance with the w that you do not have to respon- aformation collection unless it of r this form is estimated to av- luding time to review instr- mate, or any other aspect of , Burcau of Land Manageme	later than Septer rk, you must rec mediately follow aitee waived, yo eember 30th imme iver and be waive to hold for these e filing of this wa n you that: determine if you or site maintena ions at 43 CFR 33 he statute to obta ord to this, or any displays a current verage 8 minutes uctions, gatheris form. Direct cot this form, to th
 ending of the assessment year for which this waiver is sought. 3. The claimant(s) must fill in the date in paragraph 2 for the beginning of the assessment year for which this waiver is sought. 4. All claim and site names and Bureau of Land Management (BLM) scrial numbers must be listed for the mining claims, mill sites, and tunnel sites for which the waiver is sought. 5. All owners of the mining claims, mill sites, and tunnel sites and their addresses must be given. 6. This waiver form must be signed by all the claimants or their designated agent, in original form. If an agent is designated, a notarized designation of agent, signed by all of the claimants with proper address given, must be submitted with this waiver. 7. MOTICE/BURDEN IT he Privacy Act of 1974 and the regulations in 43 CFR 2.48(d) provide that you be furnished the following information in connection with the information required by this certification of waiver from rental fees. AUTHORITY: 30 U.S.C. 28-28k; 43 U.S.C. 1201, 1457, 1740, and 1744; and 43 CFR 3830. PRINCIPLE PURPOSE: This information is to be used to verify that the owner(s) (claimants) of a mining claim has complied with 30 U.S.C. 28f and is entitled to perform assessment work in lieu of paying the maintenance fee for the mining claims listed on this form. ROUTINE USE: (1) Adjudication of the claimant(s) certification of waiver from paying the maintenance fee otherwise required by 30 U.S.C. 28f. (2) Disclosure may be made to appropriate Federal agencies when location is made within the agency's geographic area of responsibility. (3) Information from the record addor the record addor the agency's geographic area of response to a specific request for pertinent information. (4) Information may also be provided to the Department of Justice or in a proceeding before a court or adjudicative body; or to Federal, State, local or foreign agencies when needed for enforcement of civil or criminal codes or	 1999, you must qualify 1999 in the proper BLN 8. For all mining claims affidavit of labor on or filing of this waiver. In record a notice of intenfollowing the filing of the second second	y for and file for a waiver no 4 State Office). which require assessment wor- before the December 30th im For all other mining claims or it to hold on or before the Dec- his waiver. ay also be listed upon this wai- nance fee. A notice of intent the he December 30th following the Act of 1995 requires us to inform ollected to allow the BLM to or- nent of \$100 per mining regularit required in accordance with the w that you do not have to respon- aformation collection unless it of r this form is estimated to av- luding time to review instr- mate, or any other aspect of , Burcau of Land Manageme	later than Septer rk, you must rec unadiately follow ember 30th imme iver and be waived, yo wenter 30th imme iver and be waived to hold for these to site mainten to a site mainten to the hold for the to hold for these to a site mainten the site of hold for the hold for the hold for the hold for the hold for the hold for the hold for the hold for the hold for the hold for the hold for the hold for the hold for the hold for hold for the hold for the hold for the hold for the hold for h
 ending of the assessment year for which this waiver is sought. 3. The claimant(s) must fill in the date in paragraph 2 for the beginning of the assessment year for which this waiver is sought. 4. All claim and site names and Bureau of Land Management (BLM) serial numbers must be listed for the mining claims, mill sites, and tunnel sites for which the waiver is sought. 5. All owners of the mining claims, mill sites, and tunnel sites and their addresses must be given. 6. This waiver form must be signed by all the claimants or their designated agent, in original form. If an agent is designated, a notarized designation of agent, signed by all of the claimants with proper address given, must be submitted with this waiver. 7. The Privacy Act of 1974 and the regulations in 43 CFR 2.48(d) provide that you be furnished the following information in connection with the information required by this certification of waiver from rental fees. AUTHORITY: 30 U.S.C. 28-28k; 43 U.S.C. 1201, 1457, 1740, and 1744; and 43 CFR 3830. PRINCIPLE PURPOSE: This information is to be used to verify that the owner(s) (claimants) of a mining claim has complied with 30 U.S.C. 28f and is entitled to perform assessment work in lieu of paying the maintenance fee of the mining claims listed on this form. ROUTINE USE: (1) Adjudication of the claimant(s) certification of waiver from paying the maintenance fee otherwise required by 30 U.S.C. 28f. (2) Disclosure may be made to spropriste Federal agencies when location is made within the agency's geographic area of responsibility. (3) Information form the record and/or the record will be transferred to the appropriste Federal, State, or local agency, or a member of the public in response to a specific request for pertinent information. (4) Information may also be provided to the Department of Justice or in a proceeding before a court or adjudicative body; or to Federal, State, local or foreign agencies when needed	 1999, you must qualify 1999 in the proper BLN 8. For all mining claims affidavit of labor on or filing of this waiver. In record a notice of intenfollowing the filing of the second second	y for and file for a waiver no 4 State Office). which require assessment wor- before the December 30th im For all other mining claims or to hold on or before the Dec- his waiver. ay also be listed upon this wai- nance fee. A notice of intent the he December 30th following the formation of 1995 requires us to inform oliceted to allow the BLM to the nent of \$100 per mining claim f and the implementing regulation required in accordance with the with the you do not have to respond formation collection unless it do r this form is estimated to av- luding time to review instra- mate, or any other aspect of , Bureau of Land Management rance Officer (WO-630), Mail \$40.	later than Septer rk, you must rec macdiately follow sember 30th immo- iver and be waived, yo wenter 30th immo- to hold for these to hold for the hold for the hold for the to hold for the hold for the hold for the to hold for the hold for the hold for the to hold for the hold for the hold for the to hold for the hold for the hold for the hold for the to hold for the hold for the hold for the hold for the hold for the to hold for the hold fo
 ending of the assessment year for which this waiver is sought. 3. The claimant(s) must fill in the date in paragraph 2 for the beginning of the assessment year for which this waiver is sought. 4. All claim and site names and Bureau of Land Management (BLM) scrial numbers must be listed for the mining claims, mill sites, and tunnel sites for which the waiver is sought. 5. All owners of the mining claims, mill sites, and tunnel sites and their addresses must be given. 6. This waiver form must be signed by all the claimants or their designated agent, in original form. If an agent is designated, a notarized designation of agent, signed by all of the claimants with proper address given, must be submitted with this waiver. 7. The following information in connection with the information required by this certification of waiver from rental fees. AUTHORITY: 30 U.S.C. 28-28k; 43 U.S.C. 1201, 1457, 1740, and 1744; and 43 CFR 3830. PRINCIPLE PURPOSE: This information is to be used to verify that the owner(s) (claimants) of a mining claim has complied with 30 U.S.C. 28f and is entitled to perform assessment work in lieu of paying the maintenance fee for the mining claim bas complied with 30 U.S.C. 28f and is entitled to perform assessment work in lieu of paying the maintenance fee for the mining claims listed on this form. ROUTINE USE: (1) Adjudication of the claimant(s) certification of waiver from paying the maintenance fee otherwise required by 30 U.S.C. 28f. (2) Disclosure may be made to appropriate Federal agencies when location is made within the agency's geographic area of responsibility. (3) Information from the record and/or the record will be transferred to the appropriate Federal, State, on cleal agency, or a member of the public in response to a specific request for pertinent information. (4) Information may also be provided to the Department of Justice or in a proceeding before a court or adjudicative body, or to Federal,	 1999, you must qualify 1999 in the proper BLN 8. For all mining claims affidavit of labor on or filing of this waiver. In record a notice of intenfollowing the filing of the second second	y for and file for a waiver no 4 State Office). which require assessment wor- before the December 30th im For all other mining claims or to hold on or before the Dec- his waiver. ay also be listed upon this wai- nance fee. A notice of intent the becomber 30th following the follocted to allow the BLM to the nent of \$100 per mining claim f and the implementing regulation required in accordance with the worthat you do not have to respond formation collection unless it do r this form is estimated to av- luding time to review instra- nate, or any other aspect of , Bureau of Land Managementa transpleting and reviewing the formate, or pleting and reviewing the formate, or any other aspect of , Bureau of Land Managementa transcofficer (WO-630), Mail \$40. DR OFFICIAL USE ONLY	later than Septer rk, you must rec mediately follow inter waived, yo rember 30th imme iver and be waive to hold for these e filing of this wa in you that: determine if you or site maintena ions at 43 CFR 3 he statute to obta orad to this, or any displays a current verage 8 minutes ructions, gatherin form. Direct co this form, to ti ant, (1004-0114) Stop 401 LS, 184
 ending of the assessment year for which this waiver is sought. 3. The claimant(a) must fill in the date in paragraph 2 for the beginning of the assessment year for which this waiver is sought. 4. All claim and site names and Bureau of Land Management (BLM) serial numbers must be listed for the mining claims, mill sites, and tunnel sites for which the waiver is sought. 5. All owners of the mining claims, mill sites, and tunnel sites and their addresses must be given. 6. This waiver form must be signed by all the claimants or their designated agent, in original form. If an agent is designated, a notarized designation of agent, signed by all of the claimants with proper address given, must be submitted with this waiver. 7. The Privacy Act of 1974 and the regulations in 43 CFR 2.48(d) provide that you be furnished the following information in connection with the information required by this certification of waiver from rental fees. AUTHORITY: 30 U.S.C. 28-28k; 43 U.S.C. 1201, 1457, 1740, and 1744; and 43 CFR 3830. PRINCIPLE PURPOSE: This information is to be used to verify that the owner(s) (claimants) of a mining claim has complied with 30 U.S.C. 28f and is entitled to perform assessment work in lieu of paying the maintenance fee for the mining claim has complied with 30 U.S.C. 28f (2) Disclosure may be made to appropriate Federal agencies when location is made within the agency's geographic area of responsibility. (3) Information from the record and/or the record will be transferred to the appropriate Federal, State, or local gastor. ROTTINE USE: (1) Adjudication of the claimant(s) certification of waiver from paying the maintenance fee otherwise required by 30 U.S.C. 28f. (2) Disclosure may be made to appropriate bederal agence is the public in response to a specific request for perinemation. (4) Information may also be provided to the Department of Justice or in a proceeding before a court or adjudicative body; or to Feder	 1999, you must qualify 1999 in the proper BLN 8. For all mining claims affidavit of labor on or filing of this waiver. In record a notice of intenfollowing the filing of the second second	y for and file for a waiver no 4 State Office). which require assessment wor- before the December 30th im For all other mining claims or to hold on or before the Dec- his waiver. ay also be listed upon this wai- nance fee. A notice of intent the he December 30th following the Act of 1995 requires us to inform office to allow the BLM to office the the nent of \$100 per mining claim f and the implementing regulation from the to review instru- and the implementing regulation formation collection unless it office r this form is estimated to av- luding time to review instru- pleting and reviewing the formate, or any other aspect of , Bureau of Land Managemen- rance Officer (WO-630), Mail \$ MOZINEY 'XIM	later than Septer rk, you must rec mediately follow iver and be wrive to hold for these is and be wrive to hold for these is filing of this wa in you that: determine if you or site maintena ions at 43 CFR 33 he statute to obta orad to this, or any displays a current verage 8 minutes ructions, gatherin form. Direct of this form, to the ent, (1004-0114) Stop 401 LS, 1849 ABOHA ABOHA

in the

.

UNITED STATES DEPARTMENT OF THE INTERIOR BUREAU OF LAND MANAGEMENT

MAINTENANCE FEE WAIVER CERTIFICATION

SEE INSTRUCTIONS ON REVERSE

1. This small miner waiver is filed for the assessment year beginning at noon on September 1, 2006 and ending at noon on September 1, 2007.

2. The undersigned and all related parties owned ten or fewer mining claims, mill, or tunnel sites located and maintained on Federal lands in the United States of America on September 1, 2006

FORM APPROVED OMB NO. 1004-0114

Expires: Nove

AM

ber 30, 2003

3. The undersigned have performed the assessment work required by law for each mining claim listed prior to filing this walver and understand that by filing this form; an affidavit of assessment work must be recorded by the December 30th following the filing of this waiver.

4. The undersigned understand that if the assessment work obligation has not yet come due under 30 U.S.C. 28 (for those claims in their first assessment year only); a notice of intent to hold reciting this condition must be recorded by the December 30th following the filing of this waiver.


5. The undersigned understand that mill and tunnel sites may also be listed upon this waiver and be waived from payment of the maintenance fee; and that a notice of intent to hold for these sites is required to be recorded by the December 30th immediately following the filing of this waiver.

6. The undersigned understand and acknowledge that pursuant to 43 U.S.C. 1212 and 18 U.S.C. 1001; the filing or recording of a false, fictitious, or fraudulent document with the Bureau of Land Management may result in a fine of up to \$250,000, a prison term not to exceed five years, or both.

7. The mining claims, mill or tunnel sites for which this waiver from payment of the maintenance fees is requested are:

CLAIM OR SITE NAME		e namė	BLM RECORDATION SERIAL NOMBER
1. Crazy 8# 1-2-3-4-	annanginger (************************************		AMG# 356
2.		ang yang alam ang sang sang sang sang sang sang sang	
3.	and the set of the set	annan an an fair an	X N SC
4.	1	annan in an an an an an Arthonis Inn an a	ARIZ ARIZ
S.		anna an Anarada AMBORDARD RUMUAN BURUNUNUNUNUNUNUNUNUN APPArana	ARIZON
б.		annan an ann an an ann an an an an an an	NA O. FF
7.			- e
8.	anna a tha anna an anna an anna an anna an anna ann	gan bayan dan sana da bababatan da sa	
9,	essellanteorennen mennen mennen verer er	an dan dar da gi Hildan pangar yanga menangkan di Kil Melantatan di Kilantatan di Kilantatan di Kilantatan di K	
10.	nan managan na ang kang ng kang	an in the first first and a first and a first of the second second second second second second second second se	
The owner(s) (claimants) of the	above mining claims	and sites are:	
Bob Heck			V3. Heck
P.O. 97	Name - Please Print)		(Owner's Signature)
	et or P.O. Box)	00000	
Chino Valley	Az.	86323	
(City)	(State)	(Zip Code)	
B. Albright			B.Allright
(Owner's P.O. 97	Name - Please Print)		(Owner's Signature)
(Stre	et or P.O. Box)	n.den gemeen gewonden uit gebeen op een gevonden.	그는 것 것이 집에 다 같은 것 같은 것 같아요.
Chino Valley (City)	Az. (State)	86323 (Zip Code)	٨
(CI(y)	(ouro)	(246 2000)	h
B, Timm			(Owner's Signature)
(Owners)	Name - Please Print)		A A (CAMELS STRUTTLO)
	et or P.O. Box)	inergenetisk i Alderatoria i Seren andre en en en inskrittering	김 김 가지 않는 것 같은 것 같아요. 정말
Chino Valley	Az.	86323	
(City)	(State)	(Zip Code)	
(Continued on reverse)			Correctel Waiver filed timel 12/27/06 in response to Notice
			ne rolo
			Corrected wower the time
			12/27/06 in response to world dated 12/13/06

Form 3830-2 (February 2003) czy8 06.max



INSTRUCTIONS

- This certification is made under the provisions of § 1744 of Title 43 and § 28-28k of Title 30 of the United States Code; and the regulations thereunder (43 CFR Part 3830).
- 2. The claimant(s) must fill in the dates in paragraph 1 for the beginning and anding of the seasesament year for which this waiver is sought.
- The claiment(a) must fill in the date in paragraph 2 for the beginning of the ascensment year for which this waiver is sought.
- 4. All claim and site names and Bureau of Land Management (BLM) social numbers must be listed for the mining claims, mill sites, and tunnel sites for which the waiver is sought
- 5. All owners of the mining cloims, mill sites, and tunnel sites and their addression must be given.
- 6. This waiver form must be signed by all the claimants or their designated agent, in original form. If an agent is designated, a notarized designation of agent, signed by all of the claimants with proper address given, must be submitted with this waiver.

The Privacy Act of 1974 and the regulations in 43 CFR 2.48(d) provide that you be furnished the following information in connection with the information required by this certification of waiver from restal free.

AUTHORITY: 30 U.S.C. 28-288; 43 U.S.C. 1201, 1457, 1740, and 1744; and 43 CFR 3830.

PRINCIPLE PURPOSE: This information is to be used to varify that the owner(s) (claimants) of a mining claim has complied with 30 U.S.C. 26f and is entitled to perform assessment work in iteu of paying the maintenance fee for the mining claims listed on this form.

ROUTINE USE: (1) Adjudication of the claimant(s) certification of weiver from paying the maintenance fee otherwise required by 30 U.S.C. 28f. (2) Disclours may be made to appropriate Federal agencies when location in made within the agency's geographic area of responsibility. (3) Information from the record and/or the record will be transferred to the appropriate Federal, State, or local agency, or a member of the public in response to a specific request for pertinent information. (4) Information may also be provided to the Department of Justice or in a proceeding before a court or adjudicative body; or to Federal, State, local or foreign agencies when needed for enforcement of civil or criminal codes or resplicable regulations concerning tild relate member band. appli ble regulations concerning title rights upon the public land.

EFFECT OF NOT PROVIDING INFORMATION: Disclosure of this **EXPECT OF NOT PROVIDING INFORMATION:** Disclosure of this information is required by 30 U.S.C. 28f and 43 CFR Part 3830 for those qualified claimants wishing to take the small minor waiver allowed. Failure to supply the information required in this form to support the claimants certification of waiver being disallowed and the mining claims subject to forfeiture by BLM under 30 U.S.C. 28i. 7. This form must be filed no later than September 1st for the upcoming assessment year in the BLM State Office where the mining claims or sites are recorded, or the waiver cannot be granted by the BLM. (Example: to obtain a waiver for the assessment year 2000, which begins at noon on September 1, 1999, you must qualify for and file for a waiver no later than September 1, 1999 in the proper BLM State Office).

A the mark the second

- 8. For all mining claims which require assessment work, you must record an affidavit of labor on or before the December 30th immediately following the filing of this waiver. For all other mining claims or alter waived, you minst record a notice of intent to hold on or before the December 30th immediately following the filing of this waiver.
- 9. Mill and tunnel aites may also be listed upon this waiver and be waived from psynciat of the maintenance fee. A notice of intent to hold for these sites is required to be filed by the December 30th following the filing of this weiver.

NOTICE/BURDEN HOURS STATEMENT

The Paperwork Reduction Act of 1995 requires us to inform you that:

This information is being collected to allow the BLM to determine if you qualify for a waiver from the payment of \$100 per mining claim or site maintenance for extablished in 30 U.S.C. 28f and the implementing regulations at 43 CFR 3830. A response to this request is required in accordance with the statute to obtain your beaufit.

BLM would like you to know that you do not have to respond to this, or any other, Federal agency-sponsored information collection unless it displays a currently valid OMB control number.

Public reporting burden for this form is estimated to average 8 minutes (0.133 hours) per response, including time to review instructions, gathering and maintaining data, and completing and reviewing the form. Direct comments regarding this burden estimate, or any other aspect of this form, to the U.S. Department of the Interior, Bureau of Land Management, (1004-0114) Bureau Information Collection Clearance Officer (WO-630), Mail Stop 401 LS, 1849 C St., N.W., Washington, D.C. 20240.

FOR OFFICIAL USE ONLY

When Recorded Return Document to:

J. F. BURKE

r

P.O. 97 CHINO VALLEY AZ. 86323

Check here is this is a change of address. Telephone: <u>928-636-4435</u>

E-mail address: _

AFFIDAVIT OF PERFORMANCE OF ANNUAL WORK	<u>_</u>	MC 3	56	822
1. State of Arizona, County of YAVAPAI	BLM Date Stamp	PHOENIX. ARIZO	1005 AUG 28 A I	RECEIVED
City CHINO VALLEY County YAVAPAI		NA	ö	

State <u>AZNZIp86323</u> being duly swom, depose and say that I am a citizen of the United States, more than eighteen years of age, and that all of the facts set forth in this affidavit, subject to the provisions and penalties of 18 U.S.C. 1001 pertaining to the filing of false, fictitious, or fraudulent statements with the United States, are true and correct according to the best of my knowledge, information and bellef. 4. Owner's name and address (if not shown in Items 1-3 above).

5. That I am personally acquainted with the mining claim(s). The work and improvements were made by and at the expense of the owner(s) of said claim(s). Said contiguous group of claims, listed on this document, are situated in the

HASSAYAMPA

(optional) Mining District; YAVAPAI /* WALKER County, Arizona.

Line No.	AMC	CLAIM/SITE NAME	COUNTY RECORDER DATA (If available)	TWP	RNG	SEC
1	356827	LUCKY KATHY	BK2890 PG 053	13N	2W	32
2	356822	STONS HIDDE HOLE	BK 3550 PG 479	13N	2W	20/21 29/28
3	356825	Crazy8#1-2-3-4	BK 3304 PG 9&10	13N	2W	32/33
4	356824	GOLDEN VENTURE#1	BK 3096 PG 774	12.5N	2W	26
5 *	356826	THE TWINS	BK2890 PG 051	12.5	2W	25/26
6	356823	STONS ROOST #1& 2	BK 3429 PG 362	13N	2W	20/29

Form: MCF108 Revised Jan. 2006 Page 1 of 2

RE 9/6/06

AFF 06.max

AFFIDAVIT OF PERFORMANCE OF ANNUAL WORK - page 2

BLM		
Date Stamp		

7		 and the second of the party of the second second	 	
8	NOA TO ANY	 an a the street of the star the star of the street of t	 	
9		 n an	 _	
10		 an an de same and a state and a state of the s		

6. That between the dates starting at 12 o'clock noon on September 1, 20 $\underline{05}$ and ending at 12 o'clock noon on September 1, 20 $\underline{06}$ at least \$ $\underline{125.00}$ dollars worth of work and improvements were done and performed upon said claim(s) or upon one or more of a contiguous group of claims for the benefit of all, wholly or partly outside of a contiguous group of claims for the benefit of all, not including the location work.

7. That the following persons were employed to perform the work and improvements described herein:

B. TIMM AN D J.F. BURKE AND B. HECK

8. That the work and improvements performed were: ROAD IMPROVMENTS, MINERAL EXPLORATIONS

CLAIM RECLAMATON

Signature: 9. Dated: 17th August 2006 day of SUBSCRIBED AND SWORN TO before me, a Notary Public, this _ OFFICIAL SEAL BARBARA J. GARCIA Burk STAP. By: NOTARY PUBLIC - State of Arizona N. T. J. 福 YAVAPAI COUNTY Notary Public My Comm. Expires Feb. 14, 2010 21 2010 141 My Commission Expires No. of Claims: ______ x \$10 ==_____ Check No.: Init. **Bureau of Land Management** Arizona State Office Receipt No .: www.az.blm.gov For BLM Use Only Form: MCF108

Revised Jan. 2006 Page 2 of 2

-

This form is available from the Arizona Department of Mines & Mineral Resources and may be reproduced.

. . . .

AFFIDAVIT OF PERFORMANCE OF ANNUAL WOR STATE OF ARIZONA, COUNTY OF Yavapai SS:

AUG 28 J. F. Burke _____, being duly sworn, according to law, deposes and says: That he/she is a citizen of the United States, more than 18 years of age and resides at P.O. Boxy 97 Chino Valley, Yavapai County, Arizona;

situated in the Hassavampa Mining District, Yavapai County, Arizona, the name(s), book(s) and page(s) or document number(s) of the recording o the location notice(s) in the office of the recorder of said county and the BLM serial numbers of which are as follows:

u vu.man 1

CLAIM NAME	COUNTY RECORDERS DATA	BLM AMC SERIAL No.	SEC.(s)	TOWNSHIP	RANGE
Stons Roost #1&2	Bk 3429 Pg 362	356823	20/29	13N	24
na an ann an Sangangan an Anna Anna Anna Anna Anna Ann			and a state of the		
ĸĸĸĸĸĸĸĸĸġĸĸĸŴĊŎĬĊŎĊĊŎĸŎĸŎĸĸŎĊĸĸĊĸĸĊĸĸĊĸĸĊĸĸĊĸĸĊĸĸĊĸĸĊĸţŎĸĊŊŎĸġŎĸŎ <mark>ġŎĸĸŎĸ</mark>	and and a second sec		**************************************		
Andrew of a Rowsking of the second strategy of the second strategy of the second strategy of the second strategy	n beste men en e			an a	
ante agresse de un de la contra de activitation de la contra de la contra de la contra de la contra de la contr Transmission de la contra de la co		57 575 Martin Contraction Contraction Contraction			aggeraam aaptume oo mit mit wolf for
	na kana samban na kana kana kana kana kana kana kan	₩ 8 ⁸ 85555799999999999999999999999999999999	1		

•
That I.F. Burke, whose address is P.O. Box 97 Chino
valley, Az, 86323, is the owner of the above-described claims:
That between the dates of September 2005 and August 2006 in
excess of One HundradTwenty five dollars (\$125:00) worth of work and improvements were done
and performed upon or for the benefit of this claim group;
That much some is and i
manuscriftenting and the state of the state
a statistical and a statistic
That the above work and improvements were made by and at the expense of I.F. Burke
IOF J.F. Burke & Assoc, the owner of the claims for the
purpose of complying with the laws of the United States pertaining to assessments or annual work.
DATED this 171h day of August, 2006
OWNER,
OWNER
STATE OF ADVICANTA CONTRACT
STATE OF ARIZONA, COUNTY OF YAVAPU, SS:
The foregoing instrument was acknowledged before me
the 17th day of August, 2006 by JF Durke
interesting and interesting an
My Commission Expires: BARBARA J. GARCIA Notary Public
My Commission Expires: BARBARA J. GARCIA Notary Public
YAVAPAI COUNTY

My Comm. Expires Feb. 14, 2010

AFFIDAVIT OF PERFORMANCE OF ANNUAL WORK STATE OF ARIZONA, COUNTY OF Yavapai SS: J. F. Burke , being duly sworn, according to law, deposes and That he/she is a citizen of the United States, more than 18 years of age and resides at P.O. Boxy 97 Chino Valley, Yavapai County, Arizona; That he/see is personally acquainted with the following unpatented mining claims which arc situated in the Hassayampa Mining District, Yavapa1 County, Arizona, the name(s), book(s) and page(s) or document number(s)of the recording o the location notice(s) in the office of the recorder of said county and the BLM serial numbers of which are as follows: COUNTY RECORDERS CLAIM NAME BLM AMC SEC.(s) TOWNSHIP RANGE DATA SERIAL No. mine Tradelan

y vuinan

LAICKY Kathy	BK 2890 Pg 053	320821	32	13N	24
					Contractorer of Miles Colorer and and
		and the state of the	1	a - entre and a second s	and the second
	an a				
an a					
		¥¥¥£\$}%%M####¥{\$	and the second s	and divise miner distant diving a province stands watch	an agus a sa fa tara na tarta tarta na an
nan sen an		a na shine dhe dan wang tagga a sa nagarang ununununununun dan da	and the distant design of the second s		
######################################	advect of the second and a composition produce to a dependence second states and developed a second				

That J.F. Burke 3 whose address is P.O. Box 97 Chino Valley.Az. 86323 , is the owner of the above-described claims: That between the dates of SEPTEMBER 2005 and AUGUST 2006 in excess of Onehundred twentyfive dollars (\$125.00) worth of work and improvements were done and performed upon or for the benefit of this claim group; That such work and improvements consisted of <u>road</u> improvements, mineral exploration, claim reclaimation and were performed by J.F. Burke & B. Timm ; and That the above work and improvements were made by and at the expense of ______ Burke for J.F. Burke & Assoc, the owner of the claims, for the purpose of complying with the laws of the United States pertaining to assessments or annual work. DATED this 17th day of August OWNER STATE OF ARIZONA, COUNTY OF Javafa ss: The foregoing instrument was acknowledged before me the/7th day of August, 2006 by TF OFFICIAL SEAL My Commission Expires: BARBARA J. GARCIA Notary Public State of Arizona YAVAPAI COUNTY My Comm. Expires Feb. 14, 2010

AFFIDAVIT OF PERFORMANCE OF ANNUAL WORK STATE OF ARIZONA, COUNTY OF Yavapai ss:

<u>J. F. Burke</u>, being duly sworn, according to law, deposes and says: That he/she is a citizen of the United States, more than 18 years of age and restores at <u>P.O. Boxy 97 Chino Valley</u>, <u>Yavapai</u> County, Arizona;

That he/size is personally acquainted with the following unpatented mining claims which are situated in the <u>Walker</u> Mining District, <u>Yavapai</u> County, Arizona, the name(s) book(s) and page(s) or document number(s) of the recording o the location notice(s) in the office of the recorder of said county and the BLM serial numbers of which are as follows:

CLAIM NAME	COUNTY RECORDERS DATA	BLM AMC SERIAL No.	SEC.(s)	TOWNSHIP	RANGE
The Twins	Bk 2890 Pg 051	356826	25/26	123 N	2W.
nannan 19 mar fan geregen en an die de de de de anne die strach die de de de de geregen anterne manne de bewegen		ann an		a a final sector of the provide sector of the last	alarta andada da anal Ayout
	999-1		**************************************		elvikiteliniki kirona dator todi kirona ka
denter verleft verlepting 134 - dae verlevels og til sigter ogsågetig den verdepreserbere ett forsvolverbærde	199 (n. 1997) 2014 (n. 1997)				
19 0185451111111111111111111111111111111111		ann dhàitean main Malainn an Ann an Sannaisan a dhaonga		all VII de Maria de Caracteria de C	
₽\$\T`#\\$\\$\``\`\$\\$# \$	and the second	an makan ina karan da karan karan da k			

That ______, whose address is _______, Box 97 Chino ______, valley Az. 86323 ______, is the owner of the above-described claims;

That between the dates of <u>September 2005</u> and <u>August 2006</u> in excess of One hundred twentyfive dollars (<u>\$125.00</u>) worth of work and improvements were done and performed upon or for the benefit of this claim group;

That such work and improvements consisted of <u>road improvements</u>, <u>mineral</u> <u>exploration</u>, <u>claim reclaimation</u> and were performed by <u>J.F. Burke</u> <u>& B. Timm</u>; and

That the above work and improvements were made by and at the expense of <u>I.F. Burke</u> for <u>J.F. Burke & Assoc</u>, the owner of the claims, for the purpose of complying with the laws of the United States pertaining to assessments or annual work. DATED this /7/h day of Av_1v_2/t

Notary Public

OWNER STATE OF ARIZONA, COUNTY OF Yurafa. ss: The foregoing instrument was acknowledged before me the/7th day of August, 2006 by JF Burke

OFFICIAL SEAL My Commission BARBARA J. GARCIA NOTARY PUBLIC - State of Arizona YAVAPAI COUNTY My Comm. Expires Feb. 14, 2010

AFFIDAVIT OF PERFORMANCE OF ANNUAL WORK STATE OF ARIZONA, COUNTY OF <u>Yavapai</u> ss:

J. F. Burke , being duly sworn, according to law, deposed and says: That he/she is a citizen of the United States, more than 18 years of age and resides at m P.O. Boxy 97 Chino Valley, Yavapai County, Arizon That he/she is personally acquainted with the following unpatented mining claims which are

That he/de is personally acquainted with the following unpatented mining claims which are situated in the <u>Hassavampa</u> Mining District, <u>Yavapai</u> County, Arizona, the hame(s), book(s) and page(s) or document number(s) of the recording o the location notice(s) in the office of the recorder of said county and the BLM serial numbers of which are as follows:

AUG

CLAIM NAME	COUNTY RECORDERS DATA	BLM AMC SERIAL No.	SEC.(s)	TOWNSHIP	RANGE
Stons Hidde Hole	Dkt3550 Pg.479	356822	20/21	13N	2W
~~~~~~~~~~~~~~~~~~~~~~~~~~~~~~~~~~~~~~~		a y san ang matang matang matang mang mang mang mang mang mang mang m			
tere distribution and an experimental statement of the second statement of the	an gegen y den war weden wegen werden gener en werden werden werden werden an weden an der ein den ster gegen				ann darmanlaka - Millingangangan gar

	That J.F. Burke, whose address is P.O. Box 97 Chino
í a	llev. Az. 86323, is the owner of the above-described claims;
	That between the dates of September 2005 and August 2006 in
	That between the dates of September 2005and August 2006inexcess of One Hundred twentyfivedollars (\$ \$125.00) worth of work and improvements were done
	and performed upon or for the benefit of this claim group;
	That such work and improvements consisted of road improvements, mineral
	exploration, claim reclaimation and were performed by J.F. Burke
	& B. Timm ; and
	That the above work and improvements were made by and at the expense of I.F. Burke
	for J.F. Burke & Assoc. the owner of the claims, for the
	purpose of complying with the laws of the United States pertaining to assessments or annual work.
	DATED this 17th day of August, 2000
	OWNER
	STATE OF ARIZONA, COUNTY OF Courses ss:
	The foregoing instrument was acknowledged before me
	the / Hhday of August, 2006 by J F Durte . /
	and and a support of an and a support of an and a support of a support
	Mark I di
	My Commission Expires: OFFICIAL SEAL Notary Public

NOTARY PUBLIC - State of Arizona YAVAPAI COUNTY My Comm. Expires Feb. 14, 2010

# AFFIDAVIT OF PERFORMANCE OF ANNUAL WOR STATE OF ARIZONA, COUNTY OF <u>Yavapai</u> ss:

J. F. Burke , being duly sworn, according to law, deposes and says: That he/she is a citizen of the United States, more than 18 years of age and resides at

P.O. Boxy 97. Chino Valley, Yavapai County, Arizona; ______ That he/she is personally acquainted with the following unpatented mining claims which are

situated in the <u>Hassavampa</u> Mining District, <u>Yavapai</u> County, Arizona, the name(s), book(s) and page(s) or document number(s) of the recording o the location notice(s) in the office of the recorder of said county and the BLM serial numbers of which are as follows:

CLAIM NAME	COUNTY RECORDERS DATA	BLM AMC SERIAL No.	SEC.(s)	TOWNSHIP	RANGE
Crazy8#1-2-3-4	Bk. 3304 Pg. 9810	356825	32/33	13N	5W
na si na manga pangangangangan pada na ngapaggan na sigat kakakakan Mabila maadha kakaman na ngaga	1407 m				
nan data kunya kunon ngantang aga ngangang kunya kunya kana data data data data kunya kunya kunya kunya kunya	<b></b>			and the line of the state of th	
αλιτή το φια μαγαλατικού αν δαν δαγάζει τη βατηξεί δια διά δια δύο διαστοποριατικού του το στο στο στο στο στο Ο πολογοριατικού ποι το πολογοριατικού το στο στο στο στο στο στο στο στο στο	and the second			an a	Millio 20, champer
n na		1	And Deliver to the book of the second s		aparaphasana ara Cibata Birta
ĸĸĸĸŢĸĸĸŦ₩Ċĸ₩Ċĸ₩ĊŢĸ₩ĊŢĸ₩ĊŢĔĸŴŎſĊĬĿĸĸĊŎĸĸĿŎĸġĬĿŎŀĸĸŎŗĸŎŦĸĬŢŎŖŎĸŦŎŢŎŎŎĿŎŢĬĬĬŎŎĬŢŎŎŎŎŎŎ	allement og nikulteter atter bester atter bester atter at				N BY THE REAL PROPERTY OF A THE

That <u>I F. Burke</u>, whose address is <u>P.O. Box 97 Chino</u> Valley.Az. 86323, is the owner of the above-described claims; That I.F. Burke That between the dates of September 2005 and August 2006 in excess of OneHundred twentyfive dollars (\$125.00) worth of work and improvements were done and performed upon or for the benefit of this claim group; That such work and improvements consisted of road improvements. mineral exploration. claim reclaimation and were performed by J.F. Burke & B. Timm ; and That the above work and improvements were made by and at the expense of _I_F_Burke_ for J.F. Burke & Assoc. the owner of the claims, for the purpose of complying with the laws of the United States pertaining to assessments or annual work. DATED this 17th day of August OWNER STATE OF ARIZONA, COUNTY OF Yavapa. The foregoing instrument was acknowledged before me the 17thday of August, 2006 by JF Builte My Commission Expires: OFFICIAL SEAL Notary Public BARBARA J. GARCIA NOTARY PUBLIC - State of Arizona YAVAPAI COUNTY My Comm. Expires Feb. 14, 2010

# AFFIDAVIT OF PERFORMANCE OF ANNUAL WORKS STATE OF ARIZONA, COUNTY OF <u>Yavapa1</u> ss:

<u>J. F. Burke</u>, being duly sworn, according to law, deposes and says: That he/she is a citizen of the United States, more than 18 years of age and resides at R P.O. Boxy 97 Chino Valley, Yavapai County, Arizona;

That he/she is personally acquainted with the following unpatented mining claims which are situated in the <u>Hassayampa</u> Mining District, <u>Yayapai</u> County, Arizona, the name(s), book(s) and page(s) or document number(s) of the recording o the location notice(s) in the office of the recorder of said county and the BLM serial numbers of which are as follows:

CLAIM NAME	COUNTY RECORDERS DATA	BLM AMC SERIAL No.	SEC.(s)	TOWNSHIP	RANGE
Golden Venture #1	book3096pg774	356824	26	12.5N	2W
a ann an an an an ann ann an an ann an a	na Admitistry Magnemicky - A A A system of a start A startig of a start of the - A system of a start of a				
Annen stall bes Sette tanlar neur e sena nameun amerikan persenan an sant hand saka metakan penakan ana	₩₩₩₩₩₩₩₩₩₩₩₩₩₩₩₩₩₩₩₩₩₩₩₩₩₩₩₩₩₩₩₩₩₩₩₩₩	a a faith dha ann an an an an ann ann ann ann ann a			
na na na na kana na kana na kana na mana na mana na kana na kana na kana na kana ka	nan general a semanta a characterista de la constructiva de la constructiva de la construcción de la		an a	nymäälläätä Astochin kolsaanaaseproproprintaitaesen muutee	an a
n an	, mun an langu ayan yu ayaan amaan yar ahaan ahaan ah daada dan ay yar yayyiin waxaa ahay daaraa ayaan daaxaa				- baanaan gufagaan it dinahaanaan ay qoyee
	анцинартурдурдин такинанди такинундар каландар алан барат караланда артан каран каранун баран каранда каранун	and			Bengang - Agers conservation

That J.F. Burke, whose address is P.O. Box 97 Chino Valley Az. 86323, is the owner of the above-described claims;


That between the dates of September 2005 and August 2006 excess of One hundred twenty five dollars (125.00) worth of work and immediately and

and performed upon or for the benefit of this claim group;

That such work and improvements consisted of <u>road improvements</u>, <u>mineral</u> exploration, <u>claim reclaimation</u> and were performed by <u>J.F. Burke</u> <u>& B. Timm</u>; and

That the above work and improvements were made by and at the expense of <u>I.F. Burke</u> for <u>J.F. Burke & Assoc</u>, the owner of the claims, for the purpose of complying with the laws of the United States pertaining to assessments or annual work.

DATED this 17th day of Musus + OWNER STATE OF ARIZONA, COUNTY OF <u>HEURFOR</u> ss: The foregoing instrument was acknowledged before me the 1 2th day of <u>Heyest</u>, 2006 by <u>JF</u> Surke My Commission Exp



Notary Public

in

# United States Department of the Interior Bureau of Land Management BUSINESS & SUPPORT SVCS DIV ONE N CENTRAL AVE PHOENIX, AZ 85004 -2203 Phone: (602) 417-9200

Receipt

No:

1345466

Transaction #: 1390714 Date of Transaction: 08/28/2006

> CUSTOMER: J. F BURKE P.O. BOX 97 CHINO VALLEY,AZ 86323

LINE #	QTY	DESCRIPTION	REMARKS	UNIT PRICE	TOTAL
1	1.00		WAIVER / POL 2006 (6)	- n/a -	60.00
			ΤΟΤΑ	L:	\$60.00

		PAYMENT INFORMATION	F	
1	AMOUNT:	\$60.00	POSTMARKED:	08/24/2006
	TYPE:	CHECK	RECEIVED:	08/28/2006
	CHECK NO:	1418		
	NAME:	TIMM, BRYAN T 711 DELAND AVE PRESCOTT AZ 86301 1103		

REMARKS	

This receipt was generated by the automated BLM Collections and Billing System and is a paper representation of a portion of the official electronic record contained therein.

<ul> <li>The Active Control of Control o</li></ul>	
a na makataka kata sa na	
방법은 이상에 가지 않는 것 같아요. 이상 것 같아요.	
	1 395
	20
Form 3830-2 UNITED STATES (Fobrasry 2003) DEPARTMENT OF THE INTERIOR	
BUREAU OF LAND MANAGEMENT	FORM APPROVED
MAINTENANCE FEE WAIVER CERTIFICATION	OME NO. 1004-0114 Expires: November 30, 2003
SEE INSTRUCTIONS ON REVERSE	AWC 35682
1. This small miner waiver is filed for the assessment year beginning at noon on September 1	
<ol> <li>The undersigned and all related parties owned ten or fewer mining claims, mill, or tunne States of America on September 1, 2006</li> </ol>	I sites located and maintained on Federal lands in the Un
3 The undersigned have performed the assessment work required by law for each mining c	laim listed prior to filing this wafver and understand the
filing this form; an affidavit of assessment work must be recorded by the December 30th f 4. The undersigned understand that if the assessment work obligation has not yet come due	inflowing the filing of this watver.
year only); a notice of intent to hold reciting this condition must be recorded by the Decen	nber 30th following the filing of this waiver.
5. The undersigned understand that mill and tunnel sites may also be listed upon this waiver	and be waived from payment of the maintenance fee; and
a notice of intent to hold for these sites is required to be recorded by the December 30th in	nmediately following the filing of this waiver.
6. The undersigned understand and acknowledge that pursuant to 43 U.S.C. 1212 and 18 fraudulent document with the Bureau of Land Management may result in a fine of up to \$2	U.S.C. 1001; the filing of recording of a faise, included 250,000, a prison term not to exceed five years, or both.
7. The mining claims, mill or tunnel sites for which this waiver from payment of the mainten	nance fees is requested are:
CLAIM OR SITE NAME	BLM RECORDATION SERIAL NUMBER
	The second se
1. THE TWINS	AMC# 356826
2.	OF AU AR
3.	
4.	A 8 TAIV
5.	nin de la companya de
6.	Z Q T
7.	
§.	
9.	
10.	
The owner(s) (claimants) of the above mining claims and sites are:	to P
J. F. BURKE	Dont
(Owner's Name - Please Print)	((Twher's Signature)
P.0.97	
(Street or P.O. Box) CHING VALLEY AZ 86323	
(City) (State) (Zip Code)	
B. TIMM	Buyen 1 1 min
(Owner's Name - Please Print)	(Owner's Signature)
P.O.97	
P.O.97 (Street or P.O. Box)	
(Street or P.O. Box) CHINO VALLEY AZ. 86323	
(Street or F.O. Box)	• •
(Street or P.O. Box) CHINO VALLEY AZ. 86323	· .
(Street or P.O. Box) CHINO VALLEY AZ. 86323 (City) (State) (Zip Code)	(Owner's Signature)
(Street or P.O. Box) CHINO VALLEY AZ. 86323	(Owner's Signature)
(Street or P.O. Box) CHINO VALLEY AZ. 86323 (City) (State) (Zip Code)	(Owner's Signature)
(Street or P.O. Box) CHINO VALLEY AZ. 86323 (City) (State) (Zip Code) (Owner's Name - Please Print)	(Owner's Signature)
(Street or P.O. Box) CHINO VALLEY AZ. 86323 (City) (State) (Zip Code) (Owner's Name - Please Print)	(Owner's Signature)

#### thtwns 06.max

(Owner's Name - Please Print)	(0	wner's Signature)	
			86323
(Street or P.O. Box)	(City)	(State)	(Zip Code)
(Owner's Name - Please Print)	(0	wner's Signature)	
(Street or P.O. Box)	(City)	(State)	(Zip Gode
	*****	2	2006
(Owner's Name - Please Print)	(0	Dwner's Signature	AUG REE
(Street or P.O. Box)	(City)	(State)	(Zip Code
		ARIZ	ATE
(Owner's Name - Please Print)	(0	waer's Signaturep	OFF
(Street or P.O. Box)	(City)	(State)	(Zig Gode

#### INSTRUCTIONS

 This continuation is made under the provisions of § 1744 of Title 43 and § 28-28k of Title 30 of the United States Code; and the regulations thereunder (43 CFR Part 3830).

发出这个学校的学校的问题。这些学校的学校的学校的学校。

- The claimant(s) must fill in the dates in paragraph 1 for the beginning and ending of the assessment year for which this waiver is sought.
- The claiminit(a) must fill in the date in paragraph 2 for the beginning of the assessment year for which this waiver is sought.
- All claim and site names and Bureau of Land Management (BLM) solial numbers must be listed for the mining claims, mill sites, and tunnel sites for which the waiver is sought.
- All owners of the mining claims, mill sites, and tunnel sites and their addresses must be given.
- 6. This waiver form must be signed by all the claimants or their designated agent, in original form. If an agent is designated, a notarized designation of agent, signed by all of the claimants with proper address given, must be submitted with this waiver.

#### NOTICE/BURDEN HOURS STATEMENT

The Privacy Act of 1974 and the regulations in 43 CFR 2.48(d) provide that you be furnished the following information in connection with the information required by this certification of waiver from rental from.

AUTHORITY: 30 U.S.C. 28-28k; 43 U.S.C. 1201, 1457, 1740, and 1744; and 43 CFR 3630.

PRINCIPLE PURPOSE: This information is to be used to verify that the owner(s) (claimants) of a mining claim has complied with 30 U.S.C. 201 and is entitled to perform assessment work in Heu of paying the maintenance for for the mining claims listed on this form.

ROUTINE USE: (1) Adjudication of the claimant(a) certification of waiver from paying the maintenance for otherwise required by 30 U.S.C. 261. (2) Disclosure may be made to appropriate Federal agencies when location is made within the agency's geographic area of responsibility. (3) Information from the record and/or the record will be transferred to the appropriate Federal, State, or local agency, or a metaber of the public in response to a specific request for pertinent information. (4) Information may also be provided to the Department of Junice or in a proceeding before a court or adjudicative body; or to Federal, State, local or foreign agencies when needed for enforcement of civil or criminal codes or applicable regulations concerning title rights upon the public land.

EFFECT OF NOT PROVIDING INFORMATION: Disclosure of this information is required by 30 U.S.C. 28f and 43 CFR Part 3830 for those qualified claimants wishing to take the small minor waiver allowed. Failure to supply the information required in this form to support the claimants certification of waiver from payment of the otherwise required maintenance fees will result in the waiver being disallowed and the mining claims subject to forfeiture by BLM under 30 U.S.C. 28t. 7. This form must be filed no later than September 1st for the upcoming assessment year in the BLM State Office where the mining claims or sites are recorded, or the waiver cannot be granted by the BLM. (Example: to obtain a waiver for the assessment year 2000, which begins at noon on September 1, 1999, you must qualify for and file for a waiver no later than September 1, 1999 in the proper BLM State Office).

8. For all mining claims which require assessment work, you must record an affidavit of labor on or before the December 30th immediately following the filing of this waiver. For all other mining claims or sites waived, you must record a notice of intent to hold on or before the December 30th immediately following the filing of this waiver.

9. Mill and tunnel aitos may also be listed upon this waiver and he waived from payment of the maintenance fee. A notice of intent to held for these sites is required to be filed by the December 30th following the filing of this waiver.

#### I NOURS STATEMENT

The Paperwork Reduction Act of 1995 requires us to inform you that:

This information is being collected to allow the BLM to determine if you qualify for a waiver from the payment of \$100 per mining claim or site maintenance fee established in 30 U.S.C. 287 and the implementing regulations at 43 CFR 3830. A response to this request is required in accordance with the statute to obtain your bound's.

BLM would like you to know that you do not have to respond to this, or any other, Federal agency-sponsored information collection unless it displays a currently valid OMB control number.

Public responses, including time to review instructions, gathering and maintaining data, and completing and reviewing the form. Direct communia regarding this burden estimate, or any other aspect of this form, to the U.S. Department of the Interior, Bureau of Land Management, (1004-0114) Bureau Information Collection Clearance Officer (WO-630), Mail Stop 401 LS, 1849 C St., N.W., Washington, D.C. 20240.

FOR OFFICIAL USE ONLY

	stnshdhl06.max	영상 영상 이 있는 것이 같아. 말 같이 많이
a she and a she and		
		29
		>
		R.
Farm 3930-2	UNITED STATES	
(February 2003)	DEPARTMENT OF THE INTERIOR BUREAU OF LAND MANAGEMENT	FORM APPROVED
M	AINTENANCE FEE WAIVER CERTIFICATION	OMB NO. 1004-011 Expires: November 30,
ของและเขาและสุขมายและและใจของหลุกๆเป็นที่สุดในเสียงให้เสียงให้เสียงให้เสียงที่มีการการการการการการการการที่ได้	SEE INSTRUCTIONS ON REVERSE	AMC 356
<ol> <li>The undersigned and all relat States of America on Septemi 3. The undersigned have perform filing this form; an affidavit of 4. The undersigned understand i year only); a notice of intent f 5. The undersigned understand is a notice of intent to hold for t</li> </ol>	ted parties owned ten or fewer mining claims, mill, o ber 1, 2006 med the assessment work required by law for each n of assessment work must be recorded by the December that if the assessment work obligation has not yet con to hold reciting this condition must be recorded by the that mill and tunnel sites may also be listed upon this these sites is required to be recorded by the December	me due under 30 U.S.C. 28 (for those claims in their first e December 30th following the filing of this waiver. waiver and be waived from payment of the maintenance f 30th immediately following the filing of this waiver.
fraudulent document with the	and acknowledge that pursuant to 43 U.S.C. 1212 - Bureau of Land Management may result in a fine of since sites for which this waiver from payment of the	and 18 U.S.C. 1001; the filing or recording of a false, fi up to \$250,000, a prison term not to exceed five years, or maintenance fees is requested are:
ร่างการกระการการการการการการการการการการการการการก	CLAIM OR SITE NAME	BLM RECORDATION SERIAL NU
1. Stons Hidde Hole	And and the second s	AMC# 356822
2.		
3.		-P 200 L.
4.	ann an	. 0 >
5.		N G N
б.		× × × ×
7.	and a second	RIZ A T
8.		
9,		· >
10.		
The owner(s) (claimants) of the	above mining claims and sites are:	
J.F. BURKE		(Ownor's Signature)
P.O. 97	Name - Plonso Print)	C Contract of Congrammentory
	et or P.O. Box)	
Chino Valley (City)	Az. 86323 (State) (Zip Code)	
	(out)	$\nabla \Lambda M I_{-}$
(649)		B. Allmeght
B. Albright	Distance Distance Distance	
B. Albright (Owner's )	Name - Please Print)	(Control a DiBriefara)
B. Albright (Owner's ) P.O. 97	et ar P.O. Box)	(Cratiet a ciBridane)
B. Albright P.O. 97 (Street Chino Valley	et ar P.O. Box) Az, 86323	(Constat a ciBridaya)
B. Albright (Owner's P.O. 97 (Stree	et ar P.O. Box)	(Constat a DiBridana)
B. Albright P.O. 97 (Stree Chino Valley (City)	et or P.O. Box) Az. 86323 (State) (Zip Code)	(Owner's Signature)
B. Albright P.O. 97 (Stree Chino Valley (City)	et ar P.O. Box) Az, 86323	(Owner's Signature)
B. Albright P.O. 97 (Stree Chino Valley (City) (Owner's F	et or P.O. Box) Az. 86323 (State) (Zip Code)	(Owner's Signature)
B. Albright (Owner's P.O. 97 (Stree Chino Valley (City) (Owner's P (Stree	et or P.O. Box) <u>Az</u> . <u>86323</u> (State) (Zip Code) Name - Please Print) st or P.O. Box)	
B. Albright P.O. 97 (Stree Chino Valley (City) (Owner's F	et or P.O. Box) Az. 86323 (State) (Zip Code) Name - Please Print)	(Owner's Signature) (Owner's Signature) Environment RE 9/6/00

stnhid 06.max

inter and

(Armed Marte Diana David)	Dame	's Signature)	
(Owner's Name - Please Print)	(Crwite)	B DIGRESSIC)	86323
(Street or P.O. Box)	(City)	(State)	(Zip Code)
	ayaayayaan daaraa waxaa waxaa ahaa ahaa ahaa ahaa ahaa		-
(Owner's Name - Please Print)	(Owner	's Signature)	
	(()())	(State)	(Zip Code)
(Street or P.O. Box)	(City)	(5000)	(Lap 6000)
		1	
(Owner's Name - Please Print)	(Owner	r's Signature)	B.L.
(Street or P.O. Box)	(City)	(State)	(Zip Code)
			S Pro
	1000 Long	× 1	v
(Owner's Name - Please Print)	(Constant	20	D TA
(Street or P.O. Box)	(City)	(Santo)	> (Zip Code)
	(	A C	
INSTRU	CTIONS 7. This form must be filed no la		E E
<ol> <li>All claim and site names and Bureau of Land Management (BLM) sorial numbers must be listed for the mining claims, mill sites, and tunnel sites for which the waiver is sought.</li> <li>All owners of the mining claims, mill sites, and tunnel sites and their ecifenses must be given.</li> <li>This waiver form must be signed by all the claimants or their designated agent, is original form. If an agent is designated, a notarized designation of agent, signed by all of the claimants with proper address given, must be submitted with this waiver.</li> </ol>	<ol> <li>For all mining claims which require assessment work, you must reaffidavit of labor on or before the December 30th immediately following its waiver. For all other mining claims or sites warved, y record a notice of intent to hold on or before the December 30th immediately following the filing of this waiver.</li> <li>Mill and tunned sites may also be listed upon this waiver and be waiver payment of the maintenance fee. A notice of intent to hold for these required to be filed by the December 30th following the filing of this waiver.</li> </ol>		
NOTICE/BURDEN H	ለእ የ የተአለየ ለካጥ 4 የምምሥሌ ለዋጋ እምም		
	The Paperwork Reduction Act of 1995	consistent sin to infinant	terms ffant.
he Privacy Act of 1974 and the regulations in 43 CFR 2.48(d) provide that you be musished the following information in connection with the information required by his certification of waiver from rental fees.	This information is being collected to for a waiver from the payment of \$1 established in 30 U.S.C. 28f and the i	allow the BLM to de 00 per mining claim of mplamenting regulatio	stermino if you qual ar site maintenance : na at 43 CFR 3830.
AUTHORITY: 30 U.S.C. 28-28k; 43 U.S.C. 1201, 1457, 1740, and 1744; and 43 FR 3830.	response to this request is required a bundli.	n scordsace with the	STREAMES RD ODOGHR Y
RINCEPLE PURPOSE: This information is to be used to verify that the water(s) (claimants) of a mining claim has complied with 30 U.S.C. 26f and is nititled to perform assessment work in lieu of paying the maintenance fee for the nining claims listed on this form.	BLM would like you to know that you Federal agency-sponsored information GMB control number.	collection unless it di	splays a currently va
ROFTINE USE: (1) Adjudication of the claimant(s) certification of weiver from aying the maintenance fee otherwise required by 30 U.S.C. 28f. (2) Disclosure may be made to appropriate Federal agencies when location is made within the gency's geographic area of responsibility. (3) Information from the record and/or he record will be transforred to the appropriate Federal, State, or local agency, or a seember of the public in response to a specific request for pertinent information. (4) Information may also be provided to the Department of Justice or in a proceeding before a court or adjudicative body; or to Federal, State, local or	Public reporting burdon for this forn hours) por response, including the maintaining data, and completing a regarding this burden estimate, or a Department of the Interior, Bureau Information Collection Clearance Offi N.W., Washington, D.C. 20240.	ne to review instru ad reviewing the for any other supert of i of Land Managemen	ctions, gathering in Direct comme this form, to the f. (1004-0114) Bar
oreign agencies when needed for enforcement of civil or criminal codes or pplicable regulations concerning title rights upon the public land.	FOR OFFI	CIAL USE ONLY	
EFFECT OF NOT PROVIDING INFORMATION: Disclosure of this mformation is required by 30 U.S.C. 28f and 43 CFR Part 3830 for those qualified dismants wishing to take the small miner waiver allowed. Failure to supply the aformation required in this form to support the claimants certification of waiver			

2 alla o recenzione fan alla deale deale

-

*

, ·

et shoutedaa		
	이상의 이상감을 통하는 것이라. 그것은	
		(39)
		RE
Form 3830-2	UNITED STATES	1
February 2003)	DEPARTMENT OF THE INTERIOR BUREAU OF LAND MANAGEMENT	FORM APPROVED
•	MAINTENANCE FEE WAIVER CERTIFICATION	OMB NO. 1004-0114 Expires: November 30, 2003
an a tartan a maga wasan af san a man a sala da fa	SEE INSTRUCTIONS ON REVERSE	AMC 35682
1. This small miner waiv 2. The undersigned and States of America on S	er is filed for the assessment year beginning at noon on Septembrall related parties owned ten or fewer mining claims, mill, or tun September 1, 2006	er 1, 2006and ending at noon on September 1, 2007. mel sites located and maintained on Federal lands in the Unite
The undersioned have	performed the assessment work required by law for each minin	ng claim listed prior to filing this walver and understand that b
show have been and make	idavit of assessment work must be recorded by the December 30 retend that if the assessment work obligation has not yet come d	ine under 30 II S.C. 28 (for those claims in their first assessmet
year only); a notice of	intent to hold reciting this condition must be recorded by the De ratand that mill and tunnol sites may also be listed upon this waiv	ecember 30th following the filing of this waiver.
a notice of intent to ho	old for these sites is required to be recorded by the December 30th	h immediately following the filing of this waiver.
5. The undersigned under	erstand and acknowledge that pursuant to 43 U.S.C. 1212 and with the Bureau of Land Management may result in a fine of up to	18 U.S.C. 1001; the filing or recording of a false, fictitious, on \$250,000, a prison term not to exceed five years, or both.
7. The mining claims, m	ill or tunnel sites for which this waiver from payment of the main	ntenance fees is requested are:
and water and a star of the start start start start start and start start start start start start start start s	CLAIM OR SITE NAME	BLM RECORDATION SERIAL NUMBER
1. GOLDEN VEN	TI IDE #1	356824
2.	IORE #1	
3.		
4.		TO .
s.		PH B
6.		m ≥
7.		
8.		D co d
	######################################	RIZ A FED
9.		2 8 9
10.		A
	) of the above mining claims and sites are:	A - m
J.F.BURKE	wner's Name - Please Print)	(Owner's Signature)
P.O.97	7	
	(Street or P.O. Box) AZ. 86323	
CHINO VALLEY (City)	(State) (Zip Code)	
	ζ	2/16.08
		(Owner's Signature)
S.A. MUELLER	vner's Name - Please Print)	
	wner's Name - Please Print)	
(01	(Street or P.O. Box)	
P.O. 97 CHINO VALLEY	(Street or P.O. Box) AZ. 86323	
(On P.O. 97	(Street or P.O. Box)	· · ·
(Or P.O. 97 CHINO VALLEY (City) B.T. TIMMS	(Street or P.O. Box) AZ 86323 (State) (Zip Code)	Beyn - [ · (
(Or P.O. 97 CHINO VALLEY (City) B.T. TIMMS (Or	(Street or P.O. Box) AZ. 86323	Beyn ( (Owner's Signature)
(Or P.O. 97 CHINO VALLEY (City) B.T. TIMMS	(Street or P.O. Box) AZ 86323 (State) (Zip Code) wner's Name - Please Print) (Street or P.O. Box)	Beyn ( (Owner's Signature)
(Or P.O. 97 CHINO VALLEY (City) B.T. TIMMS (Or	(Street or P.O. Box) AZ 86323 (State) (Zip Code) wner's Name - Please Print)	Beyn ((Owner's Signature)

gv 06.max

J _

				1.1
(Original Marine Diseas Diseas)	(On	vner's Signature)	·	
(Owner's Name - Please Print)	(0)	ARCI W DIRRIGHTO J		6323
(Street or P.O. Box)	(City)	(State)		(Zip Code)
(DINGE OF LOCAL DARY			*****	
			-	
(Owner's Name - Please Print)	(0)	vner's Signature)	2	
		PH	2006	3
(Street or P.O. Box)	(City)	(Stute)	A	(Zip Code
		E	9	NEC
(Omarka Marga, Diaga, Brind)	(0)	vner's Signatur	28	SE
(Owner's Name - Please Print)	(0)			ATE
Street and A Bank	10.00	(Sim)	_P_	(Zip Code)
(Street or P.O. Box)	(City)		@	(ALL) BOUD
511 명령 : 2016 - 2017 - 2017 - 2016 - 2016 - 2016 - 2016 - 2016 - 2016 - 2016 - 2016 - 2016 - 2016 - 2016 - 2016		A	-	0
(Owner's Name - Please Print)	(0)	wner's Signature)		
(Street or P.O. Box)	(City)	(State)		(Zip Code
	ICTIONS	And a state of the second	and the second second	Contraction and the second
anding of the assessment year for which this waiver is sought. The claimant(s) must fill in the date in paragraph 2 for the beginning of the assessment year for which this waiver is sought. All claim and site names and Bureau of Land Management (BLM) sorial numbers must be listed for the mining claims, mill sites, and tunnel sites for which the waiver is sought.	1999 in the proper BLM State 8. For all mining claims which affidavit of labor on or befor filing of this waiver. For all record a notice of intent to h	and file for a waiver no Office). h require assessment we re the December 30th in l other mining claims of old on or before the De-	a later the ork, you mundiately	m Septembe must record ly following itvid, you s
The claimant(a) must fill in the date in paragraph 2 for the beginning of the assessment year for which this waiver is sought. All claim and site names and Bureau of Land Management (BLM) serial numbers must be listed for the mining claims, mill sites, and tunnel sites for	1999 in the proper BLM State 8. For all mining claims which affidavit of labor on or befor filing of this waiver. For all	and file for a waiver an o Office). In require assessment we to the December 30th in 1 other uning claims or old on or before the De- tiver.	a later the numediated r alten we comber 30 niver and to hold i	ns September nsust record ly following invod, you n Dib immedia be waived i fer three aik
The claimant(a) must fill in the date in paragraph 2 for the beginning of the assessment year for which this waiver is sought. All claim and site names and Bureau of Land Management (BLM) sorial numbers must be listed for the mining claims, mill sites, and tunnel sites for which the waiver is sought. All owners of the mining claims, mill sites, and tunnel sites and their addresses must be given. This waiver form asust be signed by all the claimants or their designated agent, in original form. If an agent is designated, a notarized designation of agent, signed by all of the claimants with proper address given, must be submitted with this waiver.	<ol> <li>1999 in the proper BLM State</li> <li>8. For all mining claims which affidavit of labor on or befor filing of this waiver. For all record a notice of intent to h following the filing of this with</li> <li>9. Mill and tunnel aitee may als payment of the maintenance</li> </ol>	and file for a waiver an o Office). In require assessment we to the December 30th in 1 other uning claims or old on or before the De- tiver.	a later the numediated r alten we comber 30 niver and to hold i	must record ly following lived, you n Dib immedia be waived i for three aite
The claimant(a) must fill in the date in paragraph 2 for the beginning of the assessment year for which this waiver is sought. All chim and site names and Bureau of Land Management (BLM) serial numbers must be listed for the raining claims, mill sites, and tunnel sites for which the waiver is sought. All owners of the mining claims, mill sites, and tunnel sites and their addresses must be given. This waiver form must be signed by all the claimants or their designated agent, in original form. If an agent is designated, a notarized designation of agent, signed by all of the claimants with proper address given, must be submitted with this waiver.	1999 in the proper BLM State 8. For all mining claims which affidavit of labor on or befor filing of this waiver. For a record a notice of intent to h following the filing of this wi 9. Mill and tunnel aites may als psynaut of the maintenance required to be filed by the De HOURS STATEMENT	and file for a waiver no o Office). In require assessment we to the December 30th is odd on or before the De- iver. The be listed upon this wa fee. A notice of intent comber 30th following the	a later the neurodisted r siten we consider 30 aiver and to hold i ho filling 0	a Septembe neust record ly following twied, you n Dih immedia Dih immedia les waiwed i fer these nik f this waive
The claimant(a) must fill in the date in paragraph 2 for the beginning of the assessment year for which this waiver is sought. All claim and site names and Bureau of Land Management (BLM) sorial numbers must be listed for the mining claims, mill sites, and tunnel sites for which the waiver is sought. All owners of the mining claims, mill sites, and tunnel sites and their addresses must be given. This waiver form must be nigned by all the claimants or their designated agent, in original form. If an agent is designated, a notarized designation of agent, signed by all of the claimants with proper address given, must be submitted with this waiver.	1999 in the proper BLM State 8. For all mining claims which affidavit of labor on or befor filing of this waiver. For all record a notice of intent to h following the filing of this wai 9. Mill and tunnel sites may als payment of the maintenance required to be filed by the De HOURS STATEMENT The Paperwork Reduction Act of This information is being collect for a waiver from the payment o	and file for a waiver an o Office). h require assessment we re the Docember 30th an old on or before the Doc dver. to be listed upon this we fee. A notice of intant comber 30th following the 1995 requires us to inform old to allow the BLM to for \$100 per mining claim	a later the neurodistel remodistel ration we consider 30 aiver and to hold i he fifting o m you that determin a or site a	as September newst secore hy following twied, you m Dib immedia be waiwed i for these waiwe for these waive of this waive the of you que
The claimant(a) must fill in the date in paragraph 2 for the beginning of the assessment year for which this waiver is sought. All claim and site names and Bureau of Land Management (BLM) sorial numbers must be listed for the mining claims, mill sites, and tunnel sites for which the waiver is sought. All owners of the mining claims, mill sites, and tunnel sites and their addresses must be given. This waiver form taust be nigned by all the claimants or their designated agent, in original form. If an agent is designated, a notarized designation of agent, signed by all of the claimants with proper address given, must be submitted with this waiver. NOTICE/BURDEN For Privacy Act of 1974 and the regulations in 43 CFR 2.48(d) provide that you be misted the following information in connection with the information required by	1999 in the proper BLM State 8. For all mining claims which affidavit of labor on or befor filing of this waiver. For al record a notice of intent to h following the filing of this wai 9. Mill and tunnel aites may als psyment of the maintenance required to be filed by the De HOURS STATEMENT The Paperwork Reduction Act of This information is being collect	and file for a waiver no o Office). In require assessment we to the December 30th in old on or before the De- liver. The belinted upon this wa fee. A notice of intant comber 30th following the 1995 requires us to inform of to allow the BLM to f \$100 per mining claim for implementing regulat	b later the neurodistel resolution of the side way on about 31 aiver and to hold i he filling o in you that determin a or site r itom at 4.	a Septembe neust record ly following itvod, you a Dih immedia it m these site of this waive of this waive tt o if you qua maintonance 3 CFR 3833
The claimant(a) must fill in the date in paragraph 2 for the beginning of the assessment year for which this waiver is sought. All chim and site names and Bureau of Land Management (BLM) sorial numbers must be listed for the raining claims, mill sites, and tunnel sites for which the waiver is sought. All owners of the mining claims, mill sites, and tunnel sites and their addresses must be given. This waiver form must be nigned by all the claimants or their designated agent, in original form. If an agent is designated, a notarized designation of agent, signed by all of the claimants with proper address given, must be submitted with this waiver. NOTICE/BURDEN F as Privacy Act of 1974 and the regulations in 43 CFR 2.48(d) provide that you be raished the following information is connection with the information required by a certification of waiver from result foco. UTHORITY: 30 U.S.C. 28-284; 43 U.S.C. 1201, 1457, 1740, and 1744; and 43 R 3830. HINCEPLE PURPOSE: This information is to be used to varify that the mer(s) (claimants) of a mining claim has complied with 30 U.S.C. 28f and is mining claim has complied with 30 U.S.C. 28f and is mining claim has complied with 30 U.S.C. 28f and is mining claim has complied with 30 U.S.C. 28f and is mining claim has complied with 30 U.S.C. 28f and is mining claim has complied with 30 U.S.C. 28f and is mining claim has complied with 30 U.S.C. 28f and is mining claim has complied with 30 U.S.C. 28f and is mining claim has complied with 30 U.S.C. 28f and is find to priving the maintenance for for the second seco	1999 in the proper BLM State 8. For all mining claims which affidavit of labor on or befor filing of this waiver. For all record a notice of intent to h following the filing of this wi 9. Mill and tunnel sites may als psyment of the maintenance required to be filed by the De OURS STATEMENT The Paperwork Reduction Act of This information is being collector for a waiver from the payment o established in 30 U.S.C. 28 and t response to this request is require	and file for a waiver an o Office). In require assessment we re the December 30th in 1 other mining claims or old on or before the Dec ilver. To be listed upon this wa fee. A notice of intent camber 30th following the 1995 requires us to inform of to allow the BLM to f \$100 per mining claim the implementing regular and in accordance with t	b later the inmediate inmediate inmediate railon was comber 30 aiver and it to hold i he filling o m you that determin a or site r tions at 4 the entitle pond to th	as September neuest recorr lived, you a Dth immedia for these all of this waived i for these all of this waived as the second second of the second second for the second second second second for the second second second second second for the second second second second second for the second second second second second second second for the second second second second second second second for the second second second second second second second second second for the second s
The claimant(a) must fill in the date in paragraph 2 for the beginning of the assessment year for which this waiver is sought. All chim and site names and Bureau of Land Management (BLM) serial numbers must be listed for the raining claims, mill sites, and tunnel sites for which the waiver is sought. All owners of the mining claims, mill sites, and tunnel sites and their addresses must be given. This waiver form must be nigned by all the claimants or their designated agent, in original form. If an agest is designated, a notarized designated agent, is argued all of the claimants with proper address given, must be submitted with this waiver. NOTICE/BURDEN F agent, Signed by all of the claimants with proper address given, must be automitted with this waiver. NOTICE/BURDEN F a Privacy Act of 1974 and the regulations in 43 CFR 2.48(d) provide that you be misted the following information in connection with the information required by a conflication of waiver from reatal foce. UTHORITY: 30 U.S.C. 28-284; 43 U.S.C. 1201, 1457, 1740, and 1744; and 43 ?R 3830. INCEPLE PURPIOSE: This information is to be used to verify that the mer(f) (claimants) of a mining claim has complied with 30 U.S.C. 287 and is	1999 in the proper BLM State 8. For all mining claims which affidavit of labor on or befor filing of this waiver. For all record a notice of intent to h following the filing of this wi 9. Mill and tunnel aites may als payment of the maintenance required to be filed by the De OURS STATEMENT The Paperwork Reduction Act of This information is being collectu- for a waiver from the payment of established in 30 U.S.C. 28f and the response to this request is require bundfit. BLM would like you to know that Federal agency-aponsored informator OMB control number. Public resporting burden for this hours) per response, including maintaining data, and completing maintaining data, and completing maintaining data, and completing maintaining data, and completing Mathemation Collection Clearance N.W., Washington, D.C. 20240.	and file for a waiver no o Office). In require assessment we re the December 30th in old on or before the De- ilver. The be listed upon this wa fee. A notice of intant comber 30th following the 1995 requires un to inform of to allow the BLM to f \$100 per mining claim of in anotorenting regular and in accordance with the tyon do not have to resp atton collection unless it form is estimated to a it time to review insti- g and reviewing the f or any other aspect of	a later the numerical set or align we consider 30 aiver and the silfing of the filling of the form. D f this for	as September as September by following twived, you a Dih immedia los waiwed a for these aither for these aither as a constant is, or any or a currently v minutes (0 gathering prect commun. to the prect commun. to the

-

. 같은 한 ....

. .

a shran shi a s	
	291
	(216)
Form 3839-2 UNITED STATE (Fobruary 2003) DEPARTMENT OF THE	3 NTERIOR
BUREAU OF LAND MAN	AGEMENT FORM APPROVED
MAINTENANCE FEE WAIVER	Expares: November 30, 2003
SEE INSTRUCTIONS ON	
<ol> <li>The undersigned and all related parties owned ten or fewer m States of America on September 1, 2006</li> <li>The undersigned have performed the assessment work require filing this form; an affidavit of assessment work must be record</li> <li>The undersigned understand that if the assessment work oblig year only); a notice of intent to hold reciting this condition mu</li> <li>The undersigned understand that mill and tunnel sites may also a notice of intent to hold for these sites is required to be record</li> </ol>	tion has not yet come due under 30 U.S.C. 28 (for those claims in their first asses it he recorded by the December 30th following the filing of this waiver. be listed upon this waiver and be waived from payment of the maintenance fee; ar bed by the December 30th immediately following the filing of this waiver.
<ol> <li>The undersigned understand and acknowledge that pursuant fraudulent document with the Bureau of Land Management may</li> <li>The mining claims, mill or tunnel sites for which this waiver fit</li> </ol>	to 43 U.S.C. 1212 and 18 U.S.C. 1001; the filing or recording of a false, fictition y result in a fine of up to \$250,000, a prison term not to exceed five years, or both. on payment of the maintenance fees is requested are:
CLAIM OR SITE NAME	BLM RECORDATION SERIAL NUMBE
1. LUCKY KATHY	AMO# 356 27
2.	
3.	
4.	
5.	
6.	
7.	
8,	
9,	
10.	
The owner(s) (claimants) of the above mining claims and sites ar	
J.F. BURKE	(Owner's Signature)
(Owner's Name - Please Print) P.O. 97	(Cratitor a culture of the
(Strest or P.O. Box)	Amile
CHINO VALLEY AZ. 8632 (City) (State) (Zip	3 Code)
(any) (any) (any	D.
B. TIMM (Owner's Name - Please Print)	(Owner's Stature)
P.O. 97	( contracting and contracting
(Street or P.O. Box)	
CHINO VALLEY AZ. 8632 (City) (State) (Zip	3 Code)
(eac) (cam) (cab	
	(Owner's Signature)
(Comer Mana Bana Dreet	for a rise of the rest of the
(Owner's Name - Please Print)	시작 영화 영상 영상 영상 영상 전상 전성
(Owner's Name - Please Print) (Street or P.O. Box)	
(Street or P.O. Box)	Code
(Street or P.O. Box)	Code)

	성진 문제 없다	(397
(February 2003) DEPARTMENT	D STATES OF THE INTERIOR	R
	ND MANAGEMENT	FORM APPROVED OMB NO. 1004-0114
	ONS ON REVERSE	Expires: November 30, 2003
1. This small miner waiver is filed for the assessment y		A STATE OF A STAT
<ol> <li>The undersigned and all related parties owned ten o States of America on September 1, 2006</li> <li>The undersigned have performed the assessment work filing this form; an affidevit of assessment work must</li> </ol>	r fewer mining claims, mill, or tun ik required by law for each mining at he recorded by the December 30th	nel sites located and maintained on Federal lands in the Unit a claim listed prior to filling this watver and understand that
year only); a notice of intent to hold reciting this con 5. The undersigned understand that mill and tunnel site a notice of intent to hold for these sites is required to 6. The undersigned understand and acknowledge that	dition must be recorded by the Dec s may also be listed upon this waive be recorded by the December 30th pursuant to 43 U.S.C. 1212 and 1 gement may result in a fine of up to	ember 30th following the filing of this waiver. er and be waived from payment of the maintenance fee; and the immediately following the filing of this waiver. (8 U.S.C. 1001; the filing or recording of a false, fictutious, \$250,000, a prison term not to exceed five years, or both.
CLAIM OR SITE	NAME	BLM RECORDATION SERIAL NUMBER
1. STONS ROOST #1& 2	and an annual state of the later of the state of the stat	356823
2.	-go an an an an Alba Alba Alba Alba Alba Ang a	
3.	NATURA (A And Canada and A	
4.	Banarana ar an an Addining Banarana - Yan an a	
5.	en en de la marche de la génération de la management de la construction de la paper en en en de la de la defendé	X NCC
б.		AF 8 TA
7.		
8.		A NO
9.		
10.	and the second	
The owner(s) (claimants) of the above mining claims an	id sites are:	
J.F. BURKE (Owner's Name - Please Print)	Manifeldition and an end of the second s	(Owner Signature)
P.O.97		
(Strest or P.O. Box)	86323	
CHINO VALLEY AZ. (City) (State)	(Zip Code)	
S.A. MUELLER	$\langle \rangle$	Q Mas USAN
S.A. MOELLER (Owner's Name - Please Print)	200	(Owner's Signature)
P.O.97	Nyisaaniyi kasala ka Jana ya Kasala ya Yugaya kunda	
(Street or P.O. Box) CHINO VALLEY AZ	86323	
(City) ALLEY ALLEY (State)	(Zip Code)	
(Owner's Name - Please Print)		(Owner's Signature)
(Street or P.O. Box)	and highlighting the statement of the statement	ENTERED IN COMPUTER
(course of the total)		
(City) (State) (Continued on reverse)	(Zip Code)	

stnsrst06.max

#### DEPART IT OF THE INTERIOR BUREAU OF LAND MANAGEMENT

## MAINTENANCE FEE PAYMENT WAIVER CERTIFICATION

FORM APPROVED OMB NO. 1004-0114 Expires September 30, 1999

This small miner waiver is filed to hold the claims/sites listed below for the assessment year beginning at noon on the first September 1 following the official filing of this form with BLM.

The undersigned owner(s) of the mining claims/sites listed below hereby certify under penalty of 18 U.S.C. 1001 and 43 U.S.C. 1212 that:

I/We control, or will control, ten or fewer mining claims/sites located and maintained on Federal land in the United States of America on the August 31 that is one day before the beginning of the assessment year indicated in line one above.

L/We have/will performed/perform assessment work upon the claims listed below for the current assessment year as of the August 31 indicated in line three above. This work meets the requirements of the General Mining Law of 1872, as amended; the Act of August 10, 1993; and the regulations at 43 CFR 3833 and 3850. Such work will be described on our affidavit of labor. Listing a site on this form constitutes a filing of a Notice of Intention to Hold for that site. I enclose a \$5.00 per site service charge (recording fee) for each site listed.

Please check this box if the following statement applies to you. I/We relinquish my/our claims and/or sites not listed below.

The mining claims and sites for which the above waiver from payment of the maintenance fees is made are:

CLAIM NAME	BLM	RECORDATION S	ERIAL NUMBER
1. Stons Roost # 1&2	АМС	# 356823	
2.			
3.		-0 ~2	ban2
4.		<u>-00</u>	
5.		ALG 2	BUREC
6.		ARIZ ARIZ	NAGE NAGE
7.		ZON	
8.			Z,
9.			
10.			
(Owner's Name - Please Print)	Com	ner's Signature)	Notary Public - State of Arize YAVAPAI COUNTY Wy Comm. Expires Aug. 17, 1
(Street or P.O. Box)	<u>Chino</u> Valley		
(SILCEL OF P.U. BOX)		$\underline{AZ}$	86323
	(City)	<u>AZ.</u> (State)	86323 (Zip Code)
S.Mueller (Owner's Name - Please Print)	(City)	(State)	
S.Mueller	(City)	(State) Color ner's Signature)	(Zip Code)
S.Mueller (Owner's Name - Please Print)	(City)	(State)	
S.Mueller (Owner's Name - Please Print) P.O. 97	(City) <u>S. Mur</u> (Owr Chino Valley (City)	(State) (State) her's Signature) Az. (State)	(Zip Code) 86323
S.Mueller (Owner's Name - Please Print) P.O. 97 (Street or P.O. Box)	(City) <u>S. Mur</u> (Owr Chino Valley (City)	(State) (State) her's Signature) A Z .	(Zip Code) 86323
S.Mueller (Owner's Name - Please Print) P.O. 97 (Street or P.O. Box)	(City) <u>S. Mur</u> (Owr Chino Valley (City)	(State) (State) her's Signature) Az. (State)	(Zip Code) 86323
S.Mueller (Owner's Name - Please Print) P.O. 97 (Street or P.O. Box) (Owner's Name - Please Print) (Street or P.O. Box)	(City) Chino Valley (City) (Own	(State) (State) AZ. (State) (State) (State)	(Zip Code) 86323 (Zip Code)

(Owner's Name - Please Print)	(Owner's Signature)
(Street or P.O. Box)	(City) (State) (Zip Code)
(Owner's Name - Please Print)	(Owner's Signature)
(Street or P.O. Box)	(City) (State) (Zip Code)
(Owner's Name - Please Print)	(Owner's Signature)
(Street or P.O. Box)	(City) (State) (Zip Code)
(Owner's Name - Please Print)	(Owner's Signature)
(Street or P.O. Box)	(City) (State) (Zip Code)
INSTE the regulations at 43 CEP 3933 and 2860.	RUCTIONS
<ol> <li>This waiver must be filed in advance of the assessment year for which a waiver is sought, but in no even be filed later than the August 31st preceding the assessment year for which the waiver is sought.</li> <li>You must still record your affidavit of assessment work for claims listed and/or Notices of Intention to Hold for any sites listed with the BLM by each December 30th, and the local recording office under State law, as in the past.</li> <li>A \$5.00 service charge (recording fee) is required for all sites listed, otherwise a separate notice of intent to hold must be filed by December 30.</li> <li>This waiver must be filed in the BLM State Office where the mining claims are recorded.</li> <li>If the claims and sites are located in more than one State, a separate waiver form must be filed in sech State in which they are held. The total number of claims and sites listed on separate waiver forms cannot exceed ten.</li> <li>All claim names and Bureau of Land Management (BLM) serial numbers must be listed for all mining claims and sites for which a waiver is sought.</li> </ol>	<ul> <li>8. All owners and their addresses must be listed.</li> <li>9. This waiver form must be signed by all of the owners or their designated agent. If an agent is designated, a statement appointing the agent, signed by all of the owners, must be submitted with this certification, if a designation of agent is not currently on file with the BLM State office where your claims and sites are recorded.</li> <li>10. Mining claims and sites held by a husband and wife, either jointly or individually, or their children under the age of discretion, shall be counted towards the 10 claim limit. Mining claims and sites held in co-ownership, or by an association of locators, by a partnership, or by a corporation shall be counted towards the 10 claim limit for claimants that have an interest in these entities.</li> <li>11. Failure to pay the maintenance fee or meet the requirements for waiver from payment of the maintenance fee by any August 31st deadline for the following assessment year shall cause the mining claims and sites to be declared null and void.</li> <li>HOURS STATEMENT</li> <li>The Paperwork Reduction Act of 1980 (44 U.S.C. 3501, et seq.) requires us to tell you that:</li> <li>This information is being collected to allow the BLM to determine if you qualify for a waiver from the payment of S100 per mining claim maintenance fee established by the Act of August 10, 1993 (107 Stat. 312) and the implementing regulations at 43 CFR 3833 and 3850. A response to this request is required in accordance with the statute (107 Stat. 312) to retain your banefit.</li> <li>Public reporting burden for this form is estimated to average 8 minutes per response, including time to review instructions, gathering and maintaining data, and completing and reviewing the form. Direct comments regarding this burden estimate, or any other aspect of this form, to the Department of the Interior. Bureau of Land Management, Information Collection Clearance Officer (DW-1011 Denver Federal Genter, Building 40, P.O. Box 25047, Denver, CO 80225-0047</li></ul>
Federal, State, local or foreign agencies when needed for enforcement of civil or criminal codes or applicable regulations concerning title rights upon the public land. EFFECT OF NOT PROVIDING INFORMATION: Disclosure of this information is required by the Act of August 10, 1993 (107 Stat. 312) and 43 CFR 3833 for those ower(s) wishing to take the small miners waiver allowed under 43 CFR 3833 and 3850. Failure to supply the information required in this form to support the owner(s) certification of waiver from payment of the otherwise required maintenance fees will result in the waiver being disallowed and the mining claims declared null and void by the Bureau of Land Management (BLM).	FOR OFFICIAL USE ONLY

# DEPAR T OF THE INTERIOR BUREAL LAND MANAGEMENT

#### MAINTENANCE FEE PAYMENT WAIVER CERTIFICATION

FORM APPROVED OMB NO. 1004-0114 Expires September 30, 1999

This small miner waiver is filed to hold the claims/sites listed below for the assessment year beginning at noon on the first September 1 following the official filing of this form with BLM.

The undersigned owner(s) of the mining claims/sites listed below hereby certify under penalty of 18 U.S.C. 1001 and 43 U.S.C. 1212 that:

L/We control, or will control, ten or fewer mining claims/sites located and maintained on Federal land in the United States of America on the August 31 that is one day before the beginning of the assessment year indicated in line one above.

L/We have/will performed/perform assessment work upon the claims listed below for the current assessment year as of the August 31 indicated in line three above. This work meets the requirements of the General Mining Law of 1872, as amended; the Act of August 10, 1993; and the regulations at 43 CFR 3833 and 3850. Such work will be described on our affidavit of labor. Listing a site on this form constitutes a filing of a Notice of Intention to Hold for that site. I enclose a \$5.00 per site service charge (recording fee) for each site listed.

Please check this box if the following statement applies to you.

I/We relinguish my/our claims and/or sites not listed below.

The mining claims and sites for which the above waiver from payment of the maintenance fees is made are:

Stons Hidde Hole		AMC # 356822	
- 		AND IT JUNK//	
		S S S	LAN
		TATE NAR	
		ALLON ALLON	NAC
		FICE 2	A CENE
		2:27	
			BAR CONTRACTOR
'e understand and acknowledge that pursuant to 43 U.S.C. 1212 and 18 'eau of Land Management may result in a fine of up to \$10,000, a prison J.F. Burke	3 U.S.C. 1001, the filing of term not to exceed five year	FOR J.F. BURKE a false, fictitious, or fraudu s, or both.	Jetent document with th YOLI MANET YavaPal COUNTY YavaPal COUNTY
(Owner's Name - Please Print)		(Owner's Signature)	my Commic Aprice mug and
P.O. 97 (Street or P.O. Box)	Chino Valley (City)	<u>AZ</u> . (State)	<u>86323</u> (Zip Code)
B. Albright (Owner's Name - Please Print)	B.A	(Owner's Signature)	
P.O. 97	Chino Valley	17	86323
(Street or P.O. Box)	(City)	(State)	(Zip Code)
		(Owner's Signature)	
(Owner's Name - Please Print)			
(Owner's Name - Please Print) (Street or P.O. Box)	(City)	(State)	(Zip Code)
	(City)	(State) (Owner's Signature)	(Zip Code)

			· · · · ·
(Owner's Name - Please Print)	. (Owner	s Signature)	
(Sircei or P.O. Box)	(City)	(State)	(Zip Code)
(Owner's Name - Please Print)	(Owner's	Signature)	
(Street or P.O. Box)	(City)	(State)	(Zip Code)
(Owner's Name - Please Print)	(Owner's	Signature)	
(Street or P.O. Box)	(City)	(State)	(Zip Code)
(Owner's Name - Please Print)	(Owner's	Signature)	
(Street or P.O. Box)	(City)	(State)	(Zip Code)
<ol> <li>This certification of waiver from payment of maintenance fees is made under the regulations at 43 CFR 3833 and 3850.</li> <li>This waiver must be filed in advance of the assessment year for which a waiver is sought, but in no event be filed later than the August 31st preceding the assessment year for which the waiver is sought.</li> <li>You must still record your affidavit of assessment work for claims listed and/or Notices of Intention to Hold for any sites listed with the BLM by each December 30th, and the local recording office under State law, as in the past.</li> <li>A \$5.00 service charge (recording fee) is required for all sites listed, otherwise a separate notice of intent to hold must be filed by December 30.</li> <li>This waiver must be filed in the BLM State Office where the mining claims are recorded.</li> <li>If the claims and sites are located in more than one State, a separate waiver form must be filed in each State in which they are held. The total number of claims and sites listed on separate waiver forms cannot exceed ten.</li> <li>All claim names and Bureau of Land Management (BLM) serial numbers must be listed for all mining claims and sites for which a waiver is sought.</li> </ol>	<ul> <li>8. All owners and their addresses must in agent. If an agent is designated, a star of the owners, must be submitted with agent is not currently on file with the sites are recorded.</li> <li>10. Mining claims and sites held by individually, or their children under towards the 10 claim limit. Mining counted towards the 10 claim limit for entities.</li> <li>11. Failure to pay the maintenance fee or payment of the maintenance fee by an assessment year shall cause the mining void.</li> </ul>	by all of the owner tement appointing the vith this certification BLM State office we a husband and with the age of discretion laims and sites held armership, or by a r claimants that hav	le agent, signed by all h, if a designation of here your claims and fe, either jointly or on, shall be counted l in co-ownership, or corporation shall be e an interest in these ents for waiver from
NOTICE/BURDEN H The Privacy Act of 1974 and the regulation in 43 CFR 2.48(d) provide that you be urnished the following information in connection with the information required y this certification of exemption from rental fees form. UTHORITY: 30 U.S.C. 28-28k; 43 U.S.C. 1201, 1740, and 1744; 43 CFR 833 and 3850. RINCIPLE PURPOSE: This information is to be used to verify that the wher(s) of a mining claim has complied with the Act of August 10, 1993 (107 tat. 312), and is entitled to perform assessment work in lieu of paying the aintenance fee for the mining claims listed on this form. OUTINE USE: (1) Adjudication of the claimant(s) certification of waiver from ying the maintenance fee otherwise required by the Act of August 10, 1993 (107 at. 312). (2) Disclosure may be made to appropriate Federal agencies when cation is made within the agency's geographic area of responsibility. (3) formation from the record and/or the record will be transferred to the appropriate detral, State, or local agency, or a member of the public in response to a specific quest for pertinent information. (4) Information may also be provided to the partment of Justice or in a proceeding before a court or adjudicative body; or to deral, State, local or foreign agencies when needed for enforcement of civil or minial codes or applicable regulations concerning title rights upon the public 33 for those ower(s) wishing to take the small miners waiver allowed under 43 R 3833 and 3850. Failure to supply the information required in this form to prom the owner(s) certification of waiver from payment of the otherwise quired maintenance fees will result in the waiver being disallowed and the ning claims declared null and void by the Bureau of Land Management (BLM).	The Paperwork Reduction Act of 1980 (44 you that: This information is being collected to allow for a waiver from the payment of \$10 established by the Act of August 10, 1993 regulations at 43 CFR 3833 and 3850. A accordance with the statute (107 Stat. 312) the Public reporting burden for this form is response, including time to review instruction completing and reviewing the form. Di- estimate, or any other aspect of this form, to of Land Management, Information Collection Federal Center, Building 40, P.O. Box 250 Office of Management and Budget, Paper Washington, D.C. 20503. BLM would like you to know that you do not Federal agency-sponsored information collect OMB control number.	w the BLM to deter 0 per mining clain (107 Stat. 312) and response to this red o retain your benefit 'estimated to avera- ons, gathering and ma- rect comments regi the Department of the on Clearance Officer 147. Denver, CO 80 work Reduction Pro- bothave to respond to thon unless it display	mine if you qualify n maintenance fee d the implementing quest is required in age 8 minutes per aintaining data, and arding this burden be Interior, Bureau (DW-101) Denver 0225-0047 and the oject (1004-0114).

•

#### DEPART T OF THE INTERIOR BUREAU OF LAND MANAGEMENT

# MAINTENANCE FEE PAYMENT WAIVER CERTIFICATION

FORM APPROVED OMB NO. 1004-0114 Expires September 30, 1999

This small miner waiver is filed to hold the claims/sites listed below for the assessment year beginning at noon on the first September 1 following the official filing of this form with BLM.

The undersigned owner(s) of the mining claims/sites listed below hereby certify under penalty of 18 U.S.C. 1001 and 43 U.S.C. 1212 that:

1/We control, or will control, ten or fewer mining claims/sites located and maintained on Federal land in the United States of America on the August 31 that is one day before the beginning of the assessment year indicated in line one above.

UWe have/will performed/perform assessment work upon the claims listed below for the current assessment year as of the August 31 indicated in line three above. This work meets the requirements of the General Mining Law of 1872, as amended; the Act of August 10, 1993; and the regulations at 43 CFR 3833 and 3850. Such work will be described on our affidavit of labor. Listing a site on this form constitutes a filing of a Notice of Intention to Hold for that site. I enclose a \$5.00 per site service charge (recording fee) for each site listed.

Please check this box if the following statement applies to you.

I/We relinquish my/our claims and/or sites not listed below.

The mining claims and sites for which the above waiver from payment of the maintenance fees is made are:

	CLAIM NAME	BLM RECORDATION SERIAL NUMBER
1.	Crazy 8 # 1-2-3-4	AMC # 356825
2.		
3.		
4.	·	
5.		HOS AN
6.		AUG 2
7.		
8.		NON PERMEN
9.		
10.		

All owner(s) of the above mining claims and sites are filing for this waiver.

1/We understand and acknowledge that pursuant to 43 U.S.C. 1212 and 18 U.S.C. 1001, the filing of a false, fictitious, or fraudulent document with the Bureau of Land Management may result in a fine of up to \$10,000, a prison term not to exceed five years, of both.

Bob Heck	15 tet		
(Owner's Name - Please Print)	Own	er's Signature)	
P.O. Box 97	Ching Val	Don De	86323
(Street or P.O. Box)	(City)	(State)	(Zip Code)
B. Albright (Owner's Name - Please Print)	B-Albrig	er's Signature)	
F.O. Box 97			
(Street or P.O. Box)	(City)	(State)	(Zip Code)
B.T. Timm	Bune	in	
(Owner's Name - Please Print)	(Ówn	er's Signature) plue	Upi manette
P.O. Box 97	1	FUT J.F. LAL	OFFICIAL SEAL
(Street or P.O. Box)	(City)	(State)	(Zip Code)
J.F. Burke		Notar Ny Co	y Public: Stats di Aluzia YAVAPAI COUNTY mm. Expires Aug. 17, 2005
(Owner's Name - Please Print) P.O. Box 97 ENTERED INTO COMPLETER	Owne	er's Signature)	86323
(Street or P.O. Box)	(City)	(State)	(Zip Code)

		,	
			· · · · · · · · · · · · · · · · · · ·
(Owner's Name - Please Print)			
	(Ow	ner's Signature)	
(Street or P.O. Box)			
	(City)	(State)	(Zip Code
(Owner's Name - Please Print)		ner's Signature)	
	(0#1	ers Signature)	
(Street or P.O. Box)	(City)		
		(State)	(Zip Code
(Owner's Name - Please Print)			
· · · · · · · · · · · · · · · · · · ·	(Own	er's Signature)	
(Street or P.O. Box)	_		
	(City)	(State)	(Zip Code)
(Owner's Name - Please Print)			
	(Owne	er's Signature)	
(Street or P.O. Box)		· · · · · · · · · · · · · · · · · · ·	
	(City)	(State)	(Zip Code)
<ol> <li>This certification of waiver from payment of maintenance fees is made under the regulations at 43 CFR 3833 and 3850</li> </ol>	RUCTIONS		
2. This waiver must be gue t	8. All owners and their addresses mu	est be listed.	
<ol> <li>This waiver must be filed in advance or the assessment year for which a waiver is sought, but in no event be filed later than the August 31st preceding the assessment year for which the waiver is sought.</li> </ol>	9. This waiver form much here		
3. You must still month and the bought	U UI DC OWners much ha and the	appointing in	Capent cionad bus
<ol> <li>You must still record your affidavit of assessment work for claims listed and/or Notices of Intention to Hold for any sites listed with the BLM by each December 30th, and the local recording office under State how each</li> </ol>	agent is not currently on file with sites are recorded.	the BLM State office w	here your claims as
4. A \$5.00 service channel (			
<ol> <li>A \$5.00 service charge (recording fee) is required for all sites listed, otherwise a separate notice of intent to hold must be filed by December 30.</li> <li>This waiver must be filed in the Rt 40.000 must be filed by December 30.</li> </ol>	10. Mining claims and sites held b individually, or their children und towards the 10 claim limit. Minin	y a husband and wif	e. either jointly c
<ol> <li>This waiver must be filed in the BLM State Office where the mining claims are recorded.</li> </ol>	towards the 10 claim limit. Minin	g claims and sites held	in co-ownership
6. If the claims and sting of the	by an association of locators, by counted towards the 10 claim limit entities.	for claimants that have	corporation shall b
form must be filed in each State in which they are held. The total number of claims and sites listed on separate waiver forms cannot exceed ten.			
7. All claim as a second and the second seco	<ol> <li>Failure to pay the maintenance fee payment of the maintenance fee by</li> </ol>	or meet the requireme	The fact was to set
must be listed for all mining claims and sites for which a waiver is sought.	payment of the maintenance fee assessment year shall cause the min void.	any August 31st deadlin	ne for the following
The Private Annual NOTICE/BURDEN	HOURS STATEMENT	a creation and sites to c	be declared null and
er excitiption from rental feer faither internation required	The Paperwork Reduction Act of 1980 you that:	(44 U.S.C. 3501, et sea	) requirer up to a t
AUTHORITY: 30 U.S.C. 28-28k; 43 U.S.C. 1201, 1740, and 1744; 43 CFR	This information is being collected to a for a waiver from the payment of S established by the Act of America	low the BING	
PRINCIPLE DUDDES	for a waiver from the payment of S established by the Act of August 10, 19 regulations at 43 CFR 3833 and 3850, accordance with the stanue 103	100 per mining claim	mine if you qualify a maintenance for
PRINCIPLE PURPOSE: This information is to be used to verify that the owner(s) of a mining claim has complied with the Act of August 10, 1993 (107 maintenance fee for the mining claim is entitled to perform assessment work in lieu of period.	accordance with the stanue (107 Size 210	A response to this rea	mest is required
maintenance fee for the mining claims listed on this for			
KOUTINE HEEL AND AND A	response, including time to review instruction completing and reviewing the form, estimate, or any other aspect of the form.	tions, gathering and ma	ge 8 minutes per
paying the maintenance fee otherwise required by the Act of August 10, 1993 (107) Stat. 312). (2) Disclosure may be made to appropriate Federal agencies (107)	of Land Management aspect of this form,	to the Department of the	ung uns burden
Information from it all all all all all all all all all al	Federal Contest D internation Collec	tion Clearance Org	manor, Bureau
receral. State, or local agency, or a member of the mansferred to the appropriate	Washington, D.C. 20503	erwork Reduction Proj	icci (100+ other
Ederal Size or in a proceeding before also be provided to the	BLM would like you to know that you do Federal agency-sponsored information coll. OMB control number	not have to respond to a	
Federal. State, local or foreign agencies when needed for enforcement of civil or to criminal codes or applicable regulations concerning title rights upon the activities of the concerning title rights upon the	Federal agency-sponsored information coll OMB control number.	ection unless it displays	a currently valid
and about the public 1	FOR OFFICIAL	USE ONLY	
EFFECT OF NOT PROVIDING INFORMATION		USE UNLY	
CPR 1833 and some " " " " " " " " " " " " " " " " " " "			
UPOOR the start of autopy the information of the under 41			
support the owner(s) certification of waiver from payment of the owner(s) certification of waiver from payment of the otherwise mining claims declared null and void by the Bureau of Land Management (BLM).			
Land Vind by the Bureau of Land Management (BLM).			

97

. . . . . . .

#### DEF MENT OF THE INTERIOR BUREAU OF LAND MANAGEMENT

# MAINTENANCE FEE PAYMENT WAIVER CERTIFICATION

FORM APPROVED OMB NO. 1004-0114 Expires September 30, 1999

This small miner waiver is filed to hold the claims/sites listed below for the assessment year beginning at noon on the first September 1 following the official filing of this form with BLM.

The undersigned owner(s) of the mining claims/sites listed below hereby certify under penalty of 18 U.S.C. 1001 and 43 U.S.C. 1212 that:

1/We control, or will control, ten or fewer mining claims/sites located and maintained on Federal land in the United States of America on the August 31 that is one day before the beginning of the assessment year indicated in line one above.

L/We have/will performed/perform assessment work upon the claims listed below for the current assessment year as of the August 31 indicated in line three above. This work meets the requirements of the General Mining Law of 1872, as amended; the Act of August 10, 1993; and the regulations at 43 CFR 3833 and 3850. Such work will be described on our affidavit of labor. Listing a site on this form constitutes a filing of a Notice of Intention to Hold for that site. I enclose a \$5.00 per site service charge (recording fee) for each site listed.

#### Please check this box if the following statement applies to you. If We relinquish my/our claims and/or sites not listed below.

The mining claims and sites for which the above waiver from payment of the maintenance fees is made are:

CLAIM NAME		BLM RECORDATION S	SERIAL NUMBER
I. Golden Venture #1		AMC # 356824	
2.			
3.			
4.			
5.		10 10	
б.		S. S.	LA
7.		ARI	
8		ARI ARI	ANACE
9.		TCC ZON/	MOC M
10.		2	
All owner(s) of the above mining claims and sites are filing for this waiver. I/We understand and acknowledge that pursuant to 43 U.S.C. 1212 and 18 Bureau of Land Management may result in a fine of up to \$10,000, a prison J. F. Burke		rs, or both.	OLI MANETH
(Owner's Name - Please Print)		(Owner's Signature)	Public - State of Arizona
P.O. 97 (Street or P.O. Box)	Chino Valle (City)	A REAL PROPERTY OF A REAP	<u>86323</u> (Zip Code)
S.A. Mueller (Owner's Name - Please Print)	5	(Owner's Signature)	~
P.O. 97 (Street or P.O. Box)	<u>Chino Vallę</u> (City)	y <u>Az</u> (State)	86323 (Zip Code)
B.T. Timm (Owner's Name - Please Print)	Bryn:	(Owner's Signature)	

P.O. 97	Chino Valley	Az.	86323
(Street or P.O. Box)	(City)	(State)	(Zip Code)
Jan A J aya pao pa	0. page		
(Owner's Name - Please Print)	(Own	er's Signature)	

	11/15/05 aB		
(Street or P.O. Box)	(City)	(State)	(Zip Code

(Owner's Name - Please Print)	
	(Owner's Signature)
(Street or P.O. Box)	(City) (State) (Zip Code)
(Owner's Name - Please Print)	(Owner's Signature)
(Street or P.O. Box)	(City) (State) (Zip Code)
(Owner's Name - Please Print)	(Owner's Signature)
-	(Owner's Signature)
(Street or P.O. Box)	(City) (State) (Zip Code)
(Owner's Name - Please Print)	(Owner's Signature)
(Street or P.O. Box)	(City) (State) (Zip Code)
INSTR	UCTIONS
<ol> <li>This certification of waiver from payment of maintenance fees is made under the regulations at 43 CFR 3833 and 3850.</li> </ol>	8. All owners and their addresses must be listed.
<ol> <li>This waiver must be filed in advance of the assessment year for which a waiver is sought, but in no event be filed later than the August 31st preceding the assessment year for which the waiver is sought.</li> </ol>	9. This waiver form must be signed by all of the owners or their designate agent. If an agent is designated, a statement appointing the agent, signed by a of the owners must be when ind which the ball of the owners.
3. You must still record your affidavit of assessment work for claims listed and/or Notices of Intention to Hold for any sites listed with the BLM by each December 30th, and the local recording office under State law, as in the past.	agent is not currently on file with the BLM State office where your claims an sites are recorded.
<ol> <li>A \$5.00 service charge (recording fee) is required for all sites listed, otherwise a separate notice of intent to hold must be filed by December 30.</li> <li>This waiver must be filed in the BLM State Office where the mining claims are recorded.</li> <li>If the claims and sites are located in more than one State equation.</li> </ol>	10. Mining claims and sites held by a husband and wife, either jointly or individually, or their children under the age of discretion, shall be counte towards the 10 claim limit. Mining claims and sites held in co-ownership, or by an association of locators, by a partnership, or by a corporation shall b counted towards the 10 claim limit for claimants that have an interest in thes entities.
<ul> <li>form must be filed in each State in which they are held. The total number of claims and sites listed on separate waiver forms cannot exceed ten.</li> <li>7. All claim names and Bureau of Land Management (BLM) serial numbers must be listed for all mining claims and sites for which a waiver is sought.</li> </ul>	11. Failure to pay the maintenance fee or meet the requirements for waiver from payment of the maintenance fee by any August 31st deadline for the following assessment year shall cause the mining claims and sites to be declared null and void.
	OURS STATEMENT
The Privacy Act of 1974 and the regulation in 43 CFR 2.48(d) provide that you be furnished the following information in connection with the information required by this certification of exemption from rental fees form.	The Paperwork Reduction Act of 1980 (44 U.S.C. 3501, et seq.) requires us to tell you that:
AUTHORITY: 30 U.S.C. 28-28k; 43 U.S.C. 1201, 1740, and 1744; 43 CFR 8833 and 3850.	This information is being collected to allow the BLM to determine if you qualify for a waiver from the payment of \$100 per mining claim maintenance fee established by the Act of August 10, 1993 (107 Stat. 312) and the implementing regulations at 43 CEP 323 and 3250
PRINCIPLE PURPOSE: This information is to be used to verify that the owner(s) of a mining claim has complied with the Act of August 10, 1993 (107 Stat. 312), and is entitled to perform assessment work in lieu of paying the naintenance fee for the mining claims listed on this form.	regulations at 43 CFR 3833 and 3850. A response to this request is required in accordance with the statute (107 Stat. 312) to retain your benefit. Public reporting burden for this form is estimated to average 8 minutes per response, including time to review instructions, gathering and maintaining data, and
ROUTINE USE: (1) Adjudication of the claimant(s) certification of waiver from baying the maintenance fee otherwise required by the Act of August 10, 1993 (107 Stat. 312). (2) Disclosure may be made to appropriate Federal agencies when ocation is made within the agency's geographic area of responsibility. (3) information from the record and/or the record will be transferred to the appropriate rederal, State, or local agency, or a member of the public in response to a specific equest for pertinent information. (4) Information may also be provided to the Department of Justice or in a proceeding before accurate whether the specific department of states of the specific department of s	completing and reviewing the form. Direct comments regarding this burden estimate, or any other aspect of this form, to the Department of the Interior, Bureau of Land Management, Information Collection Clearance Officer (DW-101) Denver Federal Center, Building 40, P.O. Box 25047, Denver, CO 80225-0047 and the Office of Management and Budget, Paperwork Reduction Project (1004-0114). Washington, D.C. 20503. BLM would like you to know that you do not have to respond to this, or any other, Federal agency-sponsored information collection unless it displays a currently valid OMB control number.
ederal, State, local or foreign agencies when needed for enforcement of civil or riminal codes or applicable regulations concerning title rights upon the public and.	FOR OFFICIAL USE ONLY
FFECT OF NOT PROVIDING INFORMATION: Disclosure of this dormation is required by the Act of August 10, 1993 (107 Stat. 312) and 43 CFR 833 for those ower(s) wishing to take the small miners waiver allowed under 43 FR 3833 and 3850. Failure to supply the information required in this form to apport the owner(s) certification of waiver from payment of the otherwise quired maintenance fees will result in the waiver being disallowed and the ining claims declared null and void by the Bureau of Land Management (BLM).	

Form 3830-2 (February 2003)

#### UNITED STATES DEPARTMENT OF THE INTERIOR BUREAU OF LAND MANAGEMENT

n vaalen stylig van de oorde ster

#### MAINTENANCE FEE WAIVER CERTIFICATION

#### FORM APPROVED OMB NO. 1004-0114 Expires: November 30, 2003

DI M DECODDATION CEDIAL MUNIDED

#### SEE INSTRUCTIONS ON REVERSE

and ending at noon on September 1, 1. This small miner waiver is filed for the assessment year beginning at noon on September 1,

- 2. The undersigned and all related parties owned ten or fewer mining claims, mill, or tunnel sites located and maintained on Federal lands in the United States of America on September 1,
- 3. The undersigned have performed the assessment work required by law for each mining claim listed prior to filing this waiver and understand that by filing this form; an affidavit of assessment work must be recorded by the December 30th following the filing of this waiver.

4. The undersigned understand that if the assessment work obligation has not yet come due under 30 U.S.C. 28 (for those claims in their first assessment year only); a notice of intent to hold reciting this condition must be recorded by the December 30th following the filing of this waiver.

5. The undersigned understand that mill and tunnel sites may also be listed upon this waiver and be waived from payment of the maintenance fee; and that a notice of intent to hold for these sites is required to be recorded by the December 30th immediately following the filing of this waiver.

6. The undersigned understand and acknowledge that pursuant to 43 U.S.C. 1212 and 18 U.S.C. 1001; the filing or recording of a false, fictitious, or fraudulent document with the Bureau of Land Management may result in a fine of up to \$250,000, a prison term not to exceed five years, or both.

7. The mining claims, mill or tunnel sites for which this waiver from payment of the maintenance fees is requested are:

	CLAIM OR SIT	ENAME	BLM RECORDATION SERIAL NUMBER
1. THE TWINS			AMC# 356826
2.			
3.			
4.			
5.			AUG MUR
6.			X, Z
7.			APTN ACA
8.			
9.			22 EN NA 2
0.			
The owner(s) (claimants) of the a	bove mining claims	and sites are:	FOR J.F. BURKE
J. F. BURKE	а • А.		Der
(Owner's N	ame - Please Print)		
P.O.97 (Street	t or P.O. Box)	~~~~~~~~~~~~~~~~~~~~~~~~~~~~~~~~~~~~~~	YOLI MANETH
CHINO VALLEY	AZ.	86323	Notary Public - State of Arizona YAVAPAL COUNTY
(City)	(State)	(Zip Code)	My Comm. Expires Aug. 17, 2005
в. тімм <b>\$</b>			Bruce ( min
•	ame - Please Print)		(Owner's Signature)
P.O.97 (Street	t or P.O. Box)		
CHINO VALLEY (City)	$-\frac{AZ}{(\text{State})}$	86323 (Zip Code)	
(Owner's N	ame - Please Print)		(Owner's Signature)
(Street	or P.O. Box)		
(City)	(State)	(Zip Code)	
(Continued on reverse)	()	, - r - ,	
		ENTERED	INTO COMPUTER
		[1/15/05 (	AB COMPUTER

THE TWINS WAVIER04.max

#### DEPAR NT OF THE INTERIOR BUREAU OF LAND MANAGEMENT

# MAINTENANCE FEE PAYMENT WAIVER CERTIFICATION

FORM APPROVED OMB NO. 1004-0114 Expires September 30, 1999

his small miner waiver is filed to hold the claims/sites listed below for the assessment year beginning at noon on the first September 1 following the ficial filing of this form with BLM.

he undersigned owner(s) of the mining claims/sites listed below hereby certify under penalty of 18 U.S.C. 1001 and 43 U.S.C. 1212 that:

We control, or will control, ten or fewer mining claims/sites located and maintained on Federal land in the United States of America on the August 31 ut is one day before the beginning of the assessment year indicated in line one above.

We have/will performed/perform assessment work upon the claims listed below for the current assessment year as of the August 31 indicated in line hree above. This work meets the requirements of the General Mining Law of 1872, as amended; the Act of August 10, 1993; and the regulations at 43 FR 3833 and 3850. Such work will be described on our affidavit of labor. Listing a site on this form constitutes a filing of a Notice of Intention to Hold or that site. I enclose a \$5.00 per site service charge (recording fee) for each site listed.

Please check this box if the following statement applies to you.

I/We relinguish my/our claims and/or sites not listed below.

he mining claims and sites for which the above waiver from payment of the maintenance fees is made are:

	BL	M RECORDATION SE	ERIAL NUMBER	
Lucky Kathy	A	MC # 3.56827		-
				ant - far fart war
		T H	L A M	de s ⁷ rentige actives ins
		ET P	AUG	7
			6 2 9	
				1
		ZONA		
owaer(s) of the above mining claims and sites are filing for this				
e understand and acknowledge that pursuant to 43 U.S.C. 121 eau of Land Management may result in a fine of up to \$10,000,	2 and 18 U.S.C. 1001, the filing of a false, a prison term not to exceed five years, or be	For J.F. BURKE fictitious, or fraudulen	official BEAL	nand
J.F. Burke			a strength of the state of the strength of the	
10 1.11			YOLI MANET	H
(Owner's Name - Please Print)		wner's Signature)	YOLI MANET Notacy Public - Blate of An YAVAPAI COUNTY My Comm Expires Aug. 17	
(Owner's Name - Please Print) P.O. 97	(Or Chino Valley	wner's Signature) A z .	YOLI MANET VAVAPAI COUNTY My Comm. Expires Aug 17 86323	H Izona , 2005
(Owner's Name - Please Print)		1912	YOLI MANET Notece Public, Blate of An Wy Comm. Expires Aug. 17 86323 (Zip Code)	Н Ізопа , 2005
(Owner's Name - Please Print) P.O. 97 (Street or P.O. Box)	Chino Valley	Az.	86323	H Izona , 2005
(Owner's Name - Please Print) P.O. 97 (Street or P.O. Box) B. TIMM\$	Chino Valley (City) Brua	Az. (State)	86323	H Izona , 2005
(Owner's Name - Please Print) P.O. 97 (Street or P.O. Box) B. TIMM\$ (Owner's Name - Please Print)	Chino Valley (City) Bryga- (Ov	Az.	86323	H , 2005
(Owner's Name - Please Print) P.O. 97 (Street or P.O. Box) B. TIMM\$ (Owner's Name - Please Print) P.O. 97 1.	Chino Valley (City) Byging (Ov CHINO VALLEY	Az. (State) (Juner's Signature) Az.	86323 (Zip Code)	H Izona 2005
(Owner's Name - Please Print) P.O. 97 (Street or P.O. Box) B. TIMM\$ (Owner's Name - Please Print)	Chino Valley (City) Bryga- (Ov	Az. (State) (	8 <u>6323</u> (Zip Code)	H , 2665
(Owner's Name - Please Print) P.O. 97 (Street or P.O. Box) B. TIMM\$ (Owner's Name - Please Print) P.O. 97 1.	Chino Valley (City) Chino Valley (Ov CHINO VALLEY (City)	Az. (State) (Juner's Signature) Az.	86323 (Zip Code)	H izona , 2605
(Owner's Name - Please Print) P.O. 97 (Street or P.O. Box) B. TIMM\$ (Owner's Name - Please Print) P.O. 97 (Street or P.O. Box) (Owner's Name - Please Print)	Chino Valley (City) Chino Valley (Ov CHINO VALLEY (City)	Az. (State) (	86323 (Zip Code)	H 120na , 2605
(Owner's Name - Please Print) P.O. 97 (Street or P.O. Box) B. TIMM\$ (Owner's Name - Please Print) P.O. 97 (Street or P.O. Box)	Chino Valley (City) Chino Valley (Ov CHINO VALLEY (City)	Az. (State) (	86323 (Zip Code)	H , 2665
(Owner's Name - Please Print) P.O. 97 (Street or P.O. Box) B. TIMMS (Owner's Name - Please Print) P.O. 97 1. (Street or P.O. Box) (Street or P.O. Box)	Chino Valley (City) CHINO VALLEY (City) (Ow (City)	Az. (State) (	86323 (Zip Code) 	H izona , 2605
(Owner's Name - Please Print) P.O. 97 (Street or P.O. Box) B. TIMM\$ (Owner's Name - Please Print) P.O. 97 (Street or P.O. Box) (Owner's Name - Please Print)	Chino Valley (City) CHINO VALLEY (City) (Ow (City)	Az. (State) (	86323 (Zip Code) 	H 120na , 2605
(Owner's Name - Please Print) P.O. 97 (Street or P.O. Box) B. TIMM\$ (Owner's Name - Please Print) P.O. 97 1. (Street or P.O. Box) (Owner's Name - Please Print) (Street or P.O. Box)	Chino Valley (City) CHINO VALLEY (City) (Ow (City)	Az. (State) (	86323 (Zip Code) 	H , 2665

# AFFIDAVIT OF PERFORMANCE OF ANNUAL WORK STATE OF ARIZONA, COUNTY OF <u>Yavapai</u> ss:

<u>J. F. Burke</u>, being duly sworn, according to law, deposes and says: That he/she is a citizen of the United States, more than 18 years of age and resides at <u>P.O. Boxy 97 Chino Valley</u>, Yavapai County, Arizona;

That he/she is personally acquainted with the following unpatented mining claims which are situated in the <u>Hassayampa</u> Mining District, <u>Yavapa1</u> County, Arizona, the name(s), book(s) and page(s) or document number(s) of the recording o the location notice(s) in the office of the recorder of said county and the BLM serial numbers of which are as follows:

CLAIM NAME	COUNTY RECORDERS DATA	BLM AMC SERIAL No.	SEC.(s)	TOWNSHIP	RANGE
Lucky Kathy	Bk 2890 Pg 053	356827	32	13N	2'¥
				1005	LAND
				TATE 2	MARE
alley.Az. 86323		bove-described cla		Box 97 ch:	ino English
That between the excess of Onehundred twen	dates of SEPTEMBER 2004		JGUST 200	5. Northern to the second seco	in don
and performed upon or fo		group;		nts, mine:	
exploration, claim & B. Timm	reclaimation; and	and were p	performed	by <u>J.F.</u> B	urke
That the above wo	ork and improvements we for <u>J.F. Burke &amp;</u>	re made by and at	the expense the ow	se of <u>IF</u>	Burke
purpose of complying with	th the laws of the United S day of United S OWNE	States pertaining to		nts or annual	work.
STATE OF ARIZONA, The foregoing ins the $26^{+}$ day of $504$	COUNTY OF YAVAPA trument was acknowledge , TOUM by JOI M	d before me			
My Commission Expires	Aug 17, 2005	OFFIC YOLI Notary Publi YAVA W, Comm E	DIAL SEAL MANETH C. State of Arizon PAI COUNTY PAI COUNTY PAI COUNTY PAI COUNTY	c c 005	-
	LUCKY KAF	F04.max	RED IN	TO COMP	UTER

# AFFIDAVIT OF PERFORMANCE OF ANNUAL WORK STATE OF ARIZONA, COUNTY OF <u>Yavapai</u> ss:

J. F. Burke , being duly sworn, according to law, deposes and says: That he/she is a citizen of the United States, more than 18 years of age and resides at

<u>P.O. Boxy</u> 97 Chino Valley, Yavapai County, Arizona; That he/she is personally acquainted with the following unpatented mining claims which are situated in the <u>Hassayampa</u> Mining District, <u>Yavapai</u> County, Arizona, the name(s), book(s) and page(s) or document number(s) of the recording o the location notice(s) in the office of the recorder of said county and the BLM serial numbers of which are as follows:

CLAIM NAME	COUNTY RECORDERS DATA	BLM AMC SERIAL No.	SEC.(s)	TOWNSHIP	RANGE
Stons Hidde Hole	Dkt3550 Pg.479	356822	20/21	13N	2W
			29/28		
<u>1997 - 1997 - 1997 - 1997 - 1997 - 1997 - 1997 - 1997 - 1997 - 1997 - 1997 - 1997 - 1997 - 1997 - 1997 - 1997</u>			+		
			<u>0</u> .	200	Δ
·····			N N	2	B _{en}
Beerly and the second sec				NG 2	KSRC.
				ف 🖄	
That J.F. F		whose address			ino m
lev.Az. 86323	, is the owner of the a lates of September 2004	bove-described c	ugust 200		<u> </u>
				mprovement	in in
excess of One Hundred twer and performed upon or fo		and the second	work and i	mprovernent	
	d improvements consisted		~~~~~~~~~~	nto mino	ral
exploration, claim	-			by J.F. E	
& B. Timm	; and	und word	porrormoz		ML NO
That the above wo	rk and improvements we	re made by and a	t the expension	se of T p	Punka
	for J.F. Burke &	Assoc	the ow	ner of the cla	ims, for
purpose of complying with	h the laws of the United S	States pertaining	to assessme	nts or annual	work.
	6 day of July		ΛΛ		
	OWNI		Ľ		ч ,
	\ / · · · · ·		<del>~)</del>		
STATE OF ARIZONA, O	COUNTY OF YAVA PAL	- SS:			
	rument was acknowledge				
the 26 day of Quly					
storet				•	
			i mani	the	
My Commission Expires:	Arigh ards		otary Publi	c	
		en e	NETH		
		2	ga shkatona - 1 NakiM		
		د میں ہیں۔ منتشقہ ہیں :	. j 17 2003		
		State-			
			ED INTr	) COMPU	
				VUNIPU	IER

stons hidde hole 04.max

10/20/05aB

# AFFIDAVIT OF PERFORMANCE OF ANNUAL WORK STATE OF ARIZONA, COUNTY OF Yavapai ss:

J. F. Burke ____, being duly sworn, according to law, deposes and says: That he/she is a citizen of the United States, more than 18 years of age and resides at

P.O. Boxy 97. Chino Valley, Yavapai County, Arizona; That he/she is personally acquainted with the following unpatented mining claims which are situated in the <u>Hassayampa</u> Mining District, <u>Yayapai</u> County, Arizona, the name(s), book(s) and page(s) or document number(s) of the recording o the location notice(s) in the office of the recorder of said county and the BLM serial numbers of which are as follows:

CLAIM NAME	COUNTY RECORDERS DATA	BLM AMC SERIAL No.	SEC.(s)	TOWNSHIP	RANGE
<u>Crazy8#1-2-3-4</u>	Bk.3304 Pg.9&10	356825	32/33	13N	2W
			· · · · · · · · · · · · · · · · · · ·		
				-0-	
				NOH SOH	2005 /
		[	<u> </u>		
ThatI.F.	Burke,	whose address i	המי	· Sun S N N C	
Lley.Az. 86323 That between the	, is the owner of the all dates of September 2004	bove-described cl: and A	ugust 200		
cess of OneHundred twenty	five dollars (\$125.00)	worth of		mprovements	were dorre
and performed upon or f	or the benefit of this claim	group:			
I nat such work a	nd improvements consisted	of <u>road in</u>	proveme	<u>nts, mine</u> r	ral
& B. Timm	n reclaimation; and	and were p	erformed	by <u>J.F.</u> B	urke
That the above w	ork and improvements wer	e made by and at	the ernens	e of the	~ `
	for J.F. Burke & A	SSOC .	the own	ner of the clai	ins for the
purpose of complying wi	th the laws of the United S	states pertaining to	assessme	nts or annual	work
DATED this	6 day of Uly	1.05	DO		
	OWNE	R7/	hl		
The foregoing ins	COUNTY OF YAVAPA trument was acknowledged , 2005 by YOI, M	hefore me			
My Commission Expires	: Aug 17, 2005	<u> </u>	Li Mar tary Public ANETH	jeth	-
	and the second sec		8 208 08 452 209 	-)	

**ENTERED INTO COMPUTER** 

10/20/05 QB

# AFFIDAVIT OF PERFORMANCE OF ANNUAL WORK STATE OF ARIZONA, COUNTY OF <u>Yavapai</u> ss:

J. F. Burke , being duly sworn, according to law, deposes and says: That he/she is a citizen of the United States, more than 18 years of age and resides at

P.O. Boxy 97 Chino Valley, Yavapai County, Arizona;

That he/she is personally acquainted with the following unpatented mining claims which are situated in the <u>Hassayampa</u> Mining District, <u>Yayapa1</u> County, Arizona, the name(s), book(s) and page(s) or document number(s) of the recording o the location notice(s) in the office of the recorder of said county and the BLM serial numbers of which are as follows:

	CLAIM NAME	COUNTY RECORDERS DATA	BLM AMC SERIAL No.	SEC.(s)	TOWNSHIP	RANGE	]
	Golden Venture #1	book3096pg774	356824	26	12.5N	2₩	
							-
					<u>-0</u>	00	
					IN SI		Ĵ
					ZZZ	6	t⊆A
					XHI.	3	
					290-	<u> </u>	₹<≦
	·			L		-D-	h <u>o</u> e
	That J.F. B	urke,	whose address is	_P.O.	30x 97 Chi	2. no	Ϋ́Υ Π
Va	lley.Az. 86323	_, is the owner of the al	pove-described cla	ims;	<u>ش</u> ر	2	<b>-</b> ,
	That between the d	ates of September 2004	and Au	igust 2005		in	
е	xcess of One hundred twenty fin	0011212 (120,00)	worth of	work and i	mprovements	were don	P
	and performed upon or for	the benefit of this claim	groun.				C
	That such work and	improvements consisted	of road im	nroveme	nta minor		
	exploration, claim	reclasmation	and were p	erformed b	y <u>J.F. B</u>	<u></u>	
	<u>&amp; B. Timm</u>	; and	all hold p		J <u>J F B</u>	лгке	
	That the above wor	k and improvements wer	e mode by and at		<b>f</b>		
		for I E Pumbre 8	e made by and at	the expens	e or <u> </u>	Burke	-
	Durnose of complying with	for <u>J.F. Burke &amp; A</u>	ISSOC.	the owr	er of the clai	ms, for th	e
	purpose of complying with	uie laws of the United S	tates pertaining to	assessmer	its or annual	work.	
	DATED INIS $\underline{\triangleleft}$	e cay or <u>UUU</u>	<u>ر جين 19 ل</u> ے				
		OWNE	R	1			
		$\lambda I \sim \lambda$					
	STATE OF ARIZONA, C	OUNTY OF YAVA (AL	\$S:				
	The foregoing instr	ument was acknowledged	before me				
	the 20th day of July_	. Him by Yoli MA	neth				
				—' <			
			IW.	man	$\mathcal{H}$		
	My Commission Expires:	Ava17, 2005		<u> </u>		-	
	y Express	LINGLI ALLS	Nor	ary Public			
				STH .	11 4 4 5 5 1		
				a a 61 8.476.45			
			en e	, , , , , , , , , , , , , , , , , , ,			
			the second s	al a sur e sur a sur	1		

# ENTERED INTO COMPUTER

wrkaffgdven 04.max

<u>J. F. Burke</u>, being duly sworn, according to law, deposes and says: That he/she is a citizen of the United States, more than 18 years of age and resides at <u>P.O. Boxy</u> 97 Chino Valley, Yavapai County, Arizona;

That he/she is personally acquainted with the following unpatented mining claims which are situated in the <u>Walker</u> Mining District, <u>Yavapai</u> County, Arizona, the name(s), book(s) and page(s) or document number(s) of the recording o the location notice(s) in the office of the recorder of said county and the BLM serial numbers of which are as follows:

	CLAIM NAME	COUNTY RECORDERS DATA	BLM AMC SERIAL No.	SEC.(s)	TOWNSHIP	RANGE	
	The Twins	Bk 2890 Pg 051	356826	25/26	12 <del>1</del> N	2₩	
		·					
					E		
ĺ					ET.		270
					SHA		
					- 070	D Z	2
				1	12-42		$\frac{1}{2}$
	······	<u> </u>	· · · · · · · · · · · · · · · · · · ·		NC		₹ <b>=</b>
					Box 97 Ch	ino Z	
٧a					-	<u> </u>	
•	That between the d	ates of September 2004	and <u>A</u>	ugust 2005	· · · · · · · · · · · · · · · · · · ·	in	
				work and i	mprovement	s were done	:
			· · · · · · · · · · · · · · · · · · ·	SERIAL No. 356826 25/26 123 N 356826 25/26 123 N 357 357 357 357 357 357 357 357			
		•					
	exploration, claim		and were p	erformed	ру <u>J.F. В</u>	urke	
	<u>&amp; B. Timm</u>				• ·		
		IOF J.F. Burke & /	ssoc.	the ow	ner of the cla	ims, for the	2
	purpose of complying with	the laws of the United S	states pertaining to	assessme	nts or annual	work.	
	DATED INIS	O day of ) LUL	f. Os				
		OWNE	K-JE	$\swarrow$			
•	STATE OF ADIZONA C	NOTINETY OF VALA-ON		· · · · ·			
			DATA SERIAL No. Bk 2890 Pg 051 356826 25/26 123 N Bk 2890 Pg 051 25 N Bk 2890 Pg 051 25 N Bk 2890 Pg 051 356826 25/26 123 N Bk 2890 Pg 051 25 N				
				o. 25/26 12½ N 2W 25/26 12½ N 2W 25/26 12½ N 2W 2005 2017 2017 2017 2017 2017 2017 2017 2017 2017 2017 2017 2017 2017 2017 2017 2017 2017 2017 2017 2017 2017 2017 2017 2017 2017 2017 2017 2017 2017 2017 2017 2017 2017 2017 2017 2017 2017 2017 2017 2017 2017 2017 2017 2017 2017 2017 2017 2017 2017 2017 2017 2017 2017 2017 2017 2017 2017 2017 2017 2017 2017 2017 2017 2017 2017 2017 2017 2017 2017 2017 2017 2017 2017 2017 2017 2017 2017 2017 2017 2017 2017 2017 2017 2017 2017 2017 2017 2017 2017 2017 2017 2017 2017 2017 2017 2017 2017 2017 2017 2017 2017 2017 2017 2017 2017 2017 2017 2017 2017 2017 2017 2017 2017 2017 2017 2017 2017 2017 2017 2017 2017 2017 2017 2017 2017 2017 2017 2017 2017 2017 2017 2017 2017 2017 2017 2017 2017 2017 2017 2017 2017 2017 2017 2017 2017 2017 2017 2017 2017 2017 2017 2017 2017 2017 2017 2017 2017 2017 2017 2017 2017 2017 2017 2017 2017 2017 2017 2017 2017 2017 2017 2017 2017 2017 2017 2017 2017 2017 2017 2017 2017 2017 2017 2017 2017 2017 2017 2017 2017 2017 2017 2017 2017 2017 2017 2017 2017 2017 2017 2017 2017 2017 2017 2017 2017 2017 2017 2017 2017 2017 2017 2017 2017 2017 2017 2017 2017 2017 2017 2017 2017 2017 2017 2017 2017 2017 2017 2017 2017 2017 2017 2017 2017 2017 2017 2017 2017 2017 2017 2017 2017 2017 2017 2017 2017 2017 2017 2017 2017 2017 2017 2017 2017 2017 2017 2017 2017 2017 2017 2017 2017 2017 2017 2017 2017 2017 2017 2017 2017 2017 2017 2017 2017 2017 2017 2017 2017 2017 2017 2017 2017 2017 2017 2017 2017 2017 2017 2017 2017 2017 2017 2017 2017 2017 2017 2017 2017 2017 2017 2017 2017 2017 2017 2017 2017 2017 2017 2017 2017 2017 2017 2017 2017 2017 2017 2017 2017 2017 2017 2017 2017 2017 2017 2017 2017 2017 2017 2017 2017 2017 2017 20			
	mean-day or third	, all's by <u>TDU II</u>	UNKER	· <	123 N 123 N 123 N 123 N 124 N 124 N 127 O 127 O 12		
			11	1:m	AL		
	My Commission Evolution	An12 2005		Nr Hr	10.000		
	My Commission Expires:	rugi 1,0003	INC	itary Publi			
			n an an Sarata an	oran (n. 1296) Georgia (1296)			
				1111 1 - 2015	a nahala de mere		
		a di seconda	e An an an Anna	$(\gamma_{i_1}, \gamma_{i_2}, \alpha_{i_3}) \in (\alpha_{i_1}, \alpha_{i_2}, \beta_{i_3}, \alpha_{i_3}) + 10^{11} \beta_{i_1} \alpha_{i_2}$			
			· · · · · · · · · · · · · · · · · · ·				



THE TWINSAPO04.max

J. F. Burke , being duly sworn, according to law, deposes and says: That he/she is a citizen of the United States, more than 18 years of age and resides at <u>P.O. Boxy</u> 97 Chino Valley, Yavapai County, Arizona; That he/she is personally acquainted with the following unpatented mining claims which are

situated in the <u>Hassayampa</u> Mining District, <u>Yavapai</u> County, Arizona, the name(s), book(s) and page(s) or document number(s) of the recording o the location notice(s) in the office of the recorder of said county and the BLM serial numbers of which are as follows:

DATA       SERIAL No.         Stons Roost #1&2       Bk 3429 Pg 362       356823       20/29       13N       2         Image: Stons Roost #1&2       Bk 3429 Pg 362       356823       20/29       13N       2         Image: Stons Roost #1&2       Bk 3429 Pg 362       356823       20/29       13N       2         Image: Stons Roost #1&2       Bk 3429 Pg 362       356823       20/29       13N       2         Image: Stons Roost #1&2       Image: Stons Roost #1       Image: Stons Roost #1       Image: Stons Roost #1       2         Image: Stons Roost #1       Image: Stons Roost #1	in
That	LAND MANAGEMENT
That I.F. Burke, whose address is _P.0. >Box 97 & kind No No No No No No No No No No No No No No No No No No No No No No No No No No No No No No No No No No No No No No No No No No No No No No No No No No No No No No No No No No No No No No No No No No No No No No No No No No No No No No No No No No No No No No No No No No No No No No No No No No No No No No No No No No No No No No No No No No No No No No No No No No No No No No No No No No No No No No No No No No No No No No No No No No No No No No No No No No No No No No No No No No No No No No No No No No No No No No No No No No No No No No No No No No No No No No No No No N	LAND MANAGEMENT
That	MANAGEMENT in
That	MANAGEMENT in
That	in
That, whose address is That, whose address is ley.Az. 86323, is the owner of the above-described claims; That between the dates of Excess of <u>One_HundredTwenty</u> five dollars (\$125.00) worth of work and improvements w and performed upon or for the benefit of this claim group; That such work and improvements consisted of road_improvements, minera	in
That <u>J.F. Burke</u> , whose address is <u>P.0. Box 97 Shind</u> <u>ley.Az. 86323</u> , is the owner of the above-described claims; That between the dates of <u>September 2004</u> and <u>August 2005</u> excess of <u>One HundredTwenty</u> five dollars (\$125.00) worth of work and improvements w and performed upon or for the benefit of this claim group; That such work and improvements consisted of <u>road improvements</u> , <u>minera</u>	in
That <u>J.F. Burke</u> , whose address is <u>P.O. Box 97 Shind</u> <u>ley.Az. 86323</u> , is the owner of the above-described claims; That between the dates of <u>September 2004</u> and <u>August 2005</u> excess of <u>One HundredTwenty</u> five dollars (\$125.00) worth of work and improvements w and performed upon or for the benefit of this claim group; That such work and improvements consisted of <u>road improvements</u> , <u>minera</u>	in
That <u>I.F. Burke</u> , whose address is <u>P.O. Box 97 Shind</u> <u>ley.Az. 86323</u> , is the owner of the above-described claims; That between the dates of <u>September 2004</u> and August 2005 excess of <u>One HundredTwenty</u> five dollars (\$125.00) worth of work and improvements w and performed upon or for the benefit of this claim group; That such work and improvements consisted of <u>road improvements</u> , <u>minera</u>	in
<u>lev.Az. 86323</u> , is the owner of the above-described claims; That between the dates of <u>September 2004</u> and August 2005 excess of <u>One HundredTwenty</u> five dollars (\$125.00) worth of work and improvements w and performed upon or for the benefit of this claim group; That such work and improvements consisted of <u>road improvements</u> , <u>minera</u>	in
excess of <u>One_HundredTwenty</u> five dollars (\$125.00_) worth of work and improvements w and performed upon or for the benefit of this claim group; That such work and improvements consisted of <u>road improvements</u> , minera	
excess of <u>One_HundredTwenty</u> five dollars (\$125.00_) worth of work and improvements w and performed upon or for the benefit of this claim group; That such work and improvements consisted of <u>road improvements</u> , minera	
and performed upon or for the benefit of this claim group; That such work and improvements consisted of <u>road improvements</u> , mineral	
That such work and improvements consisted of <u>road improvements</u> , mineral	
Loga Indrovenents, minera	רי
exploration, claim reclaimation and were performed by J.F. Bur	rko
& B. Timm ; and	<u>. Ne</u>
That the above work and improvements were made by and at the expense of $I_{\rm L,F}$ Bu	
for <u>J.F. Burke &amp; Assoc</u> , the owner of the claims	<u>irke</u> Is for t
purpose of complying with the laws of the United States pertaining to assessments or annual wo	orte
DATED this A day of TILLEL, 05-1	UIK.
OWNER	
OWNER	
STATE OF ARIZONA, COUNTY OF YAVA PAL SS:	
The foregoing instrument use advantation ss:	
The foregoing instrument was acknowledged before me	
the 210th day of Quily, 2005 by You Maneth	
1 100 1000 11	
LIDIL Manera	
My Commission Expires: Aug 1,200 Notary Public	
ENTERED	•
ENTERED INTO CO	CMPI
wrk aff ston roos 04.max 10/20/05 QB	- 1111 6

United States Department of the Interior Bureau of Land Management		Receipt
BUSINESS & SUPPORT SVCS DIV 222 N CENTRAL AVE PHOENIX, AZ 85004 -2203 Phone: (602) 417-9200	No:	1140786
Transaction #: 1180017 Date of Transaction: 08/30/2005		
CUSTOMER: JAMES E BURKE		

BOX 97

CHINO VALLEY, AZ 86323

LINE #	QTY	DESCRIPTION	REMARKS	UNIT PRICE	TOTAL
1	1.00	LOCATABLE MINERALS / MINING CLAIMS-NOT NEW-UNADJUD,ONE AUTH NO. ONLY / MINING CLAIM MONEY RECEIVED (455) <b>CASES:</b> AMC356823/\$30.00	POL/WAIVER 2005 (6)	- n/a -	30.00
		TOTAL:		L:	\$30.00

		PAYMENT INFORMATION		
1	AMOUNT:	\$30.00	POSTMARKED:	08/26/2005
	TYPE:	СНЕСК	RECEIVED:	08/29/2005
	CHECK NO:	534		
		A & B ENGINEERING BOX 97 CHINO VALLEY AZ 86323		

REMARKS		

This receipt was generated by the automated BLM Collections and Billing System and is a paper representation of a portion of the official electronic record contained therein.

Amc 356822 10 \$500 p 339 10f C WIDN

____, being duly sworn, according to law, deposes and says: J. F. Burke That he/she is a citizen of the United States, more than 18 years of age and resides at P.O. Boxy 97 Chino Valley, Yavapai County, Arizona;

That he/she is personally acquainted with the following unpatented mining claims which are situated in the Walker ____ Mining District, Yavapai ___ County, Arizona, the name(s), book(s) and page(s) or document number(s) of the recording o the location notice(s) in the office of the recorder of said county and the BLM serial numbers of which are as follows:


CLAIM NAME	COUNTY RECORDERS DATA	BLM AMC SERIAL No.	SEC.(s)	TOWNSHIP	RANGE
The Twins	Bk 2890 Pg 051	356826	25/26	12 <del>1</del> N	2₩
			1		

J.F. Burke ____, whose address is _P.O. Box 97 Chino That Valley. Az. 86323 , is the owner of the above-described claims; That between the dates of Scot 1,03 and Sept 1.04 excess of Onehundred twentyfive dollars (\$125.00) worth of work and improvements were done and performed upon or for the benefit of this claim group; That such work and improvements consisted of <u>road improvements</u>, <u>mineral</u> exploration, claim reclaimation and were performed by J.F. Burke & B. Timm ; and That the above work and improvements were made by and at the expense of J.F. Burke for J.F. Burke & Assoc. the owner of the claims, for the purpose of complying with the laws of the United States pertaining to assessments or annual work. DATED this 20 day of Much STATE OF ARIZONA, COUNTY OF YAVAPAL The foregoing instrument was acknowledged before me the 20 day of Avguest, 2004 by J.F. Bunke My Commission Expires: HUGIN 2005 Notary Public 24 A 10: DEFICIAL SEAL YOL MANETH State of Anzona State of Anzona OOUNTY

ENTERED INTO COMPUTER

ars

# United States Department of the Interior Bureau of Land Management BUSINESS & SUPPORT SVCS DIV 222 N CENTRAL AVE PHOENIX, AZ 85004 -2203 Phone: (602) 417-9200



Transaction #: 970477 Date of Transaction: 08/24/2004

> CUSTOMER: J F BURKE P O BOX 97 CHINO VALLEY,AZ 86323

LINE #	QTY	DESCRIPTION	REMARKS	UNIT PRICE	TOTAL
1	1.00	LOCATABLE MINERALS / MINING CLAIMS-NOT NEW-UNADJUD,ONE AUTH NO. ONLY / MINING CLAIM MONEY RECEIVED (455) CASES: AMC356826/\$30.00	POL 2004 (6) WAV	- n/a -	30.00
			ΤΟ	TAL:	\$30.00

		PAYMENT INFORMATIO	Ń
1	AMOUNT:	\$30.00	POSTMARKED: 08/23/2004
	TYPE:	CHECK	RECEIVED: 08/24/2004
	CHECK NO:	339	
		A&B ENGINEERING P O BOX 97	
		CHINO VALLEY AZ 86323	

REMARKS

This receipt was generated by the automated BLM Collections and Billing System and is a paper representation of a portion of the official electronic record contained therein.

10 #5 00 339 10 f C WIPOL

_____, being duly sworn, according to law, deposes and says: J. F. Burke That he/she is a citizen of the United States, more than 18 years of age and resides at P.O. Boxy 97 Chino Valley, Yavapai County, Arizona;

That he/she is personally acquainted with the following unpatented mining claims which are situated in the Walker ____ Mining District, Yavapa1 ___ County, Arizona, the name(s), book(s) and page(s) or document number(s) of the recording o the location notice(s) in the office of the recorder of said county and the BLM serial numbers of which are as follows:

CLAIM NAME	COUNTY RECORDERS DATA	BLM AMC SERIAL No.	SEC.(s)	TOWNSHIP	RANGE
The Twins	Bk 2890 Pg 051	356826	25/26	121 N	2₩

That ______, whose address is _______, whose address is _______, whose address is ________, Box 97 Chino _______, valley_Az. 86323 _______, is the owner of the above-described claims; That between the dates of and in excess of Onehundred twentyfive dollars ( \$125.00 ) worth of work and improvements were done and performed upon or for the benefit of this claim group; That such work and improvements consisted of <u>road improvements</u>, <u>mineral</u> exploration, claim reclaimation and were performed by J.F. Burke & B. Timm ____; and That the above work and improvements were made by and at the expense of <u>J.F.</u> Burke for J.F. Burke & Assoc. the owner of the claims, for the purpose of complying with the laws of the United States pertaining to assessments or annual work. DATED this 20 day of Much STATE OF ARIZONA, COUNTY OF MANAPAL SS: The foregoing instrument was acknowledged before me the 20 day of Avguest, 2004 by J.F. BUNKE My Commission Expires: 14V917 2005 Notary Public OFFICIAL SEAL OLI MANETH

ERED INTO COMPUTER 10/21/04

1@ \$500 20f6

J. F. Burke , being duly sworn, according to law, deposes and says: That he/she is a citizen of the United States, more than 18 years of age and resides at P.O. Boxy 97 Chino Valley, Yavapai County, Arizona;

That he/she is personally acquainted with the following unpatented mining claims which are situated in the Hassavampa Mining District, Yavapai County, Arizona, the name(s), book(s) and page(s) or document number(s) of the recording o the location notice(s) in the office of the recorder of said county and the BLM serial numbers of which are as follows:

CLAIM NAME	COUNTY RECORDERS DATA	BLM AMC SERIAL No.	SEC.(s)	TOWNSHIP	RANGE
Stons Roost #1&2	BK 3429 Pg 362	356823	20/29	13N	24
					·
	·				

That ____, whose address is <u>P.O. Box 97</u> Chino J.F. Burke Vallev.Az. 86323 , is the owner of the above-described claims;

That between the dates of September 2003 and August 2004 in excess of One Hundred Twenty five dollars (\$125.00) worth of work and improvements were done

and performed upon or for the benefit of this claim group:

That such work and improvements consisted of <u>road improvements</u>, mineral exploration. claim reclaimation ____ and were performed by J.F. Burke ; and & B. Timm

for J.F. Burke & Assoc. the owner of the claims, for the

purpose of complying with the laws of the Whited States pertaining to assessments or annual work. DATED this ICO day of 2

STATE OF ARIZONA, COUNTY OF YAVAPAI :22 The foregoing instrument was acknowledged before me the 20th day of Aur vst , 2004 by J.F. B. My Commission Expires: <u>Ava</u> Notary

 $\triangleright$ 

ublic

396LOOUNTY

Aug 17, 2005

10#5 3#44

# AFFIDAVIT OF PERFORMANCE OF ANNUAL WORK STATE OF ARIZONA, COUNTY OF <u>Yavapai</u> ss:

_, being duly sworn, according to law, deposes and says: J. F. Burke That he/she is a citizen of the United States, more than 18 years of age and resides at P.O. Boxy 97 Chino Valley, Yavapai County, Arizona;

That he/she is personally acquainted with the following unpatented mining claims which are situated in the <u>Hassayampa</u> Mining District, <u>Yayapa1</u> County, Arizona, the name(s), book(s) and page(s) or document number(s) of the recording o the location notice(s) in the office of the recorder of said county and the BLM serial numbers of which are as follows:

CLAIM NAME	COUNTY RECORDERS DATA	BLM AMC SERIAL No.	SEC.(s)	TOWNSHIP	RANGE
Golden Venture #1	book3096pg774	356824	26	12.5N	2₩
	· · · · · · · · · · · · · · · · · · ·				
			+		

That J.F. Burke _, whose address is _P.O. Box 97 Chino Valley.Az. 86323 , is the owner of the above-described claims; That between the dates of September 2003 and August 2004 in excess of One hundred twenty five

dollars (125.00) worth of work and improvements were done and performed upon or for the benefit of this claim group;

That such work and improvements consisted of <u>road improvements</u>, <u>mineral</u> exploration, claim reclasmation and were performed by J.F. Burke <u>& B. Timm</u> : and

That the above work and improvements were made by and at the expense of <u>J.F. Burke</u>

for J.F. Burke & Assoc. the owner of the claims, for the purpose of complying with the laws of the United States pertaining to assessment for annual work. DATED this day of USANT

STATE OF ARIZONA, COUNTY OF YAWAOA SS: The foregoing instrument was acknowledged before me the day of August, 12004by J.F. ARKE

My Commission Expires: HUG 17,20

10500 90fb

J. F. Burke ____, being duly sworn, according to law, deposes and says: That he/she is a citizen of the United States, more than 18 years of age and resides at P.O. Boxy 97 Chino Valley, Yavapai County, Arizona;

That he/she is personally acquainted with the following unpatented mining claims which are situated in the <u>Hassayampa</u> Mining District, <u>Yayapai</u> County, Arizona, the name(s), book(s) and page(s) or document number(s) of the recording o the location notice(s) in the office of the recorder of said county and the BLM serial numbers of which are as follows:

CLAIM NAME	COUNTY RECORDERS DATA	BLM AMC SERIAL No.	SEC.(s)	TOWNSHIP	RANGE
Crazy8#1-2-3-4	Bk.3304 Pg.9&10	356825	32/33	13N	2W
******					·····

That J.F. Burke _, whose address is P.O. Box 97 Chino Valley, Az. 86323 , is the owner of the above-described claims:

That between the dates of September 2003 and August 2004 in excess of OneHundred twentyfive dollars (\$125.00) wworth of work and improvements were done and performed upon or for the benefit of this claim group;

That such work and improvements consisted of <u>road improvements</u>, <u>mineral</u> exploration. claim reclasmation and were performed by J.F. Burke & B. Timm ; and

for J.F. Burke & Assoc. ____ the owner of the claims, for the purpose of complying with the laws of the United States pertaining to assessments or annual work. DATED this

day of

STATE OF ARIZONA, COUNTY OF YAVAPAN SS: The foregoing instrument was acknowledged before me the Domday of Achust, 2004 by J.F. Ripht

My Commission Expires: Hug OFFICIAL SEAL Notary Public 70U MANETH State of Arizona /pras Aug 17, 2005 24  $\triangleright$ Ö

1@\$5 5074

J. F. Burke ____, being duly sworn, according to law, deposes and says: That he/she is a citizen of the United States, more than 18 years of age and resides at P.O. Boxy 97 Chino Valley, Yavapai County, Arizona;

That he/she is personally acquainted with the following unpatented mining claims which are situated in the Hassayampa Mining District, Yavapai County, Arizona, the name(s), book(s) and page(s) or document number(s) of the recording o the location notice(s) in the office of the recorder of said county and the BLM serial numbers of which are as follows:

CLAIM NAME	COUNTY RECORDERS DATA	BLM AMC SERIAL No.	SEC.(s)	TOWNSHIP	RANGE
Lucky Kathy	Bk 2890 Pg 053	3 56827	32	13N	2'1
· · ·					
		·····	-		

Vallev.Az. 86323 , is the owner of the above-described claims;

That between the dates of SEPTEMBER 2003 and AUGUST 2004 in excess of Onehundred twentyfive dollars (\$125.00) worth of work and improvements were done and performed upon or for the benefit of this claim group;

That such work and improvements consisted of <u>road improvements</u>, mineral exploration, claim reclaimation and were performed by J.F. Burke ; and <u>& B. Timm</u>

That the above work and improvements were made by and at the expense of J.F. Burke for J.F. Burke & Assoc, the owner of the claims, for the purpose of complying with the laws of the United States pertaining to assessments or annual work.

DATED this 20 day of flynn, D OWNER STATE OF ARIZONA, COUNTY OF YAVAPAN SS:

The foregoing instrument was acknowledged before me the  $\frac{2004}{2004}$  by  $\overline{J.F}$  BRL My Commission Expires: Aval Alestanv State of PAL COUNTY - Aug. 17, 2005  $\triangleright$ ö

ra \$ 500 4076

J. F. Burke , being duly sworn, according to law, deposes and says: That he/she is a citizen of the United States, more than 18 years of age and resides at P.O. Boxy 97 Chino Valley, Yavapai County, Arizona;

That he/she is personally acquainted with the following unpatented mining claims which are situated in the Hassayampa Mining District, Yayapai County, Arizona, the name(s), book(s) and page(s) or document number(s) of the recording o the location notice(s) in the office of the recorder of said county and the BLM serial numbers of which are as follows:

CLAIM NAME	COUNTY RECORDERS DATA	BLM AMC SERIAL No.	SEC.(s)	TOWNSHIP	RANGE
Stons Hidde Hole	Dkt3550 Pg.479	356822	20/21 29/28	13N	2₩
······································	·				
·····					
₽. ₽.					

____, whose address is <u>P.O. Box</u> 97 Chino That <u>J.F. Burke</u> Valley, Az. 86323 , is the owner of the above-described claims; That between the dates of September 2003 and August 2004 in

excess of One Hundred twentyfive dollars (\$ \$125.00 ) worth of work and improvements were done and performed upon or for the benefit of this claim group;

That such work and improvements consisted of <u>road improvements</u>, mineral and were performed by J.F. Burke exploration, claim reclaimation ; and & B. Timm

That the above work and improvements were made by and at the expense of <u>IF</u> Burke for J.F. Burke & Assoc. the owner of the claims, for the purpose of complying with the laws of the United States pertaining to assessments or annual work.

) day of <u>Alexino T</u> DATED this XC STATE OF ARIZONA, COUNTY OF YAVAPAL SS: The foregoing instrument was acknowledged before me the 20th day of Aug, 2004 by J.F. Buck My Commission Expires: Ann. A State of Arizo ug. 17, 2005

\$30.00

**TOTAL:** 

United States Department of the Interior Bureau of Land Management	Receipt		
BUSINESS & SUPPORT SVCS DIV 222 N CENTRAL AVE PHOENIX, AZ 85004 -2203 Phone: (602) 417-9200	No:	936157	
Transaction #: 970477 Date of Transaction: 08/24/2004			
CUSTOMER: J F BURKE P O BOX 97 CHINO VALLEY,AZ 86323			

LINE #	ŧ QTY	DESCRIPTION	REMARKS	UNIT PRICE	TOTAL
1	1.00	LOCATABLE MINERALS / MINING CLAIMS-NOT NEW-UNADJUD,ONE AUTH NO. ONLY / MINING CLAIM MONEY RECEIVED (455) CASES: AMC356826/\$30.00	POL 2004 (6) WAV	- n/a -	30.00

		PAYMENT INFORMATIO	N
1	AMOUNT:	\$30.00	POSTMARKED: 08/23/2004
	TYPE:	CHECK	RECEIVED: 08/24/2004
	CHECK NO:	339	
		A&B ENGINEERING P O BOX 97 CHINO VALLEY AZ 86323	

REMARKS	
	1

This receipt was generated by the automated BLM Collections and Billing System and is a paper representation of a portion of the official electronic record contained therein.

Form 3830-2 (February 2003)

#### UNITED STATES DEPARTMENT OF THE INTERIOR BUREAU OF LAND MANAGEMENT

#### MAINTENANCE FEE WAIVER CERTIFICATION

#### FORM APPROVED OMB NO. 1004-0114 Expires: November 30, 2003

Gof le

#### SEE INSTRUCTIONS ON REVERSE

1. This small miner waiver is filed for the assessment year beginning at noon on September 1, _____ and ending at noon on September 1, _____

2. The undersigned and all related parties owned ten or fewer mining claims, mill, or tunnel sites located and maintained on Federal lands in the United States of America on September 1, _____.

3. The undersigned have performed the assessment work required by law for each mining claim listed prior to filing this waiver and understand that by filing this form; an affidavit of assessment work must be recorded by the December 30th following the filing of this waiver.

4. The undersigned understand that if the assessment work obligation has not yet come due under 30 U.S.C. 28 (for those claims in their first assessment year only); a notice of intent to hold reciting this condition must be recorded by the December 30th following the filing of this waiver.

5. The undersigned understand that mill and tunnel sites may also be listed upon this waiver and be waived from payment of the maintenance fee; and that a notice of intent to hold for these sites is required to be recorded by the December 30th immediately following the filing of this waiver.

6. The undersigned understand and acknowledge that pursuant to 43 U.S.C. 1212 and 18 U.S.C. 1001; the filing or recording of a false, fictitious, or fraudulent document with the Bureau of Land Management may result in a fine of up to \$250,000, a prison term not to exceed five years, or both.

7. The mining claims, mill or tunnel sites for which this waiver from payment of the maintenance fees is requested are: ANC 356822

CLAI	IM OR SITE NAME	BLM RECORDATION SERIAL NUMBER
1. THE TWINS		AMC# 356826
2.		
3.		
4.	OFFICIAL SEAL	
5.	YOLI MANETH	
6.	YAVAPAI COUNTY YAVAPAI COUNTY	
7.	Wy Comm. Expires Aug. 17, 2005	
8.	John manalh Notor	16
9.	a vaust 20, 2004	~J.
10.		
The owner(s) (claimants) of the above min	ing claims and sites are:	
J. F. BURKE		Sec
(Owner's Name - Plc	ase Print)	(Owner's Signature)
P.O.97		
(Street or P.O.		
CHINO VALLEY AZ		
(City) (	State) (Zip Code)	
B. TIMMS	k	and Thin
(Owner's Name - Plea	ase Print)	(Owner's Signature)
P.O.97		
(Street or P.O. 1		
CHINO VALLEY AZ	00020	
(City) (	State) (Zip Code)	
A J 256 A		
(Owner's Name - Plea	use Print)	(Owner's Signature)
à 5 85		
(Street or P.O. I	Jox)	
00		
(City) (2 Continued on province)	State) (Zip Code)	

(Continued on reverse)

RE 10/4/04

			-	
(Owner's Name - Please Print)	(Own	er's Signature)		
(Street or P.O. Box)	(City)	(State)	86323 (Zip Code)	
(Owner's Name - Please Print)		er's Signature)	· · · · · · · · · · · · · · · · · · ·	
(Street or P.O. Box)	(City)	(State)	(Zip Code)	
(Owner's Name - Please Print)	(Own	er's Signature)	,	
(Owner's Manie - Frease Frink)	(0			
(Street or P.O. Box)	(City)	(State)	(Zip Code)	
(Owner's Name - Please Print)	(Own	er's Signature)		
(Street or P.O. Box)	(City)	(Stato)	(Zip Code)	
INSTR	UCTIONS			
<ul> <li>28k of Title 30 of the United States Code; and the regulations thereunder (43 CFR Part 3830).</li> <li>2. The claimant(s) must fill in the dates in paragraph 1 for the beginning and ending of the assessment year for which this waiver is sought.</li> <li>3. The claimant(s) must fill in the date in paragraph 2 for the beginning of the assessment year for which this waiver is sought.</li> <li>4. All claim and site names and Bureau of Land Management (BLM) serial numbers must be listed for the mining claims, mill sites, and tunnel sites for which the waiver is sought.</li> <li>5. All owners of the mining claims, mill sites, and tunnel sites and their addresses must be given.</li> <li>6. This waiver form must be signed by all the claimants or their designated agent, in original form. If an agent is designated, a notarized designation of agent, signed by all of the claimants with proper address given, must be submitted with this waiver.</li> </ul>	<ul> <li>recorded, or the waiver cannot be granted by the BLM. (Example: to o waiver for the assessment year 2000, which begins at noon on Septem 1999 in the proper BLM State Office).</li> <li>8. For all mining claims which require assessment work, you must recaffidavit of labor on or before the December 30th immediately follow filing of this waiver. For all other mining claims or sites waived, you record a notice of intent to hold on or before the December 30th immediately following the filing of this waiver.</li> <li>9. Mill and tunnel sites may also be listed upon this waiver and be waive of</li> </ul>			
NOTICE/BURDEN	HOURS STATEMENT			
The Privacy Act of 1974 and the regulations in 43 CFR 2.48(d) provide that you be furnished the following information in connection with the information required by this certification of waiver from rental fees. AUTHORITY: 30 U.S.C. 28-28k; 43 U.S.C. 1201, 1457, 1740, and 1744; and 43 CFR 3830.	The Paperwork Reduction Act of 199 This information is being collected for a waiver from the payment of S established in 30 U.S.C. 28f and the response to this request is required benefit.	to allow the BLM to d 100 per mining claim ( implementing regulation	etermine if you qualify or site maintenance fee ons at 43 CFR 3830. A	
PRINCIPLE PURPOSE: This information is to be used to verify that the owner(s) (claimants) of a mining claim has complied with 30 U.S.C. 286 and is entitled to perform assessment work in liou of paying the maintenance fee for the mining claims listed on this form.	BLM would like you to know that y Federal agency-sponsored informatic OMB control number. Public reporting burden for this fo	on collection unless it di	aplays a currently valid	
ROUTINE USE: (1) Adjudication of the claimant(s) certification of waiver from paying the maintenance fee otherwise required by 30 U.S.C. 28f. (2) Disclosure may be made to appropriate Federal agencies when location is made within the agency's geographic area of responsibility. (3) Information from the record and/or the record will be transferred to the appropriate Federal, State, or local agency, or a member of the public in response to a specific request for pertinent information. (4) Information may also be provided to the Department of Justice or in a proceeding before a court or adjudicative body; or to Federal, State, local or for the public in case of the public for enforcement of civil or criminal codes or	hours) por response, including maintaining data, and completing regarding this burden estimate, or Department of the Interior, Burea Information Colloction Clearance Of N.W., Washington, D.C. 20240.	ime to review instru- and reviewing the foi any other aspect of u of Land Managemen fficer (WO 630), Mail S	ictions eathering and	
foreign agencies when needed for enforcement of civil or criminal codes or applicable regulations concerning title rights upon the public land.	FOR OFF	ICIAL USEONLY	A AGIO	
EFFECT OF NOT PROVIDING INFORMATION: Disclosure of this information is required by 30 U.S.C. 28f and 43 CFR Part 3830 for those qualified claimants wishing to take the small miner waiver allowed. Failure to supply the information required in this form to support the claimants certification of waiver from payment of the otherwise required maintenance foes will result in the waiver being duallowed and the mining claims subject to forfeiture by BLM under 30 U.S.C. 28i.		RIZONA	EMENT A 10: 28	
· · · · · · · · · · · · · · · · · · ·				

. .

(September 1996)

#### DEPART T OF THE INTERIOR BUREAU OF LAND MANAGEMENT

MAINTENANCE FEE PAYMENT WAIVER CERTIFICATION

This small miner waiver is filed to hold the claims/sites listed below for the assessment year beginning at noon on the first September 1 following the official filing of this form with BLM.

The undersigned owner(s) of the mining claims/sites listed below hereby certify under penalty of 18 U.S.C. 1001 and 43 U.S.C. 1212 that:

I/We control, or will control, ten or fewer mining claims/sites located and maintained on Federal land in the United States of America on the August 31 that is one day before the beginning of the assessment year indicated in line one above.

UWe have/will performed/perform assessment work upon the claims listed below for the current assessment year as of the August 31 indicated in line three above. This work meets the requirements of the General Mining Law of 1872, as amended; the Act of August 10, 1993; and the regulations at 43 CFR 3833 and 3850. Such work will be described on our affidavit of labor. Listing a site on this form constitutes a filing of a Notice of Intention to Hold for that site. I enclose a \$5.00 per site service charge (recording fee) for each site listed.

Please check this box if the following statement applies to you. I/We relinquish my/our claims and/or sites not listed below.

The mining claims and sites for which the above waiver from payment of the maintenance fees is made are:

CLAIM NAME	BLM RECORDATION SERIAL NUMBER
1. Stons Roost # 1&2	AMC # 356823
2	
3.	
4.	
5.	
6. OFFICIAL SEAL YOLI MANETH	
7. VSTary HUDDE State Of Ancone VAVAPAI COUNTY My Comm Expires Aug 17, 2005	
8. Upli manetto Notoun	
8. Upli Manetts Notoup 9. August 20, 2005	
10.	

All owner(s) of the above mining claims and sites are filing for this waiver.

I/We understand and acknowledge that pursuant to 43 U.S.C. 1212 and 18 U.S.C. 1001, the filing of a false, fictitious, or fraudulent document with the Bureau of Land Management may result in a fine of up to \$10,000, a prison term not to exceed five years, or both.

(Street or P.O. Box)	(City)	(State)	(Zip Code)	
	10/4/04			
(Owner's Name - Please Print)		ner's Signature)		
	TTI OOLADI ITTD			
(Street or P.O. Box)	(City)	(State)	(Zip Code	
RIM BO AREX.	(Ow	ner's Signature)		
(Owner's Name - Please Print)				
(Street or P.O. Box)	(City)	(State)	(Zip Code	
P.O. 97	Chino Valley	Az.	86323	
(Owner's Name - Please Print)	(Ow	(ner's Signature)		
S.Mueller	S. Mu	ulle		
(Street or P.O. Box)	(City)	(State)	(Zip Cod	
P.O. 97	Chino Valley	Az.	86323	
(Owner's Name - Please Print)	(Ow	(Owner's Signature)		
J.F. Burke				



AMC 356822

74~				
(Owner's Name - Please Print)	(Owner's Signature)			
	(o mer a orginature)			
(Street or P.O. Box)	(City) (State) (Zip Code)			
(Owner's Name - Please Print)	(Owner's Signature)			
(Street or P.O. Box)				
	(City) (State) (Zip Code)			
(Owner's Name - Please Print)	(Owner's Signature)			
(Street or P.O. Box)	(City) (State) (Zip Code)			
(Owner's Name - Please Print)	(Owner's Signature)			
(Street or P.O. Box)	(City) (State) (Zip Code)			
INST	RUCTIONS			
<ol> <li>This certification of waiver from payment of maintenance fees is made under the regulations at 43 CFR 3833 and 3850.</li> </ol>	8. All owners and their addresses must be listed.			
<ol> <li>This waiver must be filed in advance of the assessment year for which a waiver is sought, but in no event be filed later than the August 31st preceding the assessment year for which the waiver is sought.</li> </ol>	9. This waiver form must be signed by all of the owners or their designate agent. If an agent is designated, a statement appointing the agent, signed by a of the owners, must be submitted with this certification, if a designation of agent is not currently on fiber by the DI M.			
3. You must still record your affidavit of assessment work for claims listed and/or Notices of Intention to Hold for any sites listed with the BLM by each December 30th, and the local recording office under State law, as in the past.	sites are recorded.			
<ol> <li>A \$5.00 service charge (recording fee) is required for all sites listed, otherwise a separate notice of intent to hold must be filed by December 30.</li> <li>This waiver must be filed in the BLM State Office where the mining claims are recorded.</li> </ol>	<ul> <li>10. Mining claims and sites held by a husband and wife, either jointly or individually, or their children under the age of discretion, shall be counted towards the 10 claim limit. Mining claims and sites held in co-ownership, or by an association of locators, by a partnership, or by a corporation shall be counted towards the 10 claim limit for claimants that have an interest in these entities.</li> <li>11. Failure to pay the maintenance fee or meet the requirements for waiver from payment of the maintenance fee by any August 31st deadline for the following assessment year shall cause the meintenance fee by any August 31st deadline for the following</li> </ul>			
6. If the claims and sites are located in more than a				
claims and sites listed on separate waiver forms cannot exceed ten.				
and sites for which a waiver is sought.	void.			
The Privary Act of 1974	HOURS STATEMENT			
The Privacy Act of 1974 and the regulation in 43 CFR 2.48(d) provide that you be furnished the following information in connection with the information required by this certification of exemption from rental fees form.	The Paperwork Reduction Act of 1980 (44 U.S.C. 3501, et seq.) requires us to tell you that:			
AUTHORITY: 30 U.S.C. 28-28k; 43 U.S.C. 1201, 1740, and 1744; 43 CFR 3833 and 3850.	This information is being collected to allow the BLM to determine if you qualify for a waiver from the payment of \$100 per mining claim maintenance fee established by the Act of August 10, 1993 (107 Stat. 312) and the implementing regulations at 43 CFR 3833 and 3850. A response this memory and the implementing			
PRINCIPLE PURPOSE: This information is to be used to verify that the owner(s) of a mining claim has complied with the Act of August 10, 1993 (107 Stat. 312), and is entitled to perform assessment work in lieu of paying the maintenance fee for the mining claims lieted on the form	accordance with the statute (107 Stat. 312) to retain your benefit. Public reporting burden for this form is estimated to success a statute of the statute o			
ROUTINE USE: (1) Adjudication of the statement (1)	Public reporting burden for this form is estimated to average 8 minutes per response, including time to review instructions, gathering and maintaining data, and completing and reviewing the form. Direct comments regarding this burden estimate, or any other aspect of this form, to the Department of the Interior. Bureau of Land Management, Information Calibrical Calibrical			
Stat. 312). (2) Disclosure may be made to appropriate Federal agencies when location is made within the agency's geographic area of responsibility. (3)	of Land Management, Information Collection Clearance Officer (DW-101) Denver Federal Center, Building 40, P.O. Box 25047, Denver, CO 80225-0047 and the Office of Management and Budget, Paperwork Reduction Project (1004-0114). Washington, D.C. 20503.			
request for pertinent information. (4) Information may also be provided to the Department of Justice or in a proceeding before a court or adjudicative body; or to Federal, State, local or foreign agencies who available for the federal state.	BLM would like you to know that you'do not have to respond to this, or any other. Federal agency-sponsored information collection unless displays a currently valid OMB control number.			
criminal codes or applicable regulations concerning title rights upon the public land.	FOR OFFICIAL DISE ONEY			
EFFECT OF NOT PROVIDING INFORMATION: Disclosure of this information is required by the Act of August 10, 1993 (107 Stat. 312) and 43 CFR 3833 for those ower(s) wishing to take the small miners waiver allowed under 43 CFR 3833 and 3850. Failure to supply the information required in this form to support the owner(s) certification of waiver from payment of the otherwise required maintenance free will result in the statement of the otherwise	REAU OF ANAGEMEN 24 A 10: 24 A 10: X, ARIZONA			
required maintenance fees will result in the waiver being disallowed and the mining claims declared null and void by the Bureau of Land Management (BLM).	IO. 27			

٠

.

-

-

#### DEPART IT OF THE INTERIOR BUREAU OF LAND MANAGEMENT

MAINTENANCE FEE PAYMENT WAIVER CERTIFICATION

This small miner waiver is filed to hold the claims/sites listed below for the assessment year beginning at noon on the first September 1 following the official filing of this form with BLM.

OMB NO. 100-

pires September

AMC 356822

0111

The undersigned owner(s) of the mining claims/sites listed below hereby certify under penalty of 18 U.S.C. 1001 and 43 U.S.C. 1212 that:

1/We control, or will control, ten or fewer mining claims/sites located and maintained on Federal land in the United States of America on the August 31 that is one day before the beginning of the assessment year indicated in line one above.

LWe have/will performed/perform assessment work upon the claims listed below for the current assessment year as of the August 31 indicated in line three above. This work meets the requirements of the General Mining Law of 1872, as amended; the Act of August 10, 1993; and the regulations at 43 CFR 3833 and 3850. Such work will be described on our affidavit of labor. Listing a site on this form constitutes a filing of a Notice of Intention to Hold for that site. I enclose a \$5.00 per site service charge (recording fee) for each site listed.

Please check this box if the following statement applies to you. I/We relinquish my/our claims and/or sites not listed below.

The mining claims and sites for which the above waiver from payment of the maintenance fees is made are:

CLAIM NAME		BLM RECORDATION SERIAL NUMBER
1.	Golden Venture #1	AMC # 356824
2.		
3.		
4.		
5.	OFFICIAL SEAL	· ·
6.	Notery Publick - State of Alf&Pre van Araki COUNTRY Control Evances Aug. 177, 2005	
7.	Upin manothe Notoup	
8.	august 20 2004	
9.	J cart or cart	
10.		

All owner(s) of the above mining claims and sites are filing for this waiver.

I/We understand and acknowledge that pursuant to 43 U.S.C. 1212 and 18 U.S.C. 1001, the filing of a false, figuitious, or fraudulent document with the Bureau of Land Management may result in a fine of up to \$10,000, a prison term not to exceed five years, or both.

J. F. Burke				
(Owner's Name - Please Print)	- Ht	(Owner's Signature)		
P.O. 97	Chino Valley	y Az.	86323	
(Street or P.O. Box)	(City)	(State)	(Zip Code)	
S.A. Mueller	SAL	medler		
(Owner's Name - Please Print)		(Owner's Signature)		
P. 0. 97 (Street or P.O. Box)	Chino Valley (City)	AZ (State)	86323 (Zip Code)	
B.T. Timm (Owner's Name - Please Print)	Brym -	(Owner's Signature)		
P.O. 97 (Street or P.O. Box)	Chino Valley (City)		86323	
AMAG AMAG ANA ARD ARD ARD	(City)	(State)	(Zip Code)	
(Owner's Name - Please Print)	ENTERED IN COMPUTER	(Owner's Signature)		
(Street or P.O. Box)	RE 10/4/04 (City)	(State)	(Zip Code)	

- 1		1	in Code)
1015-M			
(Owner's Name - Please Print)	. (Ow	ner's Signature)	
(Street or P.O. Box)	(City)	(State)	(Zip Code)
(Owner's Name - Please Print)	(Own	ner's Signature)	
(Street or P.O. Box)	(City)	(State)	(Zip Code)
(Owner's Name - Please Print)	(Owr	ner's Signature)	
(Street or P.O. Box)	(Сіту)	(State)	(Zip Code)
(Owner's Name - Please Print)	(Own	er's Signature)	
(Street or P.O. Box)	(City)	(State)	(7: 0 ) )
1. This certification of waiver from payment of maintenance fees is made under the regulations at 43 CEP 3933 and 3960.	RUCTIONS	(5010)	(Zip Code)
<ul> <li>the regulations at 43 CFR 3833 and 3850.</li> <li>This waiver must be filed in advance of the assessment year for which a waiver is sought, but in no event be filed later than the August 31st preceding the assessment year for which the waiver is sought.</li> <li>You must still record your affidavit of assessment work for claims listed and/or Notices of Intention to Hold for any sites listed with the BLM by each December 30th, and the local recording office under State law, as in the past.</li> <li>A \$5.00 service charge (recording fee) is required for all sites listed, otherwise a separate notice of intent to hold must be filed by December 30.</li> <li>This waiver must be filed in the BLM State Office where the mining claims are recorded.</li> <li>If the claims and sites are located in more than one State, a separate waiver form must be filed in each State in which they are held. The total number of claims and sites listed on separate waiver forms cannot exceed ten.</li> <li>All claim names and Bureau of Land Management (BLM) serial numbers must be listed for all mining claims and sites for which a waiver is sought.</li> <li>NOTICE/BURDEN I he Privacy Act of 1974 and the regulation in 43 CFR 2.48(d) provide that you be graished the following information in connection with the information required y this certification of exemption from rental fees form.</li> <li>UTHORITY: 30 U.S.C. 28-28k; 43 U.S.C. 1201, 1740, and 1744; 43 CFR 833 and 3850.</li> <li>RINCIPLE PURPOSE: This information is to be used to verify that the wner(s) of a mining claim has complied with the Act of August 10, 1993 (107 at. 312), and is entitled to perform assessment work in lieu of paying the aintenance fee otherwise required by the Act of August 10, 1993 (107 at. 312).</li> <li>(2) Disclosure may be made to appropriate Federal agencies when the mining claims listed or the record will be transferred to the appropriate federal sencies when a specific partice and and the recording both act of August 10, 1993 (107 at. 312).</li> <li></li></ul>	<ul> <li>8. All owners and their addresses in agent. If an agent is designated, of the owners, must be submin agent is not currently on file with sites are recorded.</li> <li>10. Mining claims and sites held individually, or their children u towards the 10 claim limit. Min by an association of locators, by counted towards the 10 claim limit entities.</li> <li>11. Failure to pay the maintenance fee b assessment year shall cause the m void.</li> <li>HOURS STATEMENT</li> <li>The Paperwork Reduction Act of 1980 you that:</li> <li>This information is being collected to for a waiver from the payment of negative to favore with the statute (107 stat. 3)</li> <li>Public reporting burden for this form response, including time to review instrocompleting and reviewing the form. estimate, or any other aspect of this form of Land Management and Budget, H Washington, D.C. 20503.</li> <li>BLM would like you to know that you Federal gency-sponsored information is control number.</li> </ul>	ned by all of the owner a statement appointing th ted with this certification in the BLM State office w by a husband and wi nder the age of discreti- ing claims and sites held y a partnership, or by a nit for claimants that hav ee or meet the requirem- by any August 31st deadl ining claims and sites to 0 (44 U.S.C. 3501, et sec allow the BLM to deter \$100 per mining claim 1993 (107 Stat. 312) an 0. A response to this re 12) to retain your benefiti m is estimated to aver uctions, gathering and m Direct comments reg aperwork Reduction Pr	he agent, signed by a n, if a designation of where your claims an fe, either jointly of on, shall be counter- in co-ownership, of corporation shall be re an interest in these ents for waiver from ine for the following be declared null and the implementing quest is required in the age 8 minutes per aintaining data, and arding this burden he Interior, Bureau (DW-101) Denver 0225-0047 and the toject (1004-0114). o this, or any other, ys a currently valid

#### DEPARTM OF THE INTERIOR BUREAU OF LAND MANAGEMENT

#### MAINTENANCE FEE PAYMENT WAIVER CERTIFICATION

This small miner waiver is filed to hold the claims/sites listed below for the assessment year beginning at foon on the first September 1 following the official filing of this form with BLM.

The undersigned owner(s) of the mining claims/sites listed below hereby certify under penalty of 18 U.S.C. 1001 and 43 U.S.C. 1212 that:

1/We control, or will control, ten or fewer mining claims/sites located and maintained on Federal land in the United States of America on the August 31 that is one day before the beginning of the assessment year indicated in line one above.

L/We have/will performed/perform assessment work upon the claims listed below for the current assessment year as of the August 31 indicated in line three above. This work meets the requirements of the General Mining Law of 1872, as amended; the Act of August 10, 1993; and the regulations at 43 CFR 3833 and 3850. Such work will be described on our affidavit of labor. Listing a site on this form constitutes a filing of a Notice of Intention to Hold for that site. I enclose a \$5.00 per site service charge (recording fee) for each site listed.

Please check this box if the following statement applies to you. I/We relinquish my/our claims and/or sites not listed below. AMC 356822

FORM A

OMB NO. 1004-0114 Expires September 30, 1999

ED

intereungaist mytour cultus anator sues not ustea below.

The mining claims and sites for which the above waiver from payment of the maintenance fees is made are:

	CLAIM NAME	BLM RECORDATION SERIAL NUMBER
1.	Crazy 8 # 1-2-3-4	AMC # 356825
2.		
3.		
4.	·	
5.		
6.	OFFICIAL SEAL	
7.	Notery Public - State of Arizona YAVAPAI COUNTY My Comm. Expires Aug. 17, 2005	
8.	Uplimaneth Notorup	
9.	aug 20th. 2004	
10.		

All owner(s) of the above mining claims and sites are filing for this waiver.

1/We understand and acknowledge that pursuant to 43 U.S.C. 1212 and 18 U.S.C. 1001, the filing of a false, fictitious, or fraudulent document with the Bureau of Land Management may result in a fine of up to \$10,000, a prison term not to exceed five years, or both.

Bob Heck		DYLee		
(Owner's Name - Please Print)			(wner's Signature)	
P.J. Box 97	C.	himo 1/00	Dooth	86323
(Street or P.O. Box)		(City)	(State)	(Zip Code)
B, Albright	B	eren A	bleft	
(Owner's Name - Please Print)			Owner's Signature	2
P.O. Box 97	- P	RESCOTT	AZ	86305
(Street or P.O. Box)	·····	(City)	(State)	(Zip Code)
B,T. Timm		Bryn -1	Times	
(Owner's Name - Please Print)			Owner's Signature)	
P.O. Box 97				
(Street or P.O. Box)		(City)	(State)	(Zip Code)
J.F. Burke			2	••••••
(Owner's Name - Please Print)				
P.O. Box 97	ENTERED IN COMP	OTER	wner's Signature)	
(Street or P.O. Box)	RE 10/4/04	(City)	(State)	(Zip Code)

(Owner's Name - Please Print)	
	(Owner's Signature)
(Street or P.O. Box)	(City) (State) (Zip Code
(Owner's Name - Please Print)	(Owner's Signature)
(Street or P.O. Box)	
	(City) (State) (Zip Code
(Owner's Name - Please Print)	(Owner's Signature)
(Street or P.O. Box)	-
	(City) (State) (Zip Code)
(Owner's Name - Please Print)	(Owner's Signature)
(Street or P.O. Box)	
<ol> <li>This certification of waiver from payment of maintenance fees is made under the regulations at 43 CFR 3833 and 3850</li> </ol>	(City) (State) (Zip Code)
<ul> <li>It in the following information in connection with the information required by this certification of exemption from rental fees form.</li> <li>AUTHORITY: 30 U.S.C. 28-28k; 43 U.S.C. 1201, 1740, and 1744; 43 CFR 3833 and 3850.</li> <li>PRINCIPLE PURPOSE: This information is to be used to verify that the owner(s) of a mining claim has complied with the Act of August 10, 1993 (107 maintenance fee for the mining claims listed on this form.</li> <li>ROUTINE USE: (1) Adjudication of the claimant(s) certification of waiver from paying the maintenance fee otherwise required by the Act of August 10, 1993 (107 Incation is made within the agency's geographic area of responsibility. (3) Federal, State, or local agency, or a member of the public in response to a specific Department of Justice or in a proceeding before a comparison may also be provided to the</li> </ul>	<ul> <li>9. This waiver form must be signed by all of the owners or their designation agent. If an agent is designated, a statement appointing the agent, signed by a of the owners, must be submitted with this certification, if a designation agent is not currently on file with the BLM State office where your claims and sites are recorded.</li> <li>10. Mining claims and sites held by a husband and wife, either joindy or individually, or their children under the age of discretion, shall be counted towards the 10 claim limit. Mining claims and sites held in co-ownership, or by an association of locators, by a partnership, or by a corporation shall be counted towards the 10 claim limit for claimants that have an interest in these entities.</li> <li>11. Failure to pay the maintenance fee or meet the requirements for waiver from payment of the maintenance fee by any August 31st deadline for the following assessment year shall cause the mining claims and sites to be declared null and woid.</li> <li>HOURS STATEMENT</li> <li>The Paperwork Reduction Act of 1980 (44 U.S.C. 3501, et seq.) requires us to tell for a waiver from the payment of \$100 per mining claim maintenance fee you qualify for a waiver from the payment of \$120 and the implementing accordance with the statute (107 Stat. 312) to retain your benefit.</li> <li>Public reporting burden for this form is estimated to average 8 minutes per response, including time to review instructions, gathering and maintaining data, and completing and reviewing the form. Direct comments regarding this burden of Land Management, Information Collection Clearance Officer (DW-101) Denver Office of Management and Budget. Paperwork Reduction Project (1004-0114).</li> <li>BLM would like you to know that you do not be very or 80250-047 and the Mashington, D.C. 20503.</li> </ul>
Federal, State, local or foreign agencies when needed for enforcement of civil or criminal codes or applicable regulations concerning title rights upon the public land. EFFECT OF NOT PROVIDING INFORMATION: Disclosure of this assays of the second state of August 10, 1993 (107 Stat. 312) and 43 CFR CFR 3833 and 3850. Failure to supply the information required allowed under 43 support the owner(s) certification of waiver from payment of the otherwise mining claims declared null and void by the Bureau of Land Management (BLM).	Federal agency-sponsored in formation collection unless training a currently valid OMB control number.

(September 1996)

DEPARTM OF THE INTERIOR BUREAU O ND MANAGEMENT

#### MAINTENANCE FEE PAYMENT WAIVER CERTIFICATION

This small miner waiver is filed to hold the claims/sites listed below for the assessment year beginning at noon on the first September 1 following the official filing of this form with BLM.

The undersigned owner(s) of the mining claims/sites listed below hereby certify under penalty of 18 U.S.C. 1001 and 43 U.S.C. 1212 that:

L/We control, or will control, ten or fewer mining claims/sites located and maintained on Federal land in the United States of America on the August 31 that is one day before the beginning of the assessment year indicated in line one above.

LWe have/will performed/perform assessment work upon the claims listed below for the current assessment year as of the August 31 indicated in line three above. This work meets the requirements of the General Mining Law of 1872, as amended; the Act of August 10, 1993; and the regulations at 43 CFR 3833 and 3850. Such work will be described on our affidavit of labor. Listing a site on this form constitutes a filing of a Notice of Intention to Hold for that site. I enclose a \$5.00 per site service charge (recording fee) for each site listed.

Please check this box if the following statement applies to you.

IfWe relinguish my/our claims and/or sites not listed below.

AMC 356822

FORM APPROVED

OMB NO. 1004-0114 Expires September 30, 1999

The mining claims and sites for which the above waiver from payment of the maintenance fees is made are:

	CLAIM NAME	BLM RECORDATION SERIAL NUMBER
1.	Stons Hidde Hole	AMC # 356822
2.		
3.		
4.	· · · · · · · · · · · · · · · · · · ·	
5.		
6.	YOLI MANETH Notacy Public - State of Arizona	
7.	YAVAPALCOUNTY My Comm. Expires Aug. 17, 2005	
8.	Upli manath Notory	
9.	august 20,2004	
10.	0	

All owner(s) of the above mining claims and sites are filing for this waiver.

I/We understand and acknowledge that pursuant to 43 U.S.C. 1212 and 18 U.S.C. 1001, the filing of a false, fictitious, or fraudulent document with the Bureau of Land Management may result in a fine of up to \$10,000, a prison term not to exceed five years, or both,

J.F. Burke	and the second se	X		
(Owner's Name - Please Print)	Č.	(Owner	r's Signature)	
P.O. 97 (Street or P.O. Box)		alley (City)	AZ.	<u>86323</u> (Zip Code)
B. Albright. (Owner's Name - Please Print)	Bulu	Alba (Owner	Signature)	
D.O. 97 (Street or P.O. Box)	Chino Va	alley (City)	AZ.	- 86323 (Zip Code)
(Owner's Name - Please Print)		(Owner	's Signature)	
		(O when	s orginature)	
(Street or P.O. Box)	(	City)	(State)	(Zip Code)
(Street or P.O. Box)	(	City)	(State)	(Zip Code)
(Street or P.O. Box)			(State) s Signature)	(Zip Code)
(Street or P.O. Box)	ENTERED IN COMP	(Owner':		(Zip Code)

	•
(Owner's Name - Please Print)	
	(Owner's Signature)
(Street or P.O. Box)	(City) (State) (Zip Code
(Owner's Name - Please Print)	(Owner's Signature)
(Street or P.O. Box)	
	(City) (State) (Zip Code
(Owner's Name - Please Print)	(Owner's Signature)
(Street or P.O. Box)	(City) (State) (Zip Code)
	(City) (State) (Zip Code)
(Owner's Name - Please Print)	(Owner's Signature)
(Street or P.O. Box)	(City) (State) (7ic Code)
INCT	(City) (State) (Zip Code)
<ol> <li>This certification of waiver from payment of maintenance fees is made under the regulations at 43 CFR 3833 and 3850.</li> </ol>	
<ol> <li>This waiver must be filed in advance of the assessment year for which a waiver is sought, but in no event be filed later than the August 31st preceding the assessment year for which the waiver is sought.</li> <li>You must still record your affidavit of assessment work for claims listed and/or Notices of Intention to Hold for any sites listed with the BLM by each December 30th, and the local recording office under State law, as in the past.</li> <li>A S5.00 service charge (recording fee) is required for all sites listed, otherwise a separate nouce of intent to hold must be filed by December 30.</li> <li>This waiver must be filed in the BLM State Office where the mining claims are recorded.</li> <li>If the claims and sites are located in more than one State, a separate waiver form must be filed in each State in which they are held. The total number of claims and sites listed on separate waiver forms cannot exceed ten.</li> <li>All claim names and Bureau of Land Management (BLM) serial numbers must be listed for all mining claims and sites for which a waiver is sought.</li> <li>The Privacy Act of 1974 and the regulation in 43 CFR 2.48(d) provide that you be furnished the following information in connection with the information required by this certification of exemption from rental fees form.</li> <li>AUTHORITY: 30 U.S.C. 28-28k; 43 U.S.C. 1201, 1740, and 1744; 43 CFR</li> <li>PRINCIPLE PURPOSE: This information is to be used to verify that the owner(s) of a mining claim has complied with the Act of August 10, 1993 (107 Stat. 312), and is entitled to perform assessment work in lieu of paying the maintenance fee otherwise required by the Act of August 10, 1993 (107 Stat. 312), (2) Disclosure may be made to appropriate Federal agencies when location is made within the record will be transferred to the appropriate Federal agencies (1) Aljudication of the record will be transferred to the appropriate Federal agencies (2) Information is made within the record will be transfe</li></ol>	<ul> <li>8. All owners and their addresses must be listed.</li> <li>9. This waiver form must be signed by all of the owners or their designation agent. If an agent is designated, a statement appointing the agent, signed by a of the owners, must be submitted with this certification, if a designation agent is not currently on file with the BLM State office where your claims ar sites are recorded.</li> <li>10. Mining claims and sites held by a husband and wife, either jointly of individually, or their children under the age of discretion, shall be counted towards the 10 claim limit. Mining claims and sites held in co-ownership, or by an association of locators, by a parmership, or by a corporation shall be counted towards the 10 claim limit for claimants that have an interest in these entities.</li> <li>11. Failure to pay the maintenance fee or meet the requirements for waiver from payment of the maintenance fee by any August 31st deadline for the followin assessment year shall cause the mining claims and sites to be declared null an void.</li> <li>HOURS STATEMENT</li> <li>The Paperwork Reduction Act of 1980 (44 U.S.C. 3501, et seq.) requires us to tell you that:</li> <li>This information is being collected to allow the BLM to determine if you qualify for a waiver from the payment of \$100 per mining claim maintenance fee established by the Act of August 10, 1993 (107 Stat. 312) and the implementing accordance with the statute (107 Stat. 312) to retain your benefit.</li> <li>Public reporting burden for this form is' estimated to average 8 minutes per response, including time to review instructions, gathering and maintaining data, and completing and reviewing the form. Direct comments regarding this burden estimate, or any other aspect of this form, to the Department of the Interior. Bureau of Land Management, Information Collection Clearance Officer (DW-101) Denver Federal agent, Burden for that you do not have to respond to this, or any other. Federal agent for Management and Budget, Paperwork Reduction Project (1</li></ul>
Department of Justice or in a proceeding before a court or adjudicative body; or to Federal, State, local or foreign agencies when needed for enforcement of civil or criminal codes or applicable regulations concerning title rights upon the public land. EFFECT OF NOT PROVIDING INFORMATION: Disclosure of this information is required by the Act of August 10, 1993 (107 Stat. 312) and 43 CFR 3833 for those ower(s) wishing to take the small miners waiver allowed under 43 CFR 3833 and 3850. Failure to supply the information required in this form to support the owner(s) certification of waiver from payment of the otherwise required maintenance fees will result in the waiver being disallowed and the mining claims declared null and void by the Bureau of Land Management (BLM).	Federal agency-sponsored information-collection unless is displays a currently valid OMB control number.

× 17"

1 :

#### DEPART OF THE INTERIOR BUREAU OF LAND MANAGEMENT

MAINTENANCE FEE PAYMENT WAIVER CERTIFICATION

his small miner waiver is filed to hold the claims/sites listed below for the assessment year beginning al noon on the first September 1 following the fficial filing of this form with BLM.

ORM APPROVED

OMB NO. 100+0114

Expires September 30, 1999

AMC 356822

he undersigned owner(s) of the mining claims/sites listed below hereby certify under penalty of 18 U.S.C. 1001 and 43 U.S.C. 1212 that:

We control, or will control, ten or fewer mining claims/sites located and maintained on Federal land in the United States of America on the August 31 at is one day before the beginning of the assessment year indicated in line one above.

We have/will performed/perform assessment work upon the claims listed below for the current assessment year as of the August 31 indicated in line here above. This work meets the requirements of the General Mining Law of 1872, as amended; the Act of August 10, 1993; and the regulations at 43 :FR 3833 and 3850. Such work will be described on our affidavit of labor. Listing a site on this form constitutes a filing of a Notice of Intention to Hold or that site. I enclose a \$5.00 per site service charge (recording fee) for each site listed.

Please check this box if the following statement applies to you. I/We relinquish my/our claims and/or sites not listed below.

he mining claims and sites for which the above waiver from payment of the maintenance fees is made are:

	CLAIM NAME	BLM RECORDATION SERIAL NUMBER		
1.	Lucky Kathy .	AMC # 3.56827		
2				
3.				
٤.				
5.		······		
i	YOLI MANETH	7 8 5		
·	May A PAI COUNTY No Comm. Expires Aug. 17, 2005			
}. 	Upil manothe Notory	ND NAN ND NAN ANG 21 HOENIX,		
).	august 20 2004			
L	0			

lowner(s) of the above mining claims and sites are filing for this waiver.

Ve understand and acknowledge that pursuant to 43 U.S.C. 1212 and 18 U.S.C. 1001, the filing of a false, fictitious, or fraudulent document with the treau of Land Management may result in a fine of up to \$10,000, a prison term not to exceed five years or both.

J.F. Burke	Za K		
(Owner's Name - Please Print)	(0w	ner's Signature)	
P.O. 97	Chino Valley	Az.	86323
(Sircet or P.O. Box)	(Сіту)	(State)	(Zip Code)
B. TIMMS	Brym .7-	7.	•••••••••••••••••••••••••••••••••••••••
(Owner's Name - Please Print)		ner's Signature)	
P.O. 97	CHINO VALLEY	Az.	86323
(Street or P.O. Box)	(Ciry)	(State)	(Zip Code)
(Street or P.O. Box)	(City)	(State)	(Zip Code)
(Street or P.O. Box)	(City)	(State)	(Zip Code)
(Owner's Name - Please Print)	(Own	er's Signature)	
(Street or P.O. Box)	(City)	(State)	(Zip Code)
		ENTEDED 1	
	AFF LUCKY K O4.max	RE 10	14/04

(Owner's Name - Please Print)	(Owner's Signature)
(Street or P.O. Box)	(City) (State) (Zip Code)
(Owner's Name - Please Print)	(Owner's Signature)
(Sircet or P.O. Box)	(City) (State) (Zip Code)
(Owner's Name - Please Print)	(Owner's Signature)
(Street or P.O. Box)	(Owner's Signature)
(Siree or P.U. Box)	(City) (State) (Zip Code)
(Owner's Name - Please Print)	(Owner's Signature)
(Street or P.O. Box)	(City) (State) (Zie Code)
	(City) (State) (Zip Code)
The Privacy Act of 1974 and the regulation in 43 CFR 2.48(d) provide that you be furnished the following information in connection with the information required by this centification of exemption from rental fees form. AUTHORITY: 30 U.S.C. 28-28k; 43 U.S.C. 1201, 1740, and 1744; 43 CFR 3833 and 3850. PRINCIPLE PURPOSE: This information is to be used to verify that the owner(s) of a mining claim has complied with the Act of August 10, 1993 (107 Stat. 312), and is entitled to perform assessment work in lieu of paying the maintenance fee for the mining claims listed on this form. ROUTINE USE: (1) Adjudication of the claimant(s) certification of waiver from the maintenance fee otherwise required by the Act of August 10, 1993 (107 that 312). (2) Disclosure may be made to appropriate Federal agencies when contain is made within the agency's geographic area of responsibility. (3)	<ul> <li>agent. If an agent is designated, a statement appointing the agent, signed by a of the owners, must be submitted with this certification, if a designation of agent is not currently on file with the BLM State office where your claims an sites are recorded.</li> <li>10. Mining claims and sites held by a husband and wife, either jointly of individually, or their children under the age of discretion, shall be counted towards the 10 claim limit. Mining claims and sites held in co-ownership, or by an association of locators, by a partnership, or by a corporation shall be counted towards the 10 claim limit for claimants that have an interest in these entities.</li> <li>11. Failure to pay the maintenance fee or meet the requirements for waiver from payment of the maintenance fee by any August 31st deadline for the following assessment year shall cause the mining claims and sites to be declared null and void.</li> <li>30URS STATEMENT</li> <li>The Paperwork Reduction Act of 1980 (44 U.S.C. 3501, et seq.) requires us to tell you that:</li> <li>This information is being collected to allow the BLM to determine if you qualify for a waiver from the payment of \$100 per mining claim maintenance fee established by the Act of August 10, 1993 (107 Stat. 312) and the implementing accordance with the statute (107 Stat. 312) to retain your benefit.</li> <li>Public reporting burden for this form. Direct comments regarding this burden estimate, or any other aspent of this form. Direct comments regarding this burden completing and reviewing the form. Direct comments regarding this burden completing and reviewing the form. Direct comments regarding this burden for the office (DW-101) Denver Federal Center, Building 40, P.O. Box 25047, Denver, CO 80225.0047 and the Office of Management and Budget, Paperwork Reduction Project (1004-0114).</li> </ul>
ederal. State, or local agency, or a member of the public in response to a specific equest for pertinent information. (4) Information may also be provided to the bepartment of Justice or in a proceeding before a court or adjudicative body; or to ederal. State, local or foreign agencies when needed for enforcement of civil or riminal codes or applicable regulations concerning title rights upon the public and. FFECT OF NOT PROVIDING INFORMATION: Disclosure of this formation is required by the Act of August 10, 1493 (107 Stat. 312) and 43 CFR 333 for those ower(s) wishing to take the small miners waiver allowed under 43 FR 3833 and 385C. Failure to supply the information form to the otherwise guere from payment of the otherwise ining claims declared null and void by the Bureau of Land Management (BLM).	BLM would like you to know that you do not have to respond to this, or any other. Federal agency-sponsored information collection unless it displays a currently valid OMB control number. FOR OFFICIAL USE OF Y AND MAREAU AND CENTRAL OF AND CE

AFF LUCKY K O4.max

RE 10/4/04

ENTERED IN COMPUTER

.....

AMC 356822

# AFFIDAVIT OF PERFORMANCE OF ANNUAL WORK STATE OF ARIZONA, COUNTY OF Yavapai

J. F. Burke , being duly sworn, according to law, deposes and says: That he/she is a citizen of the United States, more than 18 years of age and resides at P.O. Box 97 Chino Valley, Yavapai County, Arizona;

That he/she is personally acquainted with the following unpatented mining claims which are situated in the Hassayampa Mining District, Yayapai County, Arizona, the name(s), book(s) and page(s) or document number(s) of the recording o the location notice(s) in the office of the recorder of said county and the BLM serial numbers of which are as follows:

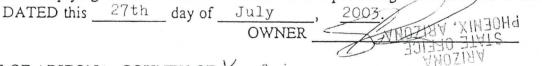
CLAIM NAME	COUNTY RECORDERS DATA	BLM AMC SERIAL No.	SEC.(s)	TOWNSHIP	RANGE
Stons Hidde Hole	Dkt3550 Pg.479	356822	20/21	13N	2₩
			29/28		
4.27					

That J.F. Burke , whose address is P.O. Box 97 Chino Valley.Az. 86323 , is the owner of the above-described claims;

That between the dates of <u>September 2002</u> and <u>August 2003</u> in excess of One Hundred dollars (\$ 100.00 ) worth of work and improvements were done and performed upon or for the benefit of this claim group;

That such work and improvements consisted of <u>road improvements</u>, mineral exploration, claim reclaimation and were performed by J.F. Burke ____; and & B. Timm

That the above work and improvements were made by and at the expense of J. F. Burke for J.F. Burke & Assoc. the owner of the claims, for the purpose of complying with the laws of the United States pertaining to assessments or annual work.



RED IN COMPLITER

STATE OF ARIZONA, COUNTY OF YAVAPA The foregoing instrument was acknowledged before me

11 :01 V H- 9NY E002 the 30th day of July, 2003 by Stons

FUENERANAM ONAJ OFFICIAL SEAL YOLI MANETH My Commission Expires: A VOLUMANETH Notary Public

Unt. J. F. Burke , being duly sworn, according to law, deposes and says: That he/she is a citizen of the United States, more than 18 years of age and resides at P.O. Boxy 97 Chino Valley, Yavapai County, Arizona;

That he/she is personally acquainted with the following unpatented mining claims which are situated in the <u>Hassayampa</u> Mining District, <u>Yavapai</u> County, Arizona, the name(s), book(s) and page(s) or document number(s) of the recording o the location notice(s) in the office of the recorder of said county and the BLM serial numbers of which are as follows:

CLAIM NAME	COUNTY RECORDERS DATA	BLM AMC SERIAL No.	SEC.(s)	TOWNSHIP	RANGE
<u> Stons Roost #1&amp;2</u>	Bk 3429 Pg 362	356823	20/29	13N	2:11
	· · · · · · · · · · · · · · · · · · ·		,		

That J.F. Burke , whose address is P.O. Box 97 Chino
/alley, Az, 86323, is the owner of the above-described claims
That between the dates of September 2002 and August 2003 in
excess of One Hundred dollars (\$ 100.00 ) worth of work and improvements were done
and performed upon or for the benefit of this claim group;
That such work and improvements consisted of <u>road improvements</u> , mineral
exploration, claim reclaimation and were performed by J.F. Burke
<u>&amp; B. Timm</u> ; and
That the above work and improvements were made by and at the expense of Burke
for <u>J.F.</u> Burke & Assoc. the owner of the claims, for the
purpose of complying with the laws of the United States pertaining to assessments or annual work.
DATED this 27th day of July , 2003.
YNDZIUV VIMAUNU
STATE OF ARIZONA, COUNTY OF YAVAPA, SS:
The foregoing instrument was acknowledged before me
the 30th day of July, 2003 by Stuns Rept 11.01. V 11- 9NY E002
YOLI MANETH, 11-UIV
Notary Public - State of Arizona WI, M. Watcheld (TALV7
My Commission Expires: Aug 17 Commission Expires Aug. 17, 2000 Notary Public 3118
VECENAED

J. F. Burke , being duly sworn, according to law, deposes and says: That he/she is a citizen of the United States, more than 18 years of age and resides at P.O. Boxy 97 Chino Valley, Yayapai County, Arizona;

<u>P.O. Boxy</u> 97 Chino Valley, Yavapai County, Arizona; That he/she is personally acquainted with the following unpatented mining claims which are situated in the <u>Hassayampa</u> Mining District, <u>Yavapai</u> County, Arizona, the name(s), book(s) and page(s) or document number(s) of the recording o the location notice(s) in the office of the recorder of said county and the BLM serial numbers of which are as follows:

CLAIM NAME	COUNTY RECORDERS DATA	BLM AMC SERIAL No.	SEC.(s)	TOWNSHIP	RANGE
<u>Golden Venture #1</u>	book3096pg774	356824	26	12.5N	2₩
	· · · · · · · · · · · · · · · · · · ·		<u>.</u>	~~~~~~~~~~~~~~~~~~~~~~~~~~~~~~~~~~~~~~~	
			E H N N N N	3	AN
				AR UG	
			DO		Smill
That <u>J.F. B</u> alley, Az, 86323 That batware the d	urke,	whose address is	P.0.7	30x 97 Ch	
alley, Az. 86323	_, is the owner of the al	pove-described cla	ims;		<u>9</u> 8
i nat between the da	lles of September 2	'002 and	Anone		· · · -
und red	dollars (\$ 100 0	0 ) worth of y	vork and in	mprovements	were don
	LIE DEDEDI OF This claim	OTOUD!			
Inat such work and	improvements consisted	of <u>road im</u>	provemer	nts, miner	al
Captoración, crarm.	reclaimation	and were pe	erformed b	y J.F. Bu	irke
<u>&amp; B. Timm</u> That the phase word	; and		•		
	and improvements were	e made by and at t	he expense	e of <u>J.F.</u>	Burke
	UI I H' Runko & A	0000	* * * * * * * *		<i>~</i> .
parpose of complying with	ule laws of the United S	tates pertaining to	assessmen	ts or annual v	vork.
DATED UIIS	n day of July	2003			
	OWNEI		<u> </u>	·····	
STATE OF ARIZONA, CO	VINTER OF V		<b>~</b> 4.		
The foregoing insta-	JUNIY OF TAVATAL	SS:			
the <u>30'</u> day of <u>Quly</u>	ment was acknowledged	before me			
the stray or yelly		AL SEAL	· 、		
	2.55	AL SEAL MANETH State of Arizone	i man	ette	
My Commission Expires: _	HUJEDOOS	Wes Aug 17, 2005 Not	ary Public		-

J. F. Burke _____, being duly sworn, according to law, deposes and says: That he/she is a citizen of the United States, more than 18 years of age and resides at P.O. Boxy 97. Chino Valley, Yayapai _____ County, Arizona;

That he/she is personally acquainted with the following unpatented mining claims which are situated in the <u>Hassayampa</u> Mining District, <u>Yavapai</u> County, Arizona, the name(s), book(s) and page(s) or document number(s) of the recording o the location notice(s) in the office of the recorder of said county and the BLM serial numbers of which are as follows:

CLAIM NAME	COUNTY RECORDERS DATA	BLM AMC SERIAL No.	SEC.(s)	TOWNSHIP	RANGE
Crazy8#1-2-3-4	Bk. 3304 Pg. 9&10	356825	32/33	13N	2W
			+		
		·			

That _____, whose address is _____, Box 97 Chino Valley, Az. 86323 , is the owner of the above-described claims; That between the dates of September 2002 and August 2003 in excess of One Hundred dollars (\$ 100,00 ) worth of work and improvements were done and performed upon or for the benefit of this claim group; That such work and improvements consisted of <u>road improvements</u>, <u>mineral</u> exploration. claim reclaimation and were performed by J.F. Burke <u>& B.</u> Timm ; and That the above work and improvements were made by and at the expense of _______ Burke for J.F. Burke & Assoc, the owner of the claims, for the purpose of complying with the laws of the United States pertaining to assessments or annual work. DATED this 27th day of July, 2003 > OWNER STATE OF ARIZONA, COUNTY OF YAVAPIL The foregoing instrument was acknowledged before me the 30th day of Outy, 2003 by 1-bit mane OFFICIAL SEAL YOLI MANETH Mariet My Commission Expires: AU Notary Public

<u>J. F. Burke</u>, being duly sworn, according to law, deposes and says: That he/she is a citizen of the United States, more than 18 years of age and resides at <u>P.O. Boxy</u> 97 Chino Valley, Yavapai County, Arizona;

That he/she is personally acquainted with the following unpatented mining claims which are situated in the <u>Walker</u> Mining District, <u>Yavapai</u> County, Arizona, the name(s), book(s) and page(s) or document number(s) of the recording o the location notice(s) in the office of the recorder of said county and the BLM serial numbers of which are as follows:

AUG

ЧЛ

0

CLAIM NAME	COUNTY RECORDERS DATA	BLM AMC SERIAL No.	SEC.(s)	TOWNSHIP	RANGE
The Twins	Bk 2890 Pg 051	<u>356</u> 82 <u>6</u>	25/26	12불 N	2₩

That J.F. Burke, whose address is P.O. Box 97 Chino
Valley, Az, 86323, is the owner of the above-described claims;
That between the dates of <u>September 2002</u> and <u>August 2003</u> in
excess of One Hundred dollars (\$ 100,00 ) worth of work and improvements were done
and performed upon or for the benefit of this claim group;
That such work and improvements consisted of <u>road improvements</u> , mineral
exploration, claim reclaimation and were performed by J.F. Burke
<u>&amp; B. Timm</u> ; and
That the above work and improvements were made by and at the expense of <u>J.F. Burke</u>
for <u>J.F. Burke &amp; Assoc</u> , the owner of the claims, for the
purpose of complying with the laws of the United States pertaining to assessments or annual work.
DATED this 27th day of July, 2003.
OWNER
STATE OF ARIZONA, COUNTY OF YAVAPAL ss:
The foregoing instrument was acknowledged before me
the 30th day of July , 2005 by
YOLI MANETH
A large Public - State of Arizona
My Commission Expires: Avail 2005 - Freese Aug 17, 2005 Notary Public

# BUREAU OF LAND MANAGEMENT

# 2003 AUG -4 A 10: 11

# ARIZONA ÉRFORMANCE OF ANNUAL WORK STATE OF ARIZONA, COUNTY OF <u>Yavapai</u>

J. F. Burke ____, being duly sworn, according to law, deposes and says: That he/she is a citizen of the United States, more than 18 years of age and resides at P.O. Boxy 97 Chino Valley, Yavapai County, Arizona;

That he/she is personally acquainted with the following unpatented mining claims which are situated in the <u>Hassayampa</u> Mining District, <u>Yavapai</u> County, Arizona, the name(s), book(s) and page(s) or document number(s) of the recording o the location notice(s) in the office of the recorder of said county and the BLM serial numbers of which are as follows:

CLAIM NAME	COUNTY RECORDERS DATA	BLM AMC SERIAL No.	SEC.(s)	TOWNSHIP	RANGE
Lucky Kathy	Bk 2890 Pg 053	3 56827	32	13N	2'1
· · · · · · · · · · · · · · · · · · ·					

S. TI MAS whose address is P.O. Box 97 Chino That J.F. Burke/ Valley.Az. 86323 , is the owner of the above-described claims;

That between the dates of September 2002 and August 2003 in excess of One Hundred dollars (\$ 100,00 ) worth of work and improvements were done and performed upon or for the benefit of this claim group;

That such work and improvements consisted of <u>road improvements</u>, mineral exploration. claim reclaimation and were performed by J.F. Burke <u>& B. Timm</u> ; and


That the above work and improvements were made by and at the expense of <u>J.F. Burke</u> for J.F. Burke & Assoc. the owner of the claims, for the purpose of complying with the laws of the United States pertaining to assessments or annual work. DATED this 27th day of July

OWNER

STATE OF ARIZONA, COUNTY OF YAVAPAL ss: The foregoing instrument was acknowledged before me

July_, 19203 by `day of (

My Commission Expires:



United States Department of the Interior Bureau of Land Management BUSINESS & SUPPORT SVCS DIV 222 N CENTRAL AVE PHOENIX, AZ 85004 -2203 Phone: (602) 417-9200	Receipt No: 723015
Transaction #: 752255 Date of Transaction: 08/04/2003	
CUSTOMER: JAMES F BURKE BOX 97 CHINO VALLEY,AZ 86323	

LINE #	QTY	DESCRIPTION	REMARKS	UNIT PRICE	TOTAL
1	1.00	LOCATABLE MINERALS / MINING CLAIMS-NOT NEW-UNADJUD,ONE AUTH NO. ONLY / MINING CLAIM MONEY RECEIVED (455) <b>CASES:</b> AMC356823/\$30.00	WAIVER & POL 2003 (6)	- n/a -	30.00
			тот	AL:	\$30.00

		PAYMENT INFORMATION	
1	AMOUNT:	\$30.00	POSTMARKED: 08/01/2003
	TYPE:	CHECK	RECEIVED: 08/04/2003
	CHECK NO:	1652	
	NAME:	BRADSHAW MOUNTAIN MINING DIS BOX 97	TRICT & EQUPMENT CO.
		CHINO VALLEY AZ 86323	

This receipt was generated by the automated BLM Collections and Billing System and is a paper representation of a portion of the official electronic record contained therein.

## DEP/_____1ENT OF THE INTERIOR BUREAU OF LAND MANAGEMENT

## MAINTENANCE FEE PAYMENT WAIVER CERTIFICATION

This small miner waiver is filed to hold the claims/sites listed below for the assessment year beginning at noon on the first September 1 following the official filing of this form with BLM.

FORM APPROVED

OMB NO. 1004-0114 bires, September 30, 1

1999

The undersigned owner(s) of the mining claims/sites listed below hereby certify under penalty of 18 U.S.C. 1001 and 43 U.S.C. 1212 that:

L/We control, or will control, ten or fewer mining claims/sites located and maintained on Federal land in the United States of America on the August 31 that is one day before the beginning of the assessment year indicated in line one above.

LWe have/will performed/perform assessment work upon the claims listed below for the current assessment year as of the August 31 indicated in line three above. This work meets the requirements of the General Mining Law of 1872, as amended; the Act of August 10, 1993; and the regulations at 43 CFR 3833 and 3850. Such work will be described on our affidavit of labor. Listing a site on this form constitutes a filing of a Notice of Intention to Hold for that site. I enclose a \$5.00 per site service charge (recording fee) for each site listed.

#### Please check this box if the following statement applies to you. I/We relinquish my/our claims and/or sites not listed below.

The mining claims and sites for which the above waiver from payment of the maintenance fees is made are:

CLAIM NAME	BLM RECORDATION SERIAL NUMBER
1. Stons Hidde Hole	AMC # 356822
2.	
3.	
4.	
5.	
<u>δ.</u>	H C DOG
7.	AUG - ANG -
8. ,	AUCONA ARE ARIA
9.	
10.	

All owner(s) of the above mining claims and sites are filing for this waiver.

1/We understand and acknowledge that pursuant to 43 U.S.C. 1212 and 18 U.S.C. 1001, the filing of a false, fictitious, or fraudulent document with the Bureau of Land Management may result in a fine of up to \$10,000, a prison term not to exceed five years, or both.

J.F. Burke	X		
(Owner's Name - Please Print)	(Ow	ner's Signature)	
P.O. 97 (Street or P.O. Box)	<u>Chino Valley</u> (City)	<u>AZ</u> , (Ştate)	<u>86323</u> (Zip Code)
B. Albright (Owner's Name - Please Print)	B. Alter	her's Signature)	
D 97 (Street or P.O. Box)	Chino Valley (Civy)	(Suite)	<u>86323</u> (Zip Code)
(Owner's Name - Please Print)		CIAL SEAL Deps State of Arizona Pal COUNTY	Notory
(Street or P.O. Box)	(City) Ay comme	xpires Aug. 17, 2005 (Sinic)	(Zip Code)
(Owner's Name - Please Print)	(Own	er's Signature)	COMPLETER
(Street or P.O. Box)	(City)	(States / 1/	VOINT OTAT

		•			
•	',ı		,	ŀ	

(Owner's Name - Please Print)	. (Owner's Signature)
(Street or P.O. Box)	(City) (State) (Zip Code)
(Owner's Name - Please Print)	(Owner's Signature)
(Street or P.O. Box)	(City) (State) (Zip Code)
(Owner's Name - Please Print)	(Owner's Signature)
(Sirret or P.O. Box)	(City) (State) (Zip Code)
(Owner's Name - Please Print)	(Owner's Signature)
(Street or P.O. Box)	(City) (State) (Zip Code)
	UCTIONS (City) (State) (Zip Code)
The Privacy Act of 1974 and the regulation in 43 CFR 2.48(d) provide that you be furnished the following information in connection with the information required by this certification of exemption from rental fees form. AUTHORITY: 30 U.S.C. 28-28k; 43 U.S.C. 1201, 1740, and 1744; 43 CFR 3833 and 3850. PRINCIPLE PURPOSE: This information is to be used to verify that the owner(s) of a mining claim has complied with the Act of August 10, 1993 (107 Stat. 312), and is entitled to perform assessment work in lieu of paying the maintenance fee for the mining claims listed on this form.	<ul> <li>8. All owners and their addresses must be listed.</li> <li>9. This waiver form must be signed by all of the owners or their designated agent. If an agent is designated, a statement appointing the agent, signed by all of the owners, must be submitted with this certification, if a designation of agent is not currently on file with the BLM State office where your claims and sites are recorded.</li> <li>10. Mining claims and sites held by a husband and wife, either jointly on individually, or their children under the age of discretion, shall be counted towards the 10 claim limit. Mining claims and sites held in co-ownership, or by an association of locators, by a partnership, or by a corporation shall be counted towards the 10 claim limit for claimants that have an interest in these entities.</li> <li>11. Failure to pay the maintenance fee or meet the requirements for waiver from payment of the maintenance fee by any August 31st deadline for the following assessment year shall cause the mining claims and sites to be declared null and void.</li> <li>IOURS STATEMENT</li> <li>The Paperwork Reduction Act of 1980 (44 U.S.C. 3501, et seq.) requires us to tell you that:</li> <li>This information is being collected to allow the BLM to determine if you qualify for a waiver from the payment of \$100 per mining claim maintenance fee established by the Act of August 10, 1993 (107 Stat. 312) and the implementing regulations at 43 CFR 3833 and 3850. A response to this request is required in accordance with the statute (107 Stat. 312) to retain your benefit.</li> <li>Public reporting burden for this form is festimated to average 8 minutes per response, including time to review instructions, gathering and maintaining data, and completing and reviewing the form. Direct comments regarding this burden</li> </ul>
ROUTINE USE: (1) Adjudication of the claimant(s) certification of waiver from paying the maintenance fee otherwise required by the Act of August 10, 1993 (107 Stat. 312). (2) Disclosure may be made to appropriate Federal agencies when location is made within the agency's geographic area of responsibility. (3) Information from the record and/or the record will be transferred to the appropriate Federal, State, or local agency, or a member of the public in response to a specific request for pertinent information. (4) Information may also be provided to the Department of Justice or in a proceeding before a court or adjudicative body; or to Federal, State, local or foreign agencies when needed for enforcement of civil or criminal codes or applicable regulations concerning title rights upon the public land. EFFECT OF NOT PROVIDING INFORMATION: Disclosure of this information is required by the Act of August 10, 1993 (107 Stat. 312) and 43 CFR 3833 for those ower(s) wishing to take the small miners waiver allowed under 43 CFR 3833 and 3850. Failure to supply the information required in this form to support the owner(s) certification of waiver from payment of the otherwise required maintenance fees will result in the waiver being disallowed and the mining claims declared null and void by the Bureau of Land Management (BLM).	estimate, or any other aspect of this form, to the Department of the Interior, Bureau of Land Management, Information Collection Clearance Officer (DW-101) Denver Federal Center, Building 40, P.O. Box 25047, Denver, CO 80225-0047 and the Office of Management and Budget, Paperwork Reduction Project (1004-0114). Washington, D.C. 20503. BLM would like you to know that you do not have to respond to this, or any other, Federal agency-sponsored information collection unless it displays a currently valid OMB control number. FOR OFFICIAL USE ONLY

•

## DEPA ENT OF THE INTERIOR BUREAU OF LAND MANAGEMENT

## MAINTENANCE FEE PAYMENT WAIVER CERTIFICATION

This small miner waiver is filed to hold the claims/sites listed below for the assessment year beginning at noon on the first September 1 following the official filing of this form with BLM.

RM APPROVED

OMB NO. 1004-0114 pires September 30, 1999

The undersigned owner(s) of the mining claims/sites listed below hereby certify under penalty of 18 U.S.C. 1001 and 43 U.S.C. 1212 that:

1/We control, or will control, ten or fewer mining claims/sites located and maintained on Federal land in the United States of America on the August 31 that is one day before the beginning of the assessment year indicated in line one above.

L/We have/will performed/perform assessment work upon the claims listed below for the current assessment year as of the August 31 indicated in line three above. This work meets the requirements of the General Mining Law of 1872, as amended; the Act of August 10, 1993; and the regulations at 43 CFR 3833 and 3850. Such work will be described on our affidavit of labor. Listing a site on this form constitutes a filing of a Notice of Intention to Hold for that site. I enclose a \$5.00 per site service charge (recording fee) for each site listed.

## Please check this box if the following statement applies to you.

ITWe relinguish my/our claims and/or sites not listed below.

The mining claims and sites for which the above waiver from payment of the maintenance fees is made are:

AMC	# 356823	A 5003 A	
	Here and the second sec		
	00		
	00		
	00		A
	00		
•	00		> >
		1	********
	×m2	G	
	ART		NAN
	NON	A IQ	- AB-
0	. >		
(Owne	er's Signature)		
ev	Az.	۶	36323
	(State)	``	(Zip Code)
5 m	nella	,	
(Owner's Signature)			
	Az.	8	36323
у	(State)		(Zip Code)
y	(3000)		
••••••		m	ath
i Ariz	ong Upli		
i Ariz Owner	Cong Upli		
A ARIZ (Owner OFFIC YOLI Natery Publi	CONC LOLI CIAL SEAL MANETH State of Street	NO+	
ALIZ (Owner OFFIC YOLI Notaty Publ YAVA My Comm. E	SNG (bli cs.Signature) CIAL SEAL MANETH MANETH Inc. State (Scince) ²	NO+	ony
	OFFI OFFI YOLI Nataty Pub	OFFICIAL SEAL OFFICIAL SEAL YOLL MANETH Natery Public - State of State?	OFFICIAL SEAL YOLI MANETH

(Owner's Name - Please Print)	(Owner's Signature)	
(Street or P.O. Box)	(City) (State) (Zip Code)	
(Owner's Name - Please Print)	(Owner's Signature)	
(Street or P.O. Box)	(City) (State) (Zip Code)	
(Owner's Name - Please Print)	(Owner's Signature)	
(Street or P.O. Box)	(City) (State) (Zip Code)	
(Owner's Name - Please Print)	(Owner's Signature)	
(Street or P.O. Box)	(City) (State) (Zip Code)	
<ol> <li>This certification of waiver from payment of maintenance fees is made under the regulations at 43 CFR 3833 and 3850.</li> <li>This waiver must be filed in advance of the assessment year for which a waiver is sought, but in no event be filed later than the August 31st preceding the assessment year for which the waiver is sought.</li> <li>You must still record your affidavit of assessment work for claims listed and/or Notices of Intention to Hold for any sites listed with the BLM by each December 30th, and the local recording office under State law, as in the past.</li> <li>A \$5.00 service charge (recording fee) is required for all sites listed, otherwise a separate notice of intent to hold must be filed by December 30.</li> <li>This waiver must be filed in the BLM State Office where the mining claims are recorded.</li> <li>If the claims and sites are located in more than one State, a separate waiver form must be filed in each State in which they are held. The total number of claims and sites listed on separate waiver forms cannot exceed ten.</li> <li>All claim names and Bureau of Land Management (BLM) serial numbers must be listed for all mining claims and sites for which a waiver is sought.</li> <li>The Privacy Act of 1974 and the regulation in 43 CFR 2.48(d) provide that you be</li> </ol>	<ol> <li>All owners and their addresses must be listed.</li> <li>This waiver form must be signed by all of the owners or their designated agent. If an agent is designated, a statement appointing the agent, signed by all of the owners, must be submitted with this certification, if a designation of agent is not currently on file with the BLM State office where your claims and sites are recorded.</li> <li>Mining claims and sites held by a husband and wife, either jointly or individually, or their children under the age of discretion, shall be counted towards the 10 claim limit. Mining claims and sites held in co-ownership, or by an association of locators, by a partnership, or by a corporation shall be counted towards the 10 claim limit for claimants that have an interest in these entities.</li> <li>Failure to pay the maintenance fee or meet the requirements for waiver from payment of the maintenance fee by any August 31st deadline for the following assessment year shall cause the mining claims and sites to be declared null and void.</li> <li>HOURS STATEMENT</li> </ol>	
furnished the following information in connection with the information required by this certification of exemption from rental fees form. AUTHORITY: 30 U.S.C. 28-28k; 43 U.S.C. 1201, 1740, and 1744; 43 CFR 3833 and 3850. PRINCIPLE PURPOSE: This information is to be used to verify that the owner(s) of a mining claim has complied with the Act of August 10, 1993 (107 Stat. 312), and is entitled to perform assessment work in lieu of paying the maintenance fee for the mining claims listed on this form. ROUTINE USE: (1) Adjudication of the claimant(s) certification of waiver from paying the maintenance fee otherwise required by the Act of August 10, 1993 (107 Stat. 312). (2) Disclosure may be made to appropriate Federal agencies when location is made within the agency's geographic area of responsibility. (3) Information from the record and/or the record will be transferred to the appropriate Federal, State, or local agency, or a member of the public in response to a specific request for pertinent information. (4) Information may also be provided to the Department of Justice or in a proceeding before a court or adjudicative body; or to Federal, State, local or foreign agencies when needed for enforcement of civil or criminal codes or applicable regulations concerning title rights upon the public land. EFFECT OF NOT PROVIDING INFORMATION: Disclosure of this information is required by the Act of August 10, 1993 (107 Stat. 312) and 43 CFR 3833 for those ower(s) wishing to take the small miners waiver allowed under 43 CFR 3833 and 3850. Failure to supply the information required in this form to support the owner(s) certification of waiver from payment of the otherwise required maintenance fees will result in the waiver being disallowed and the mining claims declared null and void by the Burcau of Land Management (BLM).	The Paperwork Reduction Act of 1980 (44 U.S.C. 3501, et seq.) requires us to tell you that: This information is being collected to allow the BLM to determine if you qualify for a waiver from the payment of \$100 per mining claim maintenance fee established by the Act of August 10, 1993 (107 Stat. 312) and the implementing regulations at 43 CFR 3833 and 3850. A response to this request is required in accordance with the statute (107 Stat. 312) to retain your benefit. Public reporting burden for this form is' estimated to average 8 minutes per response, including time to review instructions, gathering and maintaining data, and completing and reviewing the form. Direct comments regarding this burden estimate, or any other aspect of this form, to the Department of the Interior. Bureau of Land Management, Information Collection Clearance Officer (DW-101) Denver Federal Center, Building 40, P.O. Box 25047, Denver, CO 80225-0047 and the Office of Management and Budget, Paperwork Reduction Project (1004-0114). Washington, D.C. 20503. BLM would like you to know that you do not have to respond to this, or any other. Federal agency-sponsored information collection unless it displays a currently valid OMB control number.	

.

### DEPA ENT OF THE INTERIOR BUREAU OF LAND MANAGEMENT

## MAINTENANCE FEE PAYMENT WAIVER CERTIFICATION

FORM APPROVED OMB NO. 1004-0114 pires September 30

This small miner waiver is filed to hold the claims/sites listed below for the assessment year beginning at noon on the first September 1 following the official filing of this form with BLM.

The undersigned owner(s) of the mining claims/sites listed below hereby certify under penalty of 18 U.S.C. 1001 and 43 U.S.C. 1212 that:

1/We control, or will control, ten or fewer mining claims/sites located and maintained on Federal land in the United States of America on the August 31 that is one day before the beginning of the assessment year indicated in line one above.

LWe have/will performed/perform assessment work upon the claims listed below for the current assessment year as of the August 31 indicated in line three above. This work meets the requirements of the General Mining Law of 1872, *as amended*; the Act of August 10, 1993; and the regulations at 43 CFR 3833 and 3850. Such work will be described on our affidavit of labor. Listing a site on this form constitutes a filing of a Notice of Intention to Hold for that site. I enclose a \$5.00 per site service charge (recording fee) for each site listed.

Please check this box if the following statement applies to you.

I/We relinquish my/our claims and/or sites not listed below.

The mining claims and sites for which the above waiver from payment of the maintenance fees is made are:

CLAIM NAME BLM RECORDATION SERIAL NUM	
1. Golden Venture #1	AMC # 356824
2.	
3.	
4.	P 203 LAN
5.	HOETA AUG ME
6.	RIZ - U
7.	ARIZARIA A GEM
8.	OF OF
9.	E Service Serv
10.	

All owner(s) of the above mining claims and sites are filing for this waiver.

I/We understand and acknowledge that pursuant to 43 U.S.C. 1212 and 18 U.S.C. 1001, the filing of a false, fictitious, or fraudulent document with the Bureau of Land Management may result in a fine of up to \$10,000, a prison term not to exceed five years, or both.

J. F. Burke	1.4			
(Owner's Name - Please Print)	(Ou	(Owner's Signature)		
P.O. 97	Chino Valley	Az.	86323	
(Street or P.O. Box)	(City)	(State)	(Zip Code)	
S.A. Mueller	5A Mue	lli		
(Owner's Name - Please Print)	(Owner's Signature)			
P.O. 97 (Street or P.O. Box)	Chino Valley(City)	AZ. (State)	86323 (Zip Code)	
B.T. Timm		Zii		
(Owner's Name - Please Print)	l () (Ow	() (Owner's Signature)		
P.O. 97 (Street or P.O. Box)	Chino Valley (City)	AZ. (State)	86323 (Zip Code)	
	A A A A A A A A A A A A A A A A A A A	VAGAI AZ-		
(Owner's Name - Please Print)	YAVAPALCOUNTY (OWI	tor's Signature)	TIIGARAA	
(Street or P.O. Box)	(City)	-N - Kark	2 (Zip Code)	

(Owner's Name - Please Print)	(Owner's Signature)	
(Street or P.O. Box)	(City) (State)	(Zip Code)
(Owner's Name - Please Print)	(Owner's Signature)	
(Street or P.O. Box)	(City) (State)	(Zip Code)
(Owner's Name - Please Print)	(Owner's Signature)	
(Street or P.O. Box)	(City) (State)	(Zip Code)
(Owner's Name - Please Print)	(Owner's Signature)	•
(Street or P.O. Box)	(City) (State)	(Zip Code)
<ol> <li>This certification of waiver from payment of maintenance fees is made under the regulations at 43 CFR 3833 and 3850.</li> <li>This waiver must be filed in advance of the assessment year for which a waiver is sought, but in no event be filed later than the August 31st preceding the assessment year for which the waiver is sought.</li> <li>You must still record your affidavit of assessment work for claims limit.</li> </ol>	<ul> <li>8. All owners and their addresses must be listed.</li> <li>9. This waiver form must be signed by all of the agent. If an agent is designated, a statement appoin of the owners, must be submitted with this certif agent is not currently on file with the BLM State of cities are recorded.</li> </ul>	ting the agent, signed by al
<ul> <li>and/or Nonces of Intention to Hold for any sites listed with the BLM by each December 30th, and the local recording office under State law, as in the past.</li> <li>A S5.00 service charge (recording fee) is required for all sites listed, otherwise a separate notice of intent to hold must be filed by December 30.</li> <li>5. This waiver must be filed in the BLM State Office where the mining claims are recorded.</li> <li>6. If the claims and sites are located in more than one State, a separate waiver form must be filed in each State in which they are held. The total number of claims and sites listed on separate waiver forms cannot exceed ten.</li> <li>7. All claim names and Bureau of Land Management (BLAD cerial number)</li> </ul>	<ul> <li>sites are recorded.</li> <li>10. Mining claims and sites held by a husband an individually, or their children under the age of d towards the 10 claim limit. Mining claims and site by an association of locators, by a partnership, or counted towards the 10 claim limit for claimants the entities.</li> <li>11. Failure to pay the maintenance fee or meet the req payment of the maintenance fee by any August 31st assessment year shall cause the mining claims and s word.</li> </ul>	nd wife, either jointly o: iscretion, shall be counter is held in co-ownership, or by a corporation shall be at have an interest in these uirements for waiver from
must be listed for all filling claims and sites for which a waiver is sought.	Void. IOURS STATEMENT	ites to be declared null and
The Privacy Act of 1974 and the regulation in 43 CFR 2.48(d) provide that you be furnished the following information in connection with the information required by this certification of exemption from rental fees form. AUTHORITY: 30 U.S.C. 28-28k; 43 U.S.C. 1201, 1740, and 1744; 43 CFR 3833 and 3850. PRINCIPLE PURPOSE: This information is to be used to verify that the powner(s) of a mining claim has complied with the Act of August 10, 1993 (107 Stat. 312), and is entitled to perform assessment work in lieu of paying the maintenance fee for the mining claims listed on this form. ROUTINE USE: (1) Adjudication of the claimant(s) certification of waiver from baying the maintenance fee otherwise required by the Act of August 10, 1993 (107 Stat. 312). (2) Disclosure may be made to appropriate Federal agencies when coation is made within the agency's geographic area of responsibility. (3) nformation from the record and/or the record will be transferred to the appropriate rederal, State, or local agency, or a member of the public in response to a specific equest for pertinent information. (4) Information may also be provided to the Department of Justice or in a proceeding before a court or adjudicative body; or to rederal, State, local or foreign agencies when needed for enforcement of civil or riminal codes or applicable regulations concerning title rights upon the public and. <b>EFFECT OF NOT PROVIDING INFORMATION:</b> Disclosure of this formation is required by the Act of August 10, 1993 (107 Stat. 312) and 43 CFR 833 for those ower(s) wishing to take the small miners waiver allowed under 43 FR 3833 and 3850. <b>EFFECT OF NOT PROVIDING INFORMATION:</b> Disclosure of this formation is cequired by the Act of August 10, 1993 (107 Stat. 312) and 43 CFR 833 for those ower(s) certification of waiver from payment of the otherwise quired maintenance fees will result in the waiver being disallowed and the ining claims declared null and void by the Bureau of Land Management (BLM).	The Paperwork Reduction Act of 1980 (44 U.S.C. 3501, you that: This information is being collected to allow the BLM to for a waiver from the payment of \$100 per mining established by the Act of August 10, 1993 (107 Stat. 3 regulations at 43 CFR 3833 and 3850. A response to accordance with the statute (107 Stat. 312) to retain your 1 Public reporting burden for this form is estimated to response, including time to review instructions, gathering completing and reviewing the form. Direct commen estimate, or any other aspect of this form, to the Departme of Land Management, Information Collection Clearance ( Federal Center, Building 40, P.O. Box 25047, Denver, O Office of Management and Budget, Paperwork Reduct Washington, D.C. 20503. BLM would like you to know that you do not have to resj Federal agency-sponsored information collection unless it OMB control number. FOR OFFICIAL USE ONLY	o determine if you qualify g claim maintenance fee 12) and the implementing this request is required in benefit. • average 8 minutes per and maintaining data, and ts regarding this burden and to the Interior. Bureau Officer (DW-101) Denver CO 80225-0047 and the ion Project (1004-0114). • pond to this, or any other. displays a currently valid

n stra e intre Z

#### DEPART T OF THE INTERIOR BUREAU OF LAND MANAGEMENT

MAINTENANCE FEE PAYMENT WAIVER CERTIFICATION

This small miner waiver is filed to hold the claims/sites listed below for the assessment year beginning at noon on the first September 1 following the official filing of this form with BLM.

ORM APPROVED

OMB NO. 1004-0114 bires, September 30, 1999

The undersigned owner(s) of the mining claims/sites listed below hereby certify under penalty of 18 U.S.C. 1001 and 43 U.S.C. 1212 that:

L/We control, or will control, ten or fewer mining claims/sites located and maintained on Federal land in the United States of America on the August 31 that is one day before the beginning of the assessment year indicated in line one above.

UWe have/will performed/perform assessment work upon the claims listed below for the current assessment year as of the August 31 indicated in line three above. This work meets the requirements of the General Mining Law of 1872, as amended; the Act of August 10, 1993; and the regulations at 43 CFR 3833 and 3850. Such work will be described on our affidavit of labor. Listing a site on this form constitutes a filing of a Notice of Intention to Hold for that site. I enclose a \$5.00 per site service charge (recording fee) for each site listed.

#### Please check this box if the following statement applies to you.

I/We relinquish my/our claims and/or sites not listed below.

The mining claims and sites for which the above waiver from payment of the maintenance fees is made are:

	CLAIM NAME	BLM RECORDATION SERIAL NUMBER
1.	Crazy 8 # 1-2-3-4	AMC # 356825
2.		
3.		
4.	•	
5.		AUG MY BUR
6.		X. A
7.		RIZON DEMEN
8.		
9.		
10.		

All owner(s) of the above mining claims and sites are filing for this waiver.

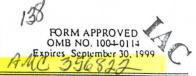
I/We understand and acknowledge that pursuant to 43 U.S.C. 1212 and 18 U.S.C. 1001, the filing of a false, fictitious, or fraudulent document with the Bureau of Land Management may result in a fine of up to \$10,000, a prison term not to exceed five years, or both.

Bob Heck	1) thank
(Owner's Name - Please Print)	(Owner's Signature)
P.O. Box 97	_ Ching Valles Us 86323
(Street or P.O. Box)	(City) (State) (Zip Code)
S.A. MAELLER	SA Muchu II & E.L.
(Owner's Name - Please Print)	(Owner's Signature) U Street of Rep
P.O. Box 97	A NA STAR
(Street or P.O. Box)	(City) $(S_{\text{Lie}}) \ge \frac{1}{2} \frac{1}{2$
B.T. Timm	Brown - 7.7.
(Owner's Name - Please Print)	(Owner's Signature)
P.O. Box 97	A MARINE S
(Street or P.O. Box)	(City) (State) (Zip Code)
J.F. Burke	
(Owner's Name - Please Print)	(Owner's Signature)
P.O. Box 97	Auns aller A 2 66323
(Street or P.O. Box)	(City) (State)/ (Citp Code)
	11103 Mt

(Owner's Name - Please Print)	
	(Owner's Signature)
(Street or P.O. Box)	(City) (State) (7:-0
	(City) (State) (Zip Cod
(Owner's Name - Please Print)	
	(Owner's Signature)
(Street or P.O. Box)	(City) (State) (Zip Code
	(State) (Zip Code
(Owner's Name - Please Print)	(Owner's Signature)
	(Owner's Signature)
(Street or P.O. Box)	(City) (State) (Zip Code
	(State) (Zip Code
(Owner's Name - Please Print)	
	(Owner's Signature)
(Street or P.O. Box)	(City) (State) (Zip Code
<ol> <li>This certification of waiver from payment of maintenance fees is made under the regulations at 43 CFR 3833 and 3850.</li> </ol>	(Elpeode)
<ol> <li>This waiver must be filed in advance or the assessment year for which a waiver is sought, but in no event to filed later than the August 31st preceding the assessment year for which the waiver is sought.</li> <li>You must still record your affidavit of assessment work for claims listed and/or Notices of Intention to Hold for any sites listed with the BLM by each December 30th, and the local recording office under State law, as in the past.</li> <li>A S5.00 service charge (recording fee) is required for all sites listed, otherwise a separate notice of intent to hold must be filed by December 30.</li> <li>This waiver must be filed in the BLM State Office where the mining claims are recorded.</li> <li>If the claims and sites are located in more than one State, a separate waiver form must be filed in each State in which they are held. The total number of claims and sites listed on separate waiver forms cannot exceed ten.</li> <li>All claim names and Bureau of Land Management (BLM) serial numbers must be listed for all mining claims and sites for which a waiver is sought.</li> <li>MOTICE/BURDEN</li> <li>The Privacy Act of 1974 and the regulation in 43 CFR 2.48(d) provide that you be by this certification of exemption from rental fees form.</li> <li>AUTHORITY: 30 U.S.C. 28-28k; 43 U.S.C. 1201, 1740, and 1744; 43 CFR PWINCIPLE PURPOSE: This information is to be used to verify that the Stat. 312), and is entitled to perform assessment work in lieu of paying the maintenance fee otherwise required by the Act of August 10, 1993 (107 and intenance fee otherwise required by the Act of August 10, 1993 (107 and intenance fee otherwise required by the Act of August 10, 1993 (107 and intenance fee otherwise required by the Act of August 10, 1993 (107 and intenance fee otherwise required by the Act of August 10, 1993 (107 and intenance fee otherwise required by the Act of August 10, 1993 (107 and intenance fee otherwise required by the Act of August 10, 1993 (107 and intenance fee oth</li></ol>	<ul> <li>9. This waiver form must be signed by all of the owners or their designal agent. If an agent is designated, a statement appointing the agent, signed by of the owners, must be submitted with this certification, if a designation agent is not currently on file with the BLM State office where your claims a sites are recorded.</li> <li>10. Mining claims and sites held by a husband and wife, either jointly individually, or their children under the age of discretion, shall be count towards the 10 claim limit. Mining claims and sites held in co-ownership, by an association of locators, by a partnership, or by a corporation shall counted towards the 10 claim limit for claimants that have an interest in the entities.</li> <li>11. Failure to pay the maintenance fee or meet the requirements for waiver from payment of the maintenance fee by any August 31st deadline for the followin assessment year shall cause the mining claims and sites to be declared null ar word.</li> <li>HOURS STATEMENT</li> <li>The Paperwork Reduction Act of 1980 (44 U.S.C. 3501, et seq.) requires us to the for a waiver from the payment of \$100 per mining claim maintenance for regulations at 43 CFR 3833 and 3850. A response to this request is required in accordance with the statute (107 Stat. 312) to retain your benefit.</li> <li>Public reporting burden for this form is estimated to average 8 minutes per completing and review instructions, gathering and maintaining data, and store of Londow Completing and review instructions gathering and maintaining data, and estimate, or any other aspect of this form, to the Department of the Interior. Bureau effective and the statute (Information Collection Clearproce Office Completing and reviewing the form, to the Department of the Interior. Bureau effection are pay of the spect of Contex of Clearproce Office Contex of Clearproce Office Clearproce Office Contex of Clearproce Office Clearproce Office</li></ul>
cation is made within the agency's geographic area of responsibility. (3) formation from the record and/or the record will be transferred to the appropriate deral. State, or local agency, or a member of the public in response to a specific quest for pertinent information. (4) Information may also be provided to the deral. State, local or foreign agencies when needed for enforcement of civil or minal codes or applicable regulations concerning title rights upon the public FECT OF NOT PROVIDING INFORMATION: Disclosure of this of these ower(s) wishing to take the small miners waiver allowed under 43 port the owner(s) certification of waiver from payment of the otherwise ing claims declared null and void by the Bureau of Land Management (BLM).	<ul> <li>Federal Center, Building 40, P.O. Box 25047, Denver, CO 80225-0047 and the Officer (DW-101) Denver Office of Management and Budget, Paperwork Reduction Project (1004-0114).</li> <li>BLM would like you to know that you do not have to respond to this, or any other. Federal agency-sponsored information collection unless it displays a currently valid</li> <li>FOR OFFICIAL USE ONLY</li> </ul>

(September 1996)

#### DEPART T OF THE INTERIOR BUREAU OF LAND MANAGEMENT



MAINTENANCE FEE PAYMENT WAIVER CERTIFICATION

This small miner waiver is filed to hold the claims/sites listed below for the assessment year beginning at noon on the first September 1 following the official filing of this form with BLM.

The undersigned owner(s) of the mining claims/sites listed below hereby certify under penalty of 18 U.S.C. 1001 and 43 U.S.C. 1212 that:

1/We control, or will control, ten or fewer mining claims/sites located and maintained on Federal land in the United States of America on the August 31 that is one day before the beginning of the assessment year indicated in line one above.

LWe have/will performed/perform assessment work upon the claims listed below for the current assessment year as of the August 31 indicated in line three above. This work meets the requirements of the General Mining Law of 1872, as amended; the Act of August 10, 1993; and the regulations at 43 CFR 3833 and 3850. Such work will be described on our affidavit of labor. Listing a site on this form constitutes a filing of a Notice of Intention to Hold for that site. I enclose a \$5.00 per site service charge (recording fee) for each site listed.

Please check this box if the following statement applies to you. I/We relinquish my/our claims and/or sites not listed below.

The mining claims and sites for which the above waiver from payment of the maintenance fees is made are:

CLAIM NAME BLM RECORDATION SERIAL NUMBER 1. The Twins AMC# 356826 2 3. 4. 0 2003 T AUG Π 5. ZD Т 6. C F 100  $\triangleright$ 7. NO ... 0 0 1 22 8. 9. 10

All owner(s) of the above mining claims and sites are filing for this waiver.

I/We understand and acknowledge that pursuant to 43 U.S.C. 1212 and 18 U.S.C. 1001, the filing of a false, fictitious, or fraudulent document with the Bureau of Land Management may result in a fine of up to \$10,000, a prison term not to exceed five years, or both.

J.F. Burke	- A A		
(Owner's Name - Please Print)	(Own	ner's Signature)	
P.O. 97	Chino Valley	Az.	86323
(Street or P.O. Box)	(City)	(State)	(Zip Code)
Bryan Timm	BJ	7.	
809 Eagle Cr.	(Own	er's Signature)	
(Street or P.O. Box)	Prescott	AZ	86305
(Street or P.O. Box)	(City)	(State)	(Zip Code)
	0-1-30-03	YAVAPAI A	FIZONA
	OFFICIAL SEAL	Spi manet	the NOTOUP
(Owner's Name - Please Print)	YOLI MAN (OWI		
	Notary Public - State of Arizo VAVAPAL COUNTY	na	
(Street or P.O. Box)	(City)	(State)	(Zip Code)
(Owner's Name - Please Print)		Aurorn II	
(o mer o nume - mease mint)	(Owne	er's Signature)	I VUIII UTLI
		8/11/03	MH
(Street or P.O. Box)	(City)	(State)	(Zip Code)

(Owner's Name - Please Print)			
	(Ov	vner's Signature)	
(Street or P.O. Box)	(City)	(State)	(Zip Co
(Owner's Name - Please Print)			
(Sircet or P.O. Box)		ner's Signature)	
	(City)	(State)	(Zip Cod
(Owner's Name - Please Print)	(Ow	ner's Signature)	······
(Street or P.O. Box)			
	(City)	(State)	(Zip Cod
(Owner's Name - Please Print)			•
	(Own	er's Signature)	
(Street or P.O. Box)	(City)	(State)	(Zip Code
This certification of waiver from payment of maintenance fees is made under the regulations at 43 CFR 3833 and 3850.	RUCTIONS		
the assessment year for which the waiver is sought. You must still record your affidavit of assessment work for claims listed and/or Notices of Intention to Hold for any sites listed with the BLM by each December 30th, and the local recording office under State law, as in the past. A 55.00 service charge (recording fee) is required for all sites listed, otherwise a separate notice of intent to hold must be filed by December 30. This waiver must be filed in the BLM State Office where the mining claims are recorded. If the claims and sites are located in more than one State, a separate waiver form must be filed in each State in which they are held. The total number of claims and sites listed on separate waiver forms cannot exceed ten. All claim names and Bureau of Land Management (BLM) serial numbers must be listed for all mining claims and sites for which a waiver is sought. NOTICE/BURDEN Privacy Act of 1974 and the regulation in 43 CFR 2.48(d) provide that you be ished the following information in connection with the information required his certification of exemption from rental fees form. THORITY: 30 U.S.C. 28-28k; 43 U.S.C. 1201, 1740, and 1744; 43 CFR	agent. If an agent is designated, i         of the owners, must be submitt         agent is not currently on file with         sites are recorded.         10. Mining claims and sites held         individually, or their children un         towards the 10 claim limit. Mini         by an association of locators, by         counted towards the 10 claim limit         entities.         11. Failure to pay the maintenance fee         payment of the maintenance fee b         assessment year shall cause the mi         void.         HOURS STATEMENT         The Paperwork Reduction Act of 1980         you that:         This information is being collected to for a waiver from the payment of         regulations at 43 CFR 3833 and 3850.	the BLM State office w by a husband and winder the age of discreting a claims and sites held a partnership, or by a it for claimants that hav e or meet the requirement y any August 31st deaddin ning claims and sites to (44 U.S.C. 3501, et seq.	fe, either joindy on, shall be court in co-ownership corporation shall e an interest in the nts for waiver for ne for the following be declared null a

4.1 .-2

(September 1996)

#### INT OF THE INTERIOR DEPAR BUREAU OF LAND MANAGEMENT

MAINTENANCE FEE PAYMENT WAIVER CERTIFICATION

This small miner waiver is filed to hold the claims/sites listed below for the assessment year beginning at noon on the first September 1 following the

FORM APPROVED OMB NO. 100+0114

Expires September 30, 1999

n MA

The undersigned owner(s) of the mining claims/sites listed below hereby certify under penalty of 18 U.S.C. 1001 and 43 U.S.C. 1212 that:

1/We control, or will control, ten or fewer mining claims/sites located and maintained on Federal land in the United States of America on the August 31 that is one day before the beginning of the assessment year indicated in line one above.

L/We have/will performed/perform assessment work upon the claims listed below for the current assessment year as of the August 31 indicated in line three above. This work meets the requirements of the General Mining Law of 1872, as amended; the Act of August 10, 1993; and the regulations at 43 CFR 3833 and 3850. Such work will be described on our affidavit of labor. Listing a site on this form constitutes a filing of a Notice of Intention to Hold for that site. I enclose a \$5.00 per site service charge (recording fee) for each site listed. 

Please check this box if the following statement applies to you. I/We relinguish my/our claims and/or sites not listed below.

The mining claims and sites for which the above waiver from payment of the maintenance fees is made are:

CLAIM NAME	BLM RECORDATION SERIAL NUMBER			
1. Lucky Kathy ·	XMC # 3.56827			
2.	AMC 356827			
3.				
4.				
5.				
6.	PHOEN ALL			
7.	ARE ARE			
8.	AREL ANGE			
9.	RIZONA GENENIT			
10.				

All owner(s) of the above mining claims and sites are filing for this waiver.

I/We understand and acknowledge that pursuant to 43 U.S.C. 1212 and 18 U.S.C. 1001, the filing of a false, fictitious, or fraudulent document with the Bureau of Land Management may result in a fine of up to \$10,000, a prison term not to exceed five years, or both.

J.F. Burke		1	
(Owner's Name - Please Print)	(Ou	/ner's Signature)	
P.O. 97 (Street or P.O. Box)	Chino Valley	Az.	86323 (Zip Code)
Bryan Timm (Owner's Name - Please Print)	Brya-1	7. Tim	
O O O O O O O O O O O O O O O O O O O	(Ow	ner's Signature)	
<u>809 Eagle Cr.</u> (Street or P.O. Box)		AZ. (State)	86305
(Owner's Name - Please Print)	OFFICIAL SEA	-03 TAVARAI How Maneth Ter's Signature)	
(Street or P.O. Box)	(City)	(State)	(Zip Code)
(Owner's Name - Please Print)		er's-Signature)ED	IN COMPLITI
(Street or P.O. Box)	(City)	(State)	Zip Code

(Owner's Name - Please Print)	(Owner's Signature)				
(Street or P.O. Box)	(City) (State) (Zip Code)				
(Owner's Name - Please Print)	(Owner's Signature)				
(Street or P.O. Box)	(City) (State) (Zip Code)				
(Owner's Name - Please Print)	(Owner's Signature)				
(Street or P.O. Box)	(City) (State) (Zip Code)				
(Owner's Name - Please Print)	(Owner's Signature)				
(Street or P.O. Box)	(City) (State) (Zip Code)				
The second s					
<ol> <li>This certification of waiver from payment of maintenance fees is made under the regulations at 43 CFR 3833 and 3850.</li> </ol>	8. All owners and their addresses must be listed.				
The Privacy Act of 1974 and the regulation in 43 CFR 2.48(d) provide that you be furnished the following information in connection with the information required by this certification of exemption from rental fees form. <b>AUTHORITY:</b> 30 U.S.C. 28-28k; 43 U.S.C. 1201, 1740, and 1744; 43 CFR 3833 and 3850. <b>PRINCIPLE PURPOSE:</b> This information is to be used to verify that the owner(s) of a mining claim has complied with the Act of August 10, 1993 (107 Stat. 312), and is entitled to perform ascentee to the stat.	<ul> <li>9. This waiver form must be signed by all of the owners or their designated agent. If an agent is designated, a statement appointing the agent, signed by a of the owners, must be submitted with this certification, if a designation of agent is not currently on file with the BLM State office where your claims ar sites are recorded.</li> <li>10. Mining claims and sites held by a husband and wife, either jointly of individually, or their children under the age of discretion, shall be counted towards the 10 claim limit. Mining claims and sites held in co-ownership, or by an association of locators, by a partnership, or by a corporation shall be counted towards the 10 claim limit for claimants that have an interest in these entities.</li> <li>11. Failure to pay the maintenance fee or meet the requirements for waiver from payment of the maintenance fee by any August 31st deadline for the followin assessment year shall cause the mining claims and sites to be declared null an void.</li> <li>HOURS STATEMENT</li> <li>The Paperwork Reduction Act of 1980 (44 U.S.C. 3501, et seq.) requires us to tell you that:</li> <li>This information is being collected to allow the BLM to determine if you qualify for a waiver from the payment of \$100 per mining claim maintenance fee stabilished by the Act of August 10, 1993 (107 Stat. 312) and the implementing regulations at 43 CFR 3833 and 3850. A response to this request is required in accordance with the statute (107 Stat. 312) to retain your benefit.</li> <li>Public reporting burden for this form is estimated to average 8 minutes per response, including time to review instructions, gathering and maintaining data, and computing the Act of rules the form is statute to average 8 minutes per response, including time to review instructions, gathering and maintaining data, and computing the Act of this form is statute to average 8 minutes per response.</li> </ul>				
maintenance fee for the mining claims listed on this form. ROUTINE USE: (1) Adjudication of the claimant(s) certification of waiver from paying the maintenance fee otherwise required by the Act of August 10, 1993 (107 Stat. 312). (2) Disclosure may be made to appropriate Federal agencies when location is made within the agency's geographic area of responsibility. (3) Information from the record and/or the record will be transferred to the appropriate Federal, State, or local agency, or a member of the public in response to a specific request for pertinent information. (4) Information may also be provided to the Department of Justice or in a proceeding before a court or adjudicative body; or to Federal, State, local or foreign agencies when needed for enforcement of civil or criminal codes or applicable regulations concerning title rights upon the public land. EFFECT OF NOT PROVIDING INFORMATION: Disclosure of this information is required by the Act of August 10, 1993 (107 Stat. 312) and 43 CFR 3833 for those ower(s) wishing to take the small miners waiver allowed under 43 CFR 3833 and 3850. Failure to supply the information required in this form to support the owner(s) certification of waiver from payment of the otherwise required maintenance fees will result in the waiver being disallowed and the mining claims declared null and void by the Bureau of Land Management (BLM).	<ul> <li>Completing and review instructions, gathering and maintaining data, and completing and reviewing the form. Direct comments regarding this burden estimate, or any other aspect of this form, to the Department of the Interior, Bureau of Land Management, Information Collection Clearance Officer (DW-101) Denver Federal Center, Building 40, P.O. Box 25047, Denver, CO 80225-0047 and the Office of Management and Budget, Paperwork Reduction Project (1004-0114), Washington, D.C. 20503.</li> <li>BLM would like you to know that you do not have to respond to this, or any other. Federal agency-sponsored information collection unless it displays a currently valid OMB control number.</li> </ul>				

. ,

4. . . 1

# **NOTICE!!**

# These documents have been scanned!

# Do not place un-scanned documents beneath this notice!

# Do not remove this notice from this file!

GPO Jacket No. 560-102 Print Order 61540 **Rise Business Services, LLC** Job=AZ15 6/6/2019

Box Number= AZ15124

# 

#### Claim Begin-End: AMC356822-AMC356827

**5 Miscellaneous** 





# NO DOCUMENTS FOUND

NO DOCUMENTS FOUND NO DOCUMENTS FOUND

# NOTICE!!

# These documents have been scanned!

Do not place un-scanned documents beneath this notice!

Do not remove this notice from this file!

GPO Jacket No. 560-102 Print Order 61540 Rise Business Services, LLC Job=AZ15 6/6/2019

Box Number= AZ15124

Claim Begin-End: AMC356822-AMC356827

**6 Location Notices-Amendments and Supporting Documents** 



AZ15124-2 AMC356821-AMC357097

# REAU OF LAND MANAGEMENT MINING CLAIMS (LIVE) Serial Register Page

RunDate/Time: 11/27/02 01:35 PM

#### 01 10-21-1976;090STAT0090;43USC1744 Case Type 384201: PLACER CLAIM Claim Name: STON'S ROOST #1 & #2 Commodity : Case Disposition: ACTIVE

Name & Address	3							Int Rel	<pre>% Interest</pre>
BURKE JAMES F		BOX 97		CHINO	VALLEY,	AZ	86323	CLAIMANT	0.000000
MUELLER SHARO	Ñ	BOX 97		CHINO	VALLEY,	ΑZ	86323	CLAIMANT	0.0000000
Mer Twp Rng	Sec	Quadrant	Distric	L/Resource			County		
14 0130N 0020	W 020	SE	PHOENIX	FIELD OFFICE			YAVAPAI		
14 0130N 0020	W 029	NE	PHOENIX	FIELD OFFICE			YAVAPAI		
Act Date	Code	Action		Action Remark	ks			Receipt Num	nber
09/02/2002	403	LOCATION DATE							
11/18/2002	395	RECORDATION NOTICE RECD		\$25.00;1				594012	
11/18/2002	484	LOCATION YEAR / MAINTENA	NCE FEE	2003				594012	
11/18/2002	501	ACCT ADV IN LEAD FILE		AMC356822;					

Line Nr Remarks

Page 1 of 1

## REALL OF LAND MANY OF THE INTERIOR REAU OF LAND MANAGEMENT **MINING CLAIMS** (LIVE) Serial Register Page

RunDate/Time: 11/27/02 01:25 PM

# 01 10-21-1976;090STAT0090;43USC1744 Case Type 384201: PLACER CLAIM Claim Name: STONS HIDDE HOLE Commodity : Case Disposition: ACTIVE

Name & Address	3						Int Rel	<pre>% Interest</pre>
ALBRIGHT BRIAN	N	BOX 97		CHINO	VALLEY,	AZ 86323	CLAIMANT	0.000000
BURKE JAMES F		BOX 97		CHINO	VALLEY,	AZ 86323	CLAIMANT	0.000000
Mer Twp Rng	Sec	Quadrant	District	/Resource		County		
14 0130N 0020	W 020	SE	PHOENIX	FIELD OFFICE		YAVAPAI		
14 0130N 0020N	W 021	SW	PHOENIX	FIELD OFFICE		YAVAPAI		
14 0130N 0020N	W 028	NW	PHOENIX	FIELD OFFICE		YAVAPAI		
14 0130N 0020	W 029	NE	PHOENIX	FIELD OFFICE		YAVAPAI		
Act Date	Code	Action		Action Remar	ks		Receipt Nu	mber
09/02/2002	403	LOCATION DATE						
11/18/2002	395	RECORDATION NOTICE RECD	)	\$25.00;1			594012	
11/18/2002	484	LOCATION YEAR / MAINTEN	ANCE FEE	2003			594012	
11/18/2002	501	ACCT ADV IN LEAD FILE		AMC356822;				

Line Nr Remarks

Page 1 of 1

Serial Number AMC356822

#### NO WARRANTY IS MADE BY BLM

# REAU OF LAND MANAGEMENT MINING CLAIMS (LIVE) Serial Register Page

RunDate/Time: 11/29/02 08:10 AM

#### 01 10-21-1976;090STAT0090;43USC1744 Case Type 384201: PLACER CLAIM Claim Name: LUCKY KATHY Commodity : Case Disposition: ACTIVE

Name & Address							Int Rel	% Interest
BURKE JAMES F		BOX 97		CHINO VA	LLEY, AZ	86323	CLAIMANT	0.000000
TIMM BRYAN		BOX 97		CHINO VA	LLEY, AZ	86323	CLAIMANT	0.0000000
Mer Twp Rng	Sec	Quadrant	Distric	r/Resource		County		
14 0122N 0020W	020	NE	PHOENIX	FIELD OFFICE		YAVAPAI		
14 0130N 0020W	032	SE	PHOENIX	FIELD OFFICE		YAVAPAI		
Act Date	Code	Action		Action Remarks			Receipt Num	ber
09/02/2002	403	LOCATION DATE						
11/18/2002	395	RECORDATION NOTICE RECD		\$25.00;1			594012	
11/18/2002	484	LOCATION YEAR / MAINTENAM	NCE FEE	2003			594012	
11/18/2002	501	ACCT ADV IN LEAD FILE		AMC356822;				

Line Nr Remarks

Page 1 of 1

**Serial Number** 

AMC356827

## REPARTMENT OF THE INTERIOR REAU OF LAND MANAGEMENT MINING CLAIMS (LIVE) Serial Register Page

RunDate/Time: 11/29/02 07:41 AM

#### 01 10-21-1976;090STAT0090;43USC1744 Case Type 384201: PLACER CLAIM Claim Name: THE TWINS Commodity : Case Disposition: ACTIVE

Name & Addres	5						Int Rel	<pre>% Interest</pre>
BURKE JAMES F		вох 97		CHINO	VALLEY, AZ	86323	CLAIMANT	0.0000000
TIMM BRYAN		BOX 97		CHINO	VALLEY, AZ	86323	CLAIMANT	0.0000000
Mer Twp Rng	Sec	_Quadrant	District	/Resource		County		
14 0122N 0020 14 0122N 0020		SW SE NW		FIELD OFFICE FIELD OFFICE		YAVAPAI YAVAPAI		
Act Date	Code	Action		Action Remark	S	<u>.</u>	Receipt Numbe	r
09/02/2002	403	LOCATION DATE						
11/18/2002	395	RECORDATION NOTICE RECD		\$25.00;1			594012	
11/18/2002	484	LOCATION YEAR / MAINTEN	ANCE FEE	2003			594012	
11/18/2002	501	ACCT ADV IN LEAD FILE		AMC356822;				

Line Nr Remarks

Page 1 of 1

### EPARTMENT OF THE INTERIOR REAU OF LAND MANAGEMENT MINING CLAIMS (LIVE) Serial Register Page

RunDate/Time: 11/29/02 07:27 AM

#### 01 10-21-1976;090STAT0090;43USC1744 Case Type 384201: PLACER CLAIM Claim Name: CRAZY 8-1-2-3-4 Commodity : Case Disposition: ACTIVE

Name & Addres	s							Int Rel	% Interest
BURKE JAMES	E	BOX 97	1	CHINO	VALLEY,	AZ 8	36323	CLAIMANT	0.0000000
HECK B		BOX 97		CHINO	VALLEY,	AZ 8	36323	CLAIMANT	0.0000000
MUELLER SHAR	лс	BOX 97		CHINO	VALLEY,	AZ 8	36323	CLAIMANT	0.0000000
TIMM BRYAN		BOX 97		CHINO	VALLEY,	AZ 8	36323	CLAIMANT	0.0000000
Mer Twp Rng	Sec	Quadrant	Distric	t/Resource			County		·
14 0130N 002	0W 032	SE	PHOENIX	FIELD OFFICE			YAVAPAI		
14 0130N 002	OW 033	SW	PHOENIX	FIELD OFFICE			YAVAPAI		
Act Date	Code	Action		Action Remar	ks			Receipt Nur	aber
09/02/2002	403	LOCATION DATE							
11/18/2002	395	RECORDATION NOTICE REC	D	\$25.00;1				594012	
11/18/2002	484	LOCATION YEAR / MAINTE	NANCE FEE	2003				594012	
11/18/2002	501	ACCT ADV IN LEAD FILE		AMC356822;					

Line Nr Remarks

Page 1 of 1

# REAU OF LAND MANAGEMENT MINING CLAIMS (LIVE) Serial Register Page

RunDate/Time: 11/29/02 07:12 AM

#### 01 10-21-1976;090STAT0090;43USC1744 Case Type 384201: PLACER CLAIM Claim Name: GOLDEN VENTURE Commodity : Case Disposition: ACTIVE

Page 1 of 1

Name & Addres	s							Int Rel	<pre>% Interest</pre>
BURKE JAMES H	ŗ	BOX 97		CHINO	VALLEY,	AZ	86323	CLAIMANT	0.000000
MUELLER SHARC	DN	BOX 97		CHINO	VALLEY,	AZ	86323	CLAIMANT	0.000000
TIMM BRYAN		BOX 97		CHINO	VALLEY,	ΑZ	86323	CLAIMANT	0.000000
Mer Twp Rng	Sec	Quadrant	District,	/Resource			County		
14 0122N 0020	W 026	SW	PHOENIX	FIELD OFFICE			YAVAPAI		
Act Date	Code	Action		Action Remark	cs			Receipt Nu	nber
09/02/2002	403	LOCATION DATE							
11/18/2002	395	RECORDATION NOTICE RECD		\$25.00;1				594012	
11/18/2002	484	LOCATION YEAR / MAINTENAM	VCE FEE	2003				594012	
				AMC356822;					

MINING CLAIM STATUS REPORT 1001554
LEAD SERIAL NO AMC
LODE       @ \$25 = \$       Location Fee          PLACER       @ \$10 = \$       Service Fee curable defect          MILL SITE       @ \$10 = \$       Claim Maintenance Fee          TUNNEL SITE       \$       TOTAL FEES          ASSOCIATION       \$       Copy Fees,         PLACER       \$       Overage □       Shortage □          \$       TOTAL RECEIVED       TOTAL RECEIVED
OVER THE-COUNTER: D MAIL: D Timely Filed: YES D NO D
LEGAL DESCRIPTION: $T _ \underline{3N}$ $R \supseteq W$ $S \supseteq \partial [], 28, 29$ $T _ R _ S _ _ _$ $T _ \underline{75N}$ $R _ S _ \underline{33}$ $T _ R _ S _ _ _$ $T _ \underline{75N}$ $R _ \underline{32, 33}$ $T _ R _ S _ _ _$ $T _ \underline{75N}$ $R _ \underline{32, 33}$ $T _ R _ S _ _ _$ $T _ \underline{75N}$ $R _ \underline{32, 33}$ $T _ R _ S _ _ _$ $T _ \underline{75N}$ $R _ \underline{32, 33}$ $T _ R _ S _ _$ $T _ R _ \underline{32, 33}$ $T _ R _ S _ _$ $T _ R _ S _$
GENERAL JURISDICTION: BLM Dor NATIONAL FOREST A Prescott
SPLIT ESTATE LAND SX D PX D SRHE D OTHER D
WILDERNESS AREA (WA):
CLAIMS SUBJECT TO PL 359:       YES □       NO □         PROPER NOTICE FILED IF LOCATING ON SRHE:       YES □       NO □         COMMENTS:
STATUS: PARTIALLY VOID D VOID D PRIVATE MINERALS D WITHDRAWN D OTHER D COMMENTS:

When recorded mail to:	
NameJ.F. Burke	
Address:PO 97	
City/ State/ Zip Code:	
_Chino Valley, Az. 86323	
·	Space above for Recorder's use
NOTICE O	F MINING CLAIM
1. TYPE OF NOTICE: X Location 2. TYPE OF CLAIM : _XPlacer_Loc 3.The name and address of the loc Name J.F. Burke , B Albright Address P.O. 97	caters is Brian Albright
Cicy/State/210 code China Valle	
4. The name of the claim is Stons Hidde 4 5. The date of location is $9-2-03$	
location monument to each end of the cla direction and _990feet in a East	60feet wide.the distance from the aim is_330feet in a West
/. The general course of the	difection.
8. The location of the claim is in Sectio Range2W,	Don 20SE29NE28NW21SW Township
	Base and Meridian,
Hassayampa	_Mining District, _YavapaiCounty
State ofArizona	s claim name was
recorded in Docket (Book)	page(s)County,
Mining D	District.
State of	County,
State of	
0. The location of the claim with	ce to a natural or permanent monument is
Approx & mile NE of Ponderosa Park_ar 330feet to the section marker 20/21/2	nd 4.5 miles S. of Property .
330feet to the section marker 20/21/2	29/28 in a West direction
ited: 9-2-02	
	H Drah
S	Land T
	Adress 11/1 D (MI-
4	him Uler, An X1393
C	ity/ state/ zip

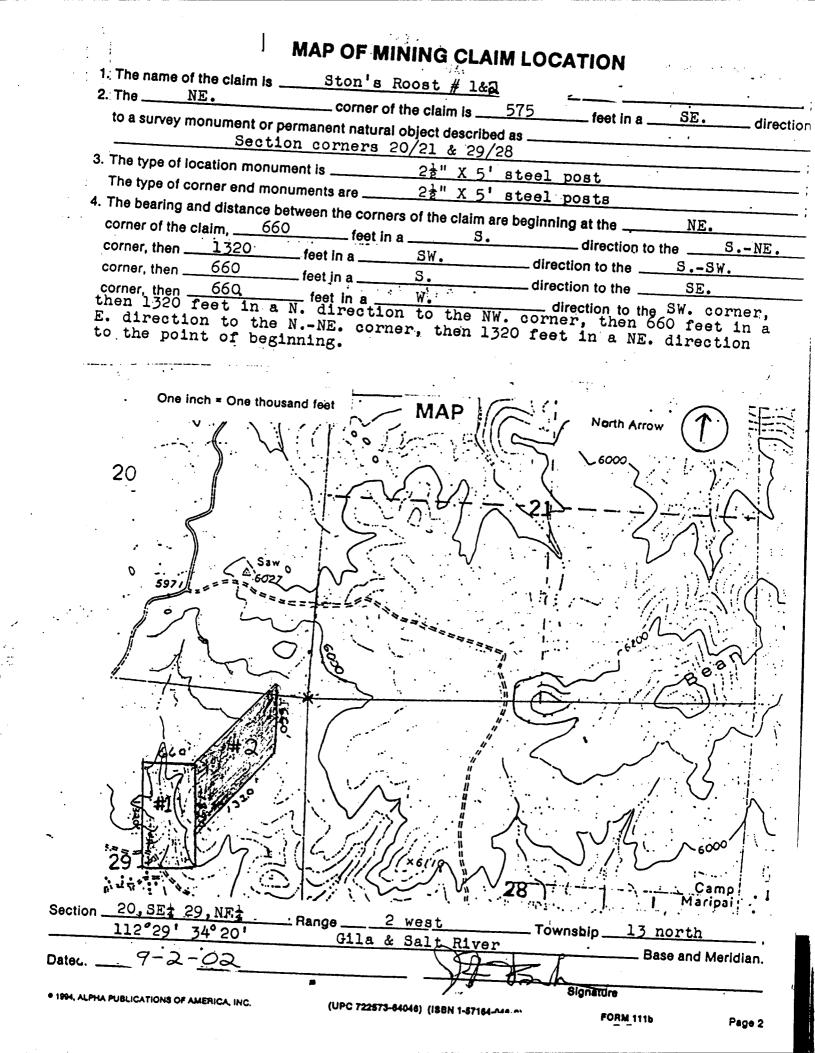
ANC 356822

:

MAP OF MINING CLAIM LOCATION

1. THE NAME OF THE CLAIM IS Ston's Hiddee Hole_ 2. The __NW____corner of the claim is___330___feet in a _East__direction to a survey monument or permanent natural object described as_ __Section corners 20/21/29/28_____R2w T13N_ 3. The type of location monument is __2½x5' steel posts_ The type of corner end monuments are 24x5' steel post 4. the bearing and distance between the corners of the claim are beginning at the_NE_ _corner of the claim,_660ft. feet in a_south____direction to the_SE_ corner, then 1320____feet in a _West____direction to the _SW_____ corner, then_660____feet ina _North____direction to the _NW____ corner, then_1320___feet in a East_____direction to the point of beginning. Staded AREA being MAP Claimed ?0 SZW NH 0 3960' Hidde Camp 28 Maripai: Section20E,29NE4,28NW4,21SW4 Range _2 West Township 13 North ____112' 29'34'20' Dated____9-2-02 Gila & Salt River _Base and Meridan, ______signature

When recorded, mail to:	
Name:J.F. Burke	÷
Address:P.0. Box 97	
City/State/Zip Code:Chino Val.	lev.
Arizona. 86323	
	Space about this line (
	Space above this line for Recorder's use
•	NOTICE OF MINING CLAIM
	•
1. TYPE OF NOTICE: Locat 2. TYPE OF CLAIM: Diace	
3. The name and address of the L	
Name:J.F. Burke	
Address: P.C	D. Box 97 S. Mueller 5. Muller
	no Valley, Arizona. 86323
4. The name of the claim is _Sto	n's Roost # 1 & 2
5. The date of the location is	9-2-02
6. The claim is1980	
location monument to each end	of the eleim to CO
direction and1930	feet in a <u>NE</u> , direction.
7. The general course of the claim i	is from theSW to theNE.
o. The location of the claim is in Se	ction 20, SE ¹ / ₂ 29, NE ¹ / ₂ , Township 13 North
Range <u> </u>	112°29' 34° 20'
Gila & Se	alt
Hassayam	Mining District Yayana 1
State of <u>Arizona</u>	
. In amending of relocating, the pre	
State of	County,
Approx 2 mile NF. of	Prence to a natural object or permanent monument is Ponderosa Park and 4.5 miles 5. of Prescott, Az.
	Az.
	corners 20/21 + 20/28
and 575 NW. of Section	corners 20/21 & 29/28.
and 575 NW. of Section	corners 20/21 & 29/28.
and 575 NW. of Section	
and 575 NW. of Section	
and 575 NW. of Section	P.O. Box 97
and 575 NW. of Section	P.O. Box 97 Address
and 575 NW. of Section	P.O. Box 97
and 575 NW. of Section ated:	<u>Signature</u> <u>P.O. Box 97</u> <u>Address</u> <u>Chino Valley. Az. 86323</u>

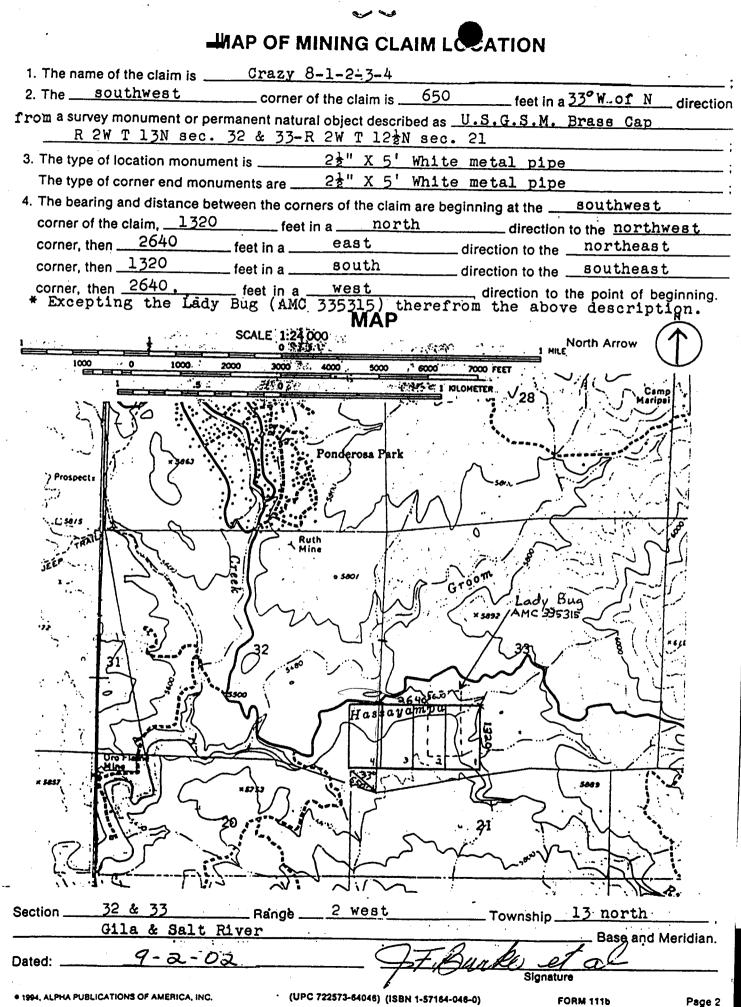


When recorded, mail to:	
Name: J.F. BURKE	
Name: 17, 100000	
Address:997	
<u> </u>	
City/State/Zip Code:	
n. Shana	
<u> </u>	
	Space above this line for Recorder's use
NOTICE O	OF MINING CLAIM
··· · · · · · · · · · · · · · · · · ·	· · - ·
1. TYPE OF NOTICE: Decation D Amenda	
2. TYPE OF CLAIM: Placer D Lode	Millsite     Tunnelsite
3. The name and address of the Locator is	The MAN
Name: OF BURKE	1smm, D. Willetter
Address:	nh na Ala
City/State/Zip Code:	ly, HZ_ 80323
4. The name of the claim is.	Thenture #1
5. The date of the location is $9-2$	- 02
6. The claim is feet long a	
location monument to each end of the claim is _	1- Cart
011-	eet, in a direction.
7. The general course of the claim is from the	North to the South
8. The location of the claim is in Section26	
Range	
- Gila + Salt Ku	Base and Meridian,
Baranama	Mining District, Janapai County,
State of Mingona.	Z /
9. If amending or relocating, the previous claim nat	ame was
recorded in Docket(Book)	
	Mining District
State of	
10. The location of the claim with reference to a gate	atural object or permanent monument is
APPROL- 450 feel 9	from the Location Notice ?
- is k	
Thornas The SW &	mention is the 79BRd and
79 RJ Euroll	
4-2-02 00 >	Def Bry Tim Sharon Muella
Dated: EZ-02	Signature
• • • •	20 47
	Philas plan Hg. Sp323
	Chunch (Marine Jacob) Solo Solo Solo Solo Solo Solo Solo Sol
9 1994, ALPHA PUBLICATIONS OF AMERICA, INC. (UPC 722573	173-64046) (ISBN 1-57164-046-0) FORM 111a Page 1
All Rights Reserved.	3-04040) (ISBN 1-3/10-040-0)

• • •

MAP OF MINING CLAIM LOCAHUN ENTURE# GOLDEN 1. The name of the claim is _____ 2. The _____() _ corner of the claim is 400'feet in a directi to a survey, monument or permanent natural object described as _ 9.RKOAO ON1 6 Ś хa 3. The type of location monument is _ The type of corner end monuments are  $5' \times 2''$ 4. The bearing and distance between the corners of the claim are beginning at the CORNER corner of the claim, Gbo _ feet in a direction to the corner, then  $_{-7320}$ J011 _ feet in a . direction to the corner, then _6600 _____feet in a direction to the 320 corner, then _/ feet in a direction to the <del>point of beginning</del>. SE Then we 27 One inch = One thousand 2 70 the po TININ North Arrow ĸ 2 MILE Ŕ MILE 640 ACRES 440' 22 660' \$ ω 8 Ø 1320 2.51 Section _ ownship Base and Meridian. 9.  $\bigcirc$ Dated: Signature

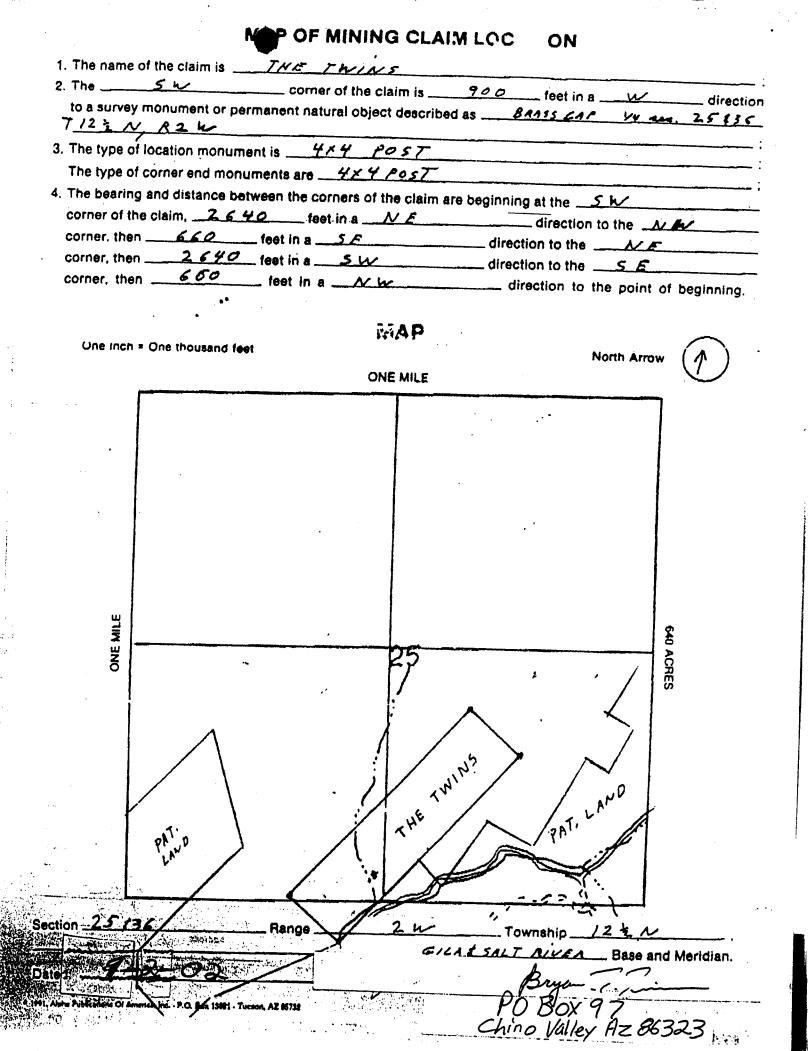
When recorded, mail to:	1	• •		
Name:James_Burke		•	•	
Address: P.O. Box 97		. •		•
City/State/Zip Code:				
Chino Valley, Az. 86323				
	1			
Notion		ove this line for F	ecorder's use	
NOTICE O	F MINING CLAI	M		
TYPE OF NOTICE: X Location Amende				· :
Placer Diodo	Millsite			
I he name and address of the Leaster t		🛛 Tunnelsit		
Name: James Burke: Bryan Timm Address: P.O. Box 97	1: 5- Mueller	<u>; B. H</u>	eck	
City/State/Zip Code: Chino Valley,	And	- 1.4 - 1. 4 - 1. 4 - 1 1. - 1 1.	200)	2
The name of the claim is <u>Crazy 8-1-2-3-</u>	<u>Arizona 86323</u>	1 mars		
The date of the location is $\mathcal{O} = \mathcal{O} = \mathcal{O}$	22			•
The claim is 2640 feet long ar location monument to each and at the state.	22		ာ	
			. The dista	nce from the
direction and2640	1320	feet in a	💭 nor	th
direction and <u>2640</u> feet The general course of the claim is from the <u>32</u> The location of the claim is in Section <u>32</u>	in a <u>east</u>		direction.	
The location of the claim is in Section 32-3	<u> </u>	. to the	east	
Range 2 west	, Tov	wnship	<u>13 nortl</u>	1
Gila & Salt River				
Hassayampa			Base an	d Meridian,
State of Arizona	winning District,	<u>Iavapa</u>	1	County
amending or relocating, the previous claim name				
recorded in Docket(Book)				
	Mining District,	age(s)		,
State of				County,
he location of the claim with reference to a natura The southwest corner is 650 fee	l object or permanont			
The southwest corner is 650 fee of U.S.G.S.M. Brass Cap R 2W T	et in a 33° weat	monument is		
of U.S.G.S.M. Brass Cap R 2W T Sec. 21, excepting the Lady Bug	13N Sec. 32 &	37 D ON	direct.	ion
Sec. 21, excepting the Lady Bug description	(335315) then	33 - R 2W	<u>T 12<del>5</del>N</u>	
		<u>from the</u>	above	
<u>9-2-02</u>	hor. II			-g
	. prychum 200	rion me	ulh 5	Shand
·	P.O. Box	Signature 97	Ţ,	
		Address		
- · •	China Hiss			
PHA PUBLICATIONS OF AMERICA, INC.	Chino Valley	City/State/Zip	323	



When reco <u>rded mail to:</u>	
Name: Dames Burke	
DAR 97	
Address	•
Chino Valley, Az. 86323	
·····	Space above this line for Recorder's use
NOTICE OF MININ	GCLAIM
	· · · ·
	fillsite 🛛 Tunnelsite
3. The name and address of the Locator is Name:	svan Timm
	ryan / min
	1- 0/202
City/State/Zip Code: Chino Valley,	, Az. 86323~
4. The name of the claim is $\frac{7\pi \epsilon}{9-8-02}$	
5. The date of the location is $9-2-02$	
6. The claim is <u>2640</u> feet long and <u>60</u>	
location monument to each end of the claim is7.	
direction and feet in a	· •
7. The general course of the claim is from the 5 w	to the = 20
8. The location of the claim is in Section 2.5. # 2.1	<u> </u>
Range 2 w	-
<u> </u>	CALSALT RIVEA Base and Meridian,
WALKER Mining	g District, <u>Yavapas</u> County, U
State of ARIZONA	0
9. If amending or relocating, the previous claim name was	~~~~~~~~~~~~~~~~~~~~~~~~~~~~~~~~~~~~~~
recorded in Docket(Book)	page(s) C
	g District, County
State of	
10. The location of the claim with reference to a natural object of	
15 900 Feat in w direction of the	BRASS GAP YN ARE 25-36
T-12 Yan R2W	
	A
Dated:9-2-02	h prost
	- prover
-	40 BOX 91
	Chino Valley, AZ
-	
F 1951 A. PHA PURU CATIONS OF AMERICALING P.O. BOY 19841- TUPPONI ABIZONA BETTS 1964	86325

•

·• •



0		
Space above th	is line for Recorder's	LISE
MINING CLAIM		
ot 17 Phioantian	200	
<b></b>		
2 Timm	<del>.</del>	
	<u>&gt;</u>	
	3	
thy		4
		·
1320	feet wide. The di	stadoe from the
420	_ feet in a	
in a	directl	on.
to		· · · · · · · · · · · · · · · · · · ·
32, Towns	hip $13N$	
GILA SALT RIV	Bas	e and Meridian.
Mining District, YA	VAPAI	County,
was		
pag	e(s)	······································
	e(s)	
page page page	9(\$)	County,
	e(s)	County,
Mining District, object or permanent mo	nument is	County,
	nument is	County,
Mining District, object or permanent mo	nument is	County,
Mining District, object or permanent mo	nument is	County,
Mining District, object or permanent mo	nument is	County,
Mining District, object or permanent mo	$\frac{P(S)}{N} = \frac{1}{R^2 + 2}$	County,
	MINING CLAIM ent $\Box$ Relocation $\Box$ Millsite $\Box$ $\uparrow$ Timm $A \ge 8632$ $A \ge 8632$ $A \ge 8632$ $4 \ge 632$ $4 \ge 632$	ent $\Box$ Relocation $\Box$ Millsite $\Box$ Tunnelsite a Timm a Timm $a$ $\Delta$ AZ. 86323 a $AZ$ . 86323

• •••

· • · • • • • •

۰.

.

1. The name of the claim is <u>Like K. KATWY</u> 2. The <u>SE</u> corner of the origin is <u>Like K. ATWY</u> 2. The <u>SE</u> corner of the origin of the claim is <u>Like K. ATWY</u> 3. The type of location monument is <u>Like K. ATWY</u> 3. The type of location monument is <u>Like K. ATWY</u> 3. The type of location monument is <u>Like K. ATWY</u> 4. The bearing and distance between the corners of the claim are beginning at the <u>SE</u> corner of the claim <u>13.2.0</u> test in a <u>Market Corner</u> corner, then <u>13.2.0</u> feet in a <u>Market Corner</u> corner, then <u>13.2.0</u> feet in a <u>Struct Corner</u> corner, then <u>13.2.0</u> feet in <u>Struct Corner</u> corner the <u>13.2.0</u> feet in <u>Struct Corner</u>		MAP OF N	INING CLAIM L	OCATION	
to a survey monument or permanent natural object described as	1. The name of the cla	aim isLuck	KATHY		
I DAN FLAT 32, 013, 014/01 (21 M. Ref 1992)         3. The type of location monument is <u>4.4.4 Cost</u> The type of location monument is <u>4.4.4 Cost</u> The type of location monument is <u>4.4.4 Cost</u> Corner of the claim <u>13.2.0</u> feet in a <u>M</u> direction to the <u>5.4.4.4 Cost</u> corner of the claim <u>13.2.0</u> feet in a <u>M</u> direction to the <u>5.4.4.4 Cost</u> corner of the claim <u>13.2.0</u> feet in a <u>M</u> direction to the <u>5.4.4.4 Cost</u> corner, then <u>13.2.0</u> feet in a <u>M</u> direction to the <u>5.4.4.4 Cost</u> corner, then <u>13.2.0</u> feet in a <u>M</u> direction to the point of beginning.         Ruth         Wine         corner, then <u>13.2.0</u> feet in a <u>S</u> direction to the point of beginning.         Ruth         Ruth         State         Gorner, then <u>13.2.0</u> feet in a <u>S</u> direction to the point of beginning.         Ruth         Ruth         State		Corner	of the claim is 650		
3. The type of location monuments is       4×4 / 2×4         The type of corner end monuments are.       5×4 / 2×4 / 2×4         4. The bearing and distance between the corners of the claim are beginning at the       5         corner of the claim.       13.2.0       feet in a         corner, then		en or permanent natio	BI ODIECT Described as	11000	
The type of corner end monuments are <u>SXX 2017</u> 4. The bearing and distance between the corners of the claim are beginning at the <u>SE</u> corner of the claim. <u>13 2.0</u> feet in a <u>M</u> direction to the <u>SW</u> corner, then <u>13.2.0</u> feet in a <u>E</u> direction to the <u>MXE</u> corner, then <u>13.2.0</u> feet in a <u>S</u> direction to the <u>DXE</u> corner, then <u>13.2.0</u> feet in a <u>S</u> direction to the <u>DXE</u> corner, then <u>13.2.0</u> feet in a <u>S</u> direction to the <u>DXE</u> corner, then <u>13.2.0</u> feet in a <u>S</u> direction to the point of beginning. <b>Ruth</b> Mine <b>Solution</b> <b>Solution</b> <b>Solution</b> <b>Solution</b> <b>Solution</b> <b>Solution</b> <b>Solution</b> <b>Solution</b> <b>Solution</b> <b>Solution</b> <b>Solution</b> <b>Solution</b> <b>Solution</b> <b>Solution</b> <b>Solution</b> <b>Solution</b> <b>Solution</b> <b>Solution</b> <b>Solution</b> <b>Solution</b> <b>Solution</b> <b>Solution</b> <b>Solution</b> <b>Solution</b> <b>Solution</b> <b>Solution</b> <b>Solution</b> <b>Solution</b> <b>Solution</b> <b>Solution</b> <b>Solution</b> <b>Solution</b> <b>Solution</b> <b>Solution</b> <b>Solution</b> <b>Solution</b> <b>Solution</b> <b>Solution</b> <b>Solution</b> <b>Solution</b> <b>Solution</b> <b>Solution</b> <b>Solution</b> <b>Solution</b> <b>Solution</b> <b>Solution</b> <b>Solution</b> <b>Solution</b> <b>Solution</b> <b>Solution</b> <b>Solution</b> <b>Solution</b> <b>Solution</b> <b>Solution</b> <b>Solution</b> <b>Solution</b> <b>Solution</b> <b>Solution</b> <b>Solution</b> <b>Solution</b> <b>Solution</b> <b>Solution</b> <b>Solution</b> <b>Solution</b> <b>Solution</b> <b>Solution</b> <b>Solution</b> <b>Solution</b> <b>Solution</b> <b>Solution</b> <b>Solution</b> <b>Solution</b> <b>Solution</b> <b>Solution</b> <b>Solution</b> <b>Solution</b> <b>Solution</b> <b>Solution</b> <b>Solution</b> <b>Solution</b> <b>Solution</b> <b>Solution</b> <b>Solution</b> <b>Solution</b> <b>Solution</b> <b>Solution</b> <b>Solution</b> <b>Solution</b> <b>Solution</b> <b>Solution</b> <b>Solution</b> <b>Solution</b> <b>Solution</b> <b>Solution</b> <b>Solution</b> <b>Solution</b> <b>Solution</b> <b>Solution</b> <b>Solution</b> <b>Solution</b> <b>Solution</b> <b>Solution</b> <b>Solution</b> <b>Solution</b> <b>Solution</b> <b>Solution</b> <b>Solution</b> <b>Solution</b> <b>Solution</b> <b>Solution</b> <b>Solution</b> <b>Solution</b> <b>Solution</b> <b>Solution</b> <b>Solution</b> <b>Solution</b> <b>Solution</b> <b>Solution</b> <b>Solution</b> <b>Solution</b> <b>Solution</b> <b>Solution</b> <b>Solution</b> <b>Solution</b> <b>Solution</b> <b>Solution</b> <b>Solution</b>		A A A A A			
The beam of the claim <u>13 2.0</u> feet in a <u>M</u> direction to the <u>M</u> <u>M</u> <u>direction to the point of beginning.</u> </u></u></u></u></u></u>	o. The type of location	$\tau$ monument is $\tau$	7 1051		
4. The bearing and distance between the corners of the claim are beginning at the <u>SE</u> corner of the claim. <u>32.0</u> feet in a <u>M</u> direction to the <u>SW</u> corner, then <u>13.2.0</u> feet in a <u>F</u> direction to the <u>SW</u> corner, then <u>13.2.0</u> feet in a <u>S</u> direction to the point of beginning. <b>Ruth</b> Mine <b>Section</b> 55500 <b>Section</b> <u>32.5.5</u> Range <u>2.W</u> Township <u>(3.M)</u> <b>Section</b> <u>32.5.5</u> Range <u>2.W</u> Township <u>(3.M)</u>	The type of corner e	end monuments are _4	X4 POST		· · · · · · · · · · · · · · · · · · ·
corner of the claim.       132.0       feet in a       A       direction to the       Nuc.         corner, then       132.0       feet in a       E       direction to the       Nuc.         corner, then       132.0       feet in a       E       direction to the       Nuc.         corner, then       132.0       feet in a       S       direction to the point of beginning.         corner, then       132.0       feet in a       S       direction to the point of beginning.         W       W       F       W       F       W         W       F       W       F       W       F         W       F       W       F       W       F         W       F       W       F       W       F         W       F       W       F       W       F         W       F       W       F       W       F         S00       S00       S00       S00       S00       S00         S00       S500       S500       S00       S00       S00         W       S5500       S500       S00       S00       S00       S00         Wine       S5500       S500	<ol> <li>The bearing and dis</li> </ol>	tance between the cori	hers of the claim are be	oinning at the	SE
corner, then       13.2.0       feel in a	corner of the claim,	<u>/3ZO</u> feet	in a //	direction to	100 5 41
corner, then <u>13 20</u> feet in a <u>S</u> direction to the <u>NF</u> corner, then <u>13 20</u> feet in a <u>S</u> direction to the point of beginning. Ruth Mine 0 5dov GT 61 0 5dov GT 61 0 5dov H a S a y a <u>M D a</u> 15500 5500 5600 5600 0 70 Flame Mine Mine Section <u>32 5F y</u> Range <u>2 k</u> Township <u>12 A</u> <u>Base and Meridian</u>	corner, then	2. <u>2.</u> feet in a	<u>N</u>	direction to the	A1 111
correr, then <u>1</u> <u>2</u> <u>2</u> <u>1</u> feet in a <u>direction</u> to the point of beginning. Ruth <u>Mine</u> <u>0</u> <u>5600</u> <u>5600</u> <u>5600</u> <u>5600</u> <u>5600</u> <u>5600</u> <u>5600</u> <u>5600</u> <u>5600</u> <u>5600</u> <u>5600</u> <u>5600</u> <u>5600</u> <u>5600</u> <u>5600</u> <u>5600</u> <u>5600</u> <u>5600</u> <u>5600</u> <u>5600</u> <u>5600</u> <u>5600</u> <u>5600</u> <u>5600</u> <u>5600</u> <u>5600</u> <u>5600</u> <u>5600</u> <u>5600</u> <u>5600</u> <u>5600</u> <u>5600</u> <u>5600</u> <u>5600</u> <u>5600</u> <u>5600</u> <u>5600</u> <u>5600</u> <u>5600</u> <u>5600</u> <u>5600</u> <u>5600</u> <u>5600</u> <u>5600</u> <u>5600</u> <u>5600</u> <u>5600</u> <u>5600</u> <u>5600</u> <u>5600</u> <u>5600</u> <u>5600</u> <u>5600</u> <u>5600</u> <u>5600</u> <u>5600</u> <u>5600</u> <u>5600</u> <u>5600</u> <u>5600</u> <u>5600</u> <u>5600</u> <u>5600</u> <u>5600</u> <u>5600</u> <u>5600</u> <u>5600</u> <u>5600</u> <u>5600</u> <u>5600</u> <u>5600</u> <u>5600</u> <u>5600</u> <u>5600</u> <u>5600</u> <u>5600</u> <u>5600</u> <u>5600</u> <u>5600</u> <u>5600</u> <u>5600</u> <u>5600</u> <u>5600</u> <u>5600</u> <u>5600</u> <u>5600</u> <u>5600</u> <u>5600</u> <u>5600</u> <u>5600</u> <u>5600</u> <u>5600</u> <u>5600</u> <u>5600</u> <u>5600</u> <u>5600</u> <u>5600</u> <u>5600</u> <u>5600</u> <u>5600</u> <u>5600</u> <u>5600</u> <u>5600</u> <u>5600</u> <u>5600</u> <u>5600</u> <u>5600</u> <u>5600</u> <u>5600</u> <u>5600</u> <u>5600</u> <u>5600</u> <u>5600</u> <u>5600</u> <u>5600</u> <u>5600</u> <u>5600</u> <u>5600</u> <u>5600</u> <u>5600</u> <u>5600</u> <u>5600</u> <u>5600</u> <u>5600</u> <u>5600</u> <u>5600</u> <u>5600</u> <u>5600</u> <u>5600</u> <u>5600</u> <u>5600</u> <u>5600</u> <u>5600</u> <u>5600</u> <u>5600</u> <u>5600</u> <u>5600</u> <u>5600</u> <u>5600</u> <u>5600</u> <u>5600</u> <u>5600</u> <u>5600</u> <u>5600</u> <u>5600</u> <u>5600</u> <u>5600</u> <u>5600</u> <u>5600</u> <u>5600</u> <u>5600</u> <u>5600</u> <u>5600</u> <u>5600</u> <u>5600</u> <u>5600</u> <u>5600</u> <u>5600</u> <u>5600</u> <u>5600</u> <u>5600</u> <u>5600</u> <u>5600</u> <u>5600</u> <u>5600</u> <u>5600</u> <u>5600</u> <u>5600</u> <u>5600</u> <u>5600</u> <u>5600</u> <u>5600</u> <u>5600</u> <u>5600</u> <u>5600</u> <u>5600</u> <u>5600</u> <u>5600</u> <u>5600</u> <u>5600</u> <u>5600</u> <u>5600</u> <u>5600</u> <u>5600</u> <u>5600</u> <u>5600</u> <u>5600</u> <u>5600</u> <u>5600</u> <u>5600</u> <u>5600</u> <u>5600</u> <u>5600</u> <u>5600</u> <u>5600</u> <u>5600</u> <u>5600</u> <u>5600</u> <u>5600</u> <u>5600</u> <u>5600</u> <u>5600</u> <u>5600</u> <u>5600</u> <u>5600</u> <u>5600</u> <u>5600</u> <u>5600</u> <u>5600</u> <u>5600</u> <u>5600</u> <u>5600</u> <u>5600</u> <u>5000</u> <u>5000</u> <u>5000</u> <u>5000</u> <u>5000</u> <u>5000</u> <u>5000</u> <u>5000</u> <u>5000</u> <u>5000</u> <u>5000</u> <u>5000</u> <u>5000</u> <u>5000</u> <u>5000</u> <u>5000</u> <u>5000</u> <u>5000</u> <u>5000</u> <u>5000</u> <u>5000</u> <u>5000</u> <u>5000</u> <u>5000</u> <u>5000</u> <u>5000</u> <u>5000</u> <u>5000</u> <u>5000</u> <u>5000</u> <u>5000</u>	corner, then	<u>5_20</u> feet in a	£	direction to the	N/ E
Ruth Mine 0 560 31 32 32 32 32 32 32 32 32 32 32 32 32 32	corner, then 15	feet in a .	5	direction to the	point of beginging
All as say and participants of the second se	the stand of the stand of the	in the the	freit Tol		tant or beginning.
All Society of the second seco	235.00	$\sum \left( \sum X \right) 7$	Ruth,	$/ \sim \sim$	
Grover Hand Store Construction of the second	$\int \left( \left( \frac{1}{2} - 1 \right) \right)$		Mine		10/10/1
Grover Hand Store Construction of the second	1. 1. 1.			) / ~!!	1///
Grover Hand Store Construction of the second	1. °°°		5 5 1 Van		
Aro Flams Mine Mine Section 32 55 & Range 2 M Dated: 9-2-02 Noneum	1) Sin			0 580y \ \	N/N=1-
All	1 -1 - 1			i	A MEG
$\frac{320}{12} + \frac{1}{320} + 1$					
$\frac{320}{120} + a s s a y a m p a$ $\frac{320}{120} + a s s a y a m p a$ $\frac{320}{120} + a s s a y a m p a$ $\frac{320}{120} + a s s a y a m p a$ $\frac{320}{120} + a s s a y a m p a$ $\frac{320}{120} + a s s a y a m p a$ $\frac{320}{120} + a s s a y a m p a$ $\frac{320}{120} + a s s a y a m p a$ $\frac{320}{120} + a s s a y a m p a$ $\frac{320}{120} + a s s a y a m p a$ $\frac{320}{120} + a s s a y a m p a$ $\frac{320}{120} + a s s a y a m p a$ $\frac{320}{120} + a s s a y a m p a$ $\frac{320}{120} + a s s a y a m p a$ $\frac{320}{120} + a s s a y a m p a$ $\frac{320}{120} + a s s a y a m p a$ $\frac{320}{120} + a s s a y a m p a$ $\frac{320}{120} + a s s a y a m p a$ $\frac{320}{120} + a s s a y a m p a$ $\frac{320}{120} + a s s a y a m p a$ $\frac{320}{120} + a s s a y a m p a$ $\frac{320}{120} + a s s a y a m p a$ $\frac{320}{120} + a s s a y a m p a$ $\frac{320}{120} + a s s a y a m p a$ $\frac{320}{120} + a s s a y a m p a$ $\frac{320}{120} + a s s a y a m p a$ $\frac{320}{120} + a s s a y a m p a$ $\frac{320}{120} + a s s a y a m p a$ $\frac{320}{120} + a s s a y a m p a$ $\frac{320}{120} + a s s a y a m p a$ $\frac{320}{120} + a s s a y a m p a$ $\frac{320}{120} + a s s a y a m p a$ $\frac{320}{120} + a s s a y a m p a$ $\frac{320}{120} + a s s a y a m p a$ $\frac{320}{120} + a s s a y a m p a$ $\frac{320}{120} + a s s a y a m p a$ $\frac{320}{120} + a s s a y a m p a$ $\frac{320}{120} + a s s a y a m p a$ $\frac{320}{120} + a s s a y a m p a$ $\frac{320}{120} + a s s a y a m p a$ $\frac{320}{120} + a s s a y a m p a$ $\frac{320}{120} + a s s a y a m p a$ $\frac{320}{120} + a s s a y a m p a$ $\frac{320}{120} + a s s a y a m p a$ $\frac{320}{120} + a s s a y a m p a$ $\frac{320}{120} + a s s a y a s a y a m p a$ $\frac{320}{120} + a s s a y a s a y a s a y a m p a s a y a s a y a s a y a s a y a s a y a s a y a s a y a s a y a s a y a s a y a s a y a s a y a s a y a s a y a s a y a s a y a s a y a s a y a s a y a s a y a s a y a s a y a s a y a s a y a s a y a s a y a s a y a s a y a s a y a s a y a s a y a s a y a s a y a s a y a s a y a s a y a s a y a s a y a s a y a s a y a s a y a s a y a s a y a s a y a s a y a s a y a s a y a s a y a s a y a s a y a s a y a s a y a s a y a $	1/1/2			$\sim$ $/$	
$\frac{320}{120} + a s s a y a m p a$ $\frac{320}{120} + a s s a y a m p a$ $\frac{320}{120} + a s s a y a m p a$ $\frac{320}{120} + a s s a y a m p a$ $\frac{320}{120} + a s s a y a m p a$ $\frac{320}{120} + a s s a y a m p a$ $\frac{320}{120} + a s s a y a m p a$ $\frac{320}{120} + a s s a y a m p a$ $\frac{320}{120} + a s s a y a m p a$ $\frac{320}{120} + a s s a y a m p a$ $\frac{320}{120} + a s s a y a m p a$ $\frac{320}{120} + a s s a y a m p a$ $\frac{320}{120} + a s s a y a m p a$ $\frac{320}{120} + a s s a y a m p a$ $\frac{320}{120} + a s s a y a m p a$ $\frac{320}{120} + a s s a y a m p a$ $\frac{320}{120} + a s s a y a m p a$ $\frac{320}{120} + a s s a y a m p a$ $\frac{320}{120} + a s s a y a m p a$ $\frac{320}{120} + a s s a y a m p a$ $\frac{320}{120} + a s s a y a m p a$ $\frac{320}{120} + a s s a y a m p a$ $\frac{320}{120} + a s s a y a m p a$ $\frac{320}{120} + a s s a y a m p a$ $\frac{320}{120} + a s s a y a m p a$ $\frac{320}{120} + a s s a y a m p a$ $\frac{320}{120} + a s s a y a m p a$ $\frac{320}{120} + a s s a y a m p a$ $\frac{320}{120} + a s s a y a m p a$ $\frac{320}{120} + a s s a y a m p a$ $\frac{320}{120} + a s s a y a m p a$ $\frac{320}{120} + a s s a y a m p a$ $\frac{320}{120} + a s s a y a m p a$ $\frac{320}{120} + a s s a y a m p a$ $\frac{320}{120} + a s s a y a m p a$ $\frac{320}{120} + a s s a y a m p a$ $\frac{320}{120} + a s s a y a m p a$ $\frac{320}{120} + a s s a y a m p a$ $\frac{320}{120} + a s s a y a m p a$ $\frac{320}{120} + a s s a y a m p a$ $\frac{320}{120} + a s s a y a m p a$ $\frac{320}{120} + a s s a y a m p a$ $\frac{320}{120} + a s s a y a m p a$ $\frac{320}{120} + a s s a y a m p a$ $\frac{320}{120} + a s s a y a m p a$ $\frac{320}{120} + a s s a y a s a y a m p a$ $\frac{320}{120} + a s s a y a s a y a s a y a m p a s a y a s a y a s a y a s a y a s a y a s a y a s a y a s a y a s a y a s a y a s a y a s a y a s a y a s a y a s a y a s a y a s a y a s a y a s a y a s a y a s a y a s a y a s a y a s a y a s a y a s a y a s a y a s a y a s a y a s a y a s a y a s a y a s a y a s a y a s a y a s a y a s a y a s a y a s a y a s a y a s a y a s a y a s a y a s a y a s a y a s a y a s a y a s a y a s a y a s a y a s a y a s a y a s a y a $				$\sim (JM)$	
$\frac{320}{12} + a s s a y a m p a$ $\frac{320}{12} + a s s a y a m p a$ $\frac{320}{12} + a s s a y a m p a$ $\frac{320}{12} + a s s a y a m p a$ $\frac{320}{12} + a s s a y a m p a$ $\frac{320}{12} + a s s a y a m p a$ $\frac{320}{12} + a s s a y a m p a$ $\frac{320}{12} + a s s a y a m p a$ $\frac{320}{12} + a s s a y a m p a$ $\frac{320}{12} + a s s a y a m p a$ $\frac{320}{12} + a s s a y a m p a$ $\frac{320}{12} + a s s a y a m p a$ $\frac{320}{12} + a s s a y a m p a$ $\frac{320}{12} + a s s a y a m p a$ $\frac{320}{12} + a s s a y a m p a$ $\frac{320}{12} + a s s a y a m p a$ $\frac{320}{12} + a s s a y a m p a$ $\frac{320}{12} + a s s a y a m p a$ $\frac{320}{12} + a s s a y a m p a$ $\frac{320}{12} + a s s a y a m p a$ $\frac{320}{12} + a s s a y a m p a$ $\frac{320}{12} + a s s a y a m p a$ $\frac{320}{12} + a s s a y a m p a$ $\frac{320}{12} + a s s a y a m p a$ $\frac{320}{12} + a s s a y a m p a$ $\frac{320}{12} + a s s a y a m p a$ $\frac{320}{12} + a s s a y a m p a$ $\frac{320}{12} + a s s a y a m p a$ $\frac{320}{12} + a s s a y a m p a$ $\frac{320}{12} + a s s a y a m p a$ $\frac{320}{12} + a s s a y a m p a$ $\frac{320}{12} + a s s a y a m p a$ $\frac{320}{12} + a s s a y a m p a$ $\frac{320}{12} + a s s a y a m p a$ $\frac{320}{12} + a s s a y a m p a$ $\frac{320}{12} + a s s a y a m p a$ $\frac{320}{12} + a s s a y a m p a$ $\frac{320}{12} + a s s a y a m p a$ $\frac{320}{12} + a s s a y a m p a$ $\frac{320}{12} + a s s a y a m p a$ $\frac{320}{12} + a s s a y a m p a$ $\frac{320}{12} + a s s a y a m p a$ $\frac{320}{12} + a s s a y a m p a$ $\frac{320}{12} + a s s a y a m p a$ $\frac{320}{12} + a s s a y a m p a$ $\frac{320}{12} + a s s a y a m p a$ $\frac{320}{12} + a s s a y a m p a$ $\frac{320}{12} + a s s a y a m p a$ $\frac{320}{12} + a s s a y a m p a$ $\frac{320}{12} + a s s a y a m p a$ $\frac{320}{12} + a s s a y a m p a$ $\frac{320}{12} + a s s a y a m p a$ $\frac{320}{12} + a s s a y a m p a$ $\frac{320}{12} + a s s a y a m p a$ $\frac{320}{12} + a s s a s a m m a s a s a s a s a s a s$	i V Call			NI SPA	$Z \times (S \setminus \mathbb{Z})$
$\frac{320}{12} + a s s a y a m p a$ $\frac{320}{12} + a s s a y a m p a$ $\frac{320}{12} + a s s a y a m p a$ $\frac{320}{12} + a s s a y a m p a$ $\frac{320}{12} + a s s a y a m p a$ $\frac{320}{12} + a s s a y a m p a$ $\frac{320}{12} + a s s a y a m p a$ $\frac{320}{12} + a s s a y a m p a$ $\frac{320}{12} + a s s a y a m p a$ $\frac{320}{12} + a s s a y a m p a$ $\frac{320}{12} + a s s a y a m p a$ $\frac{320}{12} + a s s a y a m p a$ $\frac{320}{12} + a s s a y a m p a$ $\frac{320}{12} + a s s a y a m p a$ $\frac{320}{12} + a s s a y a m p a$ $\frac{320}{12} + a s s a y a m p a$ $\frac{320}{12} + a s s a y a m p a$ $\frac{320}{12} + a s s a y a m p a$ $\frac{320}{12} + a s s a y a m p a$ $\frac{320}{12} + a s s a y a m p a$ $\frac{320}{12} + a s s a y a m p a$ $\frac{320}{12} + a s s a y a m p a$ $\frac{320}{12} + a s s a y a m p a$ $\frac{320}{12} + a s s a y a m p a$ $\frac{320}{12} + a s s a y a m p a$ $\frac{320}{12} + a s s a y a m p a$ $\frac{320}{12} + a s s a y a m p a$ $\frac{320}{12} + a s s a y a m p a$ $\frac{320}{12} + a s s a y a m p a$ $\frac{320}{12} + a s s a y a m p a$ $\frac{320}{12} + a s s a y a m p a$ $\frac{320}{12} + a s s a y a m p a$ $\frac{320}{12} + a s s a y a m p a$ $\frac{320}{12} + a s s a y a m p a$ $\frac{320}{12} + a s s a y a m p a$ $\frac{320}{12} + a s s a y a m p a$ $\frac{320}{12} + a s s a y a m p a$ $\frac{320}{12} + a s s a y a m p a$ $\frac{320}{12} + a s s a y a m p a$ $\frac{320}{12} + a s s a y a m p a$ $\frac{320}{12} + a s s a y a m p a$ $\frac{320}{12} + a s s a y a m p a$ $\frac{320}{12} + a s s a y a m p a$ $\frac{320}{12} + a s s a y a m p a$ $\frac{320}{12} + a s s a y a m p a$ $\frac{320}{12} + a s s a y a m p a$ $\frac{320}{12} + a s s a y a m p a$ $\frac{320}{12} + a s s a y a m p a$ $\frac{320}{12} + a s s a y a m p a$ $\frac{320}{12} + a s s a y a m p a$ $\frac{320}{12} + a s s a y a m p a$ $\frac{320}{12} + a s s a y a m p a$ $\frac{320}{12} + a s s a y a m p a$ $\frac{320}{12} + a s s a y a m p a$ $\frac{320}{12} + a s s a s a m m a s a s a s a s a s a s$		( <b>)</b>     / <i>(</i> , , , ) /			
$\frac{320}{12} + \frac{1}{12} + \frac{1}{12$			-27		
$\frac{32e}{132e} + a s s a y a m p a$ $\frac{32e}{132e} + a s s a y a m p a$ $\frac{32e}{132e} + a s s a y a m p a$ $\frac{32e}{132e} + a s s a y a m p a$ $\frac{32e}{132e} + a s s a y a m p a$ $\frac{32e}{132e} + a s s a y a m p a$ $\frac{32e}{132e} + a s s a y a m p a$ $\frac{32e}{132e} + a s s a y a m p a$ $\frac{32e}{132e} + a s s a y a m p a$ $\frac{32e}{132e} + a s s a y a m p a$ $\frac{32e}{132e} + a s s a y a m p a$ $\frac{32e}{132e} + a s s a y a m p a$ $\frac{32e}{132e} + a s s a y a m p a$ $\frac{32e}{132e} + a s s a y a m p a$ $\frac{32e}{132e} + a s s a y a m p a$ $\frac{32e}{132e} + a s s a y a m p a$ $\frac{32e}{132e} + a s s a y a m p a$ $\frac{32e}{132e} + a s s a y a m p a$ $\frac{32e}{132e} + a s s a y a m p a$ $\frac{32e}{132e} + a s s a y a m p a$ $\frac{32e}{132e} + a s s a y a m p a$ $\frac{32e}{132e} + a s s a y a m p a$ $\frac{32e}{132e} + a s s a y a m p a$ $\frac{32e}{132e} + a s s a y a m p a$ $\frac{32e}{132e} + a s s a y a m p a$ $\frac{32e}{132e} + a s s a y a m p a$ $\frac{32e}{132e} + a s s a y a m p a$ $\frac{32e}{132e} + a s s a y a m p a$ $\frac{32e}{132e} + a s s a y a m p a$ $\frac{32e}{132e} + a s s a y a m p a$ $\frac{32e}{132e} + a s s a y a m p a$ $\frac{32e}{132e} + a s s a y a m p a$ $\frac{32e}{132e} + a s s a y a m p a$ $\frac{32e}{132e} + a s s a y a m p a$ $\frac{32e}{132e} + a s s a y a m p a$ $\frac{32e}{132e} + a s s a y a m p a$ $\frac{32e}{12e} + a s s a y a m p a$ $\frac{32e}{12e} + a s s a s a y a m p a$ $\frac{32e}{12e} + a s s a s a y a m p a$ $\frac{32e}{12e} + a s s a s a y a m p a$ $\frac{32e}{12e} + a s s a y a m p a$ $\frac{32e}{12e} + a s s a y a m p a$ $\frac{32e}{12e} + a s s a s a y a m p a$ $\frac{32e}{12e} + a s s a s a y a m p a$ $\frac{32e}{12e} + a s s a y a m p a$ $\frac{32e}{12e} + a s s a y a m p a$ $\frac{32e}{12e} + a s s a s a y a m p a$ $\frac{32e}{12e} + a s s a s a s a s a s a s a s a s a s$					
Store of the section 32 55 to Range 2 to Township (3 Action 14 action 2 act	BLANS		1		
$\frac{1}{320} + 1 a s s a y a m p a$ $\frac{1}{320} + 1 a s s a y a m p a$ $\frac{1}{320} + 1 a s s a y a m p a$ $\frac{1}{320} + 1 a s s a y a m p a$ $\frac{1}{320} + 1 a s s a y a m p a$ $\frac{1}{320} + 1 a s s a y a m p a$ $\frac{1}{320} + 1 a s s a y a m p a$ $\frac{1}{320} + 1 a s s a y a m p a$ $\frac{1}{320} + 1 a s s a y a m p a$ $\frac{1}{320} + 1 a s s a y a m p a$ $\frac{1}{320} + 1 a s s a y a m p a$ $\frac{1}{320} + 1 a s s a y a m p a$ $\frac{1}{320} + 1 a s s a y a m p a$ $\frac{1}{320} + 1 a s s a y a m p a$ $\frac{1}{320} + 1 a s s a y a m p a$ $\frac{1}{320} + 1 a s s a y a m p a$ $\frac{1}{320} + 1 a s s a y a m p a$ $\frac{1}{320} + 1 a s s a y a m p a$ $\frac{1}{320} + 1 a s s a s a y a m p a$ $\frac{1}{320} + 1 a s s a s a y a m p a$ $\frac{1}{320} + 1 a s s a s a y a m p a$ $\frac{1}{320} + 1 a s s a s a y a m p a$ $\frac{1}{320} + 1 a s s a s a s a y a m p a$ $\frac{1}{320} + 1 a s s a s a s a s a s a s a s a s a s$					1) (in the second secon
$\frac{320}{1000} + 1 a s s a y a m p a$ $\frac{320}{1000} + 1 a s s a y a m p a$ $\frac{320}{1000} + 1 a s s a y a m p a$ $\frac{320}{1000} + 1 a s s a y a m p a$ $\frac{320}{1000} + 1 a s s a y a m p a$ $\frac{320}{1000} + 1 a s s a y a m p a$ $\frac{320}{1000} + 1 a s s a y a m p a$ $\frac{320}{1000} + 1 a s s a y a m p a$ $\frac{320}{1000} + 1 a s s a y a m p a$ $\frac{320}{1000} + 1 a s s a y a m p a$ $\frac{320}{1000} + 1 a s s a y a m p a$ $\frac{320}{1000} + 1 a s s a y a m p a$ $\frac{320}{1000} + 1 a s s a y a m p a$ $\frac{320}{1000} + 1 a s s a y a m p a$ $\frac{320}{1000} + 1 a s s a y a m p a$ $\frac{320}{1000} + 1 a s s a y a m p a$ $\frac{320}{1000} + 1 a s s a y a m p a$ $\frac{320}{1000} + 1 a s s a y a m p a$ $\frac{320}{1000} + 1 a s s a y a m p a$ $\frac{320}{1000} + 1 a s s a y a m p a$ $\frac{320}{1000} + 1 a s s a y a m p a$ $\frac{320}{1000} + 1 a s s a y a m p a$ $\frac{320}{1000} + 1 a s s a y a m p a$ $\frac{320}{1000} + 1 a s s a y a m p a$ $\frac{320}{1000} + 1 a s s a y a m p a$ $\frac{320}{1000} + 1 a s s a y a m p a$ $\frac{320}{1000} + 1 a s s a y a m p a$ $\frac{320}{1000} + 1 a s s a y a m p a$ $\frac{320}{1000} + 1 a s s a y a m p a$ $\frac{320}{1000} + 1 a s s a y a m p a$ $\frac{320}{1000} + 1 a s s a y a m p a$ $\frac{320}{1000} + 1 a s s a s a m p a s a m p a s a m p a s a m p a s a m p a s a m p a s a m p a s a m p a s a m p a s a m p a s a m p a s a m p a s a m p a s a m p a s a m p a s a m p a s a m p a s a m p a s a m p a s a m p a s a m p a s a m p a s a m p a s a m p a s a m p a s a m p a s a m p a s a m p a s a m p a s a m p a s a m p a s a m p a s a m p a s a m p a s a m p a s a m p a s a m p a s a m p a s a m p a s a m p a s a m p a s a m p a s a m p a s a m p a s a m p a s a m p a s a m p a s a m p a s a m p a s a m p a s a m p a s a m p a s a m p a s a m p a s a m p a s a m p a s a m p a s a m p a s a m p a s a m p a s a m p a s a m p a s a m p a s a m p a s a m p a s a m p a s a m p a s a m p a s a m p a s a m p a s a m p a s a m p a s a m p a s a m p a s a m p a s a m p a s a m p a s a m p a s a m p a s a m p a s a m p a s a m p a s a m p a s a m p a s a m p a s a m p a s a m p a s $	V		1:11:0		
Dro Flams Mine Mine Stephene A Solution Stephene Stephene Stephene Stephene Stephene Stephene Stephene Stephene Stephene Stephene Stephene Stephene Stephene Stephene Stephene Stephene Stephene Stephene Stephene Stephene Stephene Stephene Stephene Stephene Stephene Stephene Stephene Stephene Stephene Stephene Stephene Stephene Stephene Stephene Stephene Stephene Stephene Stephene Stephene Stephene Stephene Stephene Stephene Stephene Stephene Stephene Stephene Stephene Stephene Stephene Stephene Stephene Stephene Stephene Stephene Stephene Stephene Stephene Stephene Stephene Stephene Stephene Stephene Stephene Stephene Stephene Stephene Stephene Stephene Stephene Stephene Stephene Stephene Stephene Stephene Stephene Stephene Stephene Stephene Stephene Stephene Stephene Stephene Stephene Stephene Stephene Stephene Stephene Stephene Stephene Stephene Stephene Stephene Stephene Stephene Stephene Stephene Stephene Stephene Stephene Stephene Stephene Stephene Stephene Stephene Stephene Stephene Stephene Stephene Stephene Stephene Stephene Stephene Stephene Stephene Stephene Stephene Stephene Stephene Stephene Stephene Stephene Stephene Stephene Stephene Stephene Stephene Stephene Stephene Stephene Stephene Stephene Stephene Stephene Stephene Stephene Stephene Stephene Stephene Stephene Stephene Stephene Stephene Stephene Stephene Stephene Stephene Stephene Stephene Stephene Stephene Stephene Stephene Stephene Stephene Stephene Stephene Stephene Stephene Stephene Stephene Stephene Stephene Stephene Stephene Stephene Stephene Stephene Stephene Stephene Stephene Stephene Stephene Stephene Stephene Stephene Stephene Stephene Stephene Stephene Stephene Stephene Stephene Stephene Stephene Stephene Stephene Stephene Stephene Stephene Stephene Stephene Stephene Stephene Stephene Stephene Stephene Stephene Stephene Stephene S	> 1 5	5500			5600
Dro Flams Mine Mine Mine Mine Mine Mine Mine Mine Mine Mine Mine Mine Mine Mine Mine Mine Mine Mine Mine Mine Mine Mine Mine Mine Mine Mine Mine Mine Mine Mine Mine Mine Mine Mine Mine Mine Mine Mine Mine Mine Mine Mine Mine Mine Mine Mine Mine Mine Mine Mine Mine Mine Mine Mine Mine Mine Mine Mine Mine Mine Mine Mine Mine Mine Mine Mine Mine Mine Mine Mine Mine Mine Mine Mine Mine Mine Mine Mine Mine Mine Mine Mine Mine Mine Mine Mine Mine Mine Mine Mine Mine Mine Mine Mine Mine Mine Mine Mine Mine Mine Mine Mine Mine Mine Mine Mine Mine Mine Mine Mine Mine Mine Mine Mine Mine Mine Mine Mine Mine Mine Mine Mine Mine Mine Mine Mine Mine Mine Mine Mine Mine Mine Mine Mine Mine Mine Mine Mine Mine Mine Mine Mine Mine Mine Mine Mine Mine Mine Mine Mine Mine Mine Mine Mine Mine Mine Mine Mine Mine Mine Mine Mine Mine Mine Mine Mine Mine Mine Mine Mine Mine Mine Mine Mine Mine Mine Mine Mine Mine Mine Mine Mine Mine Mine Mine Mine Mine Mine Mine Mine Mine Mine Mine Mine Mine Mine Mine Mine Mine Mine Mine Mine Mine Mine Mine Mine Mine Mine Mine Mine Mine Mine Mine Mine Mine Mine Mine Mine Mine Mine Mine Mine Mine Mine Mine Mine Mine Mine Mine Mine Mine Mine Mine Mine Mine Mine Mine Mine Mine Mine Mine Mine Mine Mine Mine Mine Mine Mine Mine Mine Mine Mine Mine Mine Mine Mine Mine Mine Mine Mine Mine Mine Mine Mine Mine Mine Mine Mine Mine Mine Mine Mine Mine Mine Mine Mine Mine Mine Mine Mine Mine Mine Mine Mine Mine Mine Mine Mine Mine Mine Mine Mine Mine Mine Mine Mine Mine Mine Mine Mine Mine Mine Mine Mine Mine Mine Mine Mine Mine Mine Mine Mine Mine Mine Mine Mine Mine Mine Mine Mine Mine Mine Mine Mine Mine Mine Mine Mine Mine Mine Mine Mine Mine Mine Mine Mine Mine Mine Mine	11.5 1			1 million	· · •
Dro Flamb Mine Mine Section 32 55 is Range 2 k Dated: $9-2-02$ Range 2 k Dated: $9-2-02$ Signature Signature Signature			13200	Hass	ayampu
Diro Flam Mine Mine x 5753 Signature x 5753 x 5753			(") (")		
$\frac{32 \text{ SF}}{2} = \frac{32 \text{ SF}}{2} = \frac{2}{2} \frac{12}{3} = \frac{32}{3} \frac{12}{3} = \frac{2}{3} \frac{12}{3} \frac{12}{3}$			o Luck	KATTAY	
$\frac{32 \text{ SF}}{2} = \frac{32 \text{ SF}}{2} = \frac{2 \text{ K}}{6.14 \text{ Sector}} = \frac{32 \text{ N}}{2} = \frac{2 \text{ K}}{6.14 \text{ Sector}} = \frac{32 \text{ N}}{2} = \frac{32 \text{ N}}{6.14 \text{ Sector}} = \frac{32 \text{ N}}{2} = \frac{32 \text{ N}}{2$		X Dav			
$\frac{32 \text{ SF}}{2} = \frac{32 \text{ SF}}{2} = \frac{2}{2} \frac{12}{3} = \frac{32}{3} \frac{12}{3} $				4 2	$\wedge$
$\frac{32 \text{ SF}}{2} = \frac{32 \text{ SF}}{2} = \frac{2 \text{ K}}{6.146 \text{ SALT RIVER}} = \frac{32 \text{ NE}}{2} = \frac{2 \text{ K}}{100000000000000000000000000000000000$					
$\frac{32 \text{ SF}}{2} = \frac{32 \text{ SF}}{2} = \frac{2}{2} \frac{12}{3} = \frac{32}{3} \frac{12}{3} $			13205	2	$\sim$
Section Range Township Base and Meridian. Dated: $9-2-02$ Signature					
Section 32 SF $Hange 2w$ Township (3 $h$ Base and Meridiar. Dated: $9-2-02$ Signature		star y - × s	753		for the second s
Section 32 SF $Hange 2w$ Township $(3w)$ GILALSALT RIVER Base and Meridian. Dated: $9-2-02$ $Base and Meridian.$ Signature			115. 1. 511 43		I' TONK The and A
Dated: 9-2-02			IV II IN		n an
Dated: <u>9-2-02</u> Signature Base and Meridiar.	Section 3 2 5 E	🖌 Range	2 W	Township	3 1/
Dated: <u>7-2-02</u> Signature			GILASSALT	· ·	Base and Meridiar.
Signature	Dated: <u>9-2-C</u>	12		-/-	7.7.
			, P	Signature	1

-----

12

.

.

•

.

2

5

T

RUN TIME: 08:09 AM

Adm State: AZ

ı

1

#### UNITED STATES DEPARTMENT OF INTERIOR BUREAU OF LAND MANAGEMENT GEOGRAPHIC REPORT WITH LAND Sorted by Serial Number

Serial Numb Total Case A		AZA 022854 4.000								
<u>Casetype</u>	<u>Case Disr</u>	2 14	0122N	0020W	<u>Sect</u>	<u>Sur Typ</u>	<u>Sur Num</u>	<u>Suff</u>	<u>Subdivision</u>	Act Pend
218003	AUTHORIZ	ED			026	FF		1	M&B	
Serial Numb Total Case A		AZA 028447 0.060	·.							
<u>Casetype</u>	<u>Case Dis</u>	<u> </u>	0122N	0020W	<u>Sect</u>	<u>Sur Typ</u>	<u>Sur Num</u>	<u>Suff</u>	<u>Subdivision</u>	Act Pend
276701	AUTHORIZ	ZED			036	FF			M&B (GOVT LOT 7);	
Serial Numb Total Case A		AZA 028474 1.840								
<u>Casetype</u>	<u>Case Dis</u>	<u> </u>	4 0122N	0020W	<u>Sect</u>	<u>Sur Typ</u>	<u>Sur Num</u>	<u>Suff</u>	<u>Subdivision</u>	Act Pend
276701	AUTHORIZ	ZED			036	FF			M&B	
Serial Numb Total Case /		AZA 028732 0.012								
<u>Casetype</u>	<u>Case Dis</u>	<u>o</u> 14	4 0122N	0020W	<u>Sect</u>	<u>Sur Typ</u>	<u>Sur Num</u>	<u>Suff</u>	<u>Subdivision</u>	Act Pend
276701	AUTHORI	ZED			036	FF		1	M&B	
Serial Numb Total Case /		AZA 030390 1,677.250								
<u>Casetype</u>	Case Dis	<u>p</u> 14	4 0122N	0020W	<u>Sect</u>	<u>Sur Typ</u>	<u>Sur Num</u>	<u>Suff</u>	<u>Subdivision</u>	<u>Act Pend</u>
232170	AUTHORI	ZED			020	LOTS			1-4;	Y
					026	FF		1 1	M4051;	Y
						LOTS		T	4,8-17;	Y

	08:09 AM AZ		UNI	GEOGRAF	OF LAND PHIC REP	MANAGE	MENT I LAND	र		RUN DATE:	12/23/200 Page 2 of :
Serial Numbe Total Case A		0997FD									
<u>Casetype</u>	<u>Case Disp</u>	14	0122N	0020W	<u>Sect</u>	<u>Sur Typ</u>	<u>Sur Num</u>	<u>Suff</u>	<u>Subdivision</u>		Act Pend
220200	PENDING				020	LOTS			5;		Y
Serial Numbe Total Case A		086907									
<u>Casetype</u>	<u>Case Disp</u>	14	0122N	0020W	<u>Sect</u>	<u>Sur Typ</u>	<u>Sur Num</u>	<u>Suff</u>	<u>Subdivision</u>		Act Pend
289100	CLOSED				036	FF		1	W2;		

RUN TIME:	08:20 AM		UN					R		RUN DATE:	12/23/2002
Adm State:	AZ			GEOGRAF	PHIC REP	MANAGE ORT WITH ial Numbe	LAND				Page 1 of 3
Serial Numb Total Case A		A 013951 327.000									
<u>Casetype</u>	<u>Case Disp</u>	14	0130N	0020W	<u>Sect</u>	<u>Sur Typ</u>	<u>Sur Num</u>	<u>Suff</u>	<u>Subdivision</u>		Act Pend
282107	AUTHORIZED	)			020	FF		1	N2;		
Serial Numb Total Case /		A 019363 19.080									
<u>Casetype</u>	<u>Case Disp</u>	14	0130N	0020W	<u>Sect</u>	<u>Sur Typ</u>	<u>Sur Num</u>	<u>Suff</u>	<u>Subdivision</u>		Act Pend
289101	AUTHORIZED	)			020 029	LOTS			1,8,10,15; 4,5,8,9;		
Serial Numb Total Case /		A 026591 0.170									
<u>Casetype</u>	<u>Case Disp</u>	14	0130N	0020W	Sect	<u>Sur Typ</u>	<u>Sur Num</u>	<u>Suff</u>	<u>Subdivision</u>		Act Pend
276701	AUTHORIZED	)			029	FF			M&B		
Serial Numb Total Case /		A 029225 0.164									
<u>Casetype</u>	<u>Case Disp</u>	14	0130N	0020W	<u>Sect</u>	<u>Sur Typ</u>	<u>Sur Num</u>	<u>Suff</u>	<u>Subdivision</u>		Act Pend
276701	AUTHORIZE	D			029	FF			POR OF LOT 11;		
Serial Numb Total Case /		A 030390 1,677.250									
<u>Casetype</u>	<u>Case Disp</u>	14	0130N	0020W	<u>Sect</u>	<u>Sur Typ</u>	<u>Sur Num</u>	<u>Suff</u>	Subdivision		Act Pend

033

٤

-

11-14;

Y

RUN TIME: Adm State:	08:20 AM AZ		UNITED STATES DEPARTMENT OF INTERIOR BUREAU OF LAND MANAGEMENT GEOGRAPHIC REPORT WITH LAND Sorted by Serial Number			RUN DATE:	12/23/ Page 2			
Serial Numb Total Case A		A 030554 30.000								
<u>Casetype</u>	<u>Case Disp</u>	14	0130N	0020W	<u>Sect</u>	<u>Sur Typ</u>	<u>Sur Num</u>	<u>Suff</u>	<u>Subdivision</u>	<u>Act Pe</u>
232170	AUTHORIZED	D			028	LOTS			9,14-15;	Y
Serial Numb Total Case A		AR 0025025 147.582								
<u>Casetype</u>	<u>Case Disp</u>	14	0130N	0020W	<u>Sect</u>	<u>Sur Typ</u>	<u>Sur Num</u>	<u>Suff</u>	<u>Subdivision</u>	<u>Act Pe</u>
289102	AUTHORIZE	C			029	LOTS			8;	
Serial Numb Total Case A		AR 0036058 0.190								
<u>Casetype</u>	<u>Case Disp</u>	14	0130N	0020W	<u>Sect</u>	<u>Sur Typ</u>	<u>Sur Num</u>	<u>Suff</u>	Subdivision	<u>Act Pe</u>
289100	AUTHORIZED	C			032	ALIQ			NENWNE;	
Serial Numb Total Case A		AR 0036059 1.870								
<u>Casetype</u>	<u>Case Disp</u>	14	0130N	0020W	<u>Sect</u>	<u>Sur Typ</u>	<u>Sur Num</u>	<u>Suff</u>	<u>Subdivision</u>	Act Pe
289100	AUTHORIZE	C			029	ALIQ			SWSENW,SESWNW,N2NWSW;	
Serial Numb Total Case /		AR 0036068 0.200								
					<b>•</b> •	<u> </u>	- ··			
<u>Casetype</u>	<u>Case Disp</u>	14	0130N	0020W	<u>Sect</u>	<u>Sur Typ</u>	<u>Sur Num</u>	Suff	<u>Subdivision</u>	<u>Act Pe</u>

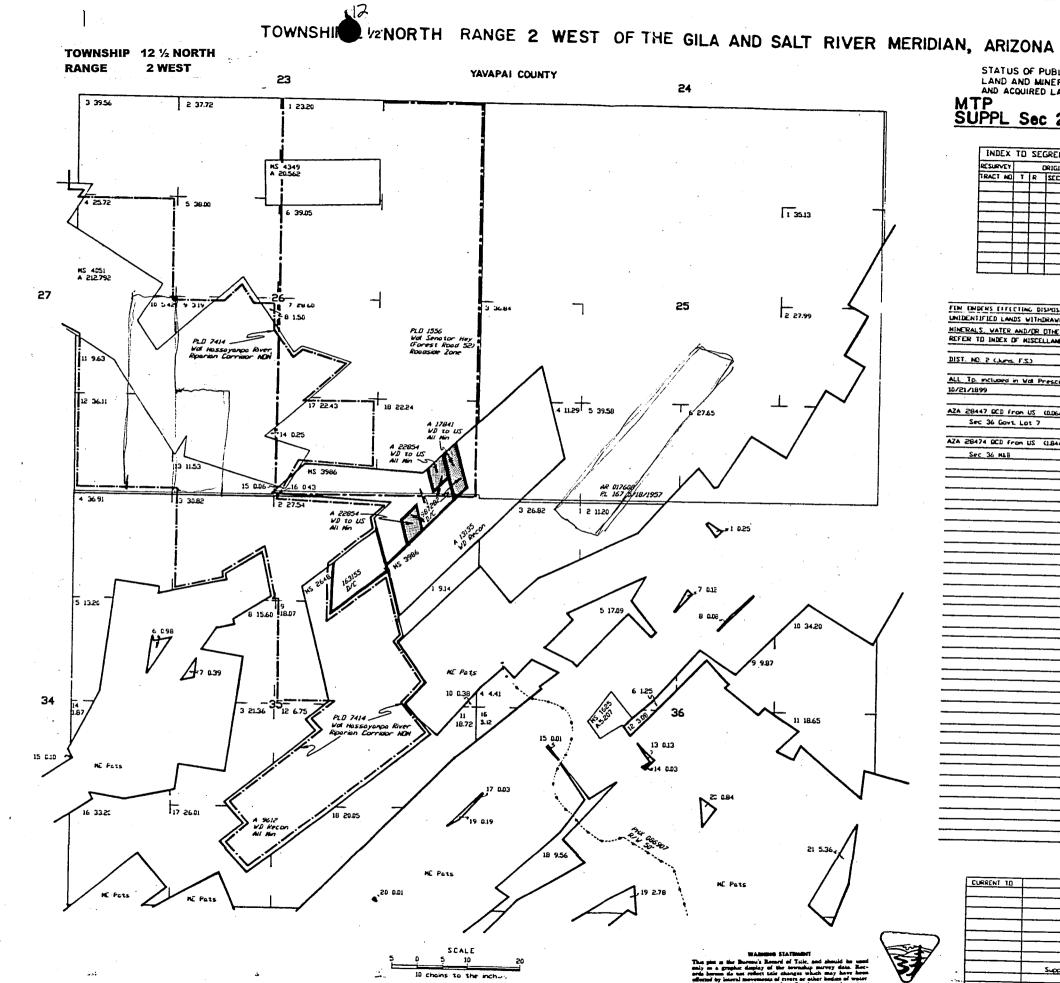
RUN TIME: 08:20 AM

Adm State: AZ

ر ، •

#### UNITED STATES DEPARTMENT OF INTERIOR BUREAU OF LAND MANAGEMENT GEOGRAPHIC REPORT WITH LAND Sorted by Serial Number

Serial Numb Total Case A		AZPHX 0086965 7.980								
<u>Casetype</u>	<u>Case Dis</u>	<u>p</u> 14	0130N	0020W	<u>Sect</u>	<u>Sur Typ</u>	<u>Sur Num</u>	<u>Suff</u>	<u>Subdivision</u>	Act Pend
289100	AUTHORI	ZED			020 021	FF ALIQ		1	N2,NWNWNWSW; NWNWNWNW;	
Serial Numb Total Case A		AZPHX 0086966 6.120								
<u>Casetype</u>	<u>Case Dis</u>	<u>o</u> 14	0130N	0020W	<u>Sect</u>	<u>Sur Typ</u>	<u>Sur Num</u>	<u>Suff</u>	<u>Subdivision</u>	Act Pend
289100	AUTHORI	ZED			020 029	FF		1 1	SE,S2NE; NWNWNE,E2NW;	
Serial Numb Total Case A		AZPHX 0086982 0.850								
<u>Casetype</u>	<u>Case Dis</u>	<u>p</u> 14	0130N	0020W	<u>Sect</u>	<u>Sur Typ</u>	<u>Sur Num</u>	<u>Suff</u>	<u>Subdivision</u>	Act Pend
289100	AUTHOR	ZED			032	FF		1	NWNE,E2E2NW;	



STATUS OF PUBLIC DOMAIN LAND AND MINERAL TITLES AND ACQUIRED LANDS

# MTP SUPPL Sec 25,26,35,36

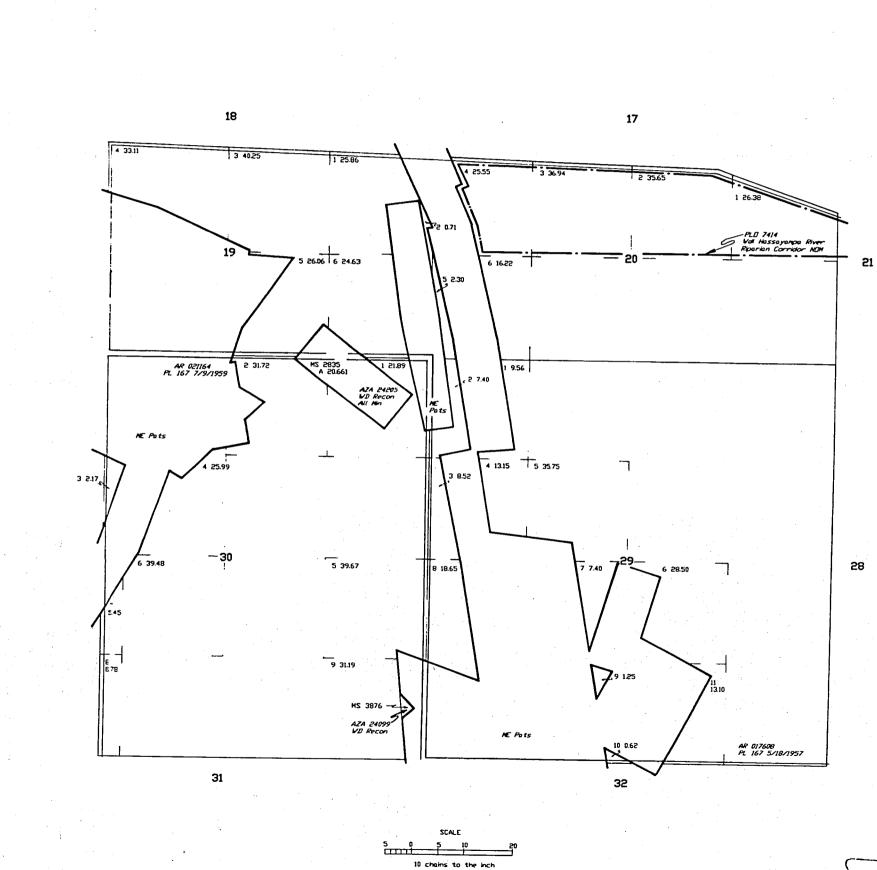
SURVEY			DRIGIN	WL SURVEY
ACT NO	ĩ	R	222	SUBDIVISIO
				······································
	-	ļ		

FOR ENDERS EFFECTING DISPESAL ON USE OF
UNIDENTIFIED LANDS WITHDRAWN FOR CLASSIFICATION
MINERALS, WATER AND/OR OTHER PUBLIC PURPOSES
REFER TO INDEX OF HISCELLANEOUS DOCUMENTS
DIST. NO. 2 (June F.S.)
ALL Tp. included in Vol Prescott NJ, Proc. 6
10/21 (1999)
10/21/1899
AZA 28447 DCD Fron US (006A)
Sec 36 Govt Lot 7
AZA 28474 DCD Fron US (LB4A)
Sec 36 MAB
•
<u> </u>
<del>.</del>
·
······
••••••••••••••••••••••••••••••••••••••
······································
· · · · · · · · · · · · · · · · · · ·

RENT TO	9	Y		]		
				1		
				1		
				1		
	Supp	1	_			
		·		. 4	12	12
				** R.	2 4	1

1111

# TOWNSHIP 12% NORTH RANGE 2 WEST OF THE GILA AND SALT RIVER MERIDIAN, ARIZONA



YAVAPAI COUNTY

This plot in the Burerou's Record of Title, and absold be only as a graphic damks of the termship survey data and herein do not refers title changes which may have effected by interpi maxements of sivers or other hodies of the



STATUS OF PUBLIC DOMAIN

#### MTP SUPPL Sec 19,20,29,30

INDEX	то	SEC	REC	ATED TRACTS
RESURVEY		D	RIGIN	N. SURVEY
TRACT NO	1	R	SEC	SUBDIVISION
	_			
		· ·		
		— .		

FOR ORDERS EFFECTING DISPUSAL OR USE OF UNIDENTIFIED LANDS VITHDRAVN FOR CLASSIFICATION, MINERALS, VATER AND/OR OTHER PUBLIC PURPOSES, REFER TO INDEX OF MISCELLANEOUS DOCUMENTS

DIST. NO. 2 CAMIS F.S.)

NI Tp. ncluded in Vol. Prescatt N.F. Proc. 6 10/21/1899

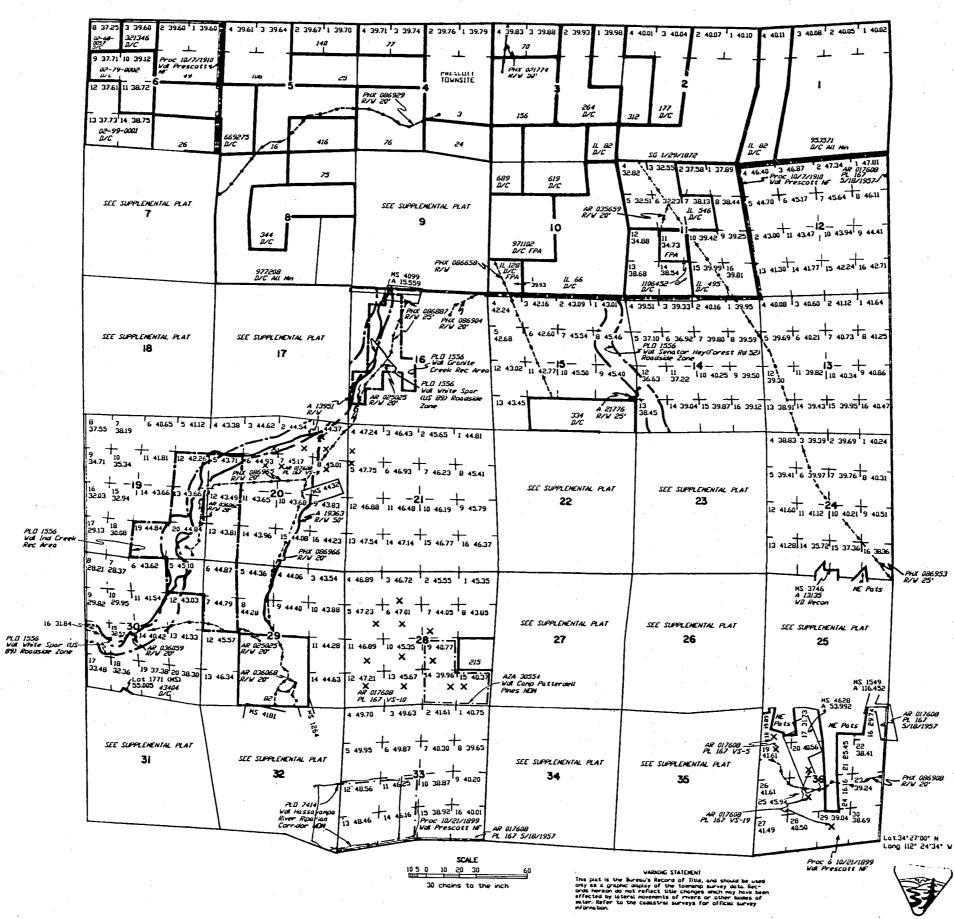
AZA 30997 FX Apin NOM/NO Sec. 19 Lot 2 Sec 20 Lot 5 Sec 29 Portion Lot 2

CURRENT TD BY

8 <u>5 A</u> 1 158 N

# TOWNSHIP 13 NORTH RANGE 2 WEST OF THE GILA AND SALT RIVER MERIDIAN, ARIZONA

YAVAPAL COUNTY

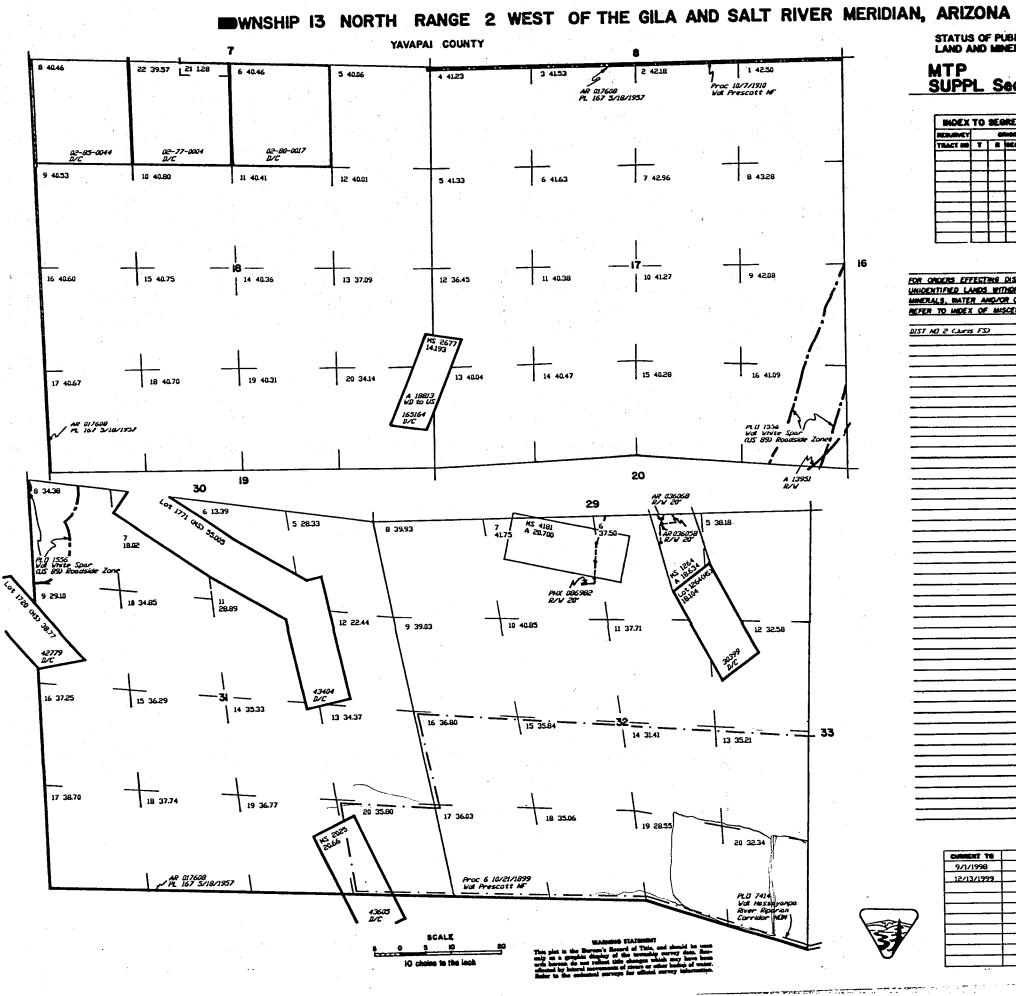


STATUS OF PUBLIC DOMAIN LAND AND MINERAL TITLES

INDEX TO SEGREGATED TRACTS								
RESURVEY								
IKAL'I NU	1	×	120	SUBBIVISION				
	_			<u> </u>				
		•						
	_							
	_							

FOR ORDERS EFFECTING DIS	POSAL D	R USE	DF	
UNIDENTIFIED LANDS WITHD	RAWN FO	RUA	SSIFICA	TION.
HINERALS, VATER AND/DR L	THER PL	BLIC	PURPOS	22
REFER TO INDEX OF MISCEL	LANEDUS	DOCL	NENTS.	
DIST NO 2				
ACT OF CONG MOD MINING L	465 1/19	1933		
NDS 246 NV				
247 SV				
248_SE				
AZA 26591 OCD From US	···			
Sec 29 SEL/4 H4B 0	17 A			
AZA 29225 OCD from US				
Sec 29 Part of Lat 1	1 016 4	3		
			· · · ·	
				·
······································				
		Ê	: .	
		5		
	<u> </u>	<u> </u>		
		2	<u> </u>	
		- 24		
		<u> </u>		·
				····
· · · · · · · · · · · · · · · · · · ·		· .		<u> </u>
			. –	

Culture Te 3/26/1999 TIM R. LY_



10.10

.

# STATUS OF PUBLIC DOMAIN LAND AND MINERAL TITLES

MTP SUPPL Sec 17,18,31,32

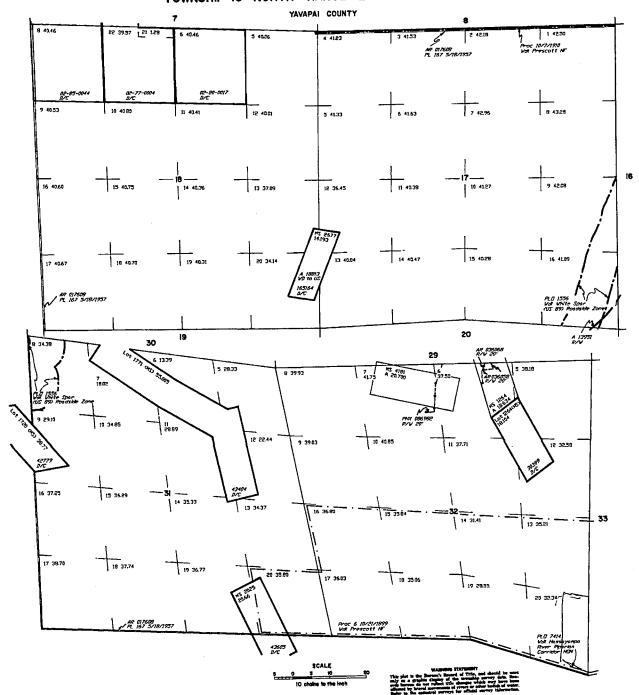
MOEX TO SEGREGATED TRACTS								
REMANEY		GRIGELAL SURVEY						
TRACT IN	T		330	Support State				
				1997 - 1997 - 1997 - 1997 - 1997 - 1997 - 1997 - 1997 - 1997 - 1997 - 1997 - 1997 - 1997 - 1997 - 1997 - 1997 -				

FOR ONDERS EFFECTIVE DISPOSAL OR USE OF UNIDENTIFIED LANDS WITHOUMEN FOR CLASSIFICATION. MINERALS, MATER AND/OR OTHER FUELD FURFOSES. REFER. TO INDEX OF INSCELLANEOUS DOCUMENTS.

UST NO 2 CAMES FSD

MARIENT TO	<b>W</b>	
9/1/1998	RE	
12/13/1999		
	SUPPL 1	- T 131
	SUPPL 1	T_13 R_2

# TOWNSHIP 13 NORTH RANGE 2 WEST OF THE GILA AND SALT RIVER MERIDIAN, ARIZONA



 INNORX TO SEGMENATED TRACTS

 INDUMNT
 ORIGINAL SUPERT

 TRACTNO T
 ISIC
 INDUMNT

 TOTOLNO
 INTERNATIONAL ON USE OF
 INDUMNT

 INTER TOTOLOGIA
 OTHER TOTOLOGIA.
 ON USE OF

 NETRA TOTOLOGIA
 OTHER TOTOLOGIA.
 ON USE OF

 NETRA TOTOLOGIA
 OTHER TOTOLOGIA.
 OCCUPATIONAL

STATUS OF PUBLIC DOMAIN LAND AND MINERAL TITLES

MTP SUPPL Sec 17,18,31,32

